		w			Mov. 5 1071		
		March 3, 1971			May 5, 1971 AMEND THE 89.10 FUND BUDGET:		
		ALLEN, C. W.:			Resolution-To Amend the 89.10	Orania de la constante de la c	
		cultural District to Rural Resi-			Fund Budget as Follows:		
		dential District a Tract of Land Being a Part of the NW 1/4			Increase ESEA Title I \$433,011.00		
an allowance of the angle of th		of Section 16, Township 1, Range			Increase ESEA Title II	٠ الونونون شید رسیان	
ta - e-stratisticata genetysteementelega var es, tenger e agricus.		2, W. of the Basis-Line, Ocoee- District.	128		40,201.94 \$473,212.94	211	-1
S		AUDIT FOR HAMILTON COUNTY, ERLANGER,	120		1		
-		BORK HOSPITAL & COUNTY NURSING HOME: Motion-To Accept the Proposal of			AMEND_THE_SCHOOL_FUND_BUDGET: Resolution-To Amend the School		
		Arthur-Andersen-&-Company-to-do-	· 		Fund-Budget-as-Follows:		
	·	the Audit for Hamilton County,			Increase Head Start		
		Erlanger Hospital, William L. Bork-Memorial-Hospital-&-the			\$186,476.00 Increase_Y.0.P		
		Hamilton County Nursing Home. (Breakdown of amount for each	129		\$ 4,832.00		
		(audit.)			\$191,308.00 May 19, 1971	211	
		March 17, 1971			AMEND COUNTY GENERAL FUND:		
		-AMENDING-COUNTY-GENERAL-FUND-BUDGET Resolution-To Amend County Gen-			Resolution=To-Amend-County General Fund by Adding the		
		eral Fund Budget by Adding the			Following: Miscellaneous Ap-	ST. ATT.	-
		Following: Miscellaneous Appro- priation in the Amount of \$170.	ο		propriations in the Amount of		
A control of the first of the f		Unclaimed Check Voided June 20,			\$705.30 Representing Legacy for Charles I. Williams.	219	
		1970 R. P. Scott Construction	155		June 2, 1971		
		Company. -AMENDING-COUNTY-GENERAL-FUND-BUDGET:	155		AMEND COUNTY GENERAL FUND BUDGET: Resolution=To Amend the County		e -
		Resolution-To Amend the County			General Fund Budget by Adding		
*		General Fund Budget by Adding the Following: Miscellaneous	£.		or Deducting the Following:		
		Appropriation in the Amount of			Project Federal \$6,700.00		
Security sectors and the second sectors and the sectors are sectors and the sectors and the sectors are sectors and the sectors and the sectors are sectors and the sector		\$124.00, Tax Refund. April 21, 1971	161		Deduct-Health DeptCounty WidFamily Planning Federal	ė	
V - V		ACCUNTS & BUDGETS CHECK SIGNING				un x === 1= 10	
		-MACHINE: Resolution-Accepting the Pro-			\$6,659.00	-242-	
		posal of the Burroughs Corpora-			AUSTIN MOTORS, INC.: Resolution-Accepting Bid of		
***************************************		tion_for_a_Check_Signing_Machine			Austin-Motors,-Incfor-two		
		in the Amount of \$2,112.75.	183	-	new 1971 Model Plymouth Auto- mobiles less Two Trade-Ins		
	·	Resolution-To Amend the County	·		for_the_Assessor_of_Property_	The carrier	
		General Fund Budget by Adding to Following: Miscellaneous Appro			in the Amount of \$4801.22. AUDITOR RESIGNS (HARRY G. CARPENTE	243	
····	·	ations in the Amount of \$6.90.	_		Judge Frostnotified the County		
		April 7, 1971 _AMERICAN_HOME_BUILDERS,_INC.:			Council'that on June 1, 1971,		
		Resolution-Rezoning from Agri-			Mr. Harry G. Carpenter, County Auditor, tendered his resigna-		•
,		cultural District to Urban Residential District a Tract			tion, to be effective June 15,		· . -
		of Land Being the NW 91' of			June 16, 1971	244	i dinanini
		Lots, 3,4,5 & All of Lots 26 & 27 of Chattanooga Garden Farms.	174		AMENDINT-THE-SCHOOL-FUND BUDGET:		
		AIR CONDITIONERS FOR MRS. HIXSON &	1/4		Resolution-To Amend the School Fund Budget by Adding the		
		MR. NOBLES' OFFICES:	·		Following:		
per , og strækkere til skyllenkere kallendere		Resolution-Accepting Bid of Ownbey-Sheet-Metal-Co. for two-			Operation of Plant \$48,600.00 School Lunch Program	C. present to s	
		Air Conditioners to be Install-			50,000.00		
		ed in the Amount of \$5675.00. One-5-Ton-Unit-for-MrsHixson!	s		Capital Outlay 49,000.00 Instruction 22,000.00		
	· · · · · · · · · · · · · · · · · · ·	Office in the Amount of \$2275.0			\$169,600.00	252	
		and One 72-Ton Unit for Mr. Nobles Office, in the Amount		·	AMENDING PIKE FUND BUDGET:		
		of \$3400.00.	174	,	Resolution-To-Amend the Pike- Fund Budget by Adding	N - 4	r a
***************************************					\$60,000.00. June 28, 1971	253	a væ
The state of the s		Resolution-To Amend County Gen-		. 20	ADJOURNED MEETING: Motion-the Meeting was adjourn		
		<pre>eral_Fund_Budget_by_Adding_the_ Following:</pre>			ed until June 28, 1971, at	<u></u> -	. , <u></u>
		Misceallaneous Appropriations			9:00 A. M., at which time the County Council will reconvene	**************************************	
		in_the_Amount_of \$705.84Unclaimed Funds of Elizabeth			for-general-purposes.	- 269	
5	· · · · · · · · · · · · · · · · · · ·	Corry Zinderstein 352.92			ADOPTING BUDGET FOR YEAR 1971-72: Resolution-Adopting Budget		
		Unclaimed Funds of Margaret			Covering the Fiscal-Year 1971-		
CONSCIONAL SHAPE CONTRACTOR AND ANALYSIS ANA	. —————————————————————————————————————	Corry Farron 352.92AMENDING-COUNTY-GENERAL-FUND-BUDGET	212		72 for Hamilton County, and Fixing the Tax Levy for the	-	
والمحمد المدارية المد		Resolution-To Amend the County			Year 1971 for Hamilton County,		
	Land to the page 200	General Fund Budget by Adding the Following: Miscellaneous			Tennessee.	271	
		Appropriations in the Amount of			AGPRO, INC.:		
		\$1,188.50, Unclaimed Funds of George M. Dyar.	212		Resolution-Rezoning from Agri-		
z n., rents, nga., , i instantantantantan ana	·· ······	ACCOUNTS & BUDGETS:		Carrier R. C. Carrier	cultural District to Wholesale & Light Industrial District a	3 ~	
	c	Resolution-Authorize-Transfer o Unencumbered Balances.	£		Tract of Land Located on the		l
	, 		213	- No 1976- Andreas de Laceres - Loca I	North side of East Crabtree Rd., Across the St. from Dall	a.s.	
					Bay Airport.	277	
· · · · · · · · · · · · · · · · · · ·		Committee that the committee committee and the second seco					
					`		

			·				
		July 7, 1971 (Continued)			September 1, 1971		
	Ì	ASSESSOR OF PROPERTY SALARY INCREAS	E:		AMENDING SCHOOL FUND BUDGET:		
-		Motion-That the salary of the Assessor of Property be increas			<pre>——Resolution-To_A_mend_the_School Fund Budget by Adding the</pre>		
		ed-by \$2,400.00-per-year,-pur-			Following:	329	
	·•	suant to Section 67-311 of the Code of Tennessee. In dis-			P.I.P. Program \$31,938.00		
		cussion,-it-was-noted-that-the-			ADJOURNED TO SEPT. 15, 1971: 84 Regular Meeting adjourned. It		
		said \$2,400.00 was in addition to the salary of \$18,900,00 set			being_noted_that_the_September_		
		by_Statute	281_		15th meeting will begin at 10:00 A. M. for the purpose of		
		August4, 1971 -AUSTIN,-MICHAEL-A.:			holding necessary hearing on		
		Resolution-Rezoning from Agri-			changed in zoning regulations. September-15, 1971-(-10:00-A	330	ring)
		cultural District to Local Bus- iness_District_a_Tract_of_Land-			AMENDMENTS TO ZONING REGULATIONS:	.m.mee	riig)
		Located at the SW Intersection			Motion-Adopting 10 Amendments	332_	
		of Gadd Road & Highwy 153, Bein 175' West of Highway 153.	- 1		to-Zoning-Regulations		
211.2		ARLINGTON PLACE:	291_	12	-COMMISSION:	+ od 7 h	
.		Resolution-Authority-to-Accept- Offer of Clarence Quarterman &			Motion-That Amendment No. 3 Lis be referred back to the Plannin		ove
		wife, Frances Quarterman to pur	-		Commission.	332_	
	2	chase Lot 17, Bl. 13, Ward 19,			Sept. 15, 1971 (2:00 P.M.) AUTHORIZING PAYMENT OF APPROPRIATION	N	
		Arlington Place, Reeves Tax No. 178-25-16, as shown in Plat Bk.			-FOR-TEAM-EVALUATION-CENTER:		
		4, P. 2, in the Register's		> >-	Resoltuion-Authorizing Payment of the Appropriation Heretofore		
		Office of Hamilton County,Tennin-the-Amount-of-\$300.00	299		Made_to_the_Team_Evaluation		-
		ARLINGTON PLAN:			Center, Inc., for the Fiscal Year 1971-72, to the Dept. of		
		Resolution-Authority to Accept Offer of Ron A. Murphy & wife,			Public Welfare, State of Tenn.,		
		Kage Murphy to Purchase Lot 4,			in Order to Match Certain Fed-		
		Block 2, Ward 19, Arlington Plan, Reeves Tax #172-3-4, as		,	<pre>eral-Funds-Available-for-Evalu- ation and Diagnostic Services.</pre>	380	
		shown in Plat Bk. 4, P. 5, in	·		AMENDED RESOLUTION PERMITS & POSTIN	G	,
		the Register's Office of Hamil- ton County, Tennessee in the			OF BONDS: Resolution-To Amend the Resolu-		·
-		Amount of \$61.00.	299		tion-Passed-on-Aug-4,-1971,-to	}	
		ARNOLD, LEONARD DEFOREST & VIRGINIA ARMSTRONG ARNOLD, & L. D. ARNOLD:			Require Permits & Posting of Bonds Through the County Engi-	·	
.	ate residences.	Resolution-Authority-to-Accept	·····		eer's_Office_by_all_Persons,		***
	******	Offer of Leonard Deforest Arnold & wife, Virginia Armstr	ong		Firms or Corporations Prior to any Excavations Being Made		
		Arnold, & L. D. Arnold, Trustee			in a County Road: To Provide		
		to Purchase Lot 77, Ward 13, Ruoff's Addition, Reeves Tax		:	Specifications & Regulations for Repairs: To Provide for		
		#142-12-1, as shown in Plat	303		Forfelture of Bond: and to Pro-		Contraction of the Contraction o
		Book 6, P. 57, in the Regis- ter's Office-of-Hamilton Co.,			vide for Proper Safeguards for the Public.	_385	
		Tenn., in the Amount of \$500.0					
		ATTORNEY (COUNTY) LEON DAVIS DISCHA Motion-That Attorney Leon Davi			,		
		one of the assistant County					
		 Attorneys, be discharged from this position, and be paid two 	: I				Carter Control of the
		weeks severance salary.	309				
		-ATTORNEY_(COUNTY)_WARD_CRUTCHFIELD EMPLOYED:				· · · · · · · · · · · · · · · · · · ·	
		Motion-That Ward Crutchfield b	e	 :			
		employed as an assistant Count			t .		
		Attorney to replace Leon Davis					
-		year. AMENDMENTS TO COUNTY ZONING REGULAT	309		tt		
M- 444 1		AMENDMENTS TO COUNTY ZONING REGULAT Motion-Authorazing_the_County-			r		
		Manager to have the proper advertisement made giving notice			e walkanistando entre many aliandraphismo. Anthonis est manifestatura est manifestatura destatura est manifestatura est		
		of said proposed amendments,	·c.				
		as is required by law. August-18;-1971-	310				
•		AUDITOR FOR COUNTY EMPLOYED-MR.					
***		DONALD EUGENE DOWNEY:	`				
7	· · · · · ·	<pre> Motion-To employ-MrDonald Eugene Downey as County Audi-</pre>		,	**************************************		\$ 1 m
		tor, at a salary of \$14,000.00					
		per year. ALCOHOLIC REHABILITATION CAR:	_313				· · · · · · · · · · · · · · · · · · ·
	444.	Resolution-Accepting Bid of Forrest Cate Ford, Inc. for					Control of any state of the control
		one New 1971 Model 4 Door					,
		Sedan for the Alcoholic Re- habilitation Officer in the	Carrie Arrain Advant - Address				
		Amount-of-\$3098.37	315 -			· · · · · · · · · · · · · · · · · · ·	
	م المارية ا	September 1, 1971 AFCO CONSTRUCTION COMPANY:			nur - autom natur natur konsulaturantur vin di salatam Nobelja, aprotospan, kan nobelja, konjustova automati s		
		Resolution-Accepting Bid of					
		AFCO Construction Co. for Cor struction of "Trusty's Shack" at the Silverdale Workhouse	-		Company of the Control of the Contro	· · · · · · · · · · · · · · · · · · ·	· production of production of
.		at the Silverdale Workhouse in the sum of \$14,400.00.	322	.			
	•	·					<i>d</i>

		october 7, 1970			November 4, 1970		
		AIR POLLUTION:			ATLAS CHEMICAL INDUSTRIES:		
		Resolution-To Amend a Regulation Entitled: "A Regulation for Air			Motion-To deny the petition of		
	,	Conservation and the Prevention			Atlas Chemical Industries for		
		Abatement and Control of Air			Conditional Permit to construct and-operate-a-mixing-and-pack-		_
		Pollution: Creating an Air Pol-			aging plant (mixture of ammon-	`	
· · · · · · · · · · · · · · · · · · ·		<pre>lution Control Authority and Prescribing Its Powers and Dutie</pre>	-s:		ium nitrate and diesel fuel oil	l*	3
		and Establishing Standards,			a-low-grade-explosive)-on-their	t i	-
		Rules and Regulations for the			property in Ooltewah: -AMENDING-GENERAL-FUND-BUDGET:	30	_
		Abatement and Control of Air			Resolution-To Amend the General		
		Pollution-and-Providing-Penal- ties for Violations Thereof."	1		County Fund Budget by Adding:		
······································		APPROVAL OF STANDARDS FOR POLICE &			Miscellaneous-Appropriation- \$80.75	34	
· · · · · · · · · · · · · · · · · · ·		_DEPUTY_SHERIFFS:			December 2, 1970	34	-
		Resolution-Standards for Select: and Training of Police Officers	1 - 1		_AMENDING_GENERAL_FUND_BUDGET(CORA_		-
		and Deputy Sheriffs in accordance			LEE RAINES):		. .
	1	with Chapter 575, Public Acts of	e l		Resolution-To Amend the County 'General Fund Budget by Adding:		
		ALLISON MOTOR & EQUIPMENT COMPANY:	1-		Miscellaneous Appropriation.	68	
		Resolution-Accepting Bid of			ALSOBROOK, CHARLES L.:		
		Allison Motor & Equipment Co			Resolution-Authority_to_Accept		,
		for (3) 1971 GMC ½ ton Pick-up			Offer of H. Dean Gross, Charles		
	,	Trucks for the Highway & Mainte nance Departments in the Amount			A. Lee, Charles L. Alsobrook & Danny J. Rowland to Purchase		
		of \$7296.00.	4		Lot 12, Block 40, Ward 12, Van		
		ARLINGTON_PLAN:			Demans_Subdivision	 -70 -	-
		Resolution-Authority to Accept Offer of A. J. Hamler and wife,			December 16, 1970 AMEND RESOLUTION DATED AUG. 5,1970:		
		Daisey L. Hamler to Purchase Lo	'l		Resolution-To Amend Resolution		
	21	13, Bl. 2, Ward 19, Arlington			Dated August 5, 1970: Decrease		
AND DESCRIPTION OF THE PROPERTY OF THE PROPERT		Plan, Reeves Tax #172-3-10A,			Federal Programs-Summer Camping	ରେଟ ନ୍ୟୁକ୍ତ ହ	
· v. ,		as Shown in Plat Bk. 4, P. 2-5, in the Register's Office of			Program \$4,200.00 in School Fund. Increase Federal Program	<u></u>	-
		Hamilton_County,_Tennin_the			Summer_Camping_Program_\$4,200.00		
		Amount of \$165.00.	11		in 89-10 Fund.	80	
		Resolution-Authority to Accept Offer of A. J. Hamler and wife,			-ALLEN, WILLIS=TAX-EXEMPTION: Resolution-Authority to Grant		
Managarina sa	,, <u>,,,,,,,,,,,,,,,,,,,,,,,,,,,,,,,,,,,</u>	Daisey L. Hamler to Purchase	ļ		Twenty-five Thousand Dollars		
		Lot-l1,-B12, Ward-19,-Arling-	1 1		(\$25,000.00)-Maximum-Exemption-		
		ton Plan, Reeves Tax #172-3-10,			from Taxes on the Property of		.
		as shown in Plat Bk. 4, P. 2-5, in_the Register's Office_of			Willis Allen in Accordance with Tenn. Code Annotated 67-509		
		Hamilton County, Tenn. in the			with Amendments Adding Exemptio	ns	
		Amount-of-\$110.00.	12-		to-Disabled-Veterans.	-84-	-
		October 21, 1970 AMENDING ZONING REGULATIONS FOR			January 6, 1971 ADDITIONAL COUNTY ATTORNEY:		~
		-DAY-CARE-CENTERS-&-HOMES:			Resolution-(No-Heading)To-		
		Resolution-A Resolution Amendin	T		employ an additional County		
		the Hamilton County Zoning Regu	1 .		Attorney-for Sheriff's Office.	97	
		lations_to_Permit Day_Care_Cent and Day Care Homes Under Certai	1		ASSISTANT COUNTY ATTORNEY (WALTER L Motion-That Mr. Walter Lusk,	USK):	
		Conditions in Residential Zones			attorney, be employed as an		
		AMENDING SCHOOL FUND BUDGET:			Assistant County Attorney, at		
		To Amend the School Fund Budget			a retainer of \$10,000.00 a year_to_defend_the_Sheriff_and_	ļ	
		Instruction \$126,000.00	,		any deputies against law suits		
		Attendance Service 1,000.00			filed in cases pertaining to th	e —	-
		Capital_Outlay190,000.00		<u> </u>	performance of their duties,		
		\$317,000.00 AMENDING GENERAL FUND BUDGET:	20	·	etc. in keep ing with Resolutio	n 98	
		Resolution-To Amend the County			January 20, 1971		
		General Fund Budget by Adding			APPLICATION FOR JAIL FUNDS: Resolution-A Resolution Auth-		
		or-Deducting-the-Following: Add-Health Department-TB Project			orizing the County Judge of		
		\$105,376.00			Hamilton County to Make Appli-		
		Add-Health_Department-Immunicat	ion_		cation for Funds for Planning &		
4.		Project-Federal 8,764.00 Deduct-Health-Department-			the Construction of a County Jail-to-the-Tennessee-Law-En-		
		County-wide Family Planning-	21		forcement Planning Commission,		
		Federal (4,521.00)			& the Law Enforcement Assistance	1	
		\$109,619.00	=		Administration, under the Omni- bus Crime Control & Safe Street		-
		AUSTIN MOTORS, INC.: Resolution-Accepting Bid of		<u> </u>		105-	-
		Austin Motors, Inc. for Three	.		APPOINTMENT OF CHAIRMAN (BEER BOARD)):	
		(3) 1971 ModelAutomobiles for			Resolution-Setting the Terms of Service for Members of the	1	
		the Cheriff's Department in the	1 :		Hamilton County Beer Board &		
	ļ	Amount of \$7907.09.	21		Providing for the Appointment		-
				. ,	of its Chairman.	107	
							
					<u> </u>		
			•				
	16				•		

		, and the second	l l				•
			,				
		October 7, 1970			December 16, 1970 (Con't.)		
1		BONDS TERRACE SUBDIVISION:	-		BUILDING NEEDS FOR COUNTY SCHOOLS-		
	_	Resolution-To Abandon A Drain- age Easement Between Two Lots.	2		_PROJECTION:		
		BUSH, WILMA LOUISE:			The Hamilton County School Boar presented a Projection of Build		
		Resolution-Authority to Accept			ing Needs for Hamilton County		
		Offer of Wilma Louise Bush to Purchase Lot-31, Bl. 2, Ward			Schools in the amount of \$8,054,000.00. (Projection-not-	·	
		18, Johnson's Revised Addition	,		for copy, but filed with these	,	
		to St. Elmo, Reeves Tax #171-	Ì		Minutes.)	81	
		14-3, as shown in Plat Bk. 5, P. 6, in the Register's Office	;		BRAMMER, DOROTHY P REGISTER: Report for November, 1970.	90	
		of Hamilton County, Tenn. in			January 6, 1971		
		the Amount of \$350.00. \ BEYER, ARNOLD W. & CAROLYN STEPHEN	9 5	 	_BISHOP, MRSBRUCE: Motion-To confirm the appoint-		
eser in	carcinamica e	BEYER:		 	ment-of-Mrs. Holbert-Law-as-a-		Section 1. The section of the sectio
\		Resolution-Authority to Accept Offer of Arnold W. Beyer & wife			member of the Juvenile Court		
		Carolyn-Stephens Beyer to Pur-	-,		Commission to fill out the un- expired-term-of-MrsBruce		
		chase Lots 21 & 22, Bl. 27,			Bishop.	100	
		Ward 17, C.L.L.I. RY #1, Reeve Tax_#30-8-1_& #30-8-2, as	5		BIDS TO BE SUBMITTED TO COUNCIL BEH TIME FOR VOTING:	ORE	
		shown in Plat Bk. 3, DP. 33,			Resolution (NO HEADING): Bids		
		in-the-Register's-Office-of-		,	to be submitted to members of		
		Hamilton Co., Tenn. in the Amount of \$403.32.	10		the County Council 10 days be- fore time for voting on them.	101	
<u>.</u>		BRAMMER, DOROTHY P REGISTER:	17 -	 	January_20,_1971		
		Report for September, 1970. October 21, 1970	17-A		BOND CERTIFICATION (GENERAL IMPROVEMENT, Series 1970):	3-	
· A		BUDGET (SCHOOL) AMENDED:	·		Motion-That the certification	,	
Ì		Resolution-To Amend the School Fund Budget by Adding the			with respect to the sale and		
		Following:			award-of-the-\$2,000,000.00 General Improvement Bonds,		
	· • · · · · · · · · ·	Instruction \$126,000:00	- 2	<u></u>	Series 1970, be made a part of		
		Attendance Service 1,000.00 Capital Outlay 190,000.00		 -	the Minutes of this Council. (Photostat of Certification)	105_ 105-A	
		\$317,000.00	20	<u> </u>	BRAMMER, DOROTHY P. REGISTER:	103-A	
		BUDGET (COUNTY GENERAL) AMENDED: Resolution=To-Amend the Count	у		Report for December, 1970.	107-B	
	\$11.00a. ayaşını	General Fund Budget by Adding		<u> </u>	BEER BOARD TERMS OF SERVICE: Resolution-Setting the Terms—		Table Control of the
	,	or deducting the following:			of Service for Members of the		
		Project \$105,376.00			Hamilton County Beer Board & Providing for the Appointment		
,		Add-Health Department-			of its Chairman.	107	
		Immunization Project-Federal 8,764.00	,	l	February-17,-1971		
		Deduct-Health Department-	K a-11-18-18-18-1 -2		Resolution-To Declare Battle-		
· • · • · • · • ·		County-wide Family Planning- Federal (4,521.00)	- 21		field Trail A District Road.	117	Parameter applicable a desire is to be trader a deal approximation of the second section of the section o
		Nov. 4, 1970 \$109,619.00	<u> </u>		BOOKER, JIME (SUPT OF CO. PARK): Motion=to-employ=MrErnest		
		BUDGET (COUNTY GENERAL) AMENDED:			Barker as Supt. of the Hamilto	n	
		Resolution-To Amend the Gen- eral_County_Fund_Budget_by			Co. Park.Mr. Jim Booker was nominated as Supt. of the Park		
		Adding:			On Roll Call vote, Mr. Jim	•	
		Miscellaneous Appropriation			Booker was elected Supt. of		
		\$80.75 November 18, 1970	34		the Hamilton County Park to serve at the present salary		
		BENNETT, MRS. LENA PICKETT & AMY-	L 		<pre>designated-for-this-particular</pre>		
		PICKETT:	4-		POST. BARKER, ERNEST (ASS'T. SUPT. OF WH	118	
	, <u></u>	Resolution-Authority to Accep Offer-of-Amy-LPickett,	L		HIGHWAY DEPARTMENT:		
		Single, & Mrs. Lena Pickett				1	:
		Bennett, Married, to Purchase Lot_83,_Ward_13,_Lee_Allen			Barker as Ass't. Supt. of the White Oak Highway Department,	N. Tarak	
 (144 / 154		Subdivision, as shown in Plat			and that Mr. Hoyt Branham be m	1	h. h.
		Bk, P, in the Reg-			BRANHAM, HOYT (SHOP FOREMAN):	1-18-	
	·	ister's Office of Hamilton County, Tenn. in the Amount			Motion-to employ Mr. Ernest		, ,
		of-\$627.72.	<u></u> 52	 	Barker_as_Assistant_Suptof	·	
		BOYCE TOWN: Resolution-Authority to	·-		the White Oak Highway Dept., & that Mr. Hoyt Branham be made		
		Accept Offer of William L.	. 		Shop Foreman.	118	
		Thomas to Purchase Lot South25_feet_of_15,_Block_5,_Boyce			March 3, 1971 —BLAND, WYNSTON E., SR.:		
		Town, as shown in Plat Bk	,		Resolution-Rezoning from Local		C-144
		P, in the Register's Offi	се		Business District to General		
•••		of Hamilton_County, Tennin_ the Amount of \$200.00.	54		Business District a Tract of Land Being Tracts 2, Part of		-
		BRAMMER, DOROTHY-P REGISTER			4,6,8, Tracts-10, 12, 14, 16,		
		Report for October, 1970. December 16, 1970	57	 	18, & Part of 20 of Lee Park-	124	
		December 16, 1970 BLACKMON, BRETTON-M.:			wayBURNS,-WILLIAM-L&-DORIS-K.:	124	
		Resolution-Rezoning from	,		Resolution-Authority to Accept		
		Agricultural District toUrban_Residential_District_a			Offer of Wm. L. Burns & wife, Doris K. Burns to Purchase Lot		
			s		22, Bl. 5, Ward 15, Belvoir		:
		Tract of Land Being the Len G. Robinson Tract and a Part	78		Park, Reeves Tax #97-1-6, as	131	1
·· ,		of the Perry Robinson Tract.	/ 0		shown in Pl. Bk. 8, P. 49, in the Register's Office of Ham.		H
	··· ••				Co., Tenn. in the Amount of \$	200.00	

			.way 5 1071	
	March 3, 1971 (Con't.)		'May 5, 1971 BROWNTOWN ROAD REZONING:	
	BEER BOARD MEMBER ELECTED TO FILL CHIEF RAY EVATT'S POST:		Resolution-Rezoning from Agri-	
	Motion-That Mr. Tom Prestwood be elected as a member of the		cultural District to Rural Resi-	-
,	Hamilton County Beer Board,		Land located on the North side	
	filling the post formerly occupied by Chief Ray Evatt, and	3	of Browntown Road West of theintersection_of_Old_Dayton_Pike	
	that Judge Frost write the		and Browntown Road. 208	
	deceased-s-wife-a-letter-of appreciation for the service		BUDGET AMENDMENTS: Resolution-To Amend the 89.10	
	rendered on this Board.	133	Fund Budget as Follows: 211	
	BOOKER T. WASHINGTON STATE PARK: Motion-That the County Manager		Increase-ESEA-Title-I\$433,011.00	-
	request-that-the-Ooltewah-		Increase ESEA Title II	
	Georgetown Road from Highway #1 to the Mayhan Gap Road, and the	1		
	Champion-Road-from-Highway-#58- to the Booker T. Washington		Resolution-To Amend the School	
	state Park be improved under		Fund Budget as Follows: 211 Increase Head Start \$186,476.00	
	the Federal Secondary Road System.	134	Increase Y.O.P. 4,832.00	
	BRAMMER, DOROTHY-PREGISTER:	124	Resolution-To Amend County	
	Report for January, 1971 March 17, 1971	151	General Fund Budget by Adding	
	BROOKSIDE-DRIVE:		the Following: Miscellaneous Appropriations	
,-	Resolution-To Declare Midfield Drive, Brookside Dr., Edgefield		in the Amount of \$705.84	
	Dr., Edgefield Court, Dalefield		Unclaimed Funds of Elizabeth 212 Corry-Zinderstein \$352.94	
	Lane & Glenfield Lane District Roads-2nd-Class.	-1-56	Unclaimed Funds of Margaret	
	BRADLEY, CHARLES NORMAN & FRANCES:		Corry Farron 352.92 Resolution-To-Amend-the-County	
	Resolution-Authority to Accept Offer_of_Charles_Norman_Bradley	y	General Fund Budget by Adding	
	& wife, Frances W. Bradley to		the Following: Miscellaneous Appropriations in the Amount	
	Purchase Lot 6, Block 15, Ward 12, Cagles 2nd Addition, Reeve	1 1	of \$1,188.50, Unclaimed Funds	
	Tax #12-21-5, as shown in Plat		BALANCES TRANSFERRED:	
	Book-4-Page-22-in-the-Register Office of Hamilton County,	rs	Resolution-Authorize Transfer	
	Tennessee in the Amount of	150	of Unencumbered Balances. 213 BOUNDARIES FOR VOTING PRECINCTS: (CITY)	
	\$100.00. BOLILES, DAVID:	158_	Resolution-To-Change-the-Exist ing Boundaries of the Fourteenth	
	Resolution-Authority to Accept Offer of David Boliles to Pur-		Ward Within the City of Chatta-	
	chase Lot 3, Bl. M, & Lot 4,		nooga: to Authorize the Hamil- ton County Election Commission	
	BlG,-Del-Ray-Park,-as-shown- in Plat Book 11, P. 15, in the		to make said Changes upon the	
	Register's Office of Hamilton		Official Map Heretofore Adopted and to Designate the said	
	County, Tennessee, in the Amount of \$816.00.	160	Boundary Changes by Map & to Record Said Map with the County	_
	BUDGET_AMENDED_(GENERAL_FUND):		Court Clerk. 215	_
	Resolution-To Amend the County General Fund Budget by Adding		BOUNDARIES FOR VOTING PRECINCTS: (EAST RIDGE)	
	the Following: Miscellaneous		Resolution-To-Change-the-Exist	
	Appropriation in the Amount of \$124.00, Tax Refund.	161	ing Boundaries of the Voting Precincts within the City of	•
	BRAMMER, DOROTHY-P REGISTER:		East_Ridge_&_to_Increase_the	
:	Report for February, 1971. April 7, 1971	165	number of Voting Precincts from Three (3) to Five (5); to Auth	
·	AMERICAN_HOME_BUILDERS, INC.:		orize the Hamilton County	12.50
	Resolution-Rezoning from Agri- cultural-District-to-Urban	· · · · · · · · · · · · · · · · · · ·	Election Commission to make said-Changes upon-the-Official	
	Residential District@a Tract	174	Map Heretofore Adopted & to Designate the said Boundary	. ose y
	of Land Being the NW 91' of Lots-3,4,5-&-All-of-Lots-26-&-		Changes_by_Map_&_to_Record	
	27 of Chattanooga Garden Farms		said Map with the County Court Clerk. 215	
	MR. NOBLES' OFFICES:		June 2, 1971	
	Resolution-Accepting Bid of Ownbey-Sheet-Metal-Cofor-two		BORK MEMORIAL HOSPITAL TRUSTEE: (Harry-White)	
	Air Conditioners to be Install		Motion-That Mr. Harry White be	_
E. Commission of the second commission of the	ed in the Amount of \$5675.00. One-5-Ton-Unit-for-MrsHixson	's	appointed to the Board of Trus- tees of Bork Memorial Hospital	
	Office in the Amount of \$2275.		for a term of four (4) years. 238 BETTIS; JIMMY-C::	
The second secon	and One 7½-Ton Unit for Mr. Noble's Office, in the Amount.		Resolution-Rezoning from Agri-	
	of \$3400.00. April-21,-1971	174	cultural District to Local Bus- iness District a Tract of Land	
	BREWER, JESSE DAN:		Located at the Southwest inter-	
	Resolution-To Amend the County General-Fund-Budget-by-Adding-		section of Bramlett Road and Ware Branch Road, Also Known as Old	
	the Following: Miscellaneous		Birchwood Road. (DENIED) 239	
	Appropriations in the Amount of \$6.90.	184.	BUTLER, WAYNE A. & H. CHARLIE HOLDER: Motion-And when no one appear-	
			ed in the interest of said	
and the second s	entakan kentah mentahan dibantah bendara Persakan dibantah sadikatan sadik and sentengan sasi mela sadakan menganjan saga saga sesaga se		cause, the Council voted unan- imously to DENY the petition of	-
V			Mr. Wayne A. Butler & Mr. Chas.	5
			Holder, to approve a Cond. Permit	•

					•		
		June 2, 1971 (Con't.)			Sept. 15, 1971 (2:00 P.M.)		
		to erect a three unit apartment			BUSH FAMILY PROPERTY (FOR PARKING FA	CTLTTT	ES) ·
1		on-Austin-Drive. (DENIED)	240	II	Motion To authorize the County		
	1 - 1 - 1 - 1 - 1 - 1 - 1 - 1	June 16, 1971 BUSINESS ACTIVITIES TAX:	~~~		Legal Dept. to take legal action		
· 1		Resolution-Resolution_for_Levy-			if necessary to acquire for parking-facilities-for-the-		
		ing of Local Business Activitie	s		Regional Health Center the prop-	-	
		Tax. BRAMMER, DOROTHY P REGISTER:	249		erty located at the southwest		
		Report for May, 1971.	256	<u> </u>	corner_of_East_3rd_Street_& Palmetto Street.	381	
		June-28, 1971 BUDGET FOR 1971-72 ADOPTED:	· · · · · · · · · · · · · · · · · · ·		BENTON OIL SERVICE:		
· ·	:	Resolution-Adopting Budget	-		Resolution-Accepting Bid of Benton Oil Service For #2 Heat-		
		Covering_the_Fiscal_Year_1971-7			ing-Oil-for-the-School-Term-of-		
		for Hamilton County, Tennessee. July 21, 1971	271	<u> </u>	1971-72 Delivered to Hamilton		
		BUILDING CODES:			County Schools & the Chambliss Home_in_the_Amount_of_\$.1325		
		Motion-At the direction of			per Gallon.	383	
		<pre>Judge-Frost, copies-of-the following Building Codes are to</pre>			-BRAMMER, DOROTHY-P REGISTER: Report for August, 1971	393.	
		be filed with the County Court			Report for August, 1371	355.	
•		Clerk:	· · · · · · · · · · · · · · · · · · ·				
. + -2		Southern Standard Plumbing Code of 1967.		 		,	
		Southern Standard Electrical	·				
		Code of 1968. Southern-Standard-Gas-Code-					
		of 1969.					
		Southern Standard Building Code_of_1969.	20.2				
		BLANCHE ROAD:	_283				
	C /************************************	Resolution-To Declare Blanche					
		Road A District Road. August 4, 1971	_286				
.		_BANKS_ROAD_(AT_EBRAINERD_ROAD):					
(14 - 14 - 14 - 14 - 14 - 14 - 14 - 14 -		Resolution-Rezoning from Agri-		ļ			
		cultural to Rural Residential District a Tract of Land Locat-	· •				
		ed in the 9300 Block of East	,				
7 TO 1000		Brainerd-Road, Being-on-the-N. Side of E. Brainerd East of					
1 3 (#####) 984 214	: *************************************	Banks Road.	289	ļ			
,		BRANDON, CHARLES_W.:	· · · · · · · · · · · · · · · · · · ·			· C	
	-	Resolution-Authority to Accept Offer of Charles W. Brandon to				-	
	4	Purchase Lots 10 & 11, Thurmans			•		
		Subdivision, Ward 18, Reeves Tax-#182-4-5-&-#182-4-6; as	304				
		shown in Plat Bk. 3, P. 29, in					
		the Register's Office of Ham-			· · ·		
****		ilton_County,_Tenn.,_in_the_Amo	Junt				
		BAY HILL DRIVE:					-
	a	Resolution-To Declare Bay Hill Drive, Sequoyah Terrace &					
		Joseph-Terrace-District-Roads-	3 07			·	
		BONDS FOR EXCAVATIONS: Resolution; To Require Permits		<u> </u>			
		& Posting of Bonds Through the		, : 			3
		County Engineer's Office by All persons, Firms, or corporations			1		
		Prior to Any Excavations Being			•		
		Made in a County Road: To Pro-			i		
		vide_Specifications_&%Regula tions for Repairs: To Provide					
		for Forfeiture of Bond: And to	•			1.	C
		Provide for Proper Safeguards for the Public.	308;	 			
		August 18, 1971					
· 19	·	BOARD OF EDUCATION TO BRING SUIT	o-1				
1.00 A.000 0.00 0.00 0.00 0.00 0.00 0.00		(RE:THE VALIDITY OF ANNEXATION -PROGRAM.):					
		Motion-To grant the request of					41
		Dr. Sam McConnell for the approval-of-the-Council-to-					
		notify the Hamilton County			ex ,		
		Board of Education, that if it			<u> </u>		
		were determined necessary suit might be brought in the name or		- ,		! <u></u>	-
		Hamilton County, to challenge	Marin maker desiraksi siraksi sepaksi s				Company of the Compan
		the validity of a Chattanooga annexation proposal which would	i				
11		annexation proposal which would leave-certain-schools-in-the					
		area under the county's juris-	المنتسدي المداهد				
		diction.	314				
-,		ana. Inggarangan dalamban parabaran sa anakaran kana kana banda banda banda banda banda banda banda banda bara V	· · · · · · · · · · · · · · · · · · ·				Principalitation of the state o
	present the party of the		·				1
*			. 4. 14. 14. 1 . 2				
11		•		H			İ

		BILLS (HOUSE)			BILLS (SENATE)		
5-0		April 21, 1971					
		BILL (HOUSE) NO. 185, CHAPTER NO. 55, PRIVATE ACTS OF 1971 (RE:					
		NUMBER OF JURORS TO BE IMPANELED):	:	c			-
		Resolution-Ratifying and Approving-House-Bill-No185, Chapter				r' squala e pythila i sirillan a.	-
		No. 55, Private Acts of 1971. BILL (HOUSE) NO. 202, CHAPTER NO.	183	· !			
	!	_53,_PRIVATE_ACTS_OF_1971_(RE:_COM=_	r 				ļ
	o * : 	PENSATION OF ELECTION OFFICIALS): Resolution-Ratifying and Approv		e p artie de ré que de mandidac e.			-
	·	ing House Bill No. 202, Chapter No. 53, Private Acts of 1971.	184				ļ
	· · · · · · · · · · · · · · · · · · ·	June-16; 1971				c managers on the	
		HOUSE BILL NO. 939, CHAPTER NO. 135 PRIVATE ACTS OF 1971 (RE: COMPENSAT					
		-FOR-JUDGES)-(-PHOTOSTAT-P-250-A)- Resolution-Tatifying & Approvin	а а	·			
		House Bill No. 939, Chapter No.					
	1 	135, Private Acts of 1971. HOUSE BILL NO. 937, CHAPTER NO. 134	250 ,	- (1			-
		-PRIVATE-ACTS-OF-1971-(RE:BUILDING ELECTRICAL, PLUMBING & GAS CODES)	,				ging gare new
		(PHOTOSTAT P. 250-C)					-
		Resolution=Ratifying-and-Approving House Bill No. 937, Chapter					gp/
		No. 134, Private Acts of 1971. HOUSE BILL NO. 812, CHAPTER NO. L48					
en epinetineanimenten in pro- de materiale inclusive de l'accession de l'accessio		PRIVATE ACTS OF 1971 (RE: SECRETARY	_				
		-STENOGRAPHER-FOR-OFFICE-OF-ATTORNEY GENERAL) (PHOTOSTAT P. 250-E)	· 				
		Resolution-Ratifying and Approv ing-House-Bill-No812,-Chapter					
To the Committee		No. 148, Private Acts of 1971.	251				
		HOUSE BILL NO. 1381, CHAPTER NO. 19 PRIVATE ACTS OF 1971 (RE: TEAM					
		EVALUATION CENTER FOR HANDICAPPED -CHILDREN) - (PHOTOSTAT -P - 252-A)				.~.	
		Resolution-Retifying and Approv		107			
S. water from the same control of the same and the same a	J	ing House Bill No. 1381, Chapte No191,-Private-Acts-of-1971		· · · · · · · · · · · · · · · · · · ·		. :	
							Capple - No. Salestone
-	·					~	_
· · · · · · · · · · · · · · · · · · ·			· · · · · · · · · · · · · · · · · · ·				
Communication of the Communica							
	(2 111) 						
				: 7			
***							·
				`			-
					The state of the s		-
				,,			-
			**************************************	4			-
S. B. S.					Televisional del minimization del minimization del manimization del manimi		
New York Committee of the Committee of t				esame gangina des	CONTRACTOR OF THE PROPERTY OF		
مان در ایک ایک ایک مستقدر در د		CONTRACTOR OF THE CONTRACTOR O	cept of thinks		the commonwhater of the common way of the common for the common section of the common se		
is a second of the second of t		The stage of the following the stage of the			ent an ottomostiko et oli solahan ola oli sa saman kaki oli oli salah oli salah oli anak oli saman anak oli se		
			, desages - commercial ex-				
				والمستومدي والموادي			
				City - Administrative Co.			
		The state of the s		damanan a yaka s	a see committee can capacita a committee and an analysis of the committee		
							-
			, ,				1
.	t	I ,	I	II	l	1	II .

		BONDS & BORROWING_				,	
ž.		October 21, 1970					
		GENERAL IMPROVEMENT BONDS:					
	· · · · · · · · · · · · · · · · · · ·	Resolution-Title-Initial Reso-lution Authorizing the Issuance					
		of \$2,000,000.00 General Im-					
		provement_Bonds_of_Hamilton County, Tennessee.	19	<u></u>			
		November 4, 1970 GENERAL IMPROVEMENT BONDS:					
·		Resolution-Providing the Detail	1				
	·	ment Bonds, Series 1970, of					
		Hamilton County, Tenn., Author-			-		
		<u>izing and Directing the Sale</u> Thereof and Levying Taxes to					
·		Pay-the-Principal-of-and-Inter-	34				
		est on said Bonds. January 20, 1971	34				
		CERTIFICATION_OF_GENERAL_IMPROVEME BOND SALE AND AWARD (Series 1970):					
		Motion-That the certification					
		with respect to the sale and a of the \$2,000,000.00 General	ward				
		Improvement-Bonds, Series-1970	,				
		be made a part of the Minutes of this Council.	105				
		(Photostat-of-Certification) February 3, 1971	105-A				
		CAR FOR SHERIFF'S DEPARTMENT:	,		,		
		Resolution-Accepting Bid of Forrest Cate Ford, Inc. for			,		
-		One-New-1971-Police-Car-for-th	e				
		Sheriff's Department in the Amount of \$3,170.34.	110				
		August 4, 1971 BORROWING \$600,000.00:					
		Resolution=Authorizing Hamilto	n				
* ************************************		County, Tenn. to Borrow the Sum of Six Hundred Thousand					
· · · · · · · · · · · · · · · · · · ·		Dollars-(\$600,000,00)-of-which					<u></u>
		Sum \$200,000.00 will be Borrov ed from American National Bank					
Commission of the Commission o		& Trust_Coof_Chattanooga, Chattanooga, Tenn., \$200,000.0			·		
	<u> </u>	from Hamilton National Bank of	1			·	 -
		Chattanooga, Chattanooga, Tenr and \$200,000.00 from Pioneer					
	· · · · · · · · · · · · · · · · · · ·	Bank, Chattanooga, Tenn., said	 				remain to
		Borrowing to be upon Notes to be Signed by the Co. Judge &	0			~~~~	
		the Co. Court Clerk of said Co. with Seal Attached and to				· 	
		Authorize-the-Renewal-of-such-				o	
		Notes, in Accordance with Sections 5,6 and 7 of Chapter					
:		358-of-the-Public-Acts-of-1957	1	- 14-1		·	ļ
		of the General Assembly of the State of Tennessee.	292			« -	
				· 			
						(
				<u> </u>			
						·	
						« .	
						s 	_
			Para de la constanta de la con		•	· 	 -
	·						
						·	-
							
			»			· 	ļ
							ļ. <u></u>
() - The company of						-	Company and -
						. .	
						·	
						(
	 					3	a
en - Commission de la commissión de la c							1
4.	1		[ll			1

			ŧ				
		April 7, 1971			August 18, 1971		
		BAILEY, CHARLES E., JR:		· · · · · · · · · · · · · · · · · · ·	BRYANT ELECTRIC SUPPLY:		
		Resolution-Rezoning-from-Agri-			Resolution=Accepting_Bid_of	- maga	
		cultural District to Urban Resi- dential District a Tract of Land			Thurman Bryant Electric Supply for the Purchase of Various	•••••	
		Being the NW 4 of Section 23,			Light Bulbs.	s agr	
		Township 6, North 2 South, Range			September 1, 1971		
		District.	178		BLACHLEYS SUBDIVISION: Resolution-Authority-to-Accept-		
	ĺ	BUDGET HEARINGS:			Offer of Scott-Schroeder Land-		
		Judge-Chester-Frost-announced that the Budget Hearings will		· · · · · · · · · · · · · · · · · · ·	scape Co., Inc., to Purchase	To Company of the Com	
		be started on June 1,2,3 & 4 of	n.		Lot_22, Ward_11, Blachleys Sub- division of Ridgedale, Reeves		-
		1971, for-the-new-fiscal-year	179		Tax #106-23-6, as shown in Plat		
		April 21, 1971	1/3	,	Bk. 1, P. 16, in the Register's Office of Hamilton County, Tenn		
		BOUNDARY_CHANGES_FOR_PRECINCTS:	· · · · · · · · · · · · · · · · · · ·		in-the-Amount-of-\$235.00.	-326-	
		Motion-To delay until May 5, 1971 any action on a proposal		c 	<u> </u>	<u> </u>	-
		to change Precinct Boundaries					
		in the City of Chattanooga & the Town-of-East-Ridge, and		·			
		other changes in a number of					n de amount ou
		places. -BUDGET-FOR-HEALTH-DEPARTMENT:	182		·		
		Motion-to acknowledge receipt			•		
		of & to consider the Health Dept. Budget for 1971-1972, in	, , , , , , , , , , , , , , , , , , , 	(To the second se		
		the Amount of \$611,280.00.	183		t		
		-BURROUGHS-CORPORATION-(CHECK-SIGNER) Resolution-Accepting the pro-)··• :				
		posal of the Burroughs Corpora-		: 			
4 h		tion_for_a_Check_Signing_Machine in the Amount of \$2,112.75.	≘ 183	-			
		BACON, REED-L. & BESSIE-W:	103	r s - 2 - 2 - 2 - 2 - 2 - 2 - 2 - 2 - 2			
		Resolution-Authority to Accept Offer of Reed L. Bacon & wife,		·· 			
		Bessie-Wto-Purchase Pt. SE 25					
		of SW 25 Sec. 9 T2-R3, Reeves No. 3249-24-1 in the Amount of	******				
		\$200.00.	185		1		
		BRAMMER, DOROTHY P REGISTER:	-198-				
		May 5, 1971	~1 3O~				
		BROWN, BERNARD H. & JACK MAYFIELD:		: 			
1.		Resolution-Rezoning from Agri- cultural to Rural Residential	 -	s , , , , , , , , , , , , , , , , , , , 	*		
		District a Tract of Land Locat-		7			
		ed on the North Side of Fuller Road some 2380' East of East	 .		•		 -
· · · · · · · · · · · · · · · · · · ·		Brainerd-Road.	-208-	. 	1		
		May 19, 1971 BRAMMER, DOROTHY P REGISTER:	 -				
		Report-for-April,-1971	-222	s			
		June 2, 1971 BUDGET AMENDED:			·		 :
		Resolution-To Amend the County					
	'	General Fund Budget by Adding or Deducting the Following:			- •		
		Add-Health DeptImmunization			•		
		Project Federal \$6,700.00 Deduct-Health DeptCounty_Wide					
		Family Planning Federal					
		(41.00) \$6,659.00	242			· · · · ·	
		June 16, 1971		-			
		BOWMAN, BOBBY J. & WIFE, MONTEEN		· 			CM A
		SMITH BOWMAN:		· · · · · · · · · · · · · · · · · · ·			
	-	Resolution-Accepting the Bid of Bobby J. Bowman & wife,	254				
		Monteen-Smith-Bowman-to-Pur-		().			
		chase all of Lots Nos. 786 thru 794, Mission Ridge Land Company					
		Addition.	3.5				
		August 4, 1971 -BRAMMER, DOROTHY-P REGISTER:	,			3 · · · · · · · · · · · · · · · · · · ·	_
		Report for June, 1971	309-1 309-1				
		August 18, 1971					
		BID FOR SALE OF DEPT. OF EDUCATION		o	:		
		PROPERTY: Motion-To authorize the County					
		Manager to advertise for bids	·····			İ	
······································		for the sale of surplus Prop- erty of the Dept. of Education	l				
		located-on-Bonny-Oaks-Drive.	-314				<u> </u>
<u>.</u>				SM200	•		11-
				· 		-	

• - -

All I		<u> </u>	11	1		
				·	,	
	October 7, 1970			November 18, 1970 (Con't.)		
	CHATTANOOGA LAND COMPANY: Resolution-Authority to Accept			CLCIRY #1 SUBDIVISION:		
	Offer of Frank L. Raymore to			Resolution-Authority to Accept Offer of Chas. H. Friddell &		•
1 Table 1	Purchase-Lots-9-through-13,			wife, Callie-Lee-Fridell-to-Pur-		
:Sharker	Chattanooga Land Company, Divis	-		chase-Parcel #1, Lots 17 & 18,		
	ion #4, Ward 14, Reeves Tax #53-2-26, as-shown in Plat Bk.			B1. 2, Highlands Subdivision, as shown-in-P1. Bk. 29, P. 6; -Par-		
	8, P. 2, in the Register's		,	cel #2, Lot 23, Bl. 22, Ward		
	Office of Hamilton County,	,		17, CLCIRy #1 SUbdivision as		
	Tennessee in the Amount of \$400.00.	6		shown_in_PlBk31,_P3, & Parcel #3, Lots 16, 19, 20,23,		
	CRISP, Z. T. & FRANCES:			24, 27, 28 & 31, Ward 17, J. T.		Control of the Contro
	Resolution-Authority to Accept Offer of Z. T. Crisp & wife,	: 	ļ	Thomas Subdivision as shown in	55	
	Frances-Crisp-to-Purchase-Lot-			Plat Bk. 10, P. 28, in the Reg- ister's Office-of-Hamilton-Co.,		
	440, East Highlands, Ward 2,			Tenn. in the Amount of \$1,463.00		
	Reeves Tax #44C-11-16, as shown in Plat Bk. 8, P. 26, in the			CIRCUIT COURT CLERK-LUCILE HIXSON: Report_for_October,_1970	58	
	Register's Office of Hamilton		······································	CRIMINAL COURT CLERK-CLYDE M. SANDE	RS:	
-	County, Tenn. in the Amount of		ļ	Report-for-October, 1970.	61	
	\$300.00. CHEROKEE PARK:	8		December 2, 1970 COUNTY JAIL:		
				Motion-that_the_County_Council_	5	
	Offer of Herschel Hawkins &			Adopt the Statement by Judge		
	wife, Doris E. Hawkins to Pur- chase Lot 23, Bl. 5, Ward 12,			Frost concerning a new County Jail.	63	
	Cherokee Park, Reeves Tax			CHATTANOOGA DISPOSAL, INC.:		
	#51-4-18, as shown in Plat Bk.	.		Resolution-Accepting Option of Chattanooga Disposal, Inc., &		· · · · · · · · · · · · · · · · · · ·
	14, P. 8, in the Register's Office of Hamilton County,	11		Purchasing Eleven & one-half		
	Tennin-the-Amount-of- $\$1$ -300.0	0		Acres (11) of Land Adjacent to		
	CALVARY BAPTIST CHURCH;		·	the City of Chattanooga Landfilator-County,	T	
	Resolution-Authority to Accept Offer of Charles Friddell, C.C.			Tennessee.	65	•
	Plott, Andy Houser, Trustees		~~~~	CAPRI ENTERPRISES LIMITED, INC.:		
	of Calvary Baptist Church to			Resolution-Rezoning-from-Agri- cultural District to Rural Res		
	Purchase Lot 11, Ward 17, Man- ning Sub., Reeves Tax #38-27-5,			dential District a Tract of		3
		· — · — · — · — · — · — · · — · · · · ·	····	Land Being in the Southwest		
	in the Register's Office of			Quarter of the NW Quarter of Section-32, Township-3, Range-	ļ	
	Hamilton County, Tenn. in the Amount of \$403.95.	16		W. of the Basis Line, Ocoee		
	CLERK & MASTER-ROBERT W. SUMMAR:			District. — CARY_LANE & DANA LANE;	66	
	Report for May, 1970	—17-в 17-с		Resolution-To Declare Cary		CARROLL CONTROL OF THE CONTROL OF TH
	Report for June, 1970	17-D		Lane and Dana Lane District		
	Report_for_July,_1970	17-E		Roads.	69	
	Report for August, 1970 October 21, 1970	17-F		CRONON, ROY D.: Resolution-Authority-to-Accept		
	EARS FOR SHERIFF'S DEPARTMENT:		·	Offer of Roy D. Cronon to Pur-		
	Resolution-Accepting Bid of			hcase Lots 16 & 17, Bl. 25, ——Ward-13, Blvd. Park, Reeves—		
	Austin-Motors, Inc. for Three (3) 1971 Model Automobiles for			Tax #167-27-6 & #167-27-7, as		
	the Sheriff's Department in the		3	shown in Plat Bk. , P. ,		
	Amount of \$7907.09.	21		in the Register's Office of Hamilton County, Tenn. in the		
	CIRCUIT COURT CLERK-LUCILE HIXSON: Report for September, 1970.	23		Amount of \$400.00.	-72-	
	CRIM. COURT CLERK-CLYDE M. SANDERS			COUNTY COURT CLERK- DAVID M. RAMSE		
	Report for September, 1970. November 4, 1970	24		Report for November, 1970. December 16, 1970	76	
	CONDITIONAL PERMIT FOR ATLAS CHEMI	CAL		CIRCUIT COURT CLERK-LUCILE HIXSON:	1	
	INDUSTRIES: Motion-To deny the petition of			Report for November, 1970. CRIMINAL COURT CLKCLYDE M. SANDI	1	
	Atlas Chemical Industries for	\ <u></u>		Report for November, 1970.	91	
	Conditional-Permit®to-construc			January-6, 1971		
.	and operate a mixing and packa (mixture of ammonium nitrate &	ging pl	ant	COUNTY ATTORNEY (ADDITIONAL) FOR SHERIFF'S OFFICE:		
	diesel-fuel-oil,-a-low-grade-			Resolution-(no-heading)-To-		
	explosive) on their property	,		Employ an additional County		
	in Ooltewah. COUNTY COURT CLERK-DAVID M. RAMSEY:	30		Attorney for Sheriff's Office. COUNTY ATTORNEY (ASSISTANT) (WALTER		
	Report for September, 1970.	47		Motion-That Mr. Walter Lusk,		
	Report for October, 1970. November 18, 1970	48_		Assistant County Attorney		
	-COTTON, JOHN-W. &-EDNA-H.:-			Assistant County Attorney, at a retainer of \$10,000.00 a		
	Resolution-Authority to Accept Offer of John W. Cotten & wife		 	year_to_defend_the_Sheriff_&_		
	Edna H. Cotten to Purchase Lot		ļ	any deputies against law suits filed in cases pertaining to t		
	7 & 8, Bl. 4, Ward ll, Price			performance of their duties, e		
	Addition #2, as shown in Plat- Bk. 22, P. 2, in the Register'	S		in keeping with Resolution set		
	Office of Hamilton County,	[out-above.	-98	
	Tenn. in the Amount of \$100.00	51				
			<u> </u>			
				·		
						14
						

1	r de la companya de	ļ				
				•		
	January 6, 1971 (Continued)			March 3, 1971 COUNTY COURT CLERK: DAVID M. RAMSE	V	
·	CRAWFORD, J. F. & WILLARD V. LAWRENCE:		,	Report for February, 1971.	145	
	Resolution-Rezoning from Agricultural District to General Business District			March 17, 1971 CHECK NUMBER 29450:		,
į.	a Tract of Land Being Lots 25 & 26 of			Resolution-To Amend County		rgener 1 3-
	Pitners'-Addition-to-East-Brainerd. COUNTY COUNCIL TO RECEIVED BIDS BEFORE	-99-		General Fund Budget by Adding the Following: Miscellaneous		
	VOTE IS TAKEN:			Appropriation in the Amount of		· ·
	Resolution (No Heading) - Bids to be submitted to members of the County			\$170.19, Unclaimed Check Void=		
Jan.20,1	<u> </u>	101-		ed June 30, 1970 R. P. Scott Construction Company.	155	
	CERTIFICATION OF SALE OF BONDS, SR. 1970:			CAGLE'S 2ND ADDITION:	<u>. </u>	
	Motion-That the certification with respect to the sale and award of the			Resolution-Authority to Accep Offer of Charles Norman		
	\$2,000,000.00 General Improvement			Bradley & wife, Frances W. Bradley-to-Pruchase-Lot-6,		
	Bonds, Series 1970, be made a part of the-Minutes-of-this-Council.	-105-		Block 15, Ward 12, Cagles 2nd		
, ,	(Photostat of Certification)	105-A		Addition, Reeves Tax #12-21-5, as shown in Plat Bk. 4, P. 22		
	January 20, 1971 CONTRACT FOR SANITARY LANDFILL:			in the Register's Office of		
	Resolution-Resolution Authorizing			Hamilton County, Tennessee in	158	
	The County Judge to Contract with			the Amount of \$100.00. CARS FOR SHERIFF'S DEPARTMENT:	_130	
	the City of Chattanooga for the Joint Operation of a Sanitary Band-			Resolution-Accepting_Bid_of	 th	
	-fill-on-a-Temporary-Basis-	-106		Inc. for 2 Police Cars for th		·
	CRIM. COURT CLERK-CLYDE M. SANDERS: Report for December, 1970.	107-A		Sheriff's Department in the Amount of \$5,685.18.	160	
	-CIRCOURT-GLERK-LUCILE-HIXSON:			CRIMINAL_COURT_CLERK-CLYDE_MSAN	DERS:	
	Report for December, 1970. CO. COURT CLK DAVID M. RAMSEY:	107-E		Report for February, 1971. ——CIRCUIT COURT CLERK-LUCILE HIXSON	163	
	Report for December, 1970.	_107_F		Report for February, 1971.	164	
,	CHAIRMAN OF BEER BOARD (APPOINTMENT OF):			April 7, 1971 ——CROWE,—STEWART-M.—(RESIGNATION):-		
	Resolution-Setting the Terms of Service for Members of the Hamilton			Motion-To accept the resigna-		
	County Beer Board & Providing for	105		tions of <u>County Manager Ray-</u> mond L. Proctor and County		
	the-Appointment-of-its-Chairman. February 3, 1971	-107-		Maintenance Supervisor Stewar	t	
•	CAR FOR HAMILTON COUNTY PARK:			M. Crowe effective Apr. 20, 1971.	173	
·	Resolution-Accepting Bid of Forrest Cate Ford, Inc. for one new 1971			CHATTANOOGA GARDEN FARMS:	1/3	
				Resolution-Rezoning-from-Agr		
	Truck for the Hamilton County Park Department in the Amount of			cultural District to Urban Residential District a Tract		
	\$2,449.85	111_		of-Land-Being-the-NW-91-of-		
·	CLIPPER DRIVE: Resolution-To Declare Clipper Dr.,			Lots 3,4,5 & all of Lots 26 & 27 of Chattanooga Garden		
	St. Lawrence Road, Elbe Drive,		·.	Farms	174	
	Nile Road & Danube Drive District Roads.	-112		CARPET FOR COURTHOUSE:		
	CASH CANYON ROAD:			B. F. Jones Carpet Co. for		
	Resolution-Changing the Name of			carpet for the Courthouse in the amount of \$5,445.00. The		
	Canyon_Road_and/or_Old_Canyon_Road and/or Thrasher Canyon Road to			Purchasing Dept. had recom-		
	Cash Canyon Road.	112		mended the bid of Arthur Pat in the amount of \$7,535.00	y	·····
	February 17, 1971. CHATTANOOGA GARDEN FARMS SUBDIVISION:			inasmuch as he had presented		***************************************
	Resolution-Rezoning-from-Agricul-		·	samples-which-met-or-exceed-	5	
	tural District to Rural Residential District a Tract of Land Being A			ed specification. Mr. Jones failed to submit a sample un	1	
	Part of Lot 66, Chattanooga Garder	1		til the matter was presented		
	Farms Subdivision, This Tract is Located 125 W. of Fairoaks Ave.,	- -		in open Council Meeting. ——COUNTY-COURT-CLERK-DAVID-M. RAMSE	180 Y:	
	Fronts 300' on the N. Line of W.		······································	Report for March, 1971.	181-	H
cc	Crabtree Rd. & Extends Northeast- —wardly-Between-Parallel-Lines-for-			CRIM. CT. CLERK-CLYDE M. SANDERS:	-181-	G
	400':	116		April 21, 1971		
	COUNTY PARK SUPERINTENDENT: Motion-To employ Mr. Ernest Barke:	<u>. </u>		CHECK SIGNING MACHINE: Resolution-Accepting the Pro		
	as Supt. of the Hamilton County	_		posal of the Burroughs Cor-		
	Park. Councilman-Mayfield-nomi nated Mr. Jim Booker as Supt.of		· · · · · · · · · · · · · · · · · · ·	<pre>poration-for-a-check-signing machine in the Amount of</pre>		,
	the Hamilton County Park. On a			\$2,112.75.	183	
	Roll-Call-vote-Mr. Jim-Booker-was elected as Supt. of the Hamilton			CLK&-MASTERROBERT-WSUMMAR: Report for October, 1970	189	
	County Park to serve at the			Report for November, 1970	190	and the war
	present salary_designated for this particular post.	118		Report for December, 1970 Report for January, 1971	191 192	
	CRIM. CT. CLKCLYDE M. SANDERS:		en andre de la companion de la companion de la companion de la companion de la companion de la companion de la	Report for February, 1971	193	
	Report for January, 1971. CIR. CT. CLKLUCILE HIXSON:	122		Report for March, 1971 CIR. CT. CLKLUCILE HIXSON:	194	
	- Report for January, 1971.	-119	~ · · · · · · · · · · · · · · · · · · ·	Report-for-March,-1971-	-199-	
	March 3, 1971 CHAMPION ROAD:			Report for Excess Fees for 9-1970 thru 3-1971.	200	
**** *********************************	Motion-That the County Manager	134	*	April 25, 1971		
	request that the Ooltewah-Georget Road from Highway #11 to the Mayh			CALL SESSION: At the Request of Senator	,	
· · · · · · · · · · · · · · · · · · ·	Gap Road, & the Champion Road fro	m		Dan Oehmig (on behalf of the		
	Highway #58 to the Booker T. Wash ington State Park be improved			Hamilton County delegation) to consider Proposed Precind	‡t	13
	under the Federal Secondary Road	Syste	em.	Changes.	205	

					ounc 10, 13/1 (con c.)		
		COUNTY MANAGER: Mr. Dalton Roberts			CITY WATER COMPANY RATE INCREASE:		
-		be employed as County Manager		ļ	Judge Frost announced that the Council had authorized the		
		at the same salary as the			County Legal Dept. to join with		
		former Manager (\$16,500 per			the various municipalities in		
-	·	year).	 207	ļ	Hamilton-County-to-contest-the-		
		COX COMPANY, INC.:			rate increase requested by the		•
		Resolution-Accepting Bid of			City Water Company before the	· · · · · · · · · · · · · · · · · · ·	
		James_ECox_Company, Inc. for			Public-Service-Commission.	_252_	.
		one automated 45 lb. Washer &			CRIM. COURT CLERK-CLYDE M. SANDERS:		÷ 🖫
		one 50 lb. Gas-Heated-Dryer-for the Silverdale Workhouse in the			Report for May, 1971.	255-	
		Amount of \$2597.00.	213		COUNTY COURT CLERK-DAVID M. RAMSEY:	263	
		- CONCESSION-STAND-AT-HAMILTON-COUNTY			Report for May, 1971CIRCUIT-COURT-CLERK-LUCILE-HIXSON:-	203	
		PARK:	•		Report for May, 1971.	264 ⁻	
-		Motion-That the proposal and	 		July 21, 1971		<u></u>
_		bid-of-MrMarvin-EMahaffey,			—CODES_FOR_BUILDING:		
		who had made the highest bid,			At the direction of Judge Frost		
		be accepted subject to him sig) 		copies of the following Build-		
		ing the usual contract wherein			ing Codes are to be filed with	 .	<
		the County Council reserves			the County Court Clerk:		
•••		certain-authority-and-control-			Southern-Standard-Plumbing-	·	*
-	X == **********	over said concession stand, said contract being the same			Code of 1967. Southern Standard Electrica		· ····································
		that has been used for several			Code of 1968.	11	
		years.	214		Southern Standard Gas		
	•	- CARPETING-TO-BE-RE-ADVERTISED:			Code of 1969;		
*7.3		Motion-To set aside the Motion			Southern Standard Building	<u></u>	
		previously Adopted to Accept			Code of 1969.	283	
-		Bid of B. F. Jones Floor Cov-	·································		CAR-FOR-COUNTY-ENGINEER:		
		ering Company, who was the low bidder for carpeting for cer-			Resolution-Accepting the Bid of	. ,	
		tain court rooms in the Court			Forrest Cate Ford, Inc. for one		
		House, since the sample of car-	-		New 1971 Model Ford Custom for the County Engineer in the		
		peting submitted-by-BFJones			Amount of \$2649.16.	-283	
- {		failed to meet specifications,			CHEVRON OIL COMPANY:	203	
.0		and to re-advertise for bids.	215		Resolution-Accepting Bid of	····	-
-		May 19, 1971	 -	·	Chevron_Oil_Cofor_a_Three		·
		CURREY, MRS. BRADLEY C.:			Months Supply of Hightest Gas		
		ment of Mrs. Bradley C. Currey			for the various Departments of Hamilton County in the Amount		
۱ ا		as a member of the Juvenile			of \$.1275 Per Gallon.	284	-
	2- 	Court_Commission of Hamilton					
		County, Tenn. for another term	•		Resolution-Establishing Regular		
		Resolution-To Declare Cherwood		,	Meeting Dates & Times of County	7	
.		Lane A District Road.	220		Council, & Meeting Dates & Times of Executive Sessions of		3 ⁻²¹ 19, 71 is 6 (1-1-1-1-1-1-1-1-1-1-1-1-1-1-1-1-1-1-1-
		- COUNTY- COURT CLERK-DAVID-MRAMSEY	·		Council, and Recognizing County	,	
		Report for April, 1971.	221		Manager's Duty to Require		
"		CRIMINAL COURT CLKCLYDE M. SANDE			Presence of County Employees	:-	
.	* ** **	Report for April, 1971.	223		at-Executive-Sessions-of-County	7	
		CIRCUIT COURT CLKLUCILE HIXSON:	-224		Council.	287	
		June 2, 1971			August 4,1971		
		COUNTY GENERAL FUND BUDGET AMENDED:			CAPITAL ENTERPRISE, INC.: Resolution-Rezoning from Agri-		
		Resolution-To Amend the County			cultural-to-Rural-Residential-	·	-
		General Fund Budget by Adding	3		District a Tract of Land Locat	-	
					ed in the 9300 Block of East		
		Immunization Project Federal	· · · · · · · · · · · · · · · · · · ·		Brainerd-Road,-Being-on-the		
		\$6,700.00			North Side of E. Brainerd East		
		Deduct-Heal th DeptCounty			of Banks Rd.	289	
		wide Family Planning Federal			COOK SUBDIVISION (WAYNE):		
		(41.00)			Resolution-Authority to Accept Offer of Mrs. Lucy F. Forbes		
		\$6,659.00	242		to Purchase Lot 7, Block C.		
		CARPETING FOR COUNTY COURTROOMS:	- ابداد النبي بن بنان النبي حب :		Wayne Cook Subdivision, Lookou	t	
		Resolution-Accepting the Bid	****		- Mt. Land Co. #2,-Reeves-No.		- The second of the second of
		of Arthur A. Paty, Jr. for 1100 Square-Yards of-Carpet-			507-9-2 & Lot 3, Bl. 5, Lookou		
	. m. 4 Jac . m.	Fully Installed for the Hamil-			Land Co. #2, Reeves No. 504-27	-	On the second se
	,. e	ton County Courtrooms in the	المهادي والمستسياس		13 as Recorded in Plat Bk. 3,	·	
,		Amount of \$7,535.00. Price	· *-		P. 32 in the Register's Office		and the state of t
		Per Yard \$6.85.	243		of Hamilton Co., Tenn., in the Amount of \$375.00.	296	
		CARPENTER, HARRY G. (CO. AUDITOR):	·		CEDAR HILLS MONTAGUE SUBDIVISION:	£ 70	
		Judge Frost notified the Co.			Resolution-Authority to Accept	· · · · · · · · · · · · · · · · · · ·	Course Western Commission
		Council that on June 1, 1971,			Offer of Nathan E. Taylor &		·
		Mr. Harry G. Carpenter, Co. Auditor, tendered his resigna-			wife, Carolyn Diane Taylor to		
		tion, to be effective June	,		Purchase Lot 180, Ward 13,		representation of the contract
		15, 1971.	244	•	Cedar Hills Montague Subdivisi	on,	
	:	June 16, 1971	-		Reeves Tax #168-6-6, as shown in Plat Bk. 6, P. 54, in the		
	~-•	COFER, JAMES F. & SYLVIA J.:	(##F W		Register's Office of Hamilton		victoria de de que como o como medicado
∦		Resolution-Rezoning from Agri-	•		County, Tennessee in the amoun	t	
		cultural to Local Business District a Tract of Land Lo-	ا ا		of \$351.00.	298	
1	•	cated in the 5600 Bl. of High-	• -			Marie de Carrier de Carrière (mercency in the special section of the section of t
	'	way153, being Between Highway		*** *			record to the second of the se
			_ 248	. , .			man s de mande de des describe

CRITTENDEN, JACKE E .: -Resolution-Rezoning-from Agricultural District to Local Business District a Tract of Land Located_at_5427_Hixson... Pike, being on the North side of Hixson Pike & the West Line of Skillern Drive. COUNTY AUDITOR (DONALD EUGENE DOWNEY): Motion-To employ Mr. Donald --Eugene Downey as County Auditor, at a salary of \$14,000.00 per year. .313. COUNTY VEHICLE INSURANCE:

CURTIS SUBDIVISION:

\$656-00 ---

CEDAR_HILLS_NO._2:

Tennessee.____

HIRED:

pany on-County Vehicles in the Amount of \$25,463.00. CAR FOR ALCOHOLIC REHABILITATION -OFFICER: Resolution-Accepting Bid of Forrest Cate Ford, Inc. for

One New 1971 Model 4 Door Se-

Resolution-Awarding-Bid-for Fire, Theft & Liability Insurance to Hartford Insurance Com-

tation Officer in the Amount of \$309813711 CHATTANOOGA PAPER & WOODENWARE CO : Resolution-Accepting-Bid of Chattanooga Paper & Woodenwar¢ Co. for Paper Products for Hamilton County Stores.

dan for the Alcoholic Rehabili 315

313

315

		CLOSING AND ABANDONING					
		April 21, 1971					
		UNNAMED STREETS IN GRUBB SUBDIVISIOResolution_Closure_&_Abandonmen	N:				
		of the Following Unopened & Un-					
		named Streets Being in the Grub	b			15	
		Subdivision: 1. This 40' Street begins 35'	<u>`</u>			Lat	
		East-of-the-East-Line-of-U.S.			· · · · · · · · · · · · · · · · · · ·	Ca2	
		Highway 27 at a Point in the Southern Line of Grubb Road					
,		(Abandoned_by_County_Council					
		April 18, 1956) and Extends					
		Southwardly for some 950' (Cent Line Measurement).	er				
		2. This 40' Street Begins					
	*	some 1170' East of U.S. 27 on the South Line of Grubb Road	****				(a)
		(Abandoned) and Extends West-					
		wardly-some-560'-to-the-East Line of Item 1.	100				
		Time of Item 1.	182				
	 -	·					
		·				<u> </u>	
	 						
			1				
					`		
		*					-
						ļ ———	
	, , , , , , , , , , , , , , , , , , ,						-
			,				
,							
		•					
	,					·	
							-
				·			
VANDAN AND AND AND AND AND AND AND AND AN							

					•		
	<u></u>			·			
		_					
-	····					-	
							 -
				- >			
		1 (A		·			Del Prins
		* *					
	3	, , , , , , , , , , , , , , , , , , ,					
		~					
	-						-
							
2		· :			1		
							
							
				Caraman y			
				, · · · · · · · · · · · · · · · · · · ·			
		•	. 48	(1
					Control of the Contro		-
	······································						
						<u> </u>	
						<u> </u>	17
1							11

				,		
	October 7, 1970					
	DEFERRED ACTION-EXPLOSIVES -OOLTEWA	H:		February 3, 1971 DANUBE DRIVE:		
	Motion-To defer until the first			Resolution-To Declare Clipper		
	meeting in November, which will be Nov. 4, any action on an			Drive, St. Lawrence Road, Elbe Drive, Nile-Road-and-Danube-		
	appeal from the Planning Com-M			Drive District Roads.	112	The state of the s
=	mission for a conditional per- mit to move and store explosive	s		February 17, 1971 DENIED_REZONING_RESOLUTION:	=	
_	at Ooltewah, Tenn.	11		Resolution-Rezoning from Rural Residential District to Local		:
	DRAINAGE EASEMENT:			Business District a Tract of		,
	age Easement Between Two Lots.	2		Land Being a Part of Section 20 Township-5, Range-3, West-of-	,	
	DISABLED VETERANS TAX EXEMPTION: Resolution-Authority_to_Grant_			the Basis Line, Ocoee District.	115	
	Ten Thousand Dollars (\$10,000.			(DENIED) March-3,-1971		
	Maximum Exemption from Taxes on the Property of James M.			DENT, EDGAR W. (ESTATE):		
	Moore in Accordance with Tenn.		<	Resolution-Rezoning from Agri- cultrual District to Rural Resi		
	Code-Annotated-67-509-with Amendments Adding Exemptions			dential District a Tract of		
	to Disabled Veterans, and to		4	Land-Being-A-Part-of-the-Edgar- W. Dent Estate.	123	
	Void-Resolution-Dated April 2, 1969.	3		DELAYED RESOLUTIONS:	123	
	October 21, 1970			Motion-To-delay-action-on-Reso-	< 1,	
	DEFERRED ACTION ON PETITION #80 (GIBSON):	- 2		lution to Rezone #173 (Mr. Sam Keese & Mr. W. O. Nelson) until		
	Motion-To-Defer-action-on-		<	the State can be heard from	125	
	Resolution to Rezone (Petition #80-Gibson) until November 18,			concerning R/W for a road. Motion-To delay action on	125	
	1970. DAY CARE CENTERS & HOMES:	18	,,,,,,,,,,,,,,,,,,,,,,,,,,,,,,,,,,,,,,,	Resolution #170, (Mr. Allie O.	125	
	Resolution-A-Resolution-Amend-			McDaniel), for 60 daysDILL, JASH, SR&-WIFE, BETTY-M.:-	125	
	ing the Hamilton County Zoning	1		Resolution-Authority to Accept Offer of Jas. B.Williams &		
	Regulations to Permit Day Care Centers & Day Care Homes Under			wife, Alice R. Williams, & Jas.		
	Certain Conditions in Resi- dential-Zones.			H. Dill, Sr., & wife, Betty M.		
	November 4, 1970	18		Dill, to Purchase Lot 28, Spears Addition, Ward 17,		
	DRAINAGE PROBLEM (MURRAY HILLS ESTATES SUBDIVISION):			Reeves Tax #22-3-6, as shown in	1	
	Motion-To refer a drainage pro	•				Personal and the Personal Personal Association (Company) and the Company (Company) and the Compa
	lem-in-the-Murray-Hills-Estate Subdivision to the County Man-	i		County, Tenn. in the Amount of \$150.00.	129	
	ager and to the County Enginee			March 17, 1971	129	
A SECONDARIO CONTRACTOR CONTRACTO	for their study and recommen- dations, and requesting that			DEMOLAY WEEK: A Proclamation Declaring the		. American de la companya del companya del companya de la companya
	they report their finding to			Week of March 15-21 as National		
	the County Council. DRAINAGE EASEMENT:	30		Demolay Week in Chattanooga was issued by Judge Chester L.		
	Resolution-To Abandon a Drainage Easement Between Two			Frost.	155-	
	Lots.	34-		' DELAYED ACTION ON RESOLUTION #137: Motion-To delay any action on		
	DALLAS VIEW SUBDIVISION; Resolution-Authority to Accep	t.		Resolution-to-Rezone-#137-(C:-		
	Offer-of-Ralph-GLewis, Jr			K. McNabb) for sixty (60) days. DALEFIELD LANE:	155	······································
	to Purchase Lots 61 & 65, Dallas View Subdivision as		·	Resolution-To_Declare_Midfield		·
	Shown in Plat Bk. 14, P. 137	,		Dr., Brookside Dr., Edgefield I Edgefield Court, Midfield Dr.,	r.,	
	in the Register's Office of Hamilton-County, Tenn., in			Dadefield Lane & Glenfield Lane	9	
	the Amount of \$700.00.	38		District Roads 2nd Class. DEL-RAY-PARK:	156	
	December 2, 1970 —DANA-LANE-&-CARY-LANE:			Resolution-Authority to Accept		
	Resolution-To Declare Cary			Offer of <u>C. W.Randolph, Jr.</u> to Purchase-Lots-2-&-6,-Block-N.		
	Lane and Dana Lane District Roads.	69		Del Ray Park, as shown in Plat		
	December 16, 1970			Book 11, P. 15, in the Regis- ter's Office of Hamilton Count		
	DAVIS-SUBDIVISION:			Tenn., in the Amount of \$272.5	F 1	
	Accept Offer of William L.			DEL-RAY-PARK:		
	Ventress & Dorothy Y Ventres Widow, to Purchase Lot 2, T.			Offer of Allie Talor to Purcha		
	P. Davis Subdivision, Reeves			South 25' of Lot 3, Lot 6 & Lot 7, Block O, Del Ray Park,		S
	Tax #181-13-9, Ward 18, as Shown in Plat Bk. 5, P. 56,			as-shown-in-Plat-Book-ll, P.		
	In-the-Register's-Office-of-	•		15, in the Register's Office of Hamilton County, Tennessee		
	Hamilton County, Tenn. in the Amount of \$150.00.	86		in-the-Amount-of-\$278.63.	159-	
	January-6,-1971			DEL RAY PARK: Resolution-Authority to Accept		2
	DENIED RESOLUTIONS: Resolution-Rezoning from Rur	al		Offer_of_David_Boliles_to_Pur-		,
	Residential_District_to_Tour			chase Lot 3, Block M, & Lot 4, Block G, Del Ray Park, as		*
	ist Court & Motel District a Tract of Land Being Lots 5,			shown in Plat Bk. 11, P. 15,		
	y & Part of 7 of the Jewell			in the Register's Office of Hamilton-County, Tenn.—in-the		200.000
	Tract. (DENIED). Resolution-Rezoning_from_Agr	99 i		Amount_of_\$816.00.	160_	
	Cultural Dis. to Gen. Bus. Dis. a Tract of Land Being					
	Lots 25 & 26 of Pitners' Add					/8
	to-East-Brainerd. (DENIED)	99-	il	•		*

	DISTRICT ROADS		·		!	
	October 7, 1970 HARLEY LANE	2		,		
	NEWMAN_GREEN_LANE	2_	s 			
	October 21, 1970 INDUSTRIAL BOULEVARD	-21				
	December 2, 1970 STONEHENGE DRIVE	68	·			-
	GRANDA DRIVE	69∮		t		·
	MAROMEDE LANE ESQUIRE DRIVE	69 69	5 . d 			
	ESQUIRE-LANE-	69	<u> </u>			
	CARY LANE DANA LANE	69 69				
	December 16, 1970	80	·			 -'
	FOREST DALE LANE FOREST WOOD LANE	 80				
	February 3, 1971 CLIPPER DRIVE	112				
	STLAWRENCE_ROAD	_112				
	ELBE DRIVE ,	112 112	· ()			
	DANUBE DRIVE February 17, 1971	112	· · · · · · · · · · · · · · · · · · ·			
<u>, — </u>	HIGHCREST-DRIVE-	-117		,		
-	HIGHCREST COURT WINGATE LANE	117 117	·			
	BATTLEFIELD_TRAIL	_117				
	March 17, 1971 JENKINS LANE	-156				
	EDGEFIELD COURT MIDFIELD DRIVE	156 156				
	BROOKSIDE-DRIVE-	-156				
	EDGEFIELD DRIVE DALEFIELD LANE	156 156				
	GLENFIELD LANE	_156				
	ECHO GLEN DRIVE JULIANA LANE	156 -156				
	VALERIE LANE April 21, 1971	156		, ,	 	
	HIXSON-SPRINGS-ROAD-	-188			: - 	:
	MEADOWOOD DRIVE	-210			*	
	MOORE_LANE	_210				
	May 19, 1971 FRANKS-ROAD	-220-			c=	
	ELMAR DRIVE . CHERWOOD LANE	220 220				
	June 2, 1971 McKENZIE LANE	242				
	LAKESHORE-LODGE-CIRCLE-ROAD	-244-	·			
	June 16, 1971 PROFFITT ROAD	-253			. 	
	SNOW HILL LANE	253				
	July 21, 1971 GRUBB-ROAD	-28 4		* · · · · · · · · · · · · · · · · · · ·		-
	LORI LANE TRUAN DRIVE	284 284				
	GYPSY-LANE	-285				
	DELORES DRIVE HOLLAND LANE	285 285				
	BLANCHE_ROAD	_286				
	August 4, 1971	-307			·	. (
	MIDDLE ROAD EAST FREEDOM CIRCLE	307 307			:	
	FRI ENDLY_COURT	_307_				
	BAY HILL DRIVE SEQUOYAH TERRACE	307 307			· · · · · · · · · · · · · · · · · · ·	
	JOSEPH TERRACE	307				
	August 18, 1971 DOGWOOD-DRIVE	_318			·	
	WILLOWPOINT LANE LEDFORD LANE	318 318				· · · · · · · · · · · · · · · · · · ·
- par .	September 1, 1971					_
	RANDALL COURT SHERIDA LANE	329 -329	·			ļ
	EDGEWOOD DRIVE LYNN ROAD	330				·
	Sept.—15,—1971(2:00-P.M)-			For the control of th		
	RANDALL COURT	385		'		,
				•		
						
					<u> </u>	
					<u> </u>	27
.47"				·		

ŀ							
·							
					~ 1 0 1 10 7 1 4 1 1		
		April 7, 1971			July 21, 1971 (Con't.) DEFERRED RESOLUTION (#65):		
		DELAYED ACTION ON BID OF POWER -EQUIPMENT-FOR-HIGHWAY-EQUIPMENT:			Motion-To defer any action on		
		Motion-To delay for 30 days any			Resolution to Rezone (#65-Jack		
		action on the Bid of Power Equipment Co. for Highway Equip	_		Crittenton)-for-thirty-(30) days.	283	
		ment.	180		DELORES DRIVE:		
		-DISABLED_VETERANS TAX_EXEMPTION: (MARION C. YOUNG)			Resolution=To_Declare_Delores Drive a District Road.	285	
		Resolution-Authority to Grant			-DATES-AND-TIMES-OF-COUNCIL-MEETINGS	:	
		Twenty-five Thousand Dollars (\$25,000.00) Maximum Exemption			Resolution-Establishing Regular Dates & Times of County Council		
		from-Taxes-on-the-Property-of			and_Meeting_Dates_&_Times_of		
· . · ·		Marion C. Young in Accordance with Tennessee Code Annotated			Executive Sessions of Council, & Recognizing County Manager's		
		67-509-With-Amendments-Adding	180_		Duty to Require Presence of		
		Exemptions to Disabled Veterans	•		County Employees at Executive Sessions of County Council.	 -287	
		April 21, 1971 DEL RAY PARK:			August 4, 1971	287	
		Resolution-Authority to Accept			DERAMUS, JEFFIRE & MARGARET:		
		Offer of George A. Hassler to			Resolution=Authority_to_Accept- Offer of Jeffrie Deramus &		
		Purchase N_15'_of_Lot_1, Block P, Del Ray Park, Reeves No.			wife, Margaret deramus to pur-		
		318-8-16-in-the-Amount-of			chase Lot S70 of 5, Bl. 1, Ward 19, Oakview Subdivision,		
		\$50.00. May 5, 1971	186		Reeves Tax #157-2-6, as shown		
		DYAR, GEORGE-M:			in Plat Bk. 5, P. 69, in the Register's Office of Hamilton		
		Resolution-To Amend the County General Fund Budget by Adding			Co.,_Tenn.,_in-the-Amount-of-		
·		the Following: Miscellaneous			\$100.00.	293	
		Appropriations in the Amount of \$1,188.50, Unclaimed Funds of	E		DILL, JAMES H., SR., & BETTY M.: Resolution-Authority to Accept		
		George M. Dyar.	212		Offer of Jas. B. Williams & wi		
		May 19, 1971 DELAYED ACTION ON RESOLUTION #137-			Alice R. Williams, & Jas. H. Dill, Sr., & wife, Betty M.		
		C. K. McNabb:			Dill to Purchase Lots 6 & 26,		
		Motion-To-delay-any-action-on- Resolution to Rezone (No. 137-			Bl. B, Ridgeland-Terrace, Ward- 13, as shown in Plat Bk. 12,		
		C. K. McNabb for another thirt	P		Page 17, in the Register's		
		(30)_day June 2, 1971	_219		Office_of_Hamilton_County, Tenn. in the Amount of \$150.00	201	,
	· · · · · · · · · · · · · · · · · · ·	DAISY=DALLAS RD. & LOVELL RD.:	: 		DESABLA-ADDITION:		
		Resolution-Rezoning from Agri- cultural to Rural Residential		·	Resolution-Authority to Accept Offer of J. W. Honeycutt to		
		District-a-Tract-of-Land-Locat-			Purchase_Lot_10,_B11,_Ward		
		ed at the NE Intersection of			13, DeSabla Addition, Reeves		
		Lovell Rd. & Daisy-Dallas Rd. DENIED RESOLUTIONS:	238		Tax #160-11-1, as shown in Plat Bk. 6, P. 66, in the Reg-		
		Resolution-Rezoning from Agri-			ister's Office of Hamilton		
,		cultural-District-to-Local-Bus- iness District a Tract of Land			of \$125.00.	303	
. 4,3	: 	Located at the SW Intersection	1		DAVIS, LEON:		
		of Bramlett Road & Ware Branch Rd., also known as Old Birchwoo					
		Road. (<u>DENIED</u>)	-239-	,,	County Attorneys, be discharg-		
		<u>Resolution-Rezoning from Agri-</u> cultural District to Industria			ed_from_this_position,_and_be_		
. •		District_a_Tract_of_Land_Locat			paid two weeks severance salary.	-309	797-73-997-74-74-74-74-74-74-74-74-74-74-74-74-74
		ed on Both Sides of Gold Point Circle Road some 600' South of			August 18, 1971		
r 4m 	ļ	its Intersection of Fairview		<u> </u>	DENIED RESOLUTION (JOS. W. OLIVER Resolution-Rezoning_from_Agri-	<u> </u>	
<u></u>		Road. (<u>DENIED</u>)June-16,-1971	241		cultural District to Tourist		
		DELAYED ACTION ON PETITION #60:			Court and Motel District a Tract of Land Located on the		
.,		Motion-To delay any action on Petition #60 (Neil Vann and/or	,,		South line of Sue Drive, some	1	*
		J. I. McGhee) until the next				312	
		meeting, which will be July 7,	1		DOWNEY, DONALD EUGENE (COUNTY AUD	1	
·		1971. July 7, 1971	247		Motion=To_employ_MrDonald Eugene Downey as County Audi-		
		DONLYN LANE: Resolution-Rezoning From Agri-			tor, at a salary of \$14,000.0		
		cultural District to Urban			per year. DEPT. OF EDUCATION SURPLUS PROPER	_313_	
		Residential District a Tract			Motion-To-authorize-the-Count	L .	
		of Land Located in the 4600 & 4700 Blocks-of-Donlyn-Lane. DAISY ELEMENTARY SCHOOL:	-276		Manager to advertise for bids	*******************************	
.,		DAISY ELEMENTARY SCHOOL: Resolution-Accepting Bid of	.5 -11		for the sale of property of to- Deptof-Education,-located-		
		Hajoca Corporation Plumbing			on Bonny Oaks Drive.	314	
		Supplies for Daisy Elementary School-in-the-Amount-of-			DOGWOOD DRIVE: Resolution-To Declare Dogwood		
		\$821.80.	281		Drive & Willowpoint Lane Dis-		
(p		July 21, 1971			DRAINAGE EASEMENT:	-318-	
		DRAINAGE_PROBLEM_(TUNNEL_BLVD&_ GARNER ROAD):	o.p		Resolution-To Abandon-A-Drain	1	
	 	Matter referred to the County			age Easement Between Two Lots	. 319	
		Manager and County Engineer for	þr				
10. 4. //		study and report back to the council-regarding-same.	-283-				
·							
1	1			l	•	1	ا ح

•		·		
•	October 7 1970	December 2, 1070		
	October 7, 1970	December 2, 1970		
	EXPLOSIVES AT OOLTEWAH: Motion=To_defer_un_til_the	ESQUIRE DRIVE & ESQUIRE LANE:		
	first meeting in November,	Resolution-To-Declare-Esquire Drive & Esquire Lane District		
-	which will be Nov. 4, any	Roads.	-69	
	action on an appearl from the	EVATT, H. Q SHERIFF:		
	Planning Commission for a con-	Report for August, 1970.	73	
	ditional permit to move and			·
	store explosives at Ooltewah,	ELECTION COMMISSION CHANGES BOUNDAR		
	Tenn.	OF PRECINCTS: (COLLEGEDALE, APISON,		
	EXEMPTION FROM TAXES:(JAMES M. MOORE)		s	
	Resolution-Authority_to_Grant	Resolution-Authority for the Hamilton County Election Commis		
	Ten Thousand Dollars (\$10,000.00)	sion to Change the Existing		
	Maximum Exemption from Taxes	Precinct Boundaries of College-		
	on the Property of James M.	dale to be Co-Extensive with		
	Moore in Accordance with Tenn.	the Boundaries of the City of		
	Code Annotated 67-509 with Amendments Adding Exemptions	Collegedale as they Exist after		
	to Disabled Veterans, and to	the Annexation of Dec. 3, 1970		·
	Void-Resolution-Dated-April	To Change the Existing Precinct		
	2, 1969.	Boundaries of Apison & Ooltewah Made Necessary by the Changing		
	ENGERTS S. IDLEWILD:	of the Collegedale Precinct		, , , , , , , , , , , , , , , , , , ,
	Resolution-Authority to Accept	Boundaries, to Designate Said		
	Offer of Dewitt T.Sneed, Jr. &	Boundaries by a Map, to Record		
	wife, Nancy Elizabeth Sneed to	the Map with the County Court		
	Purchase Lot 11, Ward 15, Engerts	Clerk_Pursuant_to_T.C.A2=701		
	S. Idlewild, Reeves Tax #107- 8-2, as shown in Plat Bk. 9,	and to Keep Said Map as Certi-		
	P. 6, in the Register's Office	fied to by the County Court		· · · · · · · · · · · · · · · · · · ·
	of Hamilton County, Tenn. in	Clerk in its Possession, and to	P	(
	the Amount of \$251.00. 5	Amend the Official Map of the Precinct-Boundaries-as-Provide	<u> </u>	
	EAST HIGHLANDS:	by Resolution of May 6, 1970,		
	Rasolution-Authority-to-Accept	to Conform with the Changes		
	Offer of Z. T. Crisp & wife,	Made_in_this_Resolution	_82	
	Frances Crisp to Purchase Lot	(MAP ON PAGE 83)		· ·
	Reeves Tax #44C-11-16, as shown	EXEMPTION FROM TAXES (WILLIS ALLEN):	
	in Plat Bk. 8, P. 26, in the	Resolution-Authority-to-Grant-		
	Register's Office of Hamilton	Twenty-five Thousand Dollars		
e à Miller , une desen	County, Tenn. in the Amount of	(\$25,000.00) Maximum Exemption		
	\$300.00.	IIOM_Taxes_On_the_Property_or_		
	E. E. LAND COMPANY:	Willis Allen in Accordance wit	11	
	Resolution-Authority to Accept	with Amendments Adding Exempti	ons	
	Offer of Jesse L. McCants to Purchase Lot North 7 Ft. of 3,	to Disabled Veterans.	84	
	E. E. Land Company #1, Reeves	- EXEMPTION-FROM-TAXES-(CAWINDSO	R)-:	a
	Tax #142-19-23, as shown in	Resolution-Authority to Grant		
	Plat Bk. 2, P. 22, in the Reg-	Twenty-five Thousand Dollars		
	ister's Office of Hamilton	(\$25,000.00) Maximum Exemption		,,,,,,,,,,,,,,,,,,,,,,,,,,,,,,,,,,,,,,,
	County, Tenn. in the Amount of	from Taxes on the Property of		
	\$50.00.	C. A. Windsor in Accordance with Tenn. Code Annotated 67-		7
	ENGERTS TO SOUTH IDLEWILD:	509 with Amendments Adding	85	
	Resolution-Authority to Accept Offer-of-Dewitt-TSneed, Jr.	Exemptions-to-Disabled-Veterar		
	& wife, Nancy Elizabeth to	January 20, 1971		
	Purchase Lot 13 and the W25 of	EVATT, RAY:		
	14, Ward_15, C. Engerts_to	Resolution-Setting the Terms		
	South Idlewild Addition,	of Service for Members of the		
	Reeves Tax #107-8-4, as shown	Hamilton-County-Beer-Board-&-		
	in Plat Bk. 9, P. 6, in the	Providing for the Appointment of its Chairman. (3 years)	107	
	Register's Office of Hamilton County, Tenn. in the Amount of	February 3, 1971		
	\$111.00.	ELBE DRIVE:		
-	October 21, 1970	Resolution=To-Declare-Clipper		Service and the first control of the
	EAST_RIDGE_ELEMENTARY_SCHOOL_WATER	Drive, St. Lawrence Road,	<u> </u>	
	HEARING SYSTEM:	Elbe Drive, Nile Road & Danube	_112_	
	Resolution-Accepting Bid of	Drive-District-Roads. March 3, 1971	-114-	
	Hajoca_Corporation_for_One_(1)	EAKIN, JIM J.:		
	Gas Fired Water Heating System,	Resolution-Rezoning from Agri	<u> </u>	
	Model No. CF-470-Th Loc hinvar, 29	cultural Distric to Urban		
	for the East Ridge Elementary School in the Amount of \$1567.00.	Residential-District-a-Tract-		
	November 4, 1970	of Land Being in the Third		
	EVATT, H. Q SHERIFF:	Civil District.	-127	
	Report for July, 1970. 41	EVATT, H. Q SHERIFF: Report for September, 1970	152	
	November -18, 1970	Report for October, 1970	-141-	
	EAST BRAINERD ROAD:	Report for November, 1970.	135	
.	Resolution-Rezoning from Agri-	Report for December, 1970. March 17, 1971	138	
	cultural_&_Rural_Residential			
	Districts to General Business	EDGEFIELD DR. & EDGEFIELD COURT:	ــــــــــــــــــــــــــــــــــــــ	-
	District A Tract of Land Being	Resolution=To Declare Midfiel Dr., Brookside Dr., Edgefield	1 1	
	Part of Lot 21, Section 13,	Dr., Edgeifled Court, Dale-]	
	Township 6, Range 3W on East Brainerd-Road. 49	field_Lane_&-Glenfield_Lane_		
	Dadanord Rodd.	District Roads 2nd. Class.	156	
		Manage Maine, Class.		
				1 Pre

		Sept. 15, 1971 (2:00 P.M.)					
		EVALUATION CENTER, INC.					
And the second s	age years against the	Resolution-Authorizing Payment of the Appropriation Heretofore			e and the second of the second	. ,	# + + ·
- Carlotte Control of the Control of		Made to the Team Evaluation Center, Inc., for the Fiscal Year			go in grangemente. In the second control of the con		
المراجع المستقدة المستقد المستقد المستقد المستقد المستقد المستقد المستقدة ا		1971-72, to the Dept. of Public Welfare, State of Tenn., in	,	i çizən əmi	en en en en en en en en en en en en en e		
To the second se	*** ******* ***	Order to Match Certain Federal				· · · · · · · · · · · · · · · · · · ·	
er annamen er en en en en en en en en en en en en en		Funds Available for Evaluation & Diagnostic Services.	380		and the second of the second o	ig Wirramen 19	
and a second or		ENGSTROM, DALE M.: Letter from Dale M. Engstrom			and the second s	i a see i	
· · · · · · · · · · · · · · · · · · ·		Re: Matching Funds for Team Evaluation Center.	381		and the second of the second o		
	· · y · · · · · · · · · · · · · · · · ·	EMERGENCY EMPLOYMENT ACT OF 1971: Resolution-Authorizing the Coun		-			1991 187
		Manager-to-Contract with the U.	s .				
		Dept. of Labor for Additional Funds Under the Emergency Emplo				C	
		ment Act of 1971.	384	. <u> </u>	and the second control of the second control	te prome ne	•
a and the second	,,,,,,,,,,,,,,,,,,,,,,,,,,,,,,,,,,,,,,			t nga and a disper	angan ni peranggan ni penganggan penganggan ni penganggan penganggan penganggan penganggan penganggan penganggan	e • • • •	
ina makananakanan kannya dalah sebenakan makan dalah sebenah					AND THE PROPERTY OF A COMMENT OF THE PROPERTY		***
. manufacture destroys							
	· · · · · · · · · · · · · · · · · · ·					ga samas magami s	,
aller, svennigeliggeringskrippinger skriptighter i glebeter v.e. jeder er						Table Comment of Ambridge	
A chinese o proposition of the second second	Jacobsontation prosts	and the second of the second o		Comment of a 1 comment of 2	galana assaulin minna (aun lui sanian au 170 dann ar 1884). Teoreman amang in man il month (7 - 18 fil) (46) (a same same	
	a distance of the company	and the second s		san garages som s	والمراجع والم		_
and the contract of the contra		Company of the Compan			Strope and the ratio and determinational or and receive and receive the resolution of the received and received the receiv	Committee of the Commit	
and the second s				Collegentary garanteerist.	The second secon	ceman aa.	
er - dissentation (s.c. deservis reference select relative (s.c.		Salata a supervision and a supervision of the supervision and the supervision of the supervision and the supervision of the supervision and the su		ing after a pathologophyce (Allegan 1917)		· Maria de la completa de la co mpleta de la completa del completa de la completa de la completa del completa de la completa del la completa del la completa de la completa de la completa de la completa de la completa de la completa de la completa de la completa de la completa de la completa de la completa de la completa del la completa de la completa de la completa del la completa de la completa del la comp	
Address desired the second of	Contiger and where I will be desired.	THE RESERVE OF THE PROPERTY OF			A STATE OF THE STATE OF THE STATE OF THE STATE OF THE STATE OF THE STATE OF THE STATE OF THE STATE OF THE STATE OF THE STATE OF THE STATE OF THE STATE OF THE STATE OF THE STATE OF THE STATE OF THE STATE OF THE STATE OF T	100 - 140 (August 1 100) (and a second tradeur
		Committee Commit		a canada de la composição de la composição de la composição de la composição de la composição de la composição		e de la compan e est	-
	, ,,,,,,,,,,,,,,,,,,,,,,,,,,,,,,,,,,,,,					·	
	·	Company distance operations and Constitutional Conference on the Conference of the September of the Conference on the Co	property and a	returned a properties se	tai - uu nama ai a maasaan - maa ira araan iraan maan maan maan maan maan maan maan	rijaya aman a — ngagariri	
Access capable and about the copy and comment to be	r des parameters de de como	parameters and the forest content of the content of			pad many sample pair transference of the property of the transference and the desirance control of the transference of the tra		
ing commentation and the state of the state	wy gaphing y the magn	Company Construction (and the company of the compan			na na na na na na na na na na na na na n	E.\ 74.2	~
, and controlled account (account). No the Management on 17 agreement of the	ga. passes constitues			: who are dispussed to the control of the control o	Company of the Market Company of the	, , , , , , , , , , , , , , , , , , ,	· · · · · · · · · · · · · · · · · · ·
r Markey II. C. Saint. — — — Harris Contaction and	Jane	of passers () and make a statement of their consequences and a consequence of the passers make and the consequence of the cons		e endar papel	and the second of the second s	🛶x i	,
i za milijanim pilacina. 120 r. pin (milijanim i a. 20.	America ()			<u></u>	entante anno en la companya de la companya de la companya de la companya de la companya de la companya de la c	Comprehensive Service	-
) (2-1-1-1-1-1-1-1-1-1-1-1-1-1-1-1-1-1-1-1			The second secon			
and the second s					The second secon		
er sammen hand i sen i erem erem hande seks seks s				and the same of th	and the second of the second o		1 - 14.
Aj production of the second distance of the s				. com page of a section		. •	
Security Sec	to general persons access such	AND THE RESIDENCE OF THE PROPERTY OF THE PROPE	. C. Company Company	Department against any	The second of th	i te de l'Estada de S	
and the second of the second o	es de la maria mariane	er en en son en en man som en man en men en			e de manistra après de la composition de manistra de descripción de manistra de manistra de manistra de manistr	2	
				· 		r anaman pre	. ga when .
Commission control of the control of	- Allen Allenia (non-1914 deputius A.)	related registration, the States process of the States and Nobel Community of States and the Community of Com		நார்க்கைய அரசு இ	A Crission of the results of the residence formatting and the results of the resu		**-
	ery and en transportation to	gandert tendersjondersjonder i fande trik den ke skrive anderen jondertt, dez je der et jongstrik het gender sjonde Die gelen i stander omgeste kommen i de stande stande i stande i stande i stande gelen en gelen beken stande s			The second control of the second control of		
	digas tap a () agament				and the second of the second o	, .	
		nanta ta			and the second s		
and processors. A respect of regulation	American St. W.	and the second of the second o					s.
and the same was singer and		and the second of the second o					
and the second of the second o	.,	end of the second		er programme ommente omme om general semante programme of the semante of the sema			
ur i de 1900 i esta de en compaños.	~ <u></u>		√ « « <u>*</u> « ·			4	
The second of th	ar desirent to the second			100 t ye wo .	e respect to the contract of t		
د ما محمد استخداد استداد استداد استداد استخداد استخداد استخداد استخداد استخداد استخداد استخدا						-	
	sensor or service		,				23

	,						
·		March 17, 1971 (Con't.)			July 21, 1971		
		ECHO GLEN DRIVE:			ELECTRICAL CODE FOR 1968:		
		Resolution-To-Declare-Echo-Glen-			At_the_direction_of_Judge_Frost copies of the following Build-		
		Drive, Juliana Lane & Valerie Lane District Roads.	156	·	ing Codes are to be filed with	 	
		-EVATT - HQ SHERIFF:			the County Court Clerk:	283	
		Report for January, 1971.	169	· (Plumbing CodeElectrical-Code		
		Report for February, 1971. April 7, 1971	166		Gas Code		
		EQUIPMENT SALE (OBSOLETE):			Building Code EMPLOYEES (COUNTY) AT EXECUTIVE		
		Resolution-Accepting the Bid of		. 	SESSIONS:		
		Ralph Miller & Bennie Wicks for the Sale of Obsolete Equipment			Resolution-Establishing_Regular Meeting Dates & Times of County		
		Located-at-the-White-Oak-Shop-			Council, & Meeting Dates & Time		
Samuel Branch Committee Co	-	in the Amount of \$834.00. April 21, 1971	179		of Executive Sessions of Counci	1.	
		EAST_RIDGE-PRECINCT-BOUNDARIES:			& Recognizing County Manager's Duty to Require Presence of		
		Motion-To delay until May 5,			County Employees_at_Executive		
		1971 any action on a proposal to change Precinct Boundaries in			Sessions of County Council. August-4,-1971	287	
		the City of Chattanooga and the		,	EAST BRAINERD ROAD (NEAR BANKS RD.)	•	
		Town of East Ridge, and other	100		Resolution-Rezoning from Agri-		
<u></u>		changes in a number of places. ELECTION OFFICIALS-COMPENSATION-	_182	<u></u>	cultural_to_Rural_Residential		
		-(HOUSE-BILL-NO: 202, CHAPTER-NO: 53)			ed in the 9300 Block of East		
		PRIVATE ACTS OF 1971): Resolution-Ratifying and Approv-		:	Brainerd Rd., Being on the Nort Side of E. Brainerd East of Ban	h	-
		ing House Bill No. 202, Chapter.			Road.	ks -289-	
		No. 53, Private Acts of 1971.	184		ELLIS, JOHN C.:		
		EVATT, H. Q SHERIFF: Report for March, 1971.	195		Resolution-Authority to Accept Offer of John C. Ellis to Pur-		
		May 5, 1971			chase Lot S50 of A, Ward 13,		
		Resolution-To Amend the 89.10	····		Cedar-Hills-No2, Reeves Tax	305	
		Fund Budget as Follows:			#168-14-5, as shown in Plat Book 6, P. 19, in the Register'		
		Increase ESEA Title I \$433,011.00			Office-of-Hamilton-County, Tenn		ļ
·		Increase-ESEA-Title-H			EAST FREEDOM ROAD: Resolution-To Declare West		ļ
and contains an annual mass and contains a second process of a	(a a)	40,201.94			Freedom Circle, Middle Road,		
		\$473,212.94 _ELECTION_COMMISSION_(PRECINCT_CHANG	211 ES):_		East Freedom Circle, & Friendly Court-District-Roads.	1 1	
		Resolution-To Change the Exist-			EVATT, H. QSHERIFF:	307	
		ing Boundaries of the Fourteent Ward Within the City of Chatta-		,	Report for June, 1971	309-1	r
· · · · · · · · · · · · · · · · · · ·		nooga; to Authorize the Hamilton	~		EDUCATION BOARD AUTHORIZED TO BRING		-
 		County-Election-Commission-to-	·		SUIT IN ANNEXATION PROPOSAL:		-
		make said Changes upon the Official Map Heretofore Adopted	·		Motion-To_grant_the_request_of		<u> </u>
		& to Designate the said Boundar			Dr. Sam McConnell for the approval-of-of-the-Council-to		ļ
1		Changes by Map & to Record Said Map with the County Court Clerk			notify the Hamilton County		ļ
		Resolution-To Change the Exist-	•		Board of Education, that if it were determined necessary suit		
		ing Boundaries of the Voting Precincts-within-theCity-of-			might be brought in the name		
		East Ridge & to Increase the			of Hamilton County, to challeng the validity of a Chattanooga	је	
		Number of Voting Precincts from			annexation proposal, which would	i i	
: And the Control of	ļ	Three' (3) to Five (5); to Auth- orize the Hamilton County Elect			leave-certain-schools-in-the-	l	
		Commission to make said Changes			area under the county's juris- diction.	314	
	c	upon the Official Map Heretofor Adopted & to Designate the Said			-EMERGENCY-EMPLOYMENT-ACT:		
		Boundary-Changes by-Map & to —			Resolution-Authorizing the		
		Record Said Map with the County			County Manager to Apply for Funds_Under_the_Emergency		ļ
		Court Clerk. May 19, 1971	215	′	Employment Act.	317	
•		ELMAR DRIVE:			-EASEMENT-FOR-DRAINAGE: Resolution-To ABANDON A Drain-		
		Resolution-To-Declare-Franks Road & Elmar Drive District	·		age Easement Between Two Lots.		
		Roads.	220	c	EDGEWOOD DRIVE:		
		EVATT, H. Q SHERIFF: Report for April, 1971.	227		Resolution-To Declare Edgewood		
		June-16, 1971			Drive_and_Lynn_Road_District Roads.		
		EVATT, H. QSHERIFF:	259		Sept.—15,—1971—(2:00-p.M.)	330	
		Report for May, 1971. July 7, 1971	239		ELSEA, ODIUS L.:		
		EAKIN, JIM J. & SUSIE H.:			Resolution-Rezoning from Agri- cultural District to Rural		
		Residential & Agricultural Dis	-		Residential District a Tract		
		trict to Local Business Distri A Tract of Land Located Betwee	i i		of Land Located at 1519 Thrash Pike, Being on the N. Side of	er	
		Daisy-Dallas Rd. & N. Prairie	<u></u>		Thrasher Pike, Being on the N.		
		Cir. on N. Side of Hixson Pk.	-275-		Side of Thrasher Pike, W. of	-377	
		ELECTION MACHINES: Statement by Judge Frost re:			the Ganns-Middle Valley School		-
		Use-of-50-voting-machines-by-					
~ ************************************		Knox County on Nov. 4 & 18,	282				
in the system			<u> </u>				_1_
The state of the s							1
				,			<u> </u>

¥

	October 7, 1970 FORREST CATE FORD, INC.: Resolution=Accepting=Bid-of Forrest Cate Ford, Inc. for Seven (7) New 1971 Model Auto- mobiles for the Sheriff's Dept. in the Amount of \$19,868.97. FORREST-CATE-FORD, INC.: Resolution-Accepting Bid of Forrest Cate Ford, Inc. for One (1) 1971 One Ton Rated Panel Van Truck for the Maintenance Dept. in the Amount of \$2521.17. FRIDDELL, CHARLES, CC. PLOTT, ANDY HOUSER: Resolution-Authority to Accept	4	February:3,1971 (Continued) FORREST CATE FORD, INC.: Resolution-Accepting-Bid-of Forrest Cate Ford, Inc. for One New 1971 Model Ford F-100 Flare- side Pick-up Truck for the Hamilton County Park Department in the Amount of \$2,449.85. May 5, 1971 FRANKS, ROBERT, SR.: Motion-That-MrRobert-Franks, Sr. be employed as Supt. of		
	FORREST CATE FORD, INC.: Resolution=Accepting-Bid-of Forrest Cate Ford, Inc. for Seven (7) New 1971 Model Auto- mobiles for the Sheriff's Dept. in the Amount of \$19,868.97. FORREST-CATE-FORD, INC.: Resolution-Accepting Bid of Forrest Cate Ford, Inc. for One (1) 1971 One Ton Rated Panel Van Truck for the Maintenance Dept. in the Amount of \$2521.17. FRIDDELL, CHARLES, CC. PLOTT, ANDY HOUSER: Resolution-Authority to Accept		FORREST CATE FORD, INC.: Resolution-Accepting-Bid-of Forrest Cate Ford, Inc. for One New 1971 Model Ford F-100 Flare- side Pick-up_Truck_for_the Hamilton County Park Department in_the Amount of \$2,449.85. May 5, 1971 FRANKS, ROBERT, SR.: Motion-That-MrRobert-Franks,		
	Resolution=Accepting_Bid_of Forrest Cate Ford, Inc. for Seven (7) New 1971 Model Auto- mobiles for the Sheriff's Dept. in the Amount of \$19,868.97. FORREST-CATE-FORD, INC.: Resolution-Accepting Bid of Forrest Cate Ford, Inc. for One (1) 1971 One Ton Rated Panel Van Truck for the Maintenance Dept. in the Amount of \$2521.17. FRIDDELL, CHARLES, CC. PLOTT, ANDY HOUSER: Resolution-Authority to Accept		FORREST CATE FORD, INC.: Resolution-Accepting-Bid-of Forrest Cate Ford, Inc. for One New 1971 Model Ford F-100 Flare- side Pick-up_Truck_for_the Hamilton County Park Department in_the Amount of \$2,449.85. May 5, 1971 FRANKS, ROBERT, SR.: Motion-That-MrRobert-Franks,		
	Resolution=Accepting_Bid_of Forrest Cate Ford, Inc. for Seven (7) New 1971 Model Auto- mobiles for the Sheriff's Dept. in the Amount of \$19,868.97. FORREST-CATE-FORD, INC.: Resolution-Accepting Bid of Forrest Cate Ford, Inc. for One (1) 1971 One Ton Rated Panel Van Truck for the Maintenance Dept. in the Amount of \$2521.17. FRIDDELL, CHARLES, CC. PLOTT, ANDY HOUSER: Resolution-Authority to Accept		Resolution-Accepting-Bid-of Forrest Cate Ford, Inc. for One New 1971 Model Ford F-100 Flare- side Pick-up_Truck_for_the Hamilton County Park Department in the Amount of \$2,449.85. May 5, 1971 FRANKS, ROBERT, SR.: Motion-That-MrRobert-Franks,		
	Seven (7) New 1971 Model Auto- mobiles for the Sheriff's Dept. in the Amount of \$19,868.97. FORREST-CATE-FORD, INC.: Resolution-Accepting Bid of Forrest Cate Ford, Inc. for One (1) 1971 One Ton Rated Panel Van Truck for the Maintenance Dept. in the Amount of \$2521.17. FRIDDELL, CHARLES, CC. PLOTT, ANDY HOUSER: Resolution-Authority to Accept		New 1971 Model Ford F-100 Flare- side Pick-up_Truck_for_the Hamilton County Park Department in the Amount of \$2,449.85. May 5, 1971 FRANKS, ROBERT, SR.: Motion-That-MrRobert-Franks,		
	in the Amount of \$19,868.97. -FORREST-CATE-FORD, INC.: Resolution-Accepting Bid of Forrest Cate Ford, Inc. for One (1) 1971 One Ton Rated Panel Van Truck for the Maintenance Dept. in the Amount of \$2521.17. -FRIDDELL, CHARLES, CC. PLOTT, ANDY HOUSER: Resolution-Authority to Accept		side_Pick=up_Truck_for_the		
	FORREST-CATE-FORD, INC.: Resolution-Accepting Bid of Forrest Cate Ford, Inc. for One (1) 1971 One Ton Rated Panel Van Truck for the Maintenance Dept. in the Amount of \$2521.17. FRIDDELL, CHARLES, CC. PLOTT, ANDY HOUSER: Resolution-Authority to Accept		in the Amount of \$2,449.85. May 5, 1971 FRANKS, ROBERT, SR.: Motion-That-MrRobert-Franks,	_111	
	Resolution-Accepting Bid of Forrest Cate Ford, Inc. for One (1) 1971 One Ton Rated Panel Van Truck for the Maintenance Dept. in the Amount of \$2521.17. FRIDDELL, CHARLES, CC. PLOTT, ANDY HOUSER: Resolution-Authority to Accept	-5	May 5, 1971 FRANKS, ROBERT, SR.: Motion-That-MrRobert-Franks,	111	
	(1) 1971 One Ton Rated Panel Van Truck for the Maintenance Dept. in the Amount of \$2521.17. FRIDDELL, CHARLES, CC. PLOTT, ANDY HOUSER: Resolution-Authority to Accept	5			\
	Van Truck for the Maintenance Dept. in the Amount of \$2521.17. FRIDDELL,-CHARLES,-CCPLOTT, ANDY HOUSER: Resolution-Authority to Accept	5			
	FRIDDELL,-CHARLES,-CCPLOTT, ANDY HOUSER: Resolution-Authority to Accept	5			
	ANDY HOUSER: Resolution-Authority to Accept		Maintenance for Hamilton County,	1	
	Resolution-Authority to Accept		at-a-salary-of-\$10,000 per-year. FULLER ROAD EAST OF EAST BRAINERD:	207_	
			Resolution-Rezoning from Agri-		
	Offer-of-Charles-Friddell,_C.C.		cultural_to_Rural_Residential		-
	Plott, Andy Houser, Trustees of Calvary Baptist Church to		District a Tract of Land Located on the North Side of Fuller Road)	
	Purchase Lot 11, Ward 17,		some 2380' East of East Brainerd		
	Manning Sub., Reeves Tax #38- 27-5, as shown in Plat-Bk. 1,		Road	208	
	P. 11, in the Register's Office		Resolution-To Amend the 89.10		
	of Hamilton County, Tenn. in	16	Fund Budget as Follows:		:
	November 4, 1970	-	Increase_ESEA_Title_I\$433,011.00		
	FORREST-CATE FORD, INC.:		Increase ESEA Title II		
	Resolution-Accepting Bid of Forrest-Cate Ford, Inc. for		\$473,212.94	211	
	Three (3) New-1971 Model Auto-		Resolution-To-Amend-the-School-		
	mobiles and One (1) Station Wagon, New 1971 for the Health		Fund Budget as Follows: Increase Head Start		
	Dept., in the Amount of		\$186,476.00		.
	\$10,979.02. November 18, 1970	35	Increase Y.O.P. 4,832.00		
	FORREST CATE FORD, INC.:		\$191,308.00	211	
	Resolution-Accepting Bid of		FARRON, MARGARET CORRY:		
	Forrest-Cate-Ford, Incfor		Resolution-To-Amend-County-Gen- eral Fund Budget by Adding the		
The companies with the contraction of the contracti	Station Wagon for the Sheriff's		Following:		(
	Deptin_the_Amount_of53,526.00.	0	in the amount of \$705.84		
			Unclaimed Funds of Elizabeth		
3. 1994	Resolution-Authority to Accept Offer of Charles H. Friddell &		Corry Zinderstein 352.92 Unclaimed Funds of Margaret		
	wife,_Callie_Lee_Fridell_to		Corry-Farron-352.92	-212-	
	Purchase-Parcel #1, Lots 17 & 18, Bl. 2, Highlands Subdivision,		FRANKS ROAD: Resolution-To Declare Franks Rd		
	as shown in Plat Bk. 29, P. 6;		& Elmar Drive District Roads.	220_	
	Parcel #2, Lot 23, Bl. 22, Ward		June 2, 1971	 	
	shown in Plat Bk. 31, P. 3 &		POINT CIRCLE ROAD:		
	Parcel #3, Lots 16, 19, 20, 23,		Resolution-Rezoning from Agri-		
	Thomas Subdivision as shown in		cultural_District_to_Industrial District a Tract of Land Locat-		
	Plat Bk. 10, P. 28, in the Reg-		ed on Both Sides of Gold Point		
	ister's Office of Hamilton County, Tenn. in the Amount of		Circle Road some 600'S. of its Intersection of Fairview Road.		
	\$1,463.00	5	(<u>DENIED</u>) June 28, 1971		
	December 16, 1970 FOREST DALE LANE:				.
Company of Contraction	FOREST- WOOD - LANE:		Resolution-Accepting Bid of Forrest Cate Ford, Inc. for		
	Resolution-To Declare Forest Dale Lane & Forest Wood Lane		One_(1)_New_1971_Model_Automo-		
	District Roads. 8	o	bile for the Health Department in the Amount of \$2,548.32,		
	FORREST CATE FORD, INC.: Resolution-Accepting Bid of		with Trade-In.	270	
	Formest Cate Ford, Inc., for		FIXING TAX LEVY FOR 1971: Resolution=Adopting-Budget		
	Two New 1971 Model Automobiles for the Highway Department in		Covering the Fiscal Year 1971-7	2	\
		31	and Fixing the Tax Levy For the	1 !	
. ——	January-20, 1971		Year 1971 for Hamilton County, Tennessee.	271	
A+ 115	FLINN, SPENCER: Resolution-Setting the Terms		FROST,_JUDGE_CHESTER_L(STATEMENT		
	of_Service_for_Members_of_the		RE: 1971-72 TAX RATE): Statement by Chester L. Frost,		
	Hamilton County Beer Board & Providing for the Appointment		County Judge, with Reference		
	of its Chairman. (1 year) 10	07	to the 1971-72 Tax Rate for Hamilton-County.	-272-	
	February 3, 1971 ——FORREST-CATE-FORD, INC.:		July 21, 1971		
	Resolution-Accepting Bid of		FORREST CATE FORD, INC.: Resolution-Accepting the Bid of		
	Forrest Cate Ford, Inc. for one-new-1971-Police-Car-for		Forrest Cate Ford, Inc. for		
	the Sheriff's Office in the		One New 1971 Model Ford Custom for the County Engineer in the		
		10-	Amount of \$2649.16.	283	
<u> </u>	•				
8 8					<i>.</i> 6

,				!			
					·		
		' August 4, 1971					
		FAIRFIELD SUBDIVISION: Resolution-Authority to Accept					
	·	Offer of Dr. J. P. Hoover to Purchase-Lot-15,-Ward-11,-Fair-		·			
		field Subdivision, Reeves Tax					
		#118,-22-1, as shown in Plat Bk. 6, P. 38, in the Register's	<				
		Office of Hamilton County, Tenn. in the Amount of \$326.00.	, -292-				
		FERN STREET:			•		
		Resolution-Authority to Accept Offer of Perry Glenwood Norris,					
		Sr., & wife, Lena B. Norris to			•		
	: */	Puchase Part of Lot 23, Loomis Tr., Ward 20, Reeves Tax #54-2-8				G . 2	
		& More Particularly Described in Resolution.	1				
		FORBES, MRS. LUCY F.:	-294				
		Resolution-Authority to Accept			10 10 N · · · · · · · · · · · · · · · · · ·		
·		Offer of Mrs. Lucy F. Forbes to Purchase Lot 7, Bl. C, Wayne					
		Cook Subdivision, Lookout Mt. ——Land-Co#2,-Reeves-No507-9-2					
		& Lot 3, Bl. 5, Lookout Land Co.			,		
		#2, Reeves No. 504-27-13 as re- corded in Plat Bk. 3, P. 32 in		***************************************			
		the Register's Office of Hamil-	· 		1 · ·	-	The last described and a second
······································		ton-County, Tenn. in the Amount of \$375.00.	296				
		FAIRFIELDS' SUBDIVISION OF BROCK FAI	M:				
		Resolution-Authority-to-Accept- Offer of Dr. J. P. Hoover to					
··· •• •• •• •• •• •• •• •• •• •• •• ••		Purchase Lot 23, Ward 11, Fair- fields' Subdivision of Part of			A STATE OF THE STA		
alle de la completa de la completa de la completa de la completa de la completa de la completa de la completa		Brock Farm, Reeves Tax #118-15-					
		6, as shown in Plat Bk. 6, Page 38, in the Register's Office of					
·		Hamilton County, Tenn., in the					
		Amount of \$256.00		ay adalagan ka asay ka adalagan ka ka ka a	Parameter of the Company of the Comp		-
		Resolution-To-Declare West-Free dom Circle, Middle Road, East				1 tourne 1 to 1 to 1 to 1 to 1 to 1 to 1 to 1 t	
	· · · · · · · · · · · · · · · · · · ·	Freedom Circle, & Friendly Cour District_Roads.	t -307-				
		August 18, 1971					
		FALLING WATER CREEK: Motion-To refer to the County				-	
		Engineer for his investigation the complaint of Mr. Herman			,		
		Strother, property owner, on					
		the overflow of Falling Water Creek. The County Engineer			1		
	e	will report back to the County Council.	·				
		FORREST CATE FORD, INC.:	-311				
		Resolution-Accepting Bid of Forrest_Cate_Ford,-Incfor-one	315				
		new 1971 Model 4 Door Sedan for the Alcoholic Rehabilitation			•		0.0
	12	Officer in the Amount of \$3098.	37		•		-
		Sept. 15, 1971 (2:00 P.M.) FUNDS-EMERGENCY EMPLOYMENT ACT:		Official of which the supplementary		TO THE PARTY OF THE PARTY OF THE	
		Resolution-Authorizing the				ļ	
		County Manager to Contractwith-the-U.SDeptof-Labor-					
	-(for Additional Funds Under the		Color - Alexandra paparas			
		Emergency Employment Act of 1971.	.384				
							·
			· 				
				, 			
							
				· · · · · · · · · · · · · · · · · · ·		ļ	
	1 		-	····			10 2
	· 		· deletato (in . ledestato)			\ 	
				,			
	3 48 .						19
	 -		7				1 3

	October 7, 1970			December 2, 1970 (Con't.)		
	GIBSON, CARL L.:			GRANDA DRIVE:		
	Resolution-Authority to Accept Offer of Carl L. Gibson to Pur-			Resolution-To Declare Granda		
	chase Lot 22, Ward 12, Martin's	·		Drive & Maromede Lane District Roads:		
	Add of <u>Glass Farm</u> , Reeves Tax #20-7-9,-as-shown-in-Plat-Bk.			GROSS, H. DEAN:	09	
	1, P. 40, in the Register's			Resolution-Authority to Accept		
	Office of Hamilton County,			Offer-of-HDean-Gross, Charles A. Lee, Charles L. Alsobrook		
	Tennessee_in_the_Amount_of\$201.00.	6		& Danny J. Rowland to Purchase	-	
	GIBSON, CARL L.:			Lot 12, Block 40, Ward 12, Van Demans Subdivision.		
-	Resolution-Authority to Accept			January-20,-1971	70	
	Offer of Carl L. Gibson to Pur- chase Lot South 50 of 3, Ward			GENERAL IMPROVEMENT BONDS, SERIES	970:	
	18, A. M. Johnson Est. Plan,			Motion-That the Certificationwith respect to the sale and		
	Reeves Tax #171-1-15, as shown			award of the \$2,000,000.00 Gene	B .	
	in-Plat-Bk. 12, P. 51, in the Register's Office of Hamilton			Improvement Bonds, Series 1970 be made a part of the Minutes		
	County, Tenn., in the Amount of		2	of this Council.	105	
	\$101.00.	7		(Photostat-of-Certification)-	105±A-	*
	GRIFFITH'S SHERMAN HEIGHTS: Resolution-Authority to Accept			GANN, LELAND:	,	
	Offer_of_Ruby_Smith_to_Purchase		c ureau a con	Resolution-Setting the Termsof-Service-for-Members-of-the-		
	Lot 7, S ¹ / ₂ of 8, P. S. Griffiths			Hamilton County Beer Board &		
	Sherman Heights, Reeves Tax #9-6-6, as shown in Plat Bk.			Providing for the Appointment of its Chairman. (2 years)	107	
	3, P. 46, in the Register's			February '3, 1971		
	Tenn. in the Amount of \$305.00.	14		GILL, DR. L. SAMUEL & RAYMOND - K. W	B .	JR.,:
	October 21, 1970			Resolution-Rezoning from Agri- cultural District to Rural	\$ (1 - 1)	
	GIBSON PETITION-#80:			Residential_District_the_Fol	<u> </u>	
·	Motion to defer action on Reso- lution-to-Rezone-(Petition-#80-			lowing Tracts of Land Being a	· ·	
	Gibson) until November 18, 1970.			Part of the Former Same E. Keese Tract & Located at the		
	GULF OIL CORPORATION:			Intersection of Dallas Hollow		
	Resolution-Accepting Bid of Gulf Oil Corporation for Approx	_		Road-&-Smith-Morgan-Road. February 17, 1971	-109	
	imately 65,000 Gallons of			GULF OIL COMPANY:		
	Premium Gasoline for the Gas			Resolution-Accepting the Bid_		CONTRACTOR OF STREET
	Station in the Amount of	-22-		of Gulf Oil Co. for Approxi- mately 65,000 Gallons of Prem-	-	.*
	GENERAL IMPROVEMENT BONDS:	au 64		ium Gasoline, 98 Octane or		
	Resolution-Initial Resolution			Better, in the Amount of	110	
	Authorizing the Issuance of \$2,000,000.00 General Improve-			*\$1323 March 17, 1971	-1-16	
	emnt Bonds of Hamilton County,			GLENFIELD LANE:	<u> </u>	
	Tennessee.	19		Resolution-To Declare Midfield		
	November 4, 1970 GENERAL IMPROVEMENT BONDS:			Dr., Brookside Dr., Edgefield	1	
	Resolution-Provoding the De-			Lane & Glenfield Lane Distric	t	
	tails of \$2,000,000 General			Roads 2nd Class.	156	
	Improvement Bonds, Series 1970 of Hamilton County, Tenn.,	7		GRUBB SUBDIVISION:		
***	authorizing and Directing the			Resolution-Closure & Abandon-	1	
	Sale_Thereof_and_Levying_Taxes			ment_of_the_Following_Unopened	d	
****	to Pay the Principal of and Interest on said Bonds.	-34		and Unnamed Streets Being in the Grubb Subdivision.		
:	November 18, 1970			GULF OIL COMPANY:		
	GIBSON, LEOTA C., JOHN C. & WM. M.			Resolution-Accepting Bid ofGulf_Oil_Company_for_Approxi=		
	cultural & Rural Residential			mately 65,000 Gallons of		
1	Districts to General Business			Premium Gasoline for the Gas		
	District A Tract of Land Being Part of Lot 21, Section 13,	J		Station & Silverdale Shop in the Amount of \$.1279. Bid to		
	Township 6, Range 3W on East			be-for-a-Three-Months-Supply-		
	Brainerd Road.	49		4-26-71 thru 7-26-71. May 5, 1971	188	
	December 2, 1970 — GUFFEY, JAMES-H.:			GARFIELD ROAD REZONING:		
	Resolution-Rezoning from Agri-			Resolution-Rezoning from Agri		
	cultural District to Rural Residential District a Tract			cultrual-District-to-Wholesal & Light Industrial District a	1	
	of Land Being in the SW 1/4 of t	he		Tract of Land Located some 12	65' Eas	st
	NW-%-of-Section-32, Township	·····		of_Garfield_Road_on_South_Lin	1	`
	3, Range 2, West of the Basis Line, Ocoee District.	66		GRADALL FOR HIGHWAY DEPARTMENT:	209	
	GUFFEY, JAMES H : Resolution Rezoning from Agri-			Resolution-Accepting_Bid_of_	ļ	
	cultural_District_to_Rural	•		Power Equipment Company for		
	Residential District a Tract			one Warner & Swasy Model 300 Hydro-Scopic Gradall with Re-	1	
	of Land, being a Part of the			mote Control for the Hamilton		
	Wallace Moon Tract. GENERAL FUND AMENDED:	66		County Highway-Department-in-	1	
	Resolution-To Amend the Count	Y	-	the Amount of \$44,116.00.	214	
	General_Fund_Budget_by_Adding					
	Miscellaneous Appropriation.	68				
		•				
				4		70
·		8			·	

	1		1 1	1	·	-	
	!	1	1	1			1
	1		1	1	7077 (0.14)		'
		June 2, 1971		 	August 4, 1971 (Con't.) GUNTER, JENNIE LEE:		
		GOLD POINT CIRCLE ROAD:		1	Resolution-Authority to Accept		
		cultural District to Industrial	[l'	Offer of Jennie Lee Gunter to Purchase Lots -10-&-11,-Block-8,		
		District a Tract of Land Located on Both Sides of Gold Point Cir-			Signal Hills Subdivision as Re-		
		cle Road some 600' S. of its	1	1	corded in Plat Book 8, P. 5, in the Register's Office of		
	,	Intersection-of-Fairview_Road	_241	 	Hamilton County, Tenn., in the		
		July 7, 1971 GRIBBLE, D. JOE:			Amount-of-\$200.00.—Reeves-No		
•		Resolution-Rezoning from Agri-			1920-2-6.	296	
		cultural District to Wholesale &-Light Industrial District			GEORGE, BOB, INC.:		
		A Tract of Land Located on the			Resolution-Authority-to-Accept- Offer of Bob George, Inc. to		
		North Side of East Crabtree		ļ	Purchase Lot West Part of 50,		
		Road, Across the Street from Dallas Bay Airport.	277		Ward 18, Ward-Bates-Bradford Subdivision, Reeves Tax No.	-	
		July-21,-1971		1	181-6-17, as-shown-in-Plat-Bk		
		GAS CODE OF 1969:			8, P. 51, in the Register's	3	
		At the direction of Judge Frost	å _ /		Office of Hamilton County, Tenn.,-in-the-amount-of-\$60.50.		
		copies-of-the-following-Build-ing@Codes are to be filed with	1		August 18, 1971		
		the County Court Clerk:	<u> </u>		-GREEN-SHANTY ROAD:		
		Plumbing_Code_of_1967	 	 	Resolution-Rezoning from Agri- cultural District to Tourist		
,		'Electrical Code of 1968 Gas Code of 1969	<u> </u> /	1	cultural District to Tourist Court & Motel District a Tract		
·		Building Code of 1969	283.		of Land Located on the South		
		GASOLINE FOR HAMILTON COUNTY DEPART			Line of Sue Drive, some .2 Mile	s	
		Resolution-Accepting Bid of		1	East_of_Green_Shanty_Road (DENIED)	312	
		Chevron Oil Company for a Three	<u> </u>	/	June 16, 1971	314	
		Months Supply of Hightest Gas-	,				
		oline for Various Departments			GROSS RECEIPTS TAX:		
Additional Control of the Control of		of \$.1275 Per Gallon.	1t 284		Resolution for Levying of Local Business Activities Tax.	249	
	1	GRUBB ROAD:		1	Dasiness Received Tax.		
		Resolution-To-Declare Grubb-Rd.	1 1				
	D 11 1 1 1 1 1 1 1 1 1 1 1 1 1 1 1 1 1	Lori Lane & Truan Drive Distric	284				
		RoadsGYPSY_LANE:	284				
		Resolution-To Declare Gypsy			- 1		
		Lane a District Road.	285	1			
S		GRANT, HERBERT: Motion-To Remove Mr. Herbert	1	d			
	P 17	Grant from the position of	<u> </u>	1			
		Warden at the Silverdale Work-				,,	
		house. GRAND JURY_REPORT RE: HERBERT_GRANT	286				
		Excerpt from Grand Jury Report.		1			-
		-GRANT, HERBERT:		/			
		Motion-To employ Mr. Herbert Grant to be in charge of the	.[]		1		
		Grant to be in charge of the sanitary_land_fill_at_Summit;					
		at a salary of \$400.00 per mo.,	,				
		effective July 26, 1971. August 4, 1971	287	1	`		
		GRAY. DRIVE: \		/			
		Resolution-Rezoning-from-Rural-	1 11	 			
		Residential District to Local	291	1			
		Business District a Tract of Land Located at 8182 E. Brainer	ا ما				
		Rd. Being on the South Side of		1			
_		E-Brainerd-Rd.,-100'-West-of-G	ray	1			
		GADD ROAD & HIGHWAY 153:		 			
		GADD ROAD & HIGHWAY 153: Resolution-Rezoning-from-Agri-	. !				
-		cultural District to Local		1			
		Business District a Tract of					
		Land_Located_at_the_SW_Inter- section of Gadd Road & Highway		/	A		
	-	153, Being 175 West of Highway		/			
	120 5-4	153.	291	1			
-		GRASSHOPPER ROAD:Resolution-Authority-to-Accept-	!	l			
		Offer of Seba S. Welch to Pur-					
		chase 1.9 Acres More or Less on	1 13	1			
	ļ	Grasshopper Road, Reeves No. 3037-1-3 in the Amount of		1			-
		\$250.00. \$250.00.	295	1			
		GUNTER, ROY LEE & JENNIE:		1			
		Resolution-Authority to Accept Offer of Roy Lee Gunter & wife	1 11				
		Jennie to Purchase Lots 20, 21,		1			
		22, & 23, Signal Hills Sub-	ļ	/			
		division as recorded in Plat		1			
·		Bk. 8, P. 5, in the Register's	1 _!				
		Office-of-Hamilton-Co., Tenn., Reeves No. 1930A-2-3 & •		1			
· _t		1930A-2-4-in-the-Amount-of		/			24-
	 '	\$400.00.	295	/ '			-

BEALT LEAST Resolution-Chapters, mining Trucks for the Highway & Halo tenance impartments in. the Resolution-Chapters, mining R							
RAMENY LAMES RADIATION TO DECLARA RATAY Loss A District Road. Loss A District Road. Resolution-According Flow April Resolution-According Hill of Co. Resolution-According		October 7, 1970			November 4. 1970		
Lane A District Bond. Stiffmar of convertibeNorth of control District to Union Read Stiffmar of convertibeNorth of control District and Part of Control District to Union Read Stiffmar of Control District to Union Read Stiffmar of Control District District and District to Union Read Stiffmar of Control District Distr					HAMIL SUBDIVISION:		
STRONGY - PRINTEDNOC-DEST. Respitation-Accepting factors Respitation-Accepting factors (10) 1971 CMC 's ton Field-Up Trucks for the Highway & Knin- Tenter for the Highway & Knin- Tenter for the Highway & Knin- Tenter for the Highway & Knin- Tenter for the Highway & Knin- Tenter for the Highway & Knin- Tenter for the Highway & Knin- Tenter (10) 1971 CMC 's ton Field-Up Administration of Highway & Knin- Tenter (10) 1971 CMC 's ton Field-Up Mandall Highway & Knin- Mandall Highway		· · · · · · · · · · · · · · · · · · ·			Resolution-Rezoning from Agri-		·
Resultation.Accepting Rid of C. for (0) 1971 (Cet & ton File-up) Frucks for the Highway & Salar tenance Department in the - Resolution.Accepting Rid of C. Highway & Salar tenance Department in the - Resolution.Accepting Rid of C. Highway & Salar Highway & Salar Resolution.Accepting Rid of C. Resolution.Accepting Rid of Rid			2				· —
Trucks for the Highway & Main Francis For State Stat		Resolution-Accepting Bid of	·				
tenance_Departments_in_the manust of \$799.00 departments in_the manust of \$799.00 departments in_the manust of \$799.00 departments in_the manust of \$790.00 departments in_the manust of \$700.00 departments in_the manustant of \$700						li li	
ABOUNT of \$7296.00. INDITION INTERNATION INTERNATION Profess (1) March Prof		· · · · · · · · · · · · · · · · · · ·					
HANGELES, HERSCHILL-PORTS DE- Resolution-Authority to Accept Model to Control to Accept Model to Control to Accept Model to Control to Accept Model to Control to Model to Control Model to Control to Model to Control Model to Control to Model to Control Model to		,	4				····
offer of Broschel Rawkins and wide policy and the Manual College of the Manual College o		l			Three (3) New-1971 Model Auto-	· · · · · · · · · · · · · · · · · · ·	
chase Lot 21, B. 5, used 12, characters to Pour chase Lot 21, B. 5, used 12, characters park, Resmac raw was a character character characters of English Characters and the characters of English Char							
Cherokee Pack, Neeves Tax #812. 4-18, ps. shown in Pack EM. 14. 5-18, ps. shown in Pack EM. 14. 5-18, ps. shown in Pack EM. 14. 5-18, ps. shown in Pack EM. 14. 11. 12. 12. 12. 12. 12. 12.		wife,-Doris-EHawkins-to-Pur			in-the-Amount-of-\$10,979.02.	35-	
### A: 18, mas. ### A: 20.00					•	1 A	
of mainton county, renn. in the heaves are stated and the state of the					·		
the Ageount of \$1,300,00. IRAMLER, A. 1. 6 MAISEY L: Resolution-Authority to Accept Offer of A. 3., 18mals mow wife, Declar of A. 3., 18mals					· · · · · · · · · · · · · · · · · · ·	е	
HANLER, A. J. S. DAISEY L.: Resolution-Authority to Accept Offer. of A. J., Hamler and wife, Daisey J., Hamler and wife, Daisey J., Hamler and wife, Daisey J., Hamler to Furchasp Long J., Hamler and wife, See J. S. Sander and J. S. Sander and J. S. Sander and J. S. Sander and J. S. Sander and J. S. Sander and J. S. Sander and J. S. Sander and J. S. Sander and J.			11	-			
Offer. of. A. J. Hamler and wife, Daisey I. Hamler to Purchase Lot 13.7-81.7-2. Ward-19Atlang ton Plan. Revers Tax 4172-2.103. Beautiful Hamler to Purchase Lot 13.7-9.1.7-2. Ward-19Atlang ton Plan. Revers Tax 4172-2.103. Beautiful Hamler McGreen Hamliton County, Tenn. in the Manual of Fisch. Soc. September. 1970. Beautiful Hamler and wife Control Hamliton County, Tenn. in the Wife, Shereline-Hitchell-to Purchase Lots 9.10, 11, 12 & 13. Warmer's Bab. of Hamliton's Offer of A. J. Hamler and wife Control Hamliton's Offer of A. J. Hamler and wife Control Hamler Hamler's Offer of Hamliton's Offer of Hamliton's Offer of Hamliton's Offer of Hamler's Offer Of		HAMLER, A. J. & DAISEY L.:			Reeves No. 3205-8-2, 150' x		
Dalasy L. Hamler to Purchase Lot-13-pH-2-yawd-0-19-Aling ton Plan, Reeves Tax #172-3-100, as shown in Plan Ex. 4. P. 7-55; in-the Register's Office of. Report of Sibo.00. Report of Report of Sibo.00. Report of Sibo.00. Report of Sibo.00. Report of Sibo.00. Report of Sibo.00. Report of Sibo.00. Report of Sibo.00. Report of Colvery Report of Sibo.00. Report of Colvery Report of Report of Report of Report of Report of Report of Report of Sibo.00. Report of Repor				,		35	
ton Plan, Revers Tax 8172-3-10, ns shown in Plat Bk. 4, P. 2-5, in-the-Registorf-a.office. in-the-Regi	-		,		•		
in.the.Register's.Office.of Hamilton County, Tenn. in the Amount of \$15.00: HAMMER, A. J. & DANISK I.; Resolution-Authority to Accept Office of A. J Honler and Act of the Market of St. 10, 11, 12, 6 Resolution-Authority to Accept Office of A. J Honler and Act of the Market of St. 10, 11, 12, 6 Resolution-Authority to Accept Office of A. J Honler and Act of the Market of St. 10, 11, 12, 6 Resolution-Authority to Accept of St. 11, 12, 7, 8 and 19, 11, 12, 6 Inc. 11, 12, 7, 2 and 19, 14, 11, 12, 13, 13, 14, 12, 14, 14, 14, 14, 14, 14, 14, 14, 14, 14		Lot-13, B1. 2, Ward-19, Arling-				44	
in the Register's Office of Hamilton County, Tenn. in the Manutor of \$165.00. HAMER, A. J. & DAISSY M.:		ton Plan, Reeves Tax #172-3-10A					
Hamilton County, Tenn, in the Abount of \$185.00. Abount of \$185.00. Resolution-Authority to Accept to Purchase Lott 3, 10, 11, 2 and the Register's Officer of Miles And to Purchase Lott 17, 12, 2 ward 19, Ariling ton Plant Re. 4, 9, 9, 10, 11, 12, 12, 10, 11, 12, 12, 10, 11, 12, 12, 10, 11, 12, 12, 12, 12, 12, 12, 12, 12, 12		in_the_Register's_Office_of			Resolution-Authority to Accept		S
HAMMES, A. J. & DAISSY L.; Resolution-Authority to Accept Offer-Of-AJHamler-and-wife Daisey L. Hamler and-wife Daisey L. Hamler and-wife Daisey L. Hamler and-wife Daisey L. Hamler and wife Daisey		Hamilton County, Tenn. in the]-]		*		
Resolution-Authority to Accept Offer of A. J Hamler and wife Daisey L. Hamler to Purchase Lot 11, Bl. 2, Ward 19, Aling- ton Plan, Reeves Tax, #372-3-10 as shown in Plat Bk. 4, P. 2-5 in the Register's Office of Hamilton County, Tenn. in the December 3, 1000 Beaming County, Tenn. in the Beaming County, Tenn. in the Local County, Tenn. in the December 3, 1000 Beaming County, Tenn. in the December 3, 1000 Beaming County, Tenn. in the December 3, 1000 Beaming County, Tenn. in the December 3, 1000 Beaming County, Tenn. in the December 3, 1000 Beaming Sub. of Mamilton of Co. C. PLOTE: Resolution-Authority to Accept Offer of Contents. Pridedl., C. C. Plott, Andy Houser, Trustees Of-Colvery Raptist-Church to Purchase Lot 11, Ward 17, Manning Sub., Reeves Tax #38- 27-5, as shown in Plat Bk. 7, Beach of County, Tenn. in the December 3, 1070 Beach of County, Tenn. in the December 3, 1070 Beach of County, Tenn. in the Register's Office of Report for October, 1970 Beach of County, Tenn. in the Resolution-Apartment Tenn. In the Resolution-Apartment Tenn.		•	11				:
Dalsey L. Hamler to Purchase Lot 11, B1, 2, ward 19, Arling ton Plan, Reeves Tax.#172.3-10 as shown in Plat Bk. 4, P. 2-5 in the Register's Office of Hamilton County, Tenn. in the Amount of \$137.49. BUSER, ANNY, CHARLES-FRIDELL, C. C. FLOTT: Resolution-Pathtority to Accept Operation of Callwary Replication of Store of Hamilton County, Tenn. P. 11, in the Register's Office of HUMANE EDUCATIONAL SOCIETY, INC. Report for August, 1370. Resport for August, 1370. Add-Health Department-Formed the County General Part Respondence of Store of Store of Standard Respondence of Store o		Resolution-Authority to Accept					
tot 1, B1. 2, Ward 19, Arlland ton, Plan, Revesy Text, M172-3-10 Healton County, Tenn, in the as shown in Plat BR. 4, P. 2-5 in the Register's Office of Hamilton County, Tenn, in the Amount of \$327.49. in the Register's Office of History, LUCLIE-CIR.—CT.—CIK.; in the Register's Office of History, LUCLIE-CIR.—CT.—CIK.; Report for October, 1970. BOSSER, ANDY,—CHARLES-FRIDDELL, Resolution-Anthor: Hawto to December 2, 1970 Resolution-Anthority to Accept Resolution-Anthor: Hawto to Purchase Lot 11, Ward 17, Resolution-Anthority to Accept Purchase Lot 11, Ward 17, Report of Control of Hamilton County, Tenn in the Amount of \$303.95. BURNAME EDUCATIONAL SOCIETY, INC.; Report for July, 1970. Resolution-Accepting Bid of Hamilton County General Tucling Line For Low Hamilton County General Education County General County General Education County General		1			•		
as shown in Plat BR. 4, P. 2-5 in the Register's Office of Hamilton County, Tenn. in the Amount of \$110.00. Hamilton County, Tenn. in the Amount of \$110.00. HOUSER_AMNY_CHARLES-FRIDDELL, C. C. PIOTT: Resolution-Authority to Accept Offer.of. Charles.Friddell, C. C. Plott: Resolution-Authority to Accept Offer.of. Charles.Friddell, C. C. Plott. Resolution-Authority to Accept Offer.of. Charles.Friddell, C. C. Plott. Resolution-Authority to Accept Offer.of. Charles.Friddell, C. C. Plott. Resolution-Authority to Accept Offer.of. Charles.Friddell, C. C. Purchase Lot 11, Ward 17. Manning Sub, Reeves Tax #39. Plott. And Houser. Trustees Of Calvary Baptist Church to Purchase Lot 11, Ward 17. Manning Sub, Reeves Tax #39. Plott. And Houser. Trustees Of Calvary Baptist Church to Purchase Lot 11, Ward 17. Manning Sub, Reeves Tax #39. Plott. And Houser Tax #39. Plott. And Houser Tax #39. Plott. And House Reverse Tax #39. Plott. And House Bulletin County To House House Tax #39. Offer Hamilton County. Thou. Resolution-Offer July, 1970. Resolution-To Amen the County General Purd Bidge' Ey Adding Or Deduct-Health Department-Project Add-HealthDepartment-Project Add-HealthDepartment-Project Of Building Reed for Hamilton The Hamilton County Schools' In the Hamilton Deduct-Health Department-Project Of Building Reed for Hamilton The Hamilton County Schools' In the Hamilton Deduct-Health Department-Project Offer. Building Reed for Hamilton The Hamilton County Schools' In the Hamilton Deduct-Health Department-Project Offer. Building Reed for Hamilton The Hamilton County Highway Department Hamilton County Highway Department Offer. Building Reed for Hamilton The Hamilton County Schools' In the Hamilton Offer. Building Reed for Hamilton Offer. Building Reed for Hamilton The Hamilton County Schools' In the Hamilton The Hamilton County Schools' In the Hamilton The Hamilton County Schools' In the Hamilton County Scho		Lot 11, Bl. 2, Ward 19, Arling		ļ. 	in the Register's Office of		·
HIMSON-LUCILE-CIR. CT. CLK.: Report for October, 1970. 58 Amount of \$110.00. HOUSER_ANDY_CHARLES FRIDDELL, C. C. PLOTT: Resolution-Authority to Accept Offer of Commies E. Hawk to Plott, Andy Houser, Trustees Of-Calvary Esptist Church to Putchase Lot 11, Ward 17, Manning Sub., Reeves Tax #38- 27-5, as. shown in Plat-Bk1, P. 11, in the Register's Office of Hamilton County, Tennessee in the Amount Of #Amount of \$403.95. HUMANS EDUCATIONAL SOCIETY, INC.: Report for August 1970. HAMILON-COUNTY SHOULD AND SUBBLE Report for August 1970. HAMILON-COUNTY SHOULD AND SUBBLE Report for August 1970. HAMILON-COUNTY SHOULD AND SUBBLE Report for August 1970. HAMILON-COUNTY SHOULD AND SUBBLE Report for August 1970. HAMILON-COUNTY SHOULD AND SUBBLE Report for August 1970. HAMILON-COUNTY SHOULD AND SUBBLE Report for August 1970. HAMILON-COUNTY SHOULD AND SUBBLE Report for August 1970. HAMILON-COUNTY SHOULD AND SUBBLE REPORT FOR AUGUST						53	
Amount of \$110.00. BIOUSER_ANDY_CHARLES FRIDDELL, C. C. PLOT: Resolution-Authority to Accept Offer of Fonnie E. Hawk to Offer of Fonnie E. Hawk to Offer of Fonnie E. Hawk to Offer of Fonnie E. Hawk to Offer of Fonnie E. Hawk to Offer of Fonnie E. Hawk to Plutchage Lot 121, Frazier's E. Plott, Andy Houser, Trustees Of Calvary Baptist Church to Putchage Lot 121, Frazier's E. Plott, Andy Houser, Trustees Of Calvary Baptist Church to Putchage Lot 121, Frazier's E. Plutchage Lot 121, Frazier's E. Putchage Lot 121, Frazier's E. Putchage Lot 121, Frazier's E. Reeves, Tax #29-22-25, as shown in-Plat-Bk. 5, -P. 62, in-the Register's Office of India India County, Tennessee in the Amount of, \$30.00. Plutching Lot 121, Frazier's E. Putchage Lot 121, Frazier's E. Register's Office of India County, Tennessee in the Amount of, \$30.00. Plutching Lot 121, Frazier's E. Putchage Lot 121, Frazier's E. Reves, Tax #29-22-25, as shown in-Plat-Bk. 5, -P. 62, in-the Register's Office of India County, Tennessee in the Amount of, \$30.00. Plutching Lot 121, Frazier's E. Resolution County, Tennessee in the Amount of, \$30.00. Resolution Resolutio					HIXSON,-LUCILE-CIRCTCLK.:	· · · · · ·	
HAMK, NONNIE R. HAMK Besolution-Authority to Accept		recommendation from the contract of the contra		·		58	
Resolution-Authority to Accept Offer of Charles Friddell, C.C. Plott, Andy Houser, Trustees of Calvary Saptist Church to Purchase Lot 11, ward 17, Nanning Sub., Reaves Tax #38- 27-5, as shown in Plat BK1, P. 11, in the Register's Office of Hamilton Of Hamilton County, Yenn. in the Amount of \$403.95. HUMANE EDUCATIONAL SOCIETY, INC.: Report for July; 1970. Resolution-To Amend the County General Fund Büdget by Adding or Deducting the Following: Add-Health Department—Timpunize- tion Project-Federal Side, 369.619.00 HAJOCA CORPORATION: Resolution-Accepting Bid of HUMANE EDUCATIONS. Resolution-To Amend the County General Fund Büdget by Adding Federal (4,521.00) Mid-State Materials Company & Mid-State Materials Company & Mid-State Materials Company & Mid-State Materials Company & Mid-State Materials Company & Mid-State Materials Company & Mid-State Materials Company & Mid-State Materials Company & Report for September, 1970. Report for September, 1970. Report for September, 1970. Resolution-Accepting Bid of Forest Cate Ford, Inc., for Two New 1971-Model-Automobiles for the Highway Department in the Amount of \$5,947.80. Bl HHAMILTO-COUNTY-School OF BUILDING NEEDS: The Hamilton County School The Hamilton County School The Hamilton County Schools in the amount of \$8,054,000.00 (Projection not for Copy, but filed with these Minutes.) HIGHWAY DEPARTMENT MATERIALS: Resolution-Accepting Bid of Forest Cate Ford Resolution-Accepting Bid of HAJOCA CORPORATION: Resolution-Accepting Bid of HAJOCA CORPORATION: Resolution-Automobiles Resolution-Automobiles Resolution-Automobiles Resolution-Accepting Bid of HAJOCA CORPORATION: Resolution-Automobiles Resolution-Automobiles Resolution-Automobiles Resolution-Automobiles Resolution-Automobiles Resolution-Automobiles Resolution-Automobiles Resolution-Automobiles Resolution-Automobiles Resolution-Automobiles Resolution-Automobiles Resolution-Automobiles Resolution-Automobiles Resolution-Automobiles Resolution-Automobiles Resolution-Automobiles Resolution-Automobiles Resolution-Aut		· · · · · · · · · · · · · · · · · · ·					
Offer of Charles Friddell, C. Purchase Lot 12], Frazier's #2. Plott, Andy Houser, Trustees of Calvary Baptist Church to Purchase Lot 11, Nard 17 Meaning Sub., Reeves Tax #38-27-5, as shown in-Plat-Bk5, P-62-in-the Register's Office of Hamilton Office of Hamilton County, Tenn-in the Amount of \$403, 95. HUMANE BUCATIONAL SOCIETY, INC: Report for July, 1970. Report for August, 1970. Cotober 21, 1970 HEALTH-DEPARTMENN-BUGBET- AMENDED: Resolution-To Amend the County Of BUILDIN NEEDS: General Fund Budget by Adding or Deducting the Following: Add-HealthDepartment-TB Project of Buddlen Meeds for Hamilton Add-Health Department-Tmunization Project-Federal Tion Project-Federal Si0, 396,000 Deduct-Health Department-Tuminiag- Tenderal Family Planning- Federal Si0, 969,000 HAJOCA CORPORATION: Resolution-Accepting Bid of Hajoca Corporation for One (1) Gas Fired Water Heating System, Model-NoCF-470-Th-Lochinvar, for the Bast Ridge Elementary 29 School in the Amount of \$1567,00. HEARTSHORD AND AMOUNT OF SEPECATION OF SULPIN Ameterials Co., Inc., for a Signal Amilton County Schools in the amilton County Schools in the amilton County School Sin the Sin Lock School Sin the Sin Lock School Sin the Sin Lock School Sin the Sin Lock School Sin the Sin Lock School Sin Lock School Sin the Sin Lock School Sin Lock School Sin Lock School Sin Lock School Sin Lock School Sin Lock School Sin Lock School Sin Lock School Sin Lock School Sch		C. C. PLOTT:					-
Plott, Andy Houser, Trustees of-Calvary Paptists Church to Purchase Lot 11, Ward 17, Nanning Sub., Reeves Tax #38- 27-5, as. shown. in Plat. Bk 5, -62, in-the Register's Office of Hamilton County, Tennessee in the Amount 27-5, as. shown. in Plat. Bk 1, P. 11, in the Register's Office Of Hamilton County, Tenn. in the Amount of \$403.95.		- · · · - · · · - · · · · · · · · · · ·				,	
Purchase Lot 11, Ward 17, Manning Sub., Reeves Tax #38- 27=5, as. shown.in Plat.Bk1, P. 11, in the Register's Office of Hamilton County, Tenn. in the Amount of \$403.95. Report for July, 1970. October 21, 1970 HMANNE EDUCATIONAL SOCIETY, INC.: Report for August, 1970. October 21, 1970 HAMILTON-COUNTY SCHOOL-PROJECTION Resolution-To Amend the County General Fund Budget by Adding or Deducting the Pollowing: Add-HealthDepartment-TB Project flow Frederal Tion Project-Federal HGHWAY DEPARTMENT AGENCY For New-1971 Model-Automobiles Resolution-To Amend the County General Fund Budget by Adding Or Deducting the Pollowing: Add-HealthDepartment-TB Project Slot, 376:00 Add-HealthDepartment-Tmanunize tion Project-Federal HGHWAY DEPARTMENT AGENCY For New-1971 Model-Automobiles Resolution-To Amend the County OF BUILDING NEEDS: BOULDING NEEDS: BOULTING NEEDS: BOULTING NEEDS: BOULTING NEEDS: BOULTING NEEDS: County Schools in the amount of \$8,054,000.0 (Projection of Suiding Needs for Hamilton County Highway Department of \$8,054,000.0 (Projection not for Copy, but filed with these Minutes, these Minutes, HIGHWAY DEPARTMENT MATERIALS: Resolution-Accepting Bid of Heigloca Corporation for One (1) Gas Fired Water Heating System, Model-NoCr-470-Th-Lochinvar; for the East Ridge Elementary School in the Amount of \$1567,00. HIXSON, LUCILE-CIR. CIK.: Report for September, 1970. Report for September		Plott, Andy Houser, Trustees			Reeves, Tax #29-22-5, as shown		
Manning Sub., Reeves Tax #38 27-5, as shown in Plat Bk. 1, p. 11, in the Register's Office of Hamilton County, Tenn, in the Amount of \$403.95. HUMANE EDUCATIONAL SOCIETY, INC.: Report for Vuly, 1970. Report for August, 1970. Resolution—Acquesting Bid of Portest Cate Ford, Inc., for the Highway Department in the Amount of \$5,947.80. Ball HEALTH-DEPARTMENT-BUDGET AMENDED—HAMILTON—COUNTY-SCHOOLS—PROJECTION OF BUILDING NEEDS: General Fund Büdget by Adding Or. Deducting the Following Add—HealthDepartment—TBP Project of Building Needs for Hamilton County School Board presented a Projection not for Copy, but filed with these Minutes of \$8,054.00. Deduct-Health Department—County—Veide Family Planning—Federal (4,521.00) HAJOCA CORPORATION: Resolution—Accepting Bid of Hasoca Corporation for One (1) Gas Fired Water Heating System—Model—No.—CP-470—ThDochinvar, for the East Ridge Elementary School in the Amount of \$1567.00. HUMANE EDUCATIONAL SOCIETY, INC.: Report for September, 1970. 23 Report for September, 1970. 24 Reports for September, 1970. 25 Resolution—Accepting Bid of Acceptoffer of Mm. F.—Batfield & Acceptoffer of Mm. F.—Batfield & Acceptoffer of Hamilton County—School Battle Ball Ball Ball Ball Ball Ball Ball Ba					i i i i i i i i i i i i i i i i i i i		
P. 11, in the Register's Office Of Hamilton County, Tenn. in the Amount of \$403.95. HUMANE EDUCATIONAL SOCIETY, INC.: Report for July 1970. Report for August, 1970. HEALTH-DEPARTMENT EDUCET AMENDED: Resolution-To Amend the County General Fund Budget by Adding Or Deducting the Pollowing: Add-Health Department-TB Project Of Building Needs for Hamilton Add-Health Department-TB Project Of Building Needs for Hamilton Add-Health Department-TB Project County-wide Family Planning- Federal County-wide Family Planning- Federal RAJOCA CORPORATION: Resolution-Accepting Bid of HAJOCA CORPORATION: Resolution-Accepting Bid of HISON, LUCILE-CIR. C.T. C.K.: Report for November, 1970. HINSON, LUCILE-CIR. C.T. C. C.K.: Report for September, 1970. Resolution-Accepting Bid of HIMANE EDUCATIONAL SOCIETY, INC.: Reports for September, 1970. Resolution-Accepting Bid of HIMANE EDUCATIONAL SOCIETY, INC.: Reports for November, 1970. Resolution-Auchinority to Reports for September, 1970. Reports for	- -				County, Tennessee in the Amoun		
THIGHNAY DEPARTMENT CARS: the Amount of \$403,95 16 HUMANE EDUCATIONAL SOCIETY, INC.: Report for July 1970. Report for August, 1970. October 21, 1970 HEALTH-DEPARTMENT-BIOEGET AMENDED: Resolution-To Amend the County General Fund Budget by Adding or Deducting the Following: Add-HealthDepartment-TB Project Tion Project-Federal Tour New 1971-Model-Automobiles For the Highway Department HALLTON-COUNTY-SCHOOLS PROJECTION OF BUILDING NEEDS: O		i i			· · · · · · · · · · · · · · · · · · ·	71	
the Amount of \$403.95.		· · · · · · · · · · · · · · · · · · ·	•		· · · · · · · · · · · · · · · · · · ·		
Report for July 1970. 17-6 Report for August, 1970. 17-K Report for August, 1970. 17-K Report for August, 1970. 17-K Cotcher 21, 1970 HEALTH-DEPARTMENT-BUDGET-AMENDED:- Resolution-To Amend the County General Fund Büdget by Adding Or Deducting the Following: Add-HealthDepartment-TB Project Side For Department of System of Building Needs for Hamilton Add-HealthDepartment-TB Project To Building Needs for Hamilton Of System of Building Needs for Hamilton Of System o		the Amount of \$403.95.	16	·			
Report for August, 1970. October 21, 1970 HEALTH-DEPARTMENT-BUDGET-AMENDED:- Resolution-To Amend the County General Fund Büdget by Adding or Deducting the Following: Add-HealthDepartment-TB Project \$105,376-00 Add-Health Department-Immunization Founty-Wide Family Planning- Federal (4,521.00) HAMICON-County-Wide Family Planning- Federal (4,521.00) HAJOCA CORPORATION: Resolution-Accepting Bid of Hajoca Corporation for One (1) Gas Fired Water Heating System, Model-No-cF-470-Th-Lochinvar, for the East Ridge Elementary School in the Amount of \$1567.00. HUMANE EDUCATIONAL SOCIETY, INC.: Reports for September, 1970. 23 Resolution-Accepted in Plan Bid School in the Resolution-Accepted in Plan Bid School in the Resolution For September, 1970. 27 Lots 8 & 9, Bl. 8, Signal Hills-Subdivision-as-Recorde in Plan Bid School in the Resolution For September, 1970. 27 Lots 8 & 9, Bl. 8, Signal Hills-Subdivision-as-Recorde in Plan Bid School in the Resolution For September, 1970. 27 Lots 8 & 9, Bl. 8, Signal Hills-Subdivision-as-Recorde in Plan Bid School County, Tenn. in the Amount of \$200.00. 100			1 <i>7=</i> c-		a contract of the contract of		
HEALTH-DEP ARTMENT-BUDGET- AMENDED: Resolution-To Amend the County General Fund Budget by Adding or Deducting the Following: Add-HealthDepartment-TB Project Side Following: Add-Health Department-Immunization of \$3,054,000.00. (Projection not for Copy, but filed with these Minutes.) Beduct-Health Department- County-wide Family Planning- Federal (4,521.00) HAJOCA CORPORATION: Resolution-Accepting Bid of Hajoca Corporation for One (1) Gas Fired Water Heating System, Model-NoCP-470-Th-Lochinvar, for the East Ridge Elementary School in the Amount of \$1567.00. HUXSON, LUCILE-CTR. CT. CLK: Report for September, 1970. HUXAND EDUCATIONAL SOCIETY, INC.: Reports for September, 1970. Resilved For Model Report For September, 1970. Register's Office of Hamilton Resilved For September, 1970. Register's Office of Hamilton Register's Office of Hamilton Register's Office of Hamilton County-Richard Application Add-Health Department For One (1) Road Health Department Application Reports for November, 1970. Resolution-Accepting Bids of Vulcan Materials Company & Wid-State Materials Co., Inc. for -a-Six, Months Supply-of Road Materials for the Hamil- ton County Highway Department 84 HIXSON, LUCILE-CTR. CT. CLK: Report for November, 1970. Resolution-Authority to Resolution-Authority to Resolution-Authority to Resolution-Authority to Resolution-Authority to Resolution-Authority to Resolution-Authority to Resolution-Authority to Resolution-Authority to Resolution-Authority to Resolution-Resolution Resolution-Resolu		1 1	1		for the Highway Department in		
Resolution—To Amend the County General Fund Budget by Adding or Deducting the Following: Add—HealthDepartment—TB Project Si05,376:00 Add—HealthDepartment—Immunize— tion Project-Federal Beduct—Health Department— Syndam Fund Budget by Adding Of Suilding Needs for Hamilton County-Schools in the Amount of \$8,054,000.00. (Projection not for Copy, but filed with these Minutes.) Deduct—Health Department— County-wide Family Planning— Federal Syndam Si09,619.00 HAJOCA CORPORATION: Resolution—Accepting Bid of Hajoca Corporation for One (1) Resolution—Accepting Fide of Hajoca Corporation for One (1) Hodel—No.—CF-470-Th—Lochinvar, for the East Ridge Elementary School in the Amount of \$1567.00. HUMANDE EDUCATIONAL SOCIETY, INC.: Reports for September, 1970. Reports for September, 1970. Reports for September, 1970. Reports for September, 1970. Reports for September, 1970. Reports for September, 1970. Register's Office of Hamilton County, Tenn. in the Amount of \$200.00. Register's Office of Hamilton County Hamilton County Highway Department Reports for November, 1970. Report for November, 1970. Report for November, 1970. Resolution—Authority to Resolut		· · · · · · · · · · · · · · · · · · ·			•		
General Fund Büdget by Adding or Deducting the Following: Add-HealthDepartment-TB Project \$105,376:00 of Building Needs for Hamilton County-Schools in the amount of \$8,054,000.00. (Projection not for Copy, but filed with these Minutes.) Beduct-Health Department-T 21		•	The state of the s				**************************************
Add-HealthDepartment-TB Project \$105,376:00 Add-Health Department-Immunization of \$8,054,000.00. (Projection not for Copy, but filed with these Minutes.) Deduct-Health Department- County-wide Family Planning- Federal (4,521,00) HIGHWAY DEPARTMENT MATERIALS: Resolution-Accepting Bids of Vulcan Materials Company & Widen Materials Company & Widen Materials Company & Widen Materials for the Hamilton County Highway Department to County Highway Department and Materials for the Hamilton County Highway Department with the sense of the Minutes.) Gas Fired Water Heating System, Model-No. CF-470-Th-Lochinvar, for the East Ridge Elementary provided Elementary for the East Ridge Elementary provided Element		General Fund Budget by Adding			The Hamilton County School		
S105,376-0 Add-Health Department-Immunization of \$8,054,000.00. (Projection not for Copy, but filed with these-Minutes.) Deduct-Health Department- County-wide Family Planning- Federal (4,521.00) HAJOCA CORPORATION: Resolution=Accepting Bid of Hajoca Corporation for One (1) Gas Fired Water Heating System, Model-NoCF-470-Th-Lochinvar, for the East Ridge Elementary School in the Amount of \$1567.00. HIXSON, LUCILE-CTR, CT, CLK: Reports for September, 1970. Reports for September, 1970. HUMANE EDUCATIONAL SOCIETY, INC:: Reports for September, 1970. Register's Office of Hamilton County, Tenn. in the Amount of \$200.00. County-Schools in the amount of \$200.00. (Projection not for \$8,054,000.00. (Projection not for \$0.00. (Projection not for for for for for powelled with these Minutes.) ### HIGHWAY DEPARTMENT MATERIALS: Resolution-Accepting Bid of Vulcan Materials Company & Vulcan Materials Company & Mid-State Materials Company & For as Subject of the Hamilton County Highway Department. #### HIGHWAY DEPARTMENT MATERIALS: Resolution-Accepting Bid of Vulcan Materials Company & Vulcan Materials Company & Mid-State Materials Company & For as Subject of Nounterlands Or Inc. for as Subject of Nounterlands of Nounterlands of Nounterlands of Nounterlands of Subject of Nounterlands of Nounterlands of Subject of Hamilton County, Tenn. in the Amount of \$200.00.		- I	t				· · · · · · · · · · · · · · · · · · ·
tion Project-Federal B,764.00 Deduct-Health Department- County-wide Family Planning- Federal (4,521.00) HIGHWAY DEPARTMENT MATERIALS: Resolution-Accepting Bids of Vulcan Materials Company & S109,619.00 HAJOCA CORPORATION: Resolution-Accepting Bid of Hajoca Corporation for One (1) Gas Fired Water Heating System, Model-NoCF-470-Th-Lochinvar, for the East Ridge Elementary School in the Amount of \$1567.00. HIXSON, LUCILE-CIR, CT, CLK.: Report for September, 1970. HIXSON, LUCILE-CIR, CT, CLK.: Report for September, 1970. HUMANE EDUCATIONAL SOCIETY, INC.: Reports for September, 1970. Resolution-Accepting Bids of Vulcan Materials Company & Mid-State Materials Co., Inc. for a-Six, Months-Supply-of Road Materials for the Hamil- ton County Highway Department 84 HIXSON, LUCILE-CIR, CT, CLK.: Report for November, 1970. Report for November, 1970. Beport for November, 1970. Resolution-Authority to Accept-Offer of WmF, Hatfield A wife, Aline R. to Purchase Lots 8 & 9, Bl. 8, Signal Hills-Subdivision-as-Recorded in Plat Bk. 8, P. 5 in the Register's Office of Hamilton County, Tenn. in the Amount of \$200.00. 100		\$105,376.0	p	-	County-Schools-in-the-amount-		The second secon
Beduct-Health Department- County-wide Family Planning- Federal (4,521.00)				 		<u> </u>	
County-wide Family Planning- Federal (4,521.00)	_	· · · · · · · · · · · · · · · · · · ·	b	,	these Minutes.)	81	
Federal (4,521.00) Vulcan Materials Company & \$109,619.00 Mid-State Materials Co., Inc. for a Six_Months Supply-of Road Materials for the Hamil-ton County Highway Department Supply-of Hajoca Corporation for One (1) HIXSON, LUCILE-CIR, CT, CLK.: Gas Fired Water Heating System, Model-NoCF-470-Th-Lochinvar, for the East Ridge Elementary Section of the Amount of \$1567.00. HIXSON, LUCILE-CIR, CT, CLK.: Report for November, 1970. 92 School in the Amount of \$1567.00. HIXSON, LUCILE-CIR, CT, CLK.: Report for September, 1970. 23 HUMANE EDUCATIONAL SOCIETY, INC.: Reports for September, 1970. 27 Accept-Offer-of-WmF. Hatfield Accept-Offer-of-WmF. Hatfield Accept-Offer-of-WmF. Hatfield Hills-Subdivision-as-Recorded in Plat Bk. 8, P. 5 in the Register's Office of Hamilton County, Tenn. in the Amount of \$200.00. 100		- 1	21				
Si09,619.00 Mid-State Materials Co., Inc. for a - Six, Months - Supply - of Road Materials for the Hamil- ton County Highway Department 84 HIXSON, LUCILE-CIR, CT, CLK.: Gas Fired Water Heating System, Report for November, 1970. 89 HUMANE - EDUCATIONAL SOCIETY, INC.: Report for September, 1970. 92 January 6, 1971 HIXSON, LUCILE-CIR, CT, CLK.: Report for September, 1970. 23 Resolution-Authority to Accept-Offer of -Wm. F. Hatfield Reports for September, 1970. 27 & wife, Aline R. to Purchase Lots 8 & 9, Bl. 8, Signyal Hills-Subdivision-as-Recorded in Plat Bk. 8, P. 5 in the Register's Office of Hamilton County, Tenn. in the Amount of \$200.00. 100			o)		Vulcan Materials Company &		
HAJOCA CORPORATION: Resolution-Accepting Bid of Hajoca Corporation for One (1) Gas Fired Water Heating System, Model-NoCF-470-Th-Lochinvar, for the East Ridge Elementary School in the Amount of \$1567.00. HIXSON, LUCILE-CIR, CT. CLK.: Report for November, 1970. HIXSON, LUCILE-CIR, CT. CLK.: Report for September, 1970. HIXSON, LUCILE-CIR, CT. CLK.: Report for September, 1970. Resolution-Authority to Accept-Offer-of-Wm. F. Hatfield Wife, Aline R. to Purchase Lots 8 & 9, Bl. 8, Signal Hills-Subdivision-as-Recorded in Plat Bk. 8, P. 5 in the Register's Office of Hamilton County, Tenn. in the Amount of \$200.00. Resolution-Athonal County, Tenn. in the Amount of \$200.00.					·		
Hajoca Corporation for One (1) Gas Fired Water Heating System, Model-NoCF-470-Th-Lochinvar, for the East Ridge Elementary 29 School in the Amount of \$1567.00. HIXSON, LUCILE-CIR. CT. CLK.: Report for November, 1970. 92 School in the Amount of \$1567.00. HATFIELD, WM. F. & ALINE R.: Report for September, 1970. 23 HUMANE EDUCATIONAL SOCIETY, INC.: Reports for September, 1970. 27 Resolution-Authority to Accept-Offer of-Wm. F. Hatfield & wife, Aline R. to Purchase Lots 8 & 9, Bl. 8, Signal Hills-Subdivision-as-Recorded in Plat Bk. 8, P. 5 in the Register's Office of Hamilton County, Tenn. in the Amount of \$200.00. 100		HAJOCA CORPORATION:			·		نعن
Gas Fired Water Heating System, Model-NoCF-470-Th-Lochinvar, for the East Ridge Elementary School in the Amount of \$1567.00. HIXSON,-LUCILE-CIRCTCLK: Report for September, 1970. Reports for September, 1970. Reports for September, 1970. Reports for September, 1970. Reports for September, 1970. Reports for September, 1970. Reports for September, 1970. Reports for September, 1970. Reports for September, 1970. Reports for September, 1970. Reports for September, 1970. Reports for September, 1970. Reports for September, 1970. Reports for September, 1970. Reports for September, 1970. Reports for September, 1970. Reports for September, 1970. Reports for September, 1970. Resolution-Authority to Accept-Offer-of-Wm. F. Hatfield Register for September, 1970. Resolution-Authority to Accept-Offer-of-Wm. F. Hatfield Register for September, 1970. Resolution-Authority to Accept-Offer-of-Wm. F. Hatfield Register for September, 1970. Resolution-Authority to Accept-Offer-of-Wm. F. Hatfield Register for September, 1970. Report for November, 1970. 92 HMANE EDUCATIONAL SOCIETY, INC.: Report for November, 1970. 92 Lotury F. & ALINE R.: Resolution-Authority to Accept-Offer-of-Wm. F. Hatfield Register for September, 1970. Report for November, 1970. 92 Lotury F. & ALINE R.: Resolution-Authority to Accept-Offer-of-Wm. F. Hatfield Register for September, 1970. Report for November, 1970. 92 Lotury F. Walling R. Report for November, 1970. 92 Lotury F. & ALINE R. Report for November, 1970. 92 Lotury F. & ALINE R. Report for November, 1970. 92 Lotury F. & ALINE R. Report for November, 1970. 92 Lotury F. & ALINE R. Report for November, 1970. 92 Lotury F. & ALINE R. Report for November, 1970. 92 Lotury F. & ALINE R. Report for November, 1970. 92 Lotury F. & ALINE R. Report for November, 1970. 92 Lotury F. & ALINE R. Report for November, 1970. 92 Lotury F. & ALINE R. Report for November, 1970. 92 Lotury F. & ALINE R. Report for November, 1970. 92 Lotury F. & ALINE R. Report for November, 1970. 92		<u> </u>				84	
Model-NoCF-470-Th-Lochinvar, for the East Ridge Elementary	-		,		Report for November, 1970.	89	
School in the Amount of \$1567.00. HIXSON, LUCILE-CIR. CT. CLK.: Report for September, 1970. HUMANE EDUCATIONAL SOCIETY, INC.: Reports for September, 1970. Reports for September, 1970. 27 Lots 8 & 9, Bl. 8, Signal Hills-Subdivision-as-Recorded in Plat Bk. 8, P. 5 in the Register's Office of Hamilton County, Tenn. in the Amount of \$200.00.		Model-NoCF-470-Th-Lochinvar,			HUMANE-EDUCATIONAL-SOCIETY, INC.:		
HIXSON, LUCILE-CIR. CT. CLK.: Report for September, 1970. HUMANE EDUCATIONAL SOCIETY, INC.: Reports for September, 1970. Reports for September, 1970. Reports for September, 1970. Reports for September, 1970. County, Tenn. in the Amount of \$200.00.		-			Report for November, 1970. January 6, 1971	92	
HUMANE EDUCATIONAL SOCIETY, INC.: Reports for September, 1970. Reports for September, 1970. Reports for September, 1970. Reports for September, 1970. Reports for September, 1970. Reports for September, 1970. Lots 8 & 9, Bl. 8, Signal Hills-Subdivision-as-Recorded in Plat Bk. 8, P. 5 in the Register's Office of Hamilton County, Tenn. in the Amount of \$200.00. 100		HIXSON,_LUCILE-CIRCTCLK.:			HATFIELD, WM. F. & ALINE R.:		
Reports for September, 1970. 27 & wife, Aline R. to Purchase Lots 8 & 9, Bl. 8, Signal Hills-Subdivision-as-Recorded in Plat Bk. 8, P. 5 in the Register's Office of Hamilton County, Tenn. in the Amount of \$200.00. 100			23		-	1d	~
Lots 8 & 9, Bl. 8, Signal Hills-Subdivision-as-Recorded in Plat Bk. 8, P. 5 in the Register's Office of Hamilton County, Tenn. in the Amount of \$200.00.			27	<u></u>	& wife, Aline R. to Purchase		
in Plat Bk. 8, P. 5 in the Register's Office of Hamilton County, Tenn. in the Amount of \$200.00.							
Register's Office of Hamilton County, Tenn. in the Amount of \$200.00.							
of \$200.00. 100	-				, -		
						100	· · · · · · · · · · · · · · · · · · ·
30							70
			3			(<u>-</u>	5

	·	HOUSE BILLS					
		April 21, 1971					
		HOUSE BILL NO. 185, Chapter No. 55,					
		PRIVATE-ACTS-OF-1971 (RE:-NUMBER-OF JURORS TO BE IMPANELED):					
		Resolution-Ratifying and Approv			1		
**************************************	·	ing House Bill No. 185, Chapter No. 55, Private Acts of 1971.	183				
		-HOUSE-BILL NO. 202, CHAPTER NO. 53, PRIVATE ACTS OF 1971 (RE: COMPENSA-					-
		TION OF ELECTION OFFICIALS):					
		Resolution-Ratifying & Approv- ing House Bill No. 202, Chapter No53, Private-Acts-of-1971.	104				
		· · · · · · · · · · · · · · · · · · ·	-104				
	k - 1						
						,	
	a=1			***************************************	1		ļ,
					*		
			<u> </u>				
	: :					2.1	
	,				I I) 	
							
	to annual relation to the second of the second of	,		2)			
.~~~	: :						
	g Maryin sa Baranda ir America — Antico — C						
						· · · · · · · · · · · · · · · · · · ·	:1
_	·———	1					
		\$ h \$ h		cilianinina anno materia i i communica.			
	ço <u>n</u>				:		
			**************************************		. The control of the		
				· · · · · · · · · · · · · · · · · · ·	,		

				: 			
							
				· 			
				C - v a. 4, va. 44, va. 4 , v		<u> </u>	
	24-3-1-1-1-1-1-1-1-1-1-1-1-1-1-1-1-1-1-1-						
						``````````````````````````````````````	
				:			
				· · · · · · · · · · · · · · · · · · ·			
	-		: <del></del> >				
						, <u></u>	
	-						
25				n <del></del>			31
,				,			

l							
	.	October 7, 1970			April 7, 1971		
_		October 7, 1370	·		April 7, 19-71		
		JOHNSON EST. PLAN:			JONES CARPET COMPANY:		
		Resolution-Authority-to-Accept-					
∦-		- chase Lot South 50 of 3, ward,			for_the_Courthouse_in_the_amoun	t	
		18, A. M. Johnson Est. Plan,	£		of \$5,445.00.	180្	
		Reeves Tax #171-1-15, as shown			April 21, 1971		
		in Plat Bk. 12, P. 51, in the Register's Office of Hamilton			JURORS TO BE IMPANELED (HOUSE BILL		
.		County, Tennessee, in-the			NO. 185, Chapter No. 55, PRIVATE		
		Amount of \$101.00.	7		ACTS OF 1971):		
		-JOHNSON'S-REVISED-ADDITION-TO-ST.			Resolution-Ratifying-and-Approving House Pill No. 105		
		ELMO: Resolution-Authority to Accept			ing House Bill No. 185, Chapter No. 55, Private Acts of 1971.	102	-
		Offer of Wilma Louise Bush to			May 5, 1971	183	
		Purchase Lot 31, Bl. 2, Ward			JONES FLOOR COVERING COMPANY:		
					Motion-To set aside the Motion		
.		to St. Elmo, Reeves Tax #171- 14-3, as shown in Pl. Bk. 5,		,,	previously Adopted to accept		
		P. 6, in the Register's Office			bid of B. F. Jones Floor Cover-		
	· · · · · · · · · · · · · · · · · · ·	of Hamilton County, Tenn. in		`	ing_Company,_who_was_the_low_bicder for carpeting for certain	1	
		the-Amount-of-\$350.00.	9-∥		court rooms in the Court House,		
		JORDAN, ANSEL H. & SAIDA S.:			since the sample of carpeting		
		Resolution-Authority to Accept			submitted by B. F. Jones failed		
		Offer-of-Ansel HJordan-&-wife	* 11	·	to-meet-specifications, and to-		
		Zaida S. Jordan to Purchase Pt.			re-advertise for bids.	215	***************************************
		SE % of SW % of Section 36,			May 19, 1971		
		T1-R4, Harrison Creek, Reeves No. 3205-8-2, 150' x 200',			- JUVENILE COURT COMMISSION-MEMBER:		,
		More or Less in the Amount of			Motion-To confirm the Appoint- ment of Mrs. Bradley C. Currey		<u> </u>
		\$107.00	35		as_a_member_of_the_Juvenile		
11		JAIL:			Court Commission of Hamilton		
		Motion-That the County Council			County, Tenn. for another term.	-219-	
_#.		Adopt the Statement by Judge			August 4, 1971		- ·
		Frost concerning a new County	6.3		JOHNSON, ALGIE M, & CAROLYN L.:		
		Jail.	63		WC. WHITE & LINDA-F.:		
		January 6, 1971  JEWELL TRACT:			Resolution-Authority to Accept Offer of Algie M. Johnson &		
		Resolution=Rezoning_from_Rural			wife,_Carolyn_LJohnson,_&-W		
		Residential District to Tour-			C. White & wife, Linda F. White		
		ist Court & Motel District a			to Purchase Lot N34 of 57, S15		The second second second second second second second second second second second second second second second second second second second second second second second second second second second second second second second second second second second second second second second second second second second second second second second second second second second second second second second second second second second second second second second second second second second second second second second second second second second second second second second second second second second second second second second second second second second second second second second second second second second second second second second second second second second second second second second second second second second second second second second second second second second second second second second second second second second second second second second second second second second second second second second second second second second second second second second second second second second second second second second second second second second second second second second second second second second second second second second second second second second second second second second second second second second second second second second second second second second second second second second second second second second second second second second second second second second second second second second second second second second second second second second second second second second second second second second second second second second second second second second second second second second second second second second second second second second second second second second second second second second second second second second second second second second second second second second second second second second second second second second second second second second second second second second second second second second secon
		Tract of Land Being Lots 5, 6			of 57; N35 Wl06 of 58, Ward 18,		
ĺ		& part of 7 of the Jewell	00		Ward-Bates-Bradford Subdivision	,	
-		Tract(DENIED)	-99		Reeves-Tax-#181-6-18, as-shown- in Plat Bk. 8, P. 51, in the	,	
		Motion-To confirm the appoint-			Register's Office of Hamilton		
		ment of Mrs. Holbert Law as a			County,_Tennin_the_Amount_of_		·
		member of the Juvenile Court			\$100.00.	300	
					JOSEPH-TERRACE:		<u> </u>
		expired term of Mrs. Bruce	100	· <del></del>	Resolution-To Declare Bay Hill	<del>,</del>	Company of the Company of the Company of the Company of the Company of the Company of the Company of the Company of the Company of the Company of the Company of the Company of the Company of the Company of the Company of the Company of the Company of the Company of the Company of the Company of the Company of the Company of the Company of the Company of the Company of the Company of the Company of the Company of the Company of the Company of the Company of the Company of the Company of the Company of the Company of the Company of the Company of the Company of the Company of the Company of the Company of the Company of the Company of the Company of the Company of the Company of the Company of the Company of the Company of the Company of the Company of the Company of the Company of the Company of the Company of the Company of the Company of the Company of the Company of the Company of the Company of the Company of the Company of the Company of the Company of the Company of the Company of the Company of the Company of the Company of the Company of the Company of the Company of the Company of the Company of the Company of the Company of the Company of the Company of the Company of the Company of the Company of the Company of the Company of the Company of the Company of the Company of the Company of the Company of the Company of the Company of the Company of the Company of the Company of the Company of the Company of the Company of the Company of the Company of the Company of the Company of the Company of the Company of the Company of the Company of the Company of the Company of the Company of the Company of the Company of the Company of the Company of the Company of the Company of the Company of the Company of the Company of the Company of the Company of the Company of the Company of the Company of the Company of the Company of the Company of the Company of the Company of the Company of the Company of the Company of the Company of the Company of the Company of the Company of the Company of the Company of the Compan
		Bishop. 	100		Drive, Sequoyah Terrace & Josep Terrace_District_Roads	n _307	•
		JAIL FUNDS APPLICATION:			August 18, 1971		
		Resolution-A Resolution Auth-			JUVENILE COURT COMMISSION:		
		orizing the County Judge of		·	Motion-That Mr. Hugh O. Maclel		
		Hamilton County to Make Appli-	•		Jr. be appointed to the Juvenil	le	
		cation-for-Funds-for-Planning			Court-Commission-for-a-period-	214	
-		& the Construction of a County  Jail to the Tennessee Law En-			of three (3) years.  Sept. 15, 1971 (2:00 P.M.)	314	
		forcement Planning Commission,			JUVENILE COURT_COMMISSION:		
		and the Law Enforcement Assist	- 11		Motion-That Mrs. Phillip Rhode		
• -∦		ance Administration, Under the	31		be named to the Juvenile Court		· · · · · · · · · · · · · · · · · · ·
		Omnibus Crime Control & Safe			Commission to replace Mr. Arvin		Shadh-bhadh sa re-bhlish a sibr a shibh airibh a sibr deals
		Streets Act of 1968, as	-105-		Reingold who resigned, effective Sept. 7, 1971.	ve 377	
		Amended.  March 3, 1971	103-		JENKINS, J. R. & ELIZABETH P.:		, and a second
		JEFFERSON, JAKE & MATTIE:			Resolution-Authority-to-Accept		
		Resolution-Authority_to			Offer of J. R. Jenkins & wife,		4.
		Accept Offer of Jake Jeffersor	դ		Elizabeth P. to Purchase 60 x		
		& wife, Mattie Jefferson to			Soddy, Tenn., R.R. Street in		
		Purchase Lot N30 of E90 of			the Amount of \$100.00.	382	
		Block 2, Ward 19, Rogers Addition, Reeves Tax #156-3-					(2000)
		15, as shown in Plat Bk. 6,	130				
		P. 60, in the Register's			,		
		- Office of Hamilton County, -				<u> </u>	
		Tenn. in the Amount of \$750.00	0.				
		March 17, 1971					
		JENKINS LANE:  Resolution-To Declare Jenkins					
		Lane-a-District-Road.	156				
		JULIANA LANE:					
		Resolution-To Declare Echo					
		Glen Dr., Juliana Lane &					
		Valerie Lane District Roads.	156				
							,
			<del></del>				<u>2</u> %
							<u> </u>

		HOUSE BILLS					ı
	i	April 21, 1971					
		HOUSE BILL NO. 185 CHAPTER NO. 55 PRIVATE ACTS OF 1971 (RE: NUMBER OF					
		JURORS TO BE IMPANELED):					
		Resolution-Ratifying and Approv- ing House Bill No. 185, Chapter					
	, <del></del> >	No. 55, Private Acts of 1971HOUSE-BILL-NO202,-CHAPTER-NO53,-	183		,		<del></del>
		PRIVATE ACTS OF 1971 (RE: COMPENSA-TION OF ELECTION OFFICIALS):					
	<del>7 </del>	Resolution-Ratifying & Approving House Bill No. 202, Chapter No.	J	 			
		53, Private Acts of 1971.	-184-				
	· <u>• • • • • • • • • • • • • • • • • • •</u>	June 16, 1971 HOUSE BILL NO. 939, CHAPTER NO. 135					
,		-PRIVATE ACTS OF 1971 (RE: COMPENSATIO FOR JUDGES) (PHOTOSTAT P. 250-A)	IN				
		Resolution-Ratifying & Approving House Bill No. 939, Chapter No.			·		
		135, Private Acts of 1971HOUSE-BILL NO. 937, CHAPTER NO. 134	250				
		PRIVATE ACTS OF 1971 (RE: BUILDING,		ļ <u></u>			
		ELECTRICAL, PLUMBING & GAS CODES) (PHOTOSTAT P. 250-C)		2			
		Resolution-Ratifying and Approving House Bill No. 937, Chapter		-			
-	<u></u>	No. 134, Private Acts of 1971.	251		, , .		
4		HOUSE BILL NO. 812, CHAPTER NO. 148 -PRIVATE-ACTS-OF-1971-(RE: SECRETARY-					company of the contract of
		STENOGRAPHER FOR OFFICE OF ATTORNEY GENERAL) (PHOTOSTAT P. 250-E)		s			<del>,</del>
		Resolution-Ratifying-and-Approving House Bill No. 812, Chapter					
		No. 148, Private Acts of 1971.	⁻ 251				. <b></b>
	:	HOUSE BILL NO. 1381, CHAPTER NO. 19 PRIVATE ACTS OF 1971 (RE:TEAM EVALU					
		-CENTER-FOR-HANDICAPPED-CHILDREN). (PHOTOSTAT P. 252-A)					
	c	Resolution-Ratifying and Approv		5			
	5 <del></del>	ing_House_Bill_No1381,_Chap ter No. 191, Private Acts of		E			
		1971.	252				
		•			t		
						··	
				3			
							<u> </u>
101 <u>0000000000000000000000000000000000</u>							
	e,		[c-1				
						r tar dage state 1	
						~ · · · · · · · · · · · · · · · · · · ·	
-		,		: primateur in a guideline difficiente in			.,
		1					
outestan i Tarantina suuri vaheeliiselteen koosimuutassa ka				- Charles - Control - Control - Control - Control - Control - Control - Control - Control - Control - Control - Control - Control - Control - Control - Control - Control - Control - Control - Control - Control - Control - Control - Control - Control - Control - Control - Control - Control - Control - Control - Control - Control - Control - Control - Control - Control - Control - Control - Control - Control - Control - Control - Control - Control - Control - Control - Control - Control - Control - Control - Control - Control - Control - Control - Control - Control - Control - Control - Control - Control - Control - Control - Control - Control - Control - Control - Control - Control - Control - Control - Control - Control - Control - Control - Control - Control - Control - Control - Control - Control - Control - Control - Control - Control - Control - Control - Control - Control - Control - Control - Control - Control - Control - Control - Control - Control - Control - Control - Control - Control - Control - Control - Control - Control - Control - Control - Control - Control - Control - Control - Control - Control - Control - Control - Control - Control - Control - Control - Control - Control - Control - Control - Control - Control - Control - Control - Control - Control - Control - Control - Control - Control - Control - Control - Control - Control - Control - Control - Control - Control - Control - Control - Control - Control - Control - Control - Control - Control - Control - Control - Control - Control - Control - Control - Control - Control - Control - Control - Control - Control - Control - Control - Control - Control - Control - Control - Control - Control - Control - Control - Control - Control - Control - Control - Control - Control - Control - Control - Control - Control - Control - Control - Control - Control - Control - Control - Control - Control - Control - Control - Control - Control - Control - Control - Control - Control - Control - Control - Control - Control - Control - Control - Control - Cont			
	12 1 1 1 1 1 1 1 1 1 1 1 1 1 1 1 1 1 1			·			
	:: <del></del>						
	····			, , , , , , , , , , , , , , , , , , ,			
	3						
***************************************							
Care Comments of the Comments	·	, <u> </u>	ļ	Proprioring	•		
							,
					, , , , , , , , , , , , , , , , , , , ,		
	·			ر معلود المستخدم المعلود المعلود			
					Committee of the Committee of the Committee of the Committee of the Committee of the Committee of the Committee of the Committee of the Committee of the Committee of the Committee of the Committee of the Committee of the Committee of the Committee of the Committee of the Committee of the Committee of the Committee of the Committee of the Committee of the Committee of the Committee of the Committee of the Committee of the Committee of the Committee of the Committee of the Committee of the Committee of the Committee of the Committee of the Committee of the Committee of the Committee of the Committee of the Committee of the Committee of the Committee of the Committee of the Committee of the Committee of the Committee of the Committee of the Committee of the Committee of the Committee of the Committee of the Committee of the Committee of the Committee of the Committee of the Committee of the Committee of the Committee of the Committee of the Committee of the Committee of the Committee of the Committee of the Committee of the Committee of the Committee of the Committee of the Committee of the Committee of the Committee of the Committee of the Committee of the Committee of the Committee of the Committee of the Committee of the Committee of the Committee of the Committee of the Committee of the Committee of the Committee of the Committee of the Committee of the Committee of the Committee of the Committee of the Committee of the Committee of the Committee of the Committee of the Committee of the Committee of the Committee of the Committee of the Committee of the Committee of the Committee of the Committee of the Committee of the Committee of the Committee of the Committee of the Committee of the Committee of the Committee of the Committee of the Committee of the Committee of the Committee of the Committee of the Committee of the Committee of the Committee of the Committee of the Committee of the Committee of the Committee of the Committee of the Committee of the Committee of the Committee of the Committee of the Commit	<b>.</b> .	~1
					The second second second second second second second second second second second second second second second second second second second second second second second second second second second second second second second second second second second second second second second second second second second second second second second second second second second second second second second second second second second second second second second second second second second second second second second second second second second second second second second second second second second second second second second second second second second second second second second second second second second second second second second second second second second second second second second second second second second second second second second second second second second second second second second second second second second second second second second second second second second second second second second second second second second second second second second second second second second second second second second second second second second second second second second second second second second second second second second second second second second second second second second second second second second second second second second second second second second second second second second second second second second second second second second second second second second second second second second second second second second second second second second second second second second second second second second second second second second second second second second second second second second second second second second second second second second second second second second second second second second second second second second second second second second second second second second second second second second second second second second second second second second second second second second second second second second secon		उ
	·		<u> </u>	11	<u> </u>	1	1

							<u>.</u>   ·
		July 7, 1971			3071 (Coult )		
		HIGHWAY DEPARTMENT MATERIALS:			August 4, 1971 (Con't.) HUMANE EDUCATIONAL SOCIETY, INC.:		
		Resolution-Accepting_Bids_of	: c**		Report for June, 1971	309 <b>-</b> к	
	! <del></del>	Vulcan Materials Company, Mid- State Materials Co., Inc. and			Report for April, 1971	_309 <b>-</b> 0	il ·
	~ <del></del> .	The Stone Man, Inc. for a Six	: 5		August 18, 1971 HIXSON PIKE AT SKILLERN DRIVE:		
	E	Months Supply of Rodd Materials for the Hamilton County High-			Resolution-Rezoning from Agri-		
		way Department.	280		cultural District to Local Bus-		
		HAJOCA CORPORATION:			iness-District-a-Tract-of-Land- Located at 5427 Hixson Pike,	`	
	<del></del>	Resolution-Accepting-Bid-of			Being on the North Side of		
	· <del></del>	Supp.ies for Daisy Elementary			Hixson Pike and the West line of Skillern Drive.	311	
	: <del></del> :	School in the Amount of \$821.80.	281		HIGHWAY ADJUSTMENTS (SEQUOYAH NUCLE		T):
	:	July 21, 1971	201		Resolution-Adopting Agreement		
		HOLLAND LANE:  Resolution-To Ddclare Holland			with Tenn. Valley Authority Re- lating-to-Highway-Adjustments-in	ļ. <del>,</del>	
		Lane_A_District_Road	_285		around, & near the Sequoyah		
	4 <del></del>	August 4, 1971			Nuclear PlantHARTFORD_INSURANCE_COMPANY:	313	
		HIGHWAY 153 at Gadd Road: Resolution-Rezoning from Agri-		Ì	Resolution-Awarding Bid for		
	,	cultural District to Local Bus	-		Fire, Theft & Liability Insur- ance to Hartford Insurance Com-		
		iness-District-a-Tract-of-Land Located at the SW Intersection			pany on County Vehicles in the	-	
		of Gadd Road & Highway 153,	9		Amount-of-\$25,463.00. HEATING EQUIPMENT:	-313-	
	· <del></del> ;	Being-175 Wof-Highway-153 HOOVER, DR. J. P.:	291	ļ	Resolution-Accepting the Bid		
		Resolution-Authority to Accept			of Ben O'Neal & Co. for Heating		
	-	Offer of Dr. J. P. Hoover to		<b> </b>	Equipment in the Amount of \$2,651.04.	-3 <b>1</b> 6-	
	-	Purchase Lot 15, Ward 11,Fairfield-Subdivision, Reeves-		ļ	September 1, 1971		
<b>.</b>		Rax #118-22-1, as shown in Pla	t		HETZLER, S. N. & W. R.:Resolution-Authority-to-Accept-		
		Bk. 6, P. 38, in the Register' Office of Hamilton County,	5		Offer of S. N. & W. R. Hetzler		
		Tennessee, in the Amount of			Purchase Lot 24, Bl. N, Ward 17	,	
	<del></del>	\$326.00. Resolution-Authority to Accept	-292-		Frazier & Colville Reeves Tax #39-13-9, as shown in Plat Bk.		
		Offer of Dr. J. P. Hoover to			4, P. 26, in the Register's	· <del></del>	
	· <del>******</del>	Purchase-Lot-n5-of-17,-B13	<del></del>		Office of Hamilton County, Tenn in the Amount of \$200.00.	323	
	:	Ward 13, <u>Curtis Subdivision</u> ,  Reeves Tax #127-14-9 as shown			-HOOVER, DR. J. P.:		
		<u>in Plat Bk. 2, P. 12, in the</u>			Resolution-Authority to Accept Offer of Dr. J. P. Hoover to		
		Register's Office of Hamilton County, Tenn. in the amount of			Purchase Lot 12, Ward 12, Wool-		
	· ·	\$656 <b>.</b> 00 <b>.</b>	300		<u>sons #1</u> , Reeves Tax #20-16-3,		
		Resolution-Authority to Accept Offer-of-DrJPHoover-to-			as shown in Plat Bk. 2, P. 20, in the Register's Office of		·
	·	Purchase Lots 8,9,10, Bl. 11,			Hamilton County, Tenn. in the		
	C ************************************	Ward 11, Olmstead Subdivision	<del></del>		Amount-of-\$101.00. HETZLER, W. F. & MARY D.)	-324-	
	·	of Mindel Park, Reeves Tax #117-22-8,9,10, as shown in	,	ļ	HETZLER, W. F., JR.		
	2000 (100 (100 (100 (100 (100 (100 (100	Plat-Bk. 6, P. 7, in-the-Reg-		ļ	JOHN PETER HETZLER )  Resolution-Authority to Accept		
		ister's Office of Hamilton County, Tenn. in the amount of			Offer-of-WFHetzler-& wife,-		
	·	\$311.00.	302_	 	Mary D., & W. F. Hetzler, Jr. & John Peter Hetzler to Purchas		
		Resolution-Authority to Accept Offer of Dr. J. P. Hoover to		ļ. <del></del>	Lot_6,_B13,_Ward_13,_Anderson		
		Purchase Lot 21, Bl. 7, Ward			E5 of Lot2, DESABLA, Reeves Tx. #152-40-3, as shown in Plat Bk.		
		11, Olmsteads Subdivision of			8, P. 12, in the Register's		
		<u>Mindel-Park</u> , Reeves-Tax-#117 23-32, as shown in Plat Bk. 6,			Office of Hamilton County,	324	
	·	P. 7, in the Register's Office			Tenn.,-in-the-Amount-of-\$100.00 HOOVER, DR. J. P.:	•	
			302		Resolution-Authority to Accept		,
	· <del></del> >	Resolution-Authority to Accept	1		Offer of Dr. J. P. Hoover to Purchase Lot S70 N220 of B,	·	
		Offer of Dr. J. P. Hoover to Purchase Lot 23, Ward 11,	: Annabasana - Aya - Ayasana -	<b></b> -	<u>Doty-Tr.</u> ,-Being-an-Unrecorded-		
	·	Fairfields Subdivision of			Subdivision, Ward 19, Reeves Tax #172-2-2 in the Amount of	· · · · · · · · · · · · · · · · · · ·	,
		part of Brock Farm, Reeves Tax			\$,000.00.	.326	
ar 1 7 - 1 - 1 - 1 - 1		#118-15-6, as shown in Plat	s		HAWKINS, RUFUS J. & PRISCILLA J.:  Resolution-Authority to Accept		
	er er en en en en en en en en en en en en en	Office of Hamilton County,	306		Offer of Rufus J. Hawkins &		
	الم <b>رسو</b> مواد يودي ال	Tenn. in the Amount of \$256.00 HONEYCUTT, J. W.:			wife, Priscilla J. Hawkins to	,	
		Resolution-Authority to Accept			Purchase Lot 3, Bl. 22, Ward 12 Miss. Heights, Reeves Tax No.	,	•
		Offer of J. W. Honeycutt to Purchase Lot 10, Bl. 1, Ward			43-25-3, as shown in Plat Bk.		
	to Japan	13, DeSabla Addition, Reeves	303		Office of Hamilton County, Tenn		
	•	Tax #160-11-1, as shown in Plat Bk. 6, P. 66, in the Reg-			in the Amount of \$125.00.	327	.,
v7 31, us.	· <del></del> - <del></del> - • • · 5	ister's Office of Hamilton Co.	1		-HETZLER,-S. N., JR., &-VIRGINIA-L.		
		Tenn., in the Amount of \$125.0 HIXSON, LUCILE-CIR. CT. CLK.:	0		Resolution-Authority to Accept Offer, of S. N. Hetzler, Jr. &		
		Report for June, 1971	309-J		wife, Virginia L. Hetzler to		
., .,				de-	Purchase Lot, 76, Ward 17, Spear		
	الموسمة مدافدتين				Addition, Reeves Tax #29-2-3 shown in Plat Bk. 1, P. 27, in the Register's office of Hamil	ton	App. March 17 Spin of the control of the control of the control of the control of the control of the control of the control of the control of the control of the control of the control of the control of the control of the control of the control of the control of the control of the control of the control of the control of the control of the control of the control of the control of the control of the control of the control of the control of the control of the control of the control of the control of the control of the control of the control of the control of the control of the control of the control of the control of the control of the control of the control of the control of the control of the control of the control of the control of the control of the control of the control of the control of the control of the control of the control of the control of the control of the control of the control of the control of the control of the control of the control of the control of the control of the control of the control of the control of the control of the control of the control of the control of the control of the control of the control of the control of the control of the control of the control of the control of the control of the control of the control of the control of the control of the control of the control of the control of the control of the control of the control of the control of the control of the control of the control of the control of the control of the control of the control of the control of the control of the control of the control of the control of the control of the control of the control of the control of the control of the control of the control of the control of the control of the control of the control of the control of the control of the control of the control of the control of the control of the control of the control of the control of the control of the control of the control of the control of the control of the control of the control of the control of the control of the control of the control of
	. , Algebra	in a supergraphic super a superfect of the supergraphic superfect of the supergraphic supergraphic supergraphic supergraphic supergraphic supergraphic supergraphic supergraphic supergraphic supergraphic supergraphic supergraphic supergraphic supergraphic supergraphic supergraphic supergraphic supergraphic supergraphic supergraphic supergraphic supergraphic supergraphic supergraphic supergraphic supergraphic supergraphic supergraphic supergraphic supergraphic supergraphic supergraphic supergraphic supergraphic supergraphic supergraphic supergraphic supergraphic supergraphic supergraphic supergraphic supergraphic supergraphic supergraphic supergraphic supergraphic supergraphic supergraphic supergraphic supergraphic supergraphic supergraphic supergraphic supergraphic supergraphic supergraphic supergraphic supergraphic supergraphic supergraphic supergraphic supergraphic supergraphic supergraphic supergraphic supergraphic supergraphic supergraphic supergraphic supergraphic supergraphic supergraphic supergraphic supergraphic supergraphic supergraphic supergraphic supergraphic supergraphic supergraphic supergraphic supergraphic supergraphic supergraphic supergraphic supergraphic supergraphic supergraphic supergraphic supergraphic supergraphic supergraphic supergraphic supergraphic supergraphic supergraphic supergraphic supergraphic supergraphic supergraphic supergraphic supergraphic supergraphic supergraphic supergraphic supergraphic supergraphic supergraphic supergraphic supergraphic supergraphic supergraphic supergraphic supergraphic supergraphic supergraphic supergraphic supergraphic supergraphic supergraphic supergraphic supergraphic supergraphic supergraphic supergraphic supergraphic supergraphic supergraphic supergraphic supergraphic supergraphic supergraphic supergraphic supergraphic supergraphic supergraphic supergraphic supergraphic supergraphic supergraphic supergraphic supergraphic supergraphic supergraphic supergraphic supergraphic supergraphic supergraphic supergraphic supergraphic supergraphic supergraph			Co., Tenn. in the Amt. of \$100	.00.	22
	•••						<b>9</b> -

		Sept. 15, 1971 (2:00 P.M.) HIGHWAY DEPT. PROJECT #F-060-1-(8) RO	W:				
	- Andreas - Standard - Standard - Standard - Standard - Standard - Standard - Standard - Standard - Standard -	Resolution- Accepting Proposal of Dept. of Highways of the Stat		C Company		Charles and a second	
<u>.</u>	- Tanagananan sayasi, sina sayananin.	- of Tennessee-Re: Project No. F-060-1-(8) ROW, Hamilton County	-378	Carrier Administration Comments Foresteen 1			
	·	HARRISON PIKE:	•				
4	- pringer serveridi, manageridi en	Resolution-Authority to Accept Offer of Louise D. Taylor & Jas.		· • • • • • • • • • • • • • • • • • • •			, was not have the
Parameteriak i nedal mediakan kenangan bir 1998 dilakhinga (1986) bir 1986 dilakhinga (1986) bir 1986 dilakhinga (1986) bir 1986 dilakhinga (1986) bir 1986 dilakhinga (1986) bir 1986 dilakhinga (1986) bir 1986 dilakhinga (1986) bir 1986 dilakhinga (1986) bir 1986 dilakhinga (1986) bir 1986 dilakhinga (1986) bir 1986 dilakhinga (1986) bir 1986 dilakhinga (1986) bir 1986 dilakhinga (1986) bir 1986 dilakhinga (1986) bir 1986 dilakhinga (1986) bir 1986 dilakhinga (1986) bir 1986 dilakhinga (1986) bir 1986 dilakhinga (1986) bir 1986 dilakhinga (1986) bir 1986 dilakhinga (1986) bir 1986 dilakhinga (1986) bir 1986 dilakhinga (1986) bir 1986 dilakhinga (1986) bir 1986 dilakhinga (1986) bir 1986 dilakhinga (1986) bir 1986 dilakhinga (1986) bir 1986 dilakhinga (1986) bir 1986 dilakhinga (1986) bir 1986 dilakhinga (1986) bir 1986 dilakhinga (1986) bir 1986 dilakhinga (1986) bir 1986 dilakhinga (1986) bir 1986 dilakhinga (1986) bir 1986 dilakhinga (1986) bir 1986 dilakhinga (1986) bir 1986 dilakhinga (1986) bir 1986 dilakhinga (1986) bir 1986 dilakhinga (1986) bir 1986 dilakhinga (1986) bir 1986 dilakhinga (1986) bir 1986 dilakhinga (1986) bir 1986 dilakhinga (1986) bir 1986 dilakhinga (1986) bir 1986 dilakhinga (1986) bir 1986 dilakhinga (1986) bir 1986 dilakhinga (1986) bir 1986 dilakhinga (1986) bir 1986 dilakhinga (1986) bir 1986 dilakhinga (1986) bir 1986 dilakhinga (1986) bir 1986 dilakhinga (1986) bir 1986 dilakhinga (1986) bir 1986 dilakhinga (1986) bir 1986 dilakhinga (1986) bir 1986 dilakhinga (1986) bir 1986 dilakhinga (1986) bir 1986 dilakhinga (1986) bir 1986 dilakhinga (1986) bir 1986 dilakhinga (1986) bir 1986 dilakhinga (1986) bir 1986 dilakhinga (1986) bir 1986 dilakhinga (1986) bir 1986 dilakhinga (1986) bir 1986 dilakhinga (1986) bir 1986 dilakhinga (1986) bir 1986 dilakhinga (1986) bir 1986 dilakhinga (1986) bir 1986 dilakhinga (1986) bir 1986 dilakhinga (1986) bir 1986 dilakhinga (1986) bir 1986 dilakhinga (1986) bir 1986 dilakhinga (1986) bir 1986 dilakhinga (1986) bir 1986 dilakhinga (1986) bir 1986		R. Denham & Chas.Raymond Denham to Purchase 92-x-Irregular Lot,					
3		Evans, Tract 11, Harrison Pike,		Constitution of Constitution (Constitution Constitution C		2	
the state of the state of the state of the state of the state of the state of the state of the state of the state of the state of the state of the state of the state of the state of the state of the state of the state of the state of the state of the state of the state of the state of the state of the state of the state of the state of the state of the state of the state of the state of the state of the state of the state of the state of the state of the state of the state of the state of the state of the state of the state of the state of the state of the state of the state of the state of the state of the state of the state of the state of the state of the state of the state of the state of the state of the state of the state of the state of the state of the state of the state of the state of the state of the state of the state of the state of the state of the state of the state of the state of the state of the state of the state of the state of the state of the state of the state of the state of the state of the state of the state of the state of the state of the state of the state of the state of the state of the state of the state of the state of the state of the state of the state of the state of the state of the state of the state of the state of the state of the state of the state of the state of the state of the state of the state of the state of the state of the state of the state of the state of the state of the state of the state of the state of the state of the state of the state of the state of the state of the state of the state of the state of the state of the state of the state of the state of the state of the state of the state of the state of the state of the state of the state of the state of the state of the state of the state of the state of the state of the state of the state of the state of the state of the state of the state of the state of the state of the state of the state of the state of the state of the state of the state of the state of the state of the state of the state of the s		Reeves Tax #3223-11-21 in the Amount of \$1,250.00.	38.3	·**	e magasa nganin sa saman mini ni ni magasa saman sa sa sa sa sa sa sa sa sa sa sa sa sa	gan sas <b>a yan</b> a sasa s	
	S	HIXSON, LUCILE-CIR. CT. CLK.:  Report for July, 1971.	-392-			· <del></del>	
		Report for August, 1971.  Excess Fees for AprAug.,1971.	395 396	·		c <del></del>	· · · · · · · · · · · · · · · · · · ·
		HUMANE EDUCATIONAL SOCIETY, INC.:	397				- CV - <del>444000</del> <b>4</b> -
		Reports for August, 1971.	391		palanananan arrang adaptar (terminanan annon et en en en en en en en en en en en en en		o( >ac
	:		.,			·	er same a er
							(Silversian of a state
						Commence of the commence of the commence of the commence of the commence of the commence of the commence of the commence of the commence of the commence of the commence of the commence of the commence of the commence of the commence of the commence of the commence of the commence of the commence of the commence of the commence of the commence of the commence of the commence of the commence of the commence of the commence of the commence of the commence of the commence of the commence of the commence of the commence of the commence of the commence of the commence of the commence of the commence of the commence of the commence of the commence of the commence of the commence of the commence of the commence of the commence of the commence of the commence of the commence of the commence of the commence of the commence of the commence of the commence of the commence of the commence of the commence of the commence of the commence of the commence of the commence of the commence of the commence of the commence of the commence of the commence of the commence of the commence of the commence of the commence of the commence of the commence of the commence of the commence of the commence of the commence of the commence of the commence of the commence of the commence of the commence of the commence of the commence of the commence of the commence of the commence of the commence of the commence of the commence of the commence of the commence of the commence of the commence of the commence of the commence of the commence of the commence of the commence of the commence of the commence of the commence of the commence of the commence of the commence of the commence of the commence of the commence of the commence of the commence of the commence of the commence of the commence of the commence of the commence of the commence of the commence of the commence of the commence of the commence of the commence of the commence of the commence of the commence of the commence of the commence of the commence of the commence of the commence of th	Colombia China Salahan
							a tr <b>ans</b> ections or a
							Paralleman . A
						Calle ( S. Maries, L. Companyale)	· ( <del> </del>
			s Silvan, s' <del>'' de s districs : es se</del> s				Statement of
er - <del>Salanda Salanda ( Salanda ( Salanda</del> ( Salanda ( Salanda ( Salanda ( Salanda ( Salanda ( Salanda ( Salanda ( Salanda ( Salanda ( Salanda ( Salanda ( Salanda ( Salanda ( Salanda ( Salanda ( Salanda ( Salanda ( Salanda ( Salanda ( Salanda ( Salanda ( Salanda ( Salanda ( Salanda ( Salanda ( Salanda ( Salanda ( Salanda ( Salanda ( Salanda ( Salanda ( Salanda ( Salanda ( Salanda ( Salanda ( Salanda ( Salanda ( Salanda ( Salanda ( Salanda ( Salanda ( Salanda ( Salanda ( Salanda ( Salanda ( Salanda ( Salanda ( Salanda ( Salanda ( Salanda ( Salanda ( Salanda ( Salanda ( Salanda ( Salanda ( Salanda ( Salanda ( Salanda ( Salanda ( Salanda ( Salanda ( Salanda ( Salanda ( Salanda ( Salanda ( Salanda ( Salanda ( Salanda ( Salanda ( Salanda ( Salanda ( Salanda ( Salanda ( Salanda ( Salanda ( Salanda ( Salanda ( Salanda ( Salanda ( Salanda ( Salanda ( Salanda ( Salanda ( Salanda ( Salanda ( Salanda ( Salanda ( Salanda ( Salanda ( Salanda ( Salanda ( Salanda ( Salanda ( Salanda ( Salanda ( Salanda ( Salanda ( Salanda ( Salanda ( Salanda ( Salanda ( Salanda ( Salanda ( Salanda ( Salanda ( Salanda ( Salanda ( Salanda ( Salanda ( Salanda ( Salanda ( Salanda ( Salanda ( Salanda ( Salanda ( Salanda ( Salanda ( Salanda ( Salanda ( Salanda ( Salanda ( Salanda ( Salanda ( Salanda ( Salanda ( Salanda ( Salanda ( Salanda ( Salanda ( Salanda ( Salanda ( Salanda ( Salanda ( Salanda ( Salanda ( Salanda ( Salanda ( Salanda ( Salanda ( Salanda ( Salanda ( Salanda ( Salanda ( Salanda ( Salanda ( Salanda ( Salanda ( Salanda ( Salanda ( Salanda ( Salanda ( Salanda ( Salanda ( Salanda ( Salanda ( Salanda ( Salanda ( Salanda ( Salanda ( Salanda ( Salanda ( Salanda ( Salanda ( Salanda ( Salanda ( Salanda ( Salanda ( Salanda ( Salanda ( Salanda ( Salanda ( Salanda ( Salanda ( Salanda ( Salanda ( Salanda ( Salanda ( Salanda ( Salanda ( Salanda ( Salanda ( Salanda ( Salanda ( Salanda ( Salanda ( Salanda ( Salanda ( Salanda ( Salanda ( Salanda ( Salanda ( Salanda ( Salanda ( Salanda ( Salanda ( Salanda ( Salanda ( Salanda ( Salanda ( Salanda ( S			. an agent change (c)			: Enderson Propher	
	·						
			-				<del></del>
				- Tal-100-11-11-11-11-11-11-11-11-11-11-11-11			
						· · · · · · · · · · · · · · · · · · ·	·
	· <del></del>						
				7.2			
and the second second second second second second second second second second second second second second second second second second second second second second second second second second second second second second second second second second second second second second second second second second second second second second second second second second second second second second second second second second second second second second second second second second second second second second second second second second second second second second second second second second second second second second second second second second second second second second second second second second second second second second second second second second second second second second second second second second second second second second second second second second second second second second second second second second second second second second second second second second second second second second second second second second second second second second second second second second second second second second second second second second second second second second second second second second second second second second second second second second second second second second second second second second second second second second second second second second second second second second second second second second second second second second second second second second second second second second second second second second second second second second second second second second second second second second second second second second second second second second second second second second second second second second second second second second second second second second second second second second second second second second second second second second second second second second second second second second second second second second second second second second second second second second second second second second second s	27-1-1-1-1-1-1-1-1-1-1-1-1-1-1-1-1-1-1-1				- M. Japan department in a major and architect of major major and architect related to the Control of Major Major Major Major Major Major Major Major Major Major Major Major Major Major Major Major Major Major Major Major Major Major Major Major Major Major Major Major Major Major Major Major Major Major Major Major Major Major Major Major Major Major Major Major Major Major Major Major Major Major Major Major Major Major Major Major Major Major Major Major Major Major Major Major Major Major Major Major Major Major Major Major Major Major Major Major Major Major Major Major Major Major Major Major Major Major Major Major Major Major Major Major Major Major Major Major Major Major Major Major Major Major Major Major Major Major Major Major Major Major Major Major Major Major Major Major Major Major Major Major Major Major Major Major Major Major Major Major Major Major Major Major Major Major Major Major Major Major Major Major Major Major Major Major Major Major Major Major Major Major Major Major Major Major Major Major Major Major Major Major Major Major Major Major Major Major Major Major Major Major Major Major Major Major Major Major Major Major Major Major Major Major Major Major Major Major Major Major Major Major Major Major Major Major Major Major Major Major Major Major Major Major Major Major Major Major Major Major Major Major Major Major Major Major Major Major Major Major Major Major Major Major Major Major Major Major Major Major Major Major Major Major Major Major Major Major Major Major Major Major Major Major Major Major Major Major Major Major Major Major Major Major Major Major Major Major Major Major Major Major Major Major Major Major Major Major Major Major Major Major Major Major Major Major Major Major Major Major Major Major Major Major Major Major Major Major Major Major Major Major Major Major Major Major Major Major Major Major Major Major Major Major Major Major Major Major Major Major Major Major Major Major Major Major Major Major Major Major Major Major Major Major Major Major		come a
	S-C		<u>.                                  </u>				· S management
			2 <b>4.</b> 4 - <b>4</b> 73	E	CO An extraporal managements of the characteristic construction of the characteristic construction of the characteristic construction of the characteristic construction of the characteristic construction of the characteristic construction of the characteristic construction of the characteristic construction of the characteristic construction of the characteristic construction of the characteristic construction of the characteristic construction of the characteristic construction of the characteristic construction of the characteristic construction of the characteristic construction of the characteristic construction of the characteristic construction of the characteristic construction of the characteristic construction of the characteristic construction of the characteristic construction of the characteristic construction of the characteristic construction of the characteristic construction of the characteristic construction of the characteristic construction of the characteristic construction of the characteristic construction of the characteristic construction of the characteristic construction of the characteristic construction of the characteristic construction of the characteristic construction of the characteristic construction of the characteristic construction of the characteristic construction of the characteristic construction of the characteristic construction of the characteristic construction of the characteristic construction of the characteristic construction of the characteristic construction of the characteristic construction of the characteristic construction of the characteristic construction of the characteristic construction of the characteristic construction of the characteristic construction of the characteristic construction of the characteristic construction of the characteristic construction of the characteristic construction of the characteristic construction of the characteristic construction of the characteristic construction of the characteristic construction of the characterist		, .
	:		· · · · · · · · · · · · · · · · · · ·	,		100 TO 100 TO 100 TO 100 TO 100 TO 100 TO 100 TO 100 TO 100 TO 100 TO 100 TO 100 TO 100 TO 100 TO 100 TO 100 TO 100 TO 100 TO 100 TO 100 TO 100 TO 100 TO 100 TO 100 TO 100 TO 100 TO 100 TO 100 TO 100 TO 100 TO 100 TO 100 TO 100 TO 100 TO 100 TO 100 TO 100 TO 100 TO 100 TO 100 TO 100 TO 100 TO 100 TO 100 TO 100 TO 100 TO 100 TO 100 TO 100 TO 100 TO 100 TO 100 TO 100 TO 100 TO 100 TO 100 TO 100 TO 100 TO 100 TO 100 TO 100 TO 100 TO 100 TO 100 TO 100 TO 100 TO 100 TO 100 TO 100 TO 100 TO 100 TO 100 TO 100 TO 100 TO 100 TO 100 TO 100 TO 100 TO 100 TO 100 TO 100 TO 100 TO 100 TO 100 TO 100 TO 100 TO 100 TO 100 TO 100 TO 100 TO 100 TO 100 TO 100 TO 100 TO 100 TO 100 TO 100 TO 100 TO 100 TO 100 TO 100 TO 100 TO 100 TO 100 TO 100 TO 100 TO 100 TO 100 TO 100 TO 100 TO 100 TO 100 TO 100 TO 100 TO 100 TO 100 TO 100 TO 100 TO 100 TO 100 TO 100 TO 100 TO 100 TO 100 TO 100 TO 100 TO 100 TO 100 TO 100 TO 100 TO 100 TO 100 TO 100 TO 100 TO 100 TO 100 TO 100 TO 100 TO 100 TO 100 TO 100 TO 100 TO 100 TO 100 TO 100 TO 100 TO 100 TO 100 TO 100 TO 100 TO 100 TO 100 TO 100 TO 100 TO 100 TO 100 TO 100 TO 100 TO 100 TO 100 TO 100 TO 100 TO 100 TO 100 TO 100 TO 100 TO 100 TO 100 TO 100 TO 100 TO 100 TO 100 TO 100 TO 100 TO 100 TO 100 TO 100 TO 100 TO 100 TO 100 TO 100 TO 100 TO 100 TO 100 TO 100 TO 100 TO 100 TO 100 TO 100 TO 100 TO 100 TO 100 TO 100 TO 100 TO 100 TO 100 TO 100 TO 100 TO 100 TO 100 TO 100 TO 100 TO 100 TO 100 TO 100 TO 100 TO 100 TO 100 TO 100 TO 100 TO 100 TO 100 TO 100 TO 100 TO 100 TO 100 TO 100 TO 100 TO 100 TO 100 TO 100 TO 100 TO 100 TO 100 TO 100 TO 100 TO 100 TO 100 TO 100 TO 100 TO 100 TO 100 TO 100 TO 100 TO 100 TO 100 TO 100 TO 100 TO 100 TO 100 TO 100 TO 100 TO 100 TO 100 TO 100 TO 100 TO 100 TO 100 TO 100 TO 100 TO 100 TO 100 TO 100 TO 100 TO 100 TO 100 TO 100 TO 100 TO 100 TO 100 TO 100 TO 100 TO 100 TO 100 TO 100 TO 100 TO 100 TO 100 TO 100 TO 100 TO 100 TO 100 TO 100 TO 100 TO 100 TO 100 TO 100 TO 100 TO 100 TO 100 TO 100 TO 100 TO 100 TO 100 TO 100 TO 100 TO 100 TO 100 TO 100 TO 100 TO 100 TO 100 TO 10	
			a <del></del> -			Charles short year	
				· c			
						، سخت ، منبعی د	
1							
			· · · · · · · · · · · · · · · · · · ·				
	· ·		· · · · · · · · · · · · · · · · · · ·				
	, , , , , , , , , , , , , , , , , , ,			Oper to restaurant some			
The many states of the states of the states of the states of the states of the states of the states of the states of the states of the states of the states of the states of the states of the states of the states of the states of the states of the states of the states of the states of the states of the states of the states of the states of the states of the states of the states of the states of the states of the states of the states of the states of the states of the states of the states of the states of the states of the states of the states of the states of the states of the states of the states of the states of the states of the states of the states of the states of the states of the states of the states of the states of the states of the states of the states of the states of the states of the states of the states of the states of the states of the states of the states of the states of the states of the states of the states of the states of the states of the states of the states of the states of the states of the states of the states of the states of the states of the states of the states of the states of the states of the states of the states of the states of the states of the states of the states of the states of the states of the states of the states of the states of the states of the states of the states of the states of the states of the states of the states of the states of the states of the states of the states of the states of the states of the states of the states of the states of the states of the states of the states of the states of the states of the states of the states of the states of the states of the states of the states of the states of the states of the states of the states of the states of the states of the states of the states of the states of the states of the states of the states of the states of the states of the states of the states of the states of the states of the states of the states of the states of the states of the states of the states of the states of the states of the states	· dans · residence a mande super in	and all all 1. But the second of the second of the second of the second of the second of the second of the second of the second of the second of the second of the second of the second of the second of the second of the second of the second of the second of the second of the second of the second of the second of the second of the second of the second of the second of the second of the second of the second of the second of the second of the second of the second of the second of the second of the second of the second of the second of the second of the second of the second of the second of the second of the second of the second of the second of the second of the second of the second of the second of the second of the second of the second of the second of the second of the second of the second of the second of the second of the second of the second of the second of the second of the second of the second of the second of the second of the second of the second of the second of the second of the second of the second of the second of the second of the second of the second of the second of the second of the second of the second of the second of the second of the second of the second of the second of the second of the second of the second of the second of the second of the second of the second of the second of the second of the second of the second of the second of the second of the second of the second of the second of the second of the second of the second of the second of the second of the second of the second of the second of the second of the second of the second of the second of the second of the second of the second of the second of the second of the second of the second of the second of the second of the second of the second of the second of the second of the second of the second of the second of the second of the second of the second of the second of the second of the second of the second of the second of the second of the second of the second of the second of the second of the second of the second of the second	Colombia en es riferiales		** - Passanantingation semilarating collect Materials and resembles, or substitute, according collection for the collection authorities (i.e., i.e.,		Carl Stranger - Marc - 1
, and the second second second second second second second second second second second second second second second second second second second second second second second second second second second second second second second second second second second second second second second second second second second second second second second second second second second second second second second second second second second second second second second second second second second second second second second second second second second second second second second second second second second second second second second second second second second second second second second second second second second second second second second second second second second second second second second second second second second second second second second second second second second second second second second second second second second second second second second second second second second second second second second second second second second second second second second second second second second second second second second second second second second second second second second second second second second second second second second second second second second second second second second second second second second second second second second second second second second second second second second second second second second second second second second second second second second second second second second second second second second second second second second second second second second second second second second second second second second second second second second second second second second second second second second second second second second second second second second second second second second second second second second second second second second second second second second second second second second second second second second second second second second second second second second second second second second			·		and the second contract of the second contract of the second contract of the second contract of the second contract of the second contract of the second contract of the second contract of the second contract of the second contract of the second contract of the second contract of the second contract of the second contract of the second contract of the second contract of the second contract of the second contract of the second contract of the second contract of the second contract of the second contract of the second contract of the second contract of the second contract of the second contract of the second contract of the second contract of the second contract of the second contract of the second contract of the second contract of the second contract of the second contract of the second contract of the second contract of the second contract of the second contract of the second contract of the second contract of the second contract of the second contract of the second contract of the second contract of the second contract of the second contract of the second contract of the second contract of the second contract of the second contract of the second contract of the second contract of the second contract of the second contract of the second contract of the second contract of the second contract of the second contract of the second contract of the second contract of the second contract of the second contract of the second contract of the second contract of the second contract of the second contract of the second contract of the second contract of the second contract of the second contract of the second contract of the second contract of the second contract of the second contract of the second contract of the second contract of the second contract of the second contract of the second contract of the second contract of the second contract of the second contract of the second contract of the second contract of the second contract of the second contract of the second contract of the second contract of the second contrac	s <b>=</b> · · · −s	
						.,	
The second second second second second second second second second second second second second second second second second second second second second second second second second second second second second second second second second second second second second second second second second second second second second second second second second second second second second second second second second second second second second second second second second second second second second second second second second second second second second second second second second second second second second second second second second second second second second second second second second second second second second second second second second second second second second second second second second second second second second second second second second second second second second second second second second second second second second second second second second second second second second second second second second second second second second second second second second second second second second second second second second second second second second second second second second second second second second second second second second second second second second second second second second second second second second second second second second second second second second second second second second second second second second second second second second second second second second second second second second second second second second second second second second second second second second second second second second second second second second second second second second second second second second second second second second second second second second second second second second second second second second second second second second second second second second second second second second second second second second second second second second second second second second second second second second second second secon	# · · · · · · · · · · · · · · · · · · ·		. ,		AND THE PARTY OF THE PARTY OF THE PARTY OF THE PARTY OF THE PARTY OF THE PARTY OF THE PARTY OF THE PARTY OF THE PARTY OF THE PARTY OF THE PARTY OF THE PARTY OF THE PARTY OF THE PARTY OF THE PARTY OF THE PARTY OF THE PARTY OF THE PARTY OF THE PARTY OF THE PARTY OF THE PARTY OF THE PARTY OF THE PARTY OF THE PARTY OF THE PARTY OF THE PARTY OF THE PARTY OF THE PARTY OF THE PARTY OF THE PARTY OF THE PARTY OF THE PARTY OF THE PARTY OF THE PARTY OF THE PARTY OF THE PARTY OF THE PARTY OF THE PARTY OF THE PARTY OF THE PARTY OF THE PARTY OF THE PARTY OF THE PARTY OF THE PARTY OF THE PARTY OF THE PARTY OF THE PARTY OF THE PARTY OF THE PARTY OF THE PARTY OF THE PARTY OF THE PARTY OF THE PARTY OF THE PARTY OF THE PARTY OF THE PARTY OF THE PARTY OF THE PARTY OF THE PARTY OF THE PARTY OF THE PARTY OF THE PARTY OF THE PARTY OF THE PARTY OF THE PARTY OF THE PARTY OF THE PARTY OF THE PARTY OF THE PARTY OF THE PARTY OF THE PARTY OF THE PARTY OF THE PARTY OF THE PARTY OF THE PARTY OF THE PARTY OF THE PARTY OF THE PARTY OF THE PARTY OF THE PARTY OF THE PARTY OF THE PARTY OF THE PARTY OF THE PARTY OF THE PARTY OF THE PARTY OF THE PARTY OF THE PARTY OF THE PARTY OF THE PARTY OF THE PARTY OF THE PARTY OF THE PARTY OF THE PARTY OF THE PARTY OF THE PARTY OF THE PARTY OF THE PARTY OF THE PARTY OF THE PARTY OF THE PARTY OF THE PARTY OF THE PARTY OF THE PARTY OF THE PARTY OF THE PARTY OF THE PARTY OF THE PARTY OF THE PARTY OF THE PARTY OF THE PARTY OF THE PARTY OF THE PARTY OF THE PARTY OF THE PARTY OF THE PARTY OF THE PARTY OF THE PARTY OF THE PARTY OF THE PARTY OF THE PARTY OF THE PARTY OF THE PARTY OF THE PARTY OF THE PARTY OF THE PARTY OF THE PARTY OF THE PARTY OF THE PARTY OF THE PARTY OF THE PARTY OF THE PARTY OF THE PARTY OF THE PARTY OF THE PARTY OF THE PARTY OF THE PARTY OF THE PARTY OF THE PARTY OF THE PARTY OF THE PARTY OF THE PARTY OF THE PARTY OF THE PARTY OF THE PARTY OF THE PARTY OF THE PARTY OF THE PARTY OF THE PARTY OF THE PARTY OF THE PARTY OF THE PARTY OF THE PARTY OF THE PARTY OF THE PARTY OF THE PARTY OF THE PARTY OF T		r- *
	Commission of the second		, ang an	a de es		a december on section 1	-
With the Committee Afficiant apparentment of	Ad annual months		(	a a series mercamenta a			e managarin s
		<u> </u>	···			e en en en en en en en en en en en en en	
		Company of the second second second second second second second second second second second second second second second second second second second second second second second second second second second second second second second second second second second second second second second second second second second second second second second second second second second second second second second second second second second second second second second second second second second second second second second second second second second second second second second second second second second second second second second second second second second second second second second second second second second second second second second second second second second second second second second second second second second second second second second second second second second second second second second second second second second second second second second second second second second second second second second second second second second second second second second second second second second second second second second second second second second second second second second second second second second second second second second second second second second second second second second second second second second second second second second second second second second second second second second second second second second second second second second second second second second second second second second second second second second second second second second second second second second second second second second second second second second second second second second second second second second second second second second second second second second second second second second second second second second second second second second second second second second second second second second second second second second second second second second second second second second second second second second second second second s		and the second second second second second second second second second second second second second second second second second second second second second second second second second second second second second second second second second second second second second second second second second second second second second second second second second second second second second second second second second second second second second second second second second second second second second second second second second second second second second second second second second second second second second second second second second second second second second second second second second second second second second second second second second second second second second second second second second second second second second second second second second second second second second second second second second second second second second second second second second second second second second second second second second second second second second second second second second second second second second second second second second second second second second second second second second second second second second second second second second second second second second second second second second second second second second second second second second second second second second second second second second second second second second second second second second second second second second second second second second second second second second second second second second second second second second second second second second second second second second second second second second second second second second second second second second second second second second second second second second second second second second second second second second second second second second second second second second second second second second second second second second second second second second second second second second second second s			
	,		over en en			<del></del>	
		, water and the second second second second second second second second second second second second second second second second second second second second second second second second second second second second second second second second second second second second second second second second second second second second second second second second second second second second second second second second second second second second second second second second second second second second second second second second second second second second second second second second second second second second second second second second second second second second second second second second second second second second second second second second second second second second second second second second second second second second second second second second second second second second second second second second second second second second second second second second second second second second second second second second second second second second second second second second second second second second second second second second second second second second second second second second second second second second second second second second second second second second second second second second second second second second second second second second second second second second second second second second second second second second second second second second second second second second second second second second second second second second second second second second second second second second second second second second second second second second second second second second second second second second second second second second second second second second second second second second second second second second second second second second second second second second second second second second second second second second second second second second second second second second second second second second second second	- <b>s</b> an	. <u> </u>			,2
	C. C. W. San San January St. Williams					, .	37

		January 6, 1971 (Con't.)  HAMILTON COUNTY PARK SUPT. DISCHARG	ED:		April 21, 1971 (Continued) HASSLERM GEORGE A.:		
		Motion-To discharge the Hamilton			Resolution-Authority to Accept		
		County Park Superintendent, Mr.  Hardie-Stulce.	-101-		Offer of George A. Hassler to  Purchase-N-15'-of-Lot-1, Block-		
,		January 20, 1971			P, Del Ray Park, Reeves No.	186	
		HIXSON, LUCILE-CIR. CT. CLK.:  Report for December, 1970.	107-I		318-8-16 in the Amount of \$50.0 HIXSON SPRINGS ROAD:	0.	
		February 3, 1971			Resolution-To Declare Hixson	188_	
		HAMILTON COUNTY PARK DEPT. CAR:			Springs_Road_a_District_Road HIXSON, LUCILE - CIR. CT. CLK.:	100_	
		Resolution-Accepting Bid of Forrest Cate Ford, Inc. for One			Report for March, 1971	199-	0
		New-1971-Model-Ford-F-100-Flare-	* c <del> </del>		Excess Fees Report for 9-1970 thru 3-1971.	200	
		side Pick-up Truck for the Ham- ilton County Park Department in			HEAD START BUDGET AMENDED:		
V	s <del></del>	the Amount of \$2,449.85.	_111		To Amend the School Fund Budget		
		February 17, 1971  HALE, S. P. (MILLIGAN-REYNOLDS):	:		as Follows:		
	-	Resolution-Rezoning from Rural		ı.	Increase Head Start		
	c	Residential District to Local Business-District-a-Tract-of	د <del>ه د د د</del> ه		Increase Y.O.P.	sheet.	
		Land Being a Part of Section 20			4,832.00 \$191,308.00		
		Township 5, Range 3, West of the Basis-Line, Ocoee-District.	1.15		HIGHWAY DEPARTMENT GRADALL:		
		HIGHCREST DRIVE:			Resolution-Accepting Bid of Power-Equipment-Company-for-One		
	( <u> </u>	Resolution To Declare Highcres	+		Warner & Swasy Model 300 Hydro-	1 1	
	:	Drive, Highcrest Court & Wingat	9		Scopic Gradall with Remote Con-		
		Lane-District-Roads. HIGHWAY DEPT. ASS'T. SUPT.:	-1-1-7-		trol for the Hamilton County  Highway Department in the Amoun		
	·	(ERNEST BARKER)	. <del></del>		of \$44,116.00.	214	
		Motion-To employ Mr. Ernest	J.		HAMILTON COUNTY PARK CONCESSION STA	ND:_	;
		Barker as Ass't. Supt. of the White Oak Highway Dept, and			bid-of-Mr. Marvin E. Mahffey,	7 · <del></del>	and the second second second second second second second second second second second second second second second second second second second second second second second second second second second second second second second second second second second second second second second second second second second second second second second second second second second second second second second second second second second second second second second second second second second second second second second second second second second second second second second second second second second second second second second second second second second second second second second second second second second second second second second second second second second second second second second second second second second second second second second second second second second second second second second second second second second second second second second second second second second second second second second second second second second second second second second second second second second second second second second second second second second second second second second second second second second second second second second second second second second second second second second second second second second second second second second second second second second second second second second second second second second second second second second second second second second second second second second second second second second second second second second second second second second second second second second second second second second second second second second second second second second second second second second second second second second second second second second second second second second second second second second second second second second second second second second second second second second second second second second second second second second second second second second second second second second s
		that Mr. Hoyt Branham be made	· · · · · · · · · · · · · · · · · · ·		who had made the highest bid, be accepted subject to him sign		
	~	Shop Foreman HIXSON, LUCILE-CIR. CT. CLK.:	118		ing_the_usual_contract_wherein-	1	ļ
		Report for January, 1971.	_119		the County Council reserves  certain authority and control		
		March 3, 1971HUFF; CHARLES C::	4 · 4 <del></del>		over said concession stand, sai	d_	
	*	Resolution-Rezoning from Agri-		Contract of the Contract of the Contract of the Contract of the Contract of the Contract of the Contract of the Contract of the Contract of the Contract of the Contract of the Contract of the Contract of the Contract of the Contract of the Contract of the Contract of the Contract of the Contract of the Contract of the Contract of the Contract of the Contract of the Contract of the Contract of the Contract of the Contract of the Contract of the Contract of the Contract of the Contract of the Contract of the Contract of the Contract of the Contract of the Contract of the Contract of the Contract of the Contract of the Contract of the Contract of the Contract of the Contract of the Contract of the Contract of the Contract of the Contract of the Contract of the Contract of the Contract of the Contract of the Contract of the Contract of the Contract of the Contract of the Contract of the Contract of the Contract of the Contract of the Contract of the Contract of the Contract of the Contract of the Contract of the Contract of the Contract of the Contract of the Contract of the Contract of the Contract of the Contract of the Contract of the Contract of the Contract of the Contract of the Contract of the Contract of the Contract of the Contract of the Contract of the Contract of the Contract of the Contract of the Contract of the Contract of the Contract of the Contract of the Contract of the Contract of the Contract of the Contract of the Contract of the Contract of the Contract of the Contract of the Contract of the Contract of the Contract of the Contract of the Contract of the Contract of the Contract of the Contract of the Contract of the Contract of the Contract of the Contract of the Contract of the Contract of the Contract of the Contract of the Contract of the Contract of the Contract of the Contract of the Contract of the Contract of the Contract of the Contract of the Contract of the Contract of the Contract of the Contract of the Contract of the Contract of the Contract of the Contract of the Contract of th	contract being the same that ha		
		cultural District to Rural	-		been used for several years. May 19, 1971	214	540 3· ·
		Residential-District-a-Tract-of Land Being a Part of the Edgar			HIXSON, LUCILE-CIR. CT. CLK.:		
	/ <del>************************************</del>	W. Dent Estate.	⁻ 123		Report for April, 1971.  HUMANE EDUCATIONAL SOCIETY, INC.:	224-	
	· <del></del>	HIXSON, FRED (TRACT):  Resolution-Rezoning from Agri-			Report for March, 1971.	230	
		cultural-District to-Urban Residential District a Tract or			June 2, 1971 HIGHWAY 58 near Oakwood Drive:	-	
		Land Known as the late Fred	-		Resolution-Rezoning-from-Rura	ļ	
		Hixson_Tract.	126		Residential to Local Business District a Tract of Land Locat	<u></u>	
		HUMANE EDUCATIONAL SOCIETY, INC.  Report for January 1971.	146		ed_in_the_4900_Block_of_High-		
	-	Annual 1970. March 17, 1971	147		way 58, Being the E Side of Highway 58, 500 Feet N of Oak-		
		HARDEN, JOHNNY E. & MARY M.:	:. <u></u>		wood Drive.	240	,
		Resolution-Authority to AcceptOffer-of-Johnny-EHarden-&			HOLDER, H. CHARLIE & WAYNE A. BUT!  Motion-And when no one appear	ER:	
		wife, Mary M. to Purchase Pt.			ed in the interest of said		
	~	N.E. of 4 of N.W. 4 of Section 12,-T2,-R4,-30'-X-150'-More-or			cause, the Council voted unan- imously to DENY the Petition		
		Less, Reeves Tax #3246-1-15D	· <del>· · · · · · · · · · · · · · · · · · </del>		of Mr. Wayne A. Butler & Mr. H		
		in the Amount of \$50.00.	157	:	Charlie Holder to approve a  Conditional Permit to erect a		
	· <del>VII</del>	HAYES,_MRSALEEN: Resolution-Authority to Accept	k <del></del> ,		three unit apartment on Austin		
		Offer of Mrs. Aleen Hayes to	·		June 16, 1971	-240	
		Purchase South 5 of Lot 3, Bl. 1, Oak Park, as shown in Plat	s <del> </del>		HOLLY HILLS SUBDIVISION:		<b> </b>
	·	Bk. 9, P19-in-the-Register's		1	Resolution-Rezoning from Agri cultural to Rural Residential	<del> </del>	<b> </b>
5		Office of Hamilton County, Tennessee in the Amount of	c - <del></del>		District a Tract of Land Lo-	<u> </u>	<b> </b>
	·	\$375.00.	-159	~ <del>~~~~~</del>	cated in the 7800 Blk. of		
_		HIXSON, LUCILE-CIR. CT. CLK.:  Report-for-February, 1971.	-164		Standifer Gap Rd., Being on the N-Side of Standifer Gap —		
		April 7, 1971			Rd., Across the Street from		
	~	HIGHWAY EQUIPMENT:Motion-To-delay-for-30-days-			Holly Hills Subdivision. HIXSON, LUCILE-CIR. CT. CLK.:	247	
		any action on the Bid of Power	· 		Report for May, 1971.	264	
		Equipment Co. for Highway Equipment.	_180		HUMANE SOCIETY, INC.:  Report for May, 1971.	265	
		HUMANE EDUCATIONAL SOCIETY, INC.:			June 28, 1971		
		Report for December, 1971.	181- 181-	((	HEALTH DEPARTMENT CAR:		<b> </b> -
		April 21, 1971	TO 1 -		Resolution-Accepting Bid of Forrest Cate Ford, Inc. for	l	,
		HEALTH DEPARTMENT BUDGET:			One-(1)-New-1971-Model-Auto-		- <del></del> -
		Motion-To acknowledge receipt of-and-to-consider-the-Health Department Budget for 1971-	· <del></del>	<b></b>	mobile for the Health Depart ment in the Amount of	<b></b>	
		1972, in the amount of	<del> </del>		\$2,548.32, with Trade-In.	270_	2
		\$611,280.00.	183	,			J- /
· II	1				1	1	11

•

					_		*
		October 21, 1970 INDUSTRIAL BOULEVARD:			-		
		Resolution-To Declare Industria Boulevard A District Road.	l 21				
•••		November 18, 1970					
		Rev. Milfred Ely. July 7, 1971	<del></del> 49				
C		INTERCHANGE PROPERTIES, INC.: Resolution-Rezoning_from_Agri-					***************************************
<del></del>		cultural & Rural Residential					
		Districts-to-Tourist-Court-&  Motel District a Tract of Land				r.	
		Located at the Intersection of I=75 & Hunter Rd., Being on the					
Springer per summer		West Side of Wolftever CreekAugust-4, 1971	278		No. 100 100 100 100 100 100 100 100 100 10		
		I-24 INTERSECTION AT PARK ROAD: Resolution-Rezoning from Agri-					,
	· · ·	cultural_to_Local_Business_Dis=	3				
	4-24	trict a Tract of Land Located at the SW Intersection of I-24	·	 			
	<u>:-</u> 3*	and Park Road.	.290	 			
		August 18, 1971 INSURANCE ON COUNTY VEHICLES:	<del></del> -			• • • • • • • • • • • • • • • • • • •	-
	<i>J-</i>	Resolution-Awarding Bid for Fir Theftsand Liability Insurance	е,				
	1	to Hartford Insurance Company					
-		on County Vehicles in the Amoun of \$25,463.00.	313	<u></u>	, .	s	
		September 1, 1971 IRWIN, KENNETH:					
*****		Motion-To pass & defer any					
gage angene		(Kenneth Irwin) for 30 days.					
		(Mr. Irwin not being present).	322				
		•					
add dawny sign in Peterson						K( )	
***************************************						*	
· <del></del> 0							
<del></del>			<del></del>				
*************							
v - <del></del>	·						
			·····				
x water							
		,		<b></b>			
		•	·				
utschapelis bassance		1					
. <b>4</b> patengalle ₂ 3							
- saide e e lanco				J - C.4			
***	S						
		,					
		·					
er e <del>lemen</del> o			relian i uga indigilah kalban kilo berter				
· <del>"</del>							
			<u> </u>				<u></u>
							\\.
							~~~~~~~~~~~~~~~~~~~~~~~~~~~~~~~~~
							30
×	ii .	<u> </u>	1	11	1	1	

					•		
		November 4, 1970			i and the second second second second second second second second second second second second second second se		
		KINGS POINT SUBDIVISION: Resolution-Authority to Accept Offer of Mary Eileen Short to				o	,
		Purchase W 33.2 of Lot 4, Bl.	n				
		6, Kings Point Sub. as shown ——in-Plat-Bk16,-P43-of-the— Register's Office of Hamilton	·				
	·	Register's Office of Hamilton  County, Tenn., in the Amount	×4			×	
		of \$220.00.	37			· <del></del>	
••••		January 20, 1971KALE, THOMAS_S., ATTORNEY:	· 5 <del>-11</del>			<u> </u>	
		Resolution-Resoning from Rural Residential District to Local	. <del></del>				
		Business District a Tract Ad-				·	
E4 Sections		joining the Signal Terrace Subdivision.	103_	· <del></del> -			
		February 3, 1971 KEESE, SAM E. TRACT:					
		Resolution-Rezoning from Agri- cultural District to Rural					
		Residential District the Fol-	·				
		lowing Tracts of Land Beinga-Part-of-the-Former-Sam-E.				Care in the state of the state of the state of the state of the state of the state of the state of the state of the state of the state of the state of the state of the state of the state of the state of the state of the state of the state of the state of the state of the state of the state of the state of the state of the state of the state of the state of the state of the state of the state of the state of the state of the state of the state of the state of the state of the state of the state of the state of the state of the state of the state of the state of the state of the state of the state of the state of the state of the state of the state of the state of the state of the state of the state of the state of the state of the state of the state of the state of the state of the state of the state of the state of the state of the state of the state of the state of the state of the state of the state of the state of the state of the state of the state of the state of the state of the state of the state of the state of the state of the state of the state of the state of the state of the state of the state of the state of the state of the state of the state of the state of the state of the state of the state of the state of the state of the state of the state of the state of the state of the state of the state of the state of the state of the state of the state of the state of the state of the state of the state of the state of the state of the state of the state of the state of the state of the state of the state of the state of the state of the state of the state of the state of the state of the state of the state of the state of the state of the state of the state of the state of the state of the state of the state of the state of the state of the state of the state of the state of the state of the state of the state of the state of the state of the state of the state of the state of the state of the state of the state of the state of the state of the state of the state of the state of the state of the state	
		Keese Tract & Located at the					
		Intersection of Dallas Hollow Road & Smith Morgan Road.	_109				
		March 3, 1971	-				
		Motion-To delay action on			*		
		Resolution to Rezone #173(Mr. Sam-Keese & Mr. W. O					
	Á	Nelson) until the State can be					
		heard from concerning R/W for a road.	_125				
		July 7, 1971					
		- KNOX COUNTY TO USE VOTING MACHINES Statement from Judge Frost Re					
***************************************		Use of Voting Machines (50) b	У				
		Knox-County-for-their-City Elections on Nov. 4 & 18, 197	1.				
*** **		July 21, 1971 KIRBY, LEWIS:					
		A Resolution pertaining to					
		around the 2100-2300 Block					
-		of Tunnel Blvd. & Garner Rd.  was presented by Mr. Lewis					
		Kirby, a resident of said					
-		section. The matter was re- ferred to the County Manager					
	-	& the County Engineer for				*	
• • • • • • • • • • • • • • • • • • • •		<pre>study,-and-to-report-back-to- the Council regarding same.</pre>	283				
		September 1, 1971 _KEY,_CHARLES_F.:					
<del>- 130000</del>		Resolution-To Accept Offer			·		
		of Charles F. Key, Trustee, to Purchase Lot 51, & S. Pt.	( <del>                                     </del>				
<del>*</del>		of 53, Loomis Tr., Ward 20,					
<del></del> :		Reeves-Tax-#53-2-3,-as-shown- in Plat Bk. 2, P. 16, in the					
<del>• • • • • •</del> •		Register's Office of Hamilton County, Tenn. in the Amount					
		of \$1,000.00.	325				
· · · · · · · · · · · · · · · · · · ·							
. <del></del>							
		•					
· <del></del>			•				
		`					
. hámme							·
·							
,				)			
					<u></u>		
<del></del>			<del></del>				
			· >		August		
							<b>.</b> .
			l <del></del>				40
	<b> </b>		l <del></del>				

		October 7, 1970  LEWIS, WILLIAM H. SR.:		January 20, 1971		
		Resolution-Authority to Accept		LAW ENFORCEMENT ASSISTANCE ADMINIST  Resolution—A Resolution Author—	T	
		Offer of William H. Lewis, Sr.		izing the County Judge of Hamil	1 3	
		to-Purchase-Reeves-Tax-#184-1-3, Being 4 Acres More or Less &		County to Make Application for	i	-
		Bordering on the Tennessee-		Funds for Planning & the Con- struction of a County Jail to		**************************************
·	·	Georgia_State_Line_in_StElmo,		the Tennessee Law Enforcement	·	
		as shown in Plat Bk. J 19, P.  31, in the Register's Office of		Planning Commission, & the Law		
		Hamilton County, Tenn. in the		Enforcement Assistance Administration, Under the Omnibus		
	·	Amount of \$304.00. 8		Crime Control & Safe Streets		
		LEWIS, RALPH G., JR.:		Act_of_1968,_as AmendedLANE, BRYAN:	_105	
		Resolution-Authority to Accept		Resolution-Setting the Terms of		
		Offer of Ralph G. Lewis, Jr. to		Service for Members of the Ham-		
		Purchase Lots 61 & 65, Dallas  View-Subdivision-as-shown-in-		ilton County Beer Board & Pro- viding-for-the-Appointment-of-		
		Plt. Bk. 14, P. 137 in the		its Chairman. (3 years)	107	
		Register's Office of Hamilton		March 3, 1971		
		County, Tenn. in the Amount of \$700.00.		-LEE-PARKWAY:		
		December 2, 1970		Resolution-Rezoning From Local Business District to General		
		_LANDFILL_AT_SUMMIT:		Business District a Tract of		
		Resolution-Accepting Option		Land Being Tracts 2, Part of 4,		
		from Chattanooga Disposal, Inc., and Purchasing Eleven and One-		6,8,Tracts 10, 12, 14, 16, 18, & Part of 20 of Lee Parkway.	124	· · · · · · · · · · · · · · · · · · ·
		half (11½_ Acres of Land Ad-		LOVELADY ESTATE:	1-24	
		jacent_to_the_City_of_Chatta		Resolution-Rezoning-from-Agri-		
	30	nooga Landfill at Summit, in Hamilton County Tennessee 65	_	cultural District to Urban		
		Hamilton County, Tennessee. 65 LONG, -WOODROW-(REZONING):-		Residential District a Tract  of-Land Being-the North-30		
		Motion-To refer RESOLUTION TO		Acres of Lot No. 4 & a Part of		
		REZONE (#120-Petition of Mr. &		Lot 5 of the Fred Lovelady	300	Continue of the Continue of the Continue of the Continue of the Continue of the Continue of the Continue of the Continue of the Continue of the Continue of the Continue of the Continue of the Continue of the Continue of the Continue of the Continue of the Continue of the Continue of the Continue of the Continue of the Continue of the Continue of the Continue of the Continue of the Continue of the Continue of the Continue of the Continue of the Continue of the Continue of the Continue of the Continue of the Continue of the Continue of the Continue of the Continue of the Continue of the Continue of the Continue of the Continue of the Continue of the Continue of the Continue of the Continue of the Continue of the Continue of the Continue of the Continue of the Continue of the Continue of the Continue of the Continue of the Continue of the Continue of the Continue of the Continue of the Continue of the Continue of the Continue of the Continue of the Continue of the Continue of the Continue of the Continue of the Continue of the Continue of the Continue of the Continue of the Continue of the Continue of the Continue of the Continue of the Continue of the Continue of the Continue of the Continue of the Continue of the Continue of the Continue of the Continue of the Continue of the Continue of the Continue of the Continue of the Continue of the Continue of the Continue of the Continue of the Continue of the Continue of the Continue of the Continue of the Continue of the Continue of the Continue of the Continue of the Continue of the Continue of the Continue of the Continue of the Continue of the Continue of the Continue of the Continue of the Continue of the Continue of the Continue of the Continue of the Continue of the Continue of the Continue of the Continue of the Continue of the Continue of the Continue of the Continue of the Continue of the Continue of the Continue of the Continue of the Continue of the Continue of the Continue of the Continue of the Continue of the Continue of the Continue of the Continue of th
		MrsWoodrow_Long_to_rezone from Agricultura, Urban Resi-		LANE, JOHN DAVID & MARTHA V.:	126_	
		dential and Local Business		Resolution-Authority-to-		
		Districts_to_Tourist_Court_&		Accept Offer of Phillip T.		
		Motel District (trailer park)		Mann & wife, Marilyn M. Mann,		
		a forty acre tract in Tiftonia  South of Cummings Highway near		Martha V. Lane to Purchase Lot		
		Moss Avenue) back to the Zoning		W20 N of 11, Block B, Ward 6,		
		&-Planning-Commission-for-their	_	Forts No. 2 Subdivision, Reeves Tax #101-13-6, as shown	,	· · · · · · · · · · · · · · · · · · ·
		action. 65	_	in Plat Bk. 5, P. 15, in the		
		LATIMER, E. D. & OTHERS:  Resolution-Rezoning-from-Rural		Register's Office of Hamilton		
		Residential District to Local		County, Tenn. in the Amount of	130	
		Business District a Tract of		April 7, 1971		
		Land_Being_a_Part_of_the_NW_4 of Section 31, Township 5,		LOVE, MR. & MRS. THOMAS M.:		
		Range 3, W. of the Basis Line	_	Resolution-Rezoning_from_Agri- cultural District to Urban		
		in the Ocoee District. 67		Residential District a Tract		
		LEE, CHARLES A.:  Resolution-Authority to Accept		of Land Being a Part of the	ļ	
		Offer of H. Dean Gross, Charles		SW Quarter of Section 19, Town ship-5, North-or-1-South,		
	-	A. Lee, Charles L. Alsobrook		Range 2, West of the Basis		
		Lot 12, Block 40, Ward 12, Van		Line in the Ocoee District.	176	Considerational conference on the contract of the contract of the contract of the contract of the contract of the contract of the contract of the contract of the contract of the contract of the contract of the contract of the contract of the contract of the contract of the contract of the contract of the contract of the contract of the contract of the contract of the contract of the contract of the contract of the contract of the contract of the contract of the contract of the contract of the contract of the contract of the contract of the contract of the contract of the contract of the contract of the contract of the contract of the contract of the contract of the contract of the contract of the contract of the contract of the contract of the contract of the contract of the contract of the contract of the contract of the contract of the contract of the contract of the contract of the contract of the contract of the contract of the contract of the contract of the contract of the contract of the contract of the contract of the contract of the contract of the contract of the contract of the contract of the contract of the contract of the contract of the contract of the contract of the contract of the contract of the contract of the contract of the contract of the contract of the contract of the contract of the contract of the contract of the contract of the contract of the contract of the contract of the contract of the contract of the contract of the contract of the contract of the contract of the contract of the contract of the contract of the contract of the contract of the contract of the contract of the contract of the contract of the contract of the contract of the contract of the contract of the contract of the contract of the contract of the contract of the contract of the contract of the contract of the contract of the contract of the contract of the contract of the contract of the contract of the contract of the contract of the contract of the contract of the contract of the contract of the contract of
		Demans Subdivision. 70	-	(DENIED) April 21, 1971		
		January-6,—1971——————————————————————————————————		LOOKOUT MOUNTAIN (QUIT CLAIM DEED)		
		LUSK, WALTER (ASS'T. COUNTY ATTORNEY):  Motion-That Mr. Walter Lusk,		Resolution-Authority for Count  Judge in Consideration of \$1.0	1 1	
	· .	Motion-That Mr. waiter Lusk,Attorney,_be_employed_as_an		to Sign Quit Claim Deed Convey	-	
		Assistant County Attorney, at		ing to the Town of Lookout Mt.		
\ <del></del>		a retainer of \$10,000.00 a		Tenn.,_Lot_8,_Bl3,_LMLan Company Addition as Recorded	<u> </u>	
		year to defend the Sheriff and any deputies against law suits		in Plat Bk. 3, P. 32 in the		
- <del>  </del>		filed-in-cases-pertaining-to-		Register's Office of Hamilton	. 185	
		the performance of their duties,		County, Tennessee.  June-2, 1971	102	
		etc. in keeping with Resolution set out_above98		LOVELL ROAD & DAISY-DALLAS ROAD:		,
		LAWRENCE, WILLARD V. & J. F. CRAWFORD:		Rezoning from Agricultural to Rural Residential District a		
		Resolution=Rezoning-from-Agri		Tract of Land Located at the		
		cultural District to General Business District a Tract of		NE-Intersection of Lovell-Rd.		
		Land Being-Lots-25-&-26-of		& Daisy-Dallas Road.  LAKESHORE LODGE CIRCLE ROAD:	238	
		Pitners' Addition to East Brainerd. (DENIED) 99		Resolution-To_Declare_Lakeshor	e	
		Brainerd. (DENIED) 99  LAW, MRS. HOLBERT:		Lodge Cizcle Road a District		
		Motion-to confirm the appoint-		Road. June 16, 1971	244	
		ment of Mrs. Holbert Law as a la		LOCAL BUSINESS ACTIVITIES TAX:		
		member_of_the_Juvenile_Court   Commission to fill out the un-			<b>4</b> 1	
· · ·		expired-term-of-MrsBruce		ing of Local Business Activit:		ť
		Bishop. 100			249	
434	<u> </u>					
						: 40
					I	

		e e					
		' ~ : July 21, 1971					•
,		LORI LANE:			,		
		Resolution-To Declare Grubb Rd. Lori Lane & Truan Drive Distric					
		LOCKE, CARL:	284~		-		
		Motion-To employ Mr. Carl Locke					
		Workhouse at a salary of \$700.00					
		per minth, effective July 26, 1971	287				
		August 4, 1971 -LOOKOUT-LAND-COMPANY-#2:			1		
	n	Resolution-Authority to Accept Offer of Mrs. Lucy F. Forbes to				Silv <del>2-100 (1) (1)</del>	
	62	Purchase Lot 7 Block C Wayne					Guerman
ger :		Cook Subdivision, Lookout Mt.  Land Co. #2: Reeves Nov. 507-9-2  and Lote 3: Block 5: Lookout					
,		Land Co. #2 Reeves No. 504-27-					
		Page 32 in the Register's Office of Hamilton County.			**************************************		
		Office of Hamilton County. Tenn in the Amount of \$375.00.	296				
	- Car	LOOKOUT LAND COMPANY #2:  Resolution-Authority-to-Accept.					
		Offer of Juanita Z. Vaughn to					
		Purchase Lots 4 & 5, Block 5, Lookout Mountain Land Co.					
	<del></del>	Addition #2, as shown in Plat  Bk. 3, P. 32-in-the Register's	;				
		Office of Hamilton County,Tennessee, Reeves-No504-27-14					
***************************************		& 15 in the Amount of \$150.00. August 18, 1971	297	Territoria de la composición de la composición de la composición de la composición de la composición de la composición de la composición de la composición de la composición de la composición de la composición de la composición de la composición de la composición de la composición de la composición de la composición de la composición de la composición de la composición de la composición de la composición de la composición de la composición de la composición de la composición de la composición de la composición de la composición de la composición de la composición de la composición de la composición de la composición de la composición de la composición de la composición de la composición de la composición de la composición de la composición de la composición de la composición de la composición de la composición de la composición de la composición de la composición de la composición de la composición de la composición de la composición de la composición de la composición de la composición de la composición de la composición de la composición de la composición de la composición de la composición de la composición de la composición de la composición de la composición de la composición de la composición de la composición de la composición de la composición de la composición de la composición de la composición de la composición de la composición de la composición de la composición de la composición de la composición de la composición de la composición de la composición de la composición de la composición de la composición de la composición de la composición de la composición de la composición de la composición de la composición de la composición de la composición de la composición dela composición de la composición de la composición de la composición de la composición dela composición dela composición dela composición de la composición de la composición de la composición de la composición dela composición de la composición dela composición dela composición dela composición dela composición dela composición dela compos			
		LIGHT_BULBS_FROM_THURMAN_BRYANT ELECTRIC SUPPLY:					
		Resolution-Accepting Bid of	,,,,			5-a⊏	
	,,	Thurman Bryant Electric Supply for the Purchase of Various					
		LEDFORD LANE:	316				
		Resolution-To Declare Ledford Lane-a-District-Road.	_210.			S (mystandistantina de la vez	
	l:	September 1, 1971	-318				
		LOWRANCE, DEAN & PATRICIA: Resolution-Authority to Accept			,		
		Offer of Dean Lowreance and wife, Patricia Lowrance to Pur					
	,	chase Original Lot No. 1 of DeSabla Home Place, Lots 9 &			,		
		B.Anderson's Sub of Lot2, De					
		Sable Home Place, Ward 13, as		· · · · · · · · · · · · · · · · · · ·			
		Shown in Plat Bk. 5, P. 9, in the Register's Office of Ham-		<del></del>			
		ilton County, Tenn., Reeves Tax #153-7-2 in the Amount of					
		\$255.00. LOWRANCE, DEAN & PATRICIA:	323				
		Resolution-Authority to Accept Offer of Dean Lowrance & wife,					
		Patricia Lowrance to Purchase					
		Lots 8 & 9, Ward 13, E. B.  Anderson's-Sub. of-Lot-2, De-					
		Sabla Home Place, Reeves Tax #161-1-1, as shown in Plat Bk.	a				
	/*************************************	Office of Hamilton County,	326	<b>*</b>		c	
	· · · · · · · · · · · · · · · · · · ·	Tenn. in the Amount of \$155.00 LYNN ROAD:		· <del></del>			
	e en en en en en en en en en en en en en	Resolution-To Declare Edgewood Drive_and_Lynn_Road_District_R	330		1		
		Sept. 15, 1971 (2:00 P.M.)		,	•		
		LABOR DEPARTMENT FUNDS: Resolution-Authorizing the			ı		
-1		County Manager to Contract wit	h 📑	£ <del>d.</del>	15.		7
		Additional Funds Under the					
		Emergency Employment Act of	_384	-			Contraction (age of p
				>			
				• <del>••••</del> •			
A. A.							
				~ <del>~~~~</del>			
							43
¥ '						I	

		October 7, 1970			December 2, 1970 (Con't.)		
		MOORE, JAMES MTAX EXEMPTION:			MAROMEDE LANE:		·
		Resolution-Authority to Grant Ten Thousand Dollars (\$10,000.0	0)		Resolution=To_Declare_Granda Drive & Maromede Lane District		98-1
	-	Maximum-Exemption-from-Taxes-on	·		Roads.	69	
		the Property of James M. Moore in Accordance with Tenn Code			December 16, 1970	CEDATE	
			s		MAP OF PRECINCT BOUNDARIES OF COLLE	GEDALE,	
		Adding Exemptions to Disabled			Resolution-Authority for the		
		Veterans, And to Void Resolution	li li		Hamilton County Election Com-		
		Dated April 2, 1969. MAINTENANCE DEPARTMENT TRUCKS:	3		<pre>mission to Change the Existing Precinct Boundaries of College-</pre>		
		Resolution-Accepting-Bid-of-Allison Motor & Equipment Co.		<del></del> -, .	dala to be Co Estensis with		Commission of the Commission of the Commission of the Commission of the Commission of the Commission of the Commission of the Commission of the Commission of the Commission of the Commission of the Commission of the Commission of the Commission of the Commission of the Commission of the Commission of the Commission of the Commission of the Commission of the Commission of the Commission of the Commission of the Commission of the Commission of the Commission of the Commission of the Commission of the Commission of the Commission of the Commission of the Commission of the Commission of the Commission of the Commission of the Commission of the Commission of the Commission of the Commission of the Commission of the Commission of the Commission of the Commission of the Commission of the Commission of the Commission of the Commission of the Commission of the Commission of the Commission of the Commission of the Commission of the Commission of the Commission of the Commission of the Commission of the Commission of the Commission of the Commission of the Commission of the Commission of the Commission of the Commission of the Commission of the Commission of the Commission of the Commission of the Commission of the Commission of the Commission of the Commission of the Commission of the Commission of the Commission of the Commission of the Commission of the Commission of the Commission of the Commission of the Commission of the Commission of the Commission of the Commission of the Commission of the Commission of the Commission of the Commission of the Commission of the Commission of the Commission of the Commission of the Commission of the Commission of the Commission of the Commission of the Commission of the Commission of the Commission of the Commission of the Commission of the Commission of the Commission of the Commission of the Commission of the Commission of the Commission of the Commission of the Commission of the Commission of the Commission of the Commission of the Commission of the Commission of the Commission o
		for (3) 1971-GMC-½-Ton-Pickup-		<del></del>  -	the Boundaries of the City of Collegedale as-They Exist After the Annexation of Dec. 3, 1970		
		Trucks for the Highway and			the Annexation of Dec. 3, 1970		
		Maintenance Departments in the Amount of \$7296.00.	4				
		MAINTENANCE DEPARTMENT VAN TRUCK:	4		Annual region of the property of the control of the control of the control of the control of the control of the control of the control of the control of the control of the control of the control of the control of the control of the control of the control of the control of the control of the control of the control of the control of the control of the control of the control of the control of the control of the control of the control of the control of the control of the control of the control of the control of the control of the control of the control of the control of the control of the control of the control of the control of the control of the control of the control of the control of the control of the control of the control of the control of the control of the control of the control of the control of the control of the control of the control of the control of the control of the control of the control of the control of the control of the control of the control of the control of the control of the control of the control of the control of the control of the control of the control of the control of the control of the control of the control of the control of the control of the control of the control of the control of the control of the control of the control of the control of the control of the control of the control of the control of the control of the control of the control of the control of the control of the control of the control of the control of the control of the control of the control of the control of the control of the control of the control of the control of the control of the control of the control of the control of the control of the control of the control of the control of the control of the control of the control of the control of the control of the control of the control of the control of the control of the control of the control of the control of the control of the control of the control of the control of the control of the control of the control of the control of the control of the control of the		<del>, , , , , , , , , , , , , , , , , , , </del>
		Resolution-Accepting Bid of					
	· · · · · · · · · · · · · · · · · · ·	Forrest Cate Ford, Inc. for One (1) 1971 One Ton Rated Van					
		Panel Truck for the Maintenance					
		Department in the Amount of \$2521.17.	_		(TYPEWRITER CAUGHT)		
		MARTIN'S ADD OF GLASS FARM:	5		To Change the Existing Precinct		
		Resolution-Authority to Accept			Boundaries-of-Apison-&-Ooltewah		
		Offer_of Carl L. Gibson to			made necessary by the Changing of theCollegedale Precinct		
	<u> </u>	Purchase Lot 22, Ward 12,  Martin's Add of Glass Farm,			Boundaries, to Designate said		
		Reeves Tax #20-7-9, as shown			Boundaries by a Map, To Record		
		in Plat Bk. 1, P. 40, in the			the Map with the County Court Clerk Pursuant to T.C.A. 2-701		
		Register's Office of Hamilton County, Tenn., in the Amount			and to Keep Said Map as Certi-		
	. #2	of \$201.00.	6		fied-to-by-the-County-Court		,
		November 4, 1970			Clerk in its Possession, and to Amend the Official Map of the		
	re-	-MURRAY-HILLS-ESTATES-SUBDIVISION:-			Precinct Boundaries as Provided		
		Motion-To refer a drainage			by Resolution of May 6, 1970, to	<b> </b>	·
		problem in the Murray Hills			Conform with the Changes Made in this Resolution.	82	
	,	Estates_Subdivision_to_the County Manager and to the Co.			(MAP ON PAGE 83)	-02	· ·
		Engineer for their study and			MID-STATE MATERIALS COMPANY, INC.:  Resolution-Accepting Bids of		7
		recommendations, & requesting			Vulcan-Materials-Company-&-Mid-		
		that they report their find- ings-to-the-County-Council	_30		State Materials Company, Inc.	c	
		MEDLIN, ALLEN R.:		ļ	for a Six Months Supply of RoadMaterials_for_the_Hamilton_Co		
		Resoltuion-Authority to Accept Offer of Allen R. Medlin to			Highway Department.	84	
		Purchase Lots 11 & 12, Ward			February 3, 1971		And the second second second second second second second second second second second second second second second second second second second second second second second second second second second second second second second second second second second second second second second second second second second second second second second second second second second second second second second second second second second second second second second second second second second second second second second second second second second second second second second second second second second second second second second second second second second second second second second second second second second second second second second second second second second second second second second second second second second second second second second second second second second second second second second second second second second second second second second second second second second second second second second second second second second second second second second second second second second second second second second second second second second second second second second second second second second second second second second second second second second second second second second second second second second second second second second second second second second second second second second second second second second second second second second second second second second second second second second second second second second second second second second second second second second second second second second second second second second second second second second second second second second second second second second second second second second second second second second second second second second second second second second second second second second second second second second second second second second second second second second second second second second second second second second second second second second s
		13,-Pursley-Heirs-Addition-as-			_MIDDLE_VALLEY_PIKE_AT_THRASHER_PIKE	<b>:</b>	
		shown in Plat Bk. 7, P. 13, in the Register's Office of Ham-			Resolution-Rezoning from Rural Residential & Agricultural Dis-		
		ilton_County,_Tennin_the			tricts to Local Business Dis-		
		Amount of \$200.00.	37		trict a Tract of Land Being A		
		MILLER, HAROLD L & MARY H.:			Part-of-Lot-1-&-Lot-2-of-the- John Rawlston Estate.	108	
		MURPHY, RON & LINDA KAYE:			February 17, 1971		
		Resolution-Amending-Resolution	1 13		MILLIGAN-REYNOLDS GUARANTY TITLE ACRESOLUTION-Rezoning from Rural	ENCY,	INC.
	ļ <b>.</b> .	of August 19, 1970. Authority to Accept Offer of Hamold L.	-		Residential-District-to-Local-	<u> </u>	
		Miller & wife, Mary H. & Ron			Business District a Tract of		
		Murphy & wife, Linda Kaye to		, 1	Land Being a Part of Section 20, Township 5, Range 3, West		
		Purchase 755 x 1150, Eighteen Acres, more or less, Reeves No			of the Basis Line, Ocoee Dis-		
		1750A-1-12 in the Amount of	•		trict. ( <u>DENIED</u> )	115	
		\$1,800.00.	50		March 3, 1971		
		MITCHELL, WILLIE A. & SHERALINE:  Resolution-Authority to Accept	<u> </u>		MANN, PHILLIP T. & MARILYN M.:  Resolution-Authority to Accept		
		Offer_of_Willie_A. Mitchell_&	1 11	,	Offer of Phillip T. Mann & wif		No designation of the second of the second of the second of the second of the second of the second of the second of the second of the second of the second of the second of the second of the second of the second of the second of the second of the second of the second of the second of the second of the second of the second of the second of the second of the second of the second of the second of the second of the second of the second of the second of the second of the second of the second of the second of the second of the second of the second of the second of the second of the second of the second of the second of the second of the second of the second of the second of the second of the second of the second of the second of the second of the second of the second of the second of the second of the second of the second of the second of the second of the second of the second of the second of the second of the second of the second of the second of the second of the second of the second of the second of the second of the second of the second of the second of the second of the second of the second of the second of the second of the second of the second of the second of the second of the second of the second of the second of the second of the second of the second of the second of the second of the second of the second of the second of the second of the second of the second of the second of the second of the second of the second of the second of the second of the second of the second of the second of the second of the second of the second of the second of the second of the second of the second of the second of the second of the second of the second of the second of the second of the second of the second of the second of the second of the second of the second of the second of the second of the second of the second of the second of the second of the second of the second of the second of the second of the second of the second of the second of the second of the second of the second of the second of the second of the second o
		wife, Sheraline Mitchell to			Marilyn M. Mann, & John David		
		Purchase Lots 9, 10, 11, 12 & 13, Wayne's Sub. of Hamilton's	i 11		Lane & wife, Martha-V. Lane-to Purchase Lot W20 N ¹ 2 of 11,		
		Sub. (Griffiths) of Glass Farm	· ———		#101-13-6, as shown in Plat Bk		
		as_shown_in_Plat_Bk3,_P9,-			5, P. 15, in the Register's		
		in the Register's Office of Hamilton County, Tenn. in the			Office of Hamilton County, Tenn. in the Amount of \$100.00	_130-	
		Amount_of_\$327.49.	53		MULKEY, LILLIAN MAE:		
		December 2, 1970			Resolution-Authority to Accept Offer of Lillian Mae Mulkey to	1	
		MOON (WALLACE) TRACT:  Resolution-Rezoning from Agri			Purchase Lot 20, Allen Bros.		
		cultural District to Rural			Sub of Pt. 10 & 11, DeSabla		
		Residential-District-a-Tract-	<b> </b>		Home Place, Reeves Tax #160-1- as shown in Pl. Bk. 5, P. 51,	<u>ار کا </u>	
· · · · · · · · · · · · · · · · · · ·	<u> </u>	of Land, Being a Part of the Wallace Moon Tract. This	-		in the Register's Office of	<u> </u>	
		tract_is_Located_some_2230.			Hamilton County, Tenn. in the	,	
		NW of Highway 58.	66		Amount of \$100.00.	132	
***- **							47
· ~~	II		I				

..

f.

7

		March 3, 1971 (Con't.)			July 21, 1971		
		MAYHAN GAP ROAD:			MEETING DATES & TIMES OF COUNTY		
	····	Motion-That the County Manager request that the Ooltewah-			- COUNCIL:	· · · · · · · · · · · · · · · · · · ·	
		Georgetown-Road-from-Highway-#l	<u> </u>		Resolution-Establishing Regular Meeting Dates & Times of County		
		to the Mayhan Gap Road, and the Champion Road from Highway #58	· <del></del>		Council, and Meeting Dates &		
	· · · · · · · · · · · · · · · · · · ·	to_the_Booker_TWashington	<del></del> -		Times of Executive Sessions of Council, & Recognizing County		
		State Park be improved under the Federal Secondary Road			Manager's Duty to Require Pres-		
		System.	134		ence of County Employees at Executive-Sessions-of-County-		
		March 17, 1971MIDFIELD-DRIVE:			Council.	287	
		Resolution-To Declare Midfield			August 4, 1971 MURPHY, RON A. & KAGE:		
·		Drive, Brookside Drive, Edgefie Drive, Edgefield_Court, Dalefie			Resolution-Authority to Accept		
		Lane & Glenfield Lane District			Offer-of-Ron-A. Murphy-&-wife, Kage Murphy to Purchase Lot 4,		
		Roads, also Edgefield Court, 2nd Class.	156		Bl. 2, Ward 19, Arlington Plan Reeves_Tax_#172=3-4,_as_shown_	,	
		MILLER, RALPH & BENNIE WICKS:			in Plat Book 4, Page 5, in the	1 -1 - 1 - 1 - 1 - 1 - 1 - 1 - 1 - 1 -	
		Resolution-Accepting the Bid of			Register's Office of Hamilton Co., Tenn., in the Amount of		
		Ralph-Miller-&-Bennie-Wicks-for the sale of Obsolete Equipment		*	\$61.00.	299	
*	<del> </del>	Located at the White Oak Shop	170		MIDDLE_ROAD: Resolution-To Declare West		·: <del></del>
	·	in_the_Amount_of_\$834.00 May 5, 1971	_179.		Freedom Circle, Middle Road,	·	
		MANAGER (COUNTY):  Motion-that Mr. Dalton Roberts			East Freedom Circle, and Friendly Court District Roads.	307	- Chinalitano Antoresa
		be employed as County Manager	,,		MACLELLAN, HUGH O. JR.:	· <del></del> :	
····		<pre>at-the-same-salary-as-the-forme Manager (\$16,500 per year).</pre>	r	5	Motion-that Mr. Hugh O.	:	
		May 5, 1971	207		Maclellan, Jr. be_appointed_to the Juvenile Court Commission	·*************************************	
	: 	MAINTENANCE SUPERINTENDENT FOR HAMILTON COUNTY (ROBERT FRANKS, SR.	):		for a period of three (3)		·
	· · · · · · · · · · · · · · · · · · ·	Motion-That-MrRobert-Franks,	æ		years. May 5, 1971 (Con't.)	314	
		Sr. be employed as Supt. of  Maintenance for Hamilton County	207		_MAPS_OF_PRECINCTS:		
		at_a_salary_of_\$10,000_per_year MOORE LANE:	<b></b>		Map of Precinct Boundaries of Ward 14, City of Chattanooga.	-217	
		Resolution-To-Declare-Moore-			Map of Precinct Boundaries of	218	1. <del></del>
		Lane a District Road.  MEADOWOOD DRIVE:	210		Town of East Ridge.	218	
		Resolution=To_Declare_Meadowood	1				
	9 <del></del>	Drive a District RoadMAHAFFEY, MARVEIN E:	210				
	( <del></del>	Motion-That the proposal & bid	·				
		of Mr. Marvin E. Mahffey, whohad-made-the-highest-bid,-be	: <del>***********</del> :			.,	Cartering among the
·		accepted subject to him signing	-		3'		
	· · · · · · · · · · · · · · · · · · ·	the usual contract wherein the County Council reserves certain		d			
		authority and control over said concession-stand, said-contractions			·		
		being the same that has been					
		used for several years.  MAYFIELD, JACK & BERNARD H. BROWN:	214		,		
		Resolution-Rezoning from Agric					
		tural to Rural Residential District a Tract of Land Located	208				
		on the North side of Fuller Rdsome-2380'-East-of-East-Braine					
		Road.	-a			*	-
	<del></del>	MEACHAM, E. K. (FOR CHAS. I. WILLI	AMS):			- <del></del>	
	·	Resolution-To Amend County	** <del>*                                  </del>			,,	27
		General Fund by Adding the Following: Miscellaneous Ap-	P 1. 2				
	· · · · · · · · · · · · · · · · · · ·	propriations in the Amount of \$705.30 Representing Legacy	: <del></del>				
,		for Charles I.Williams.	219				
	<	June-2,-1971 METRO DEVELOPMENT CORPIRATION:	< <del></del>			**************************************	_
		Resolution-Rezoning from Agri-				c <del></del>	
		cultural_to_Rural_Residential_ District a Tract of Land Locat	-			· <del></del> -	_
		ed at the NE Intersection of	2.20				
		Lovell Rd. & Daisy-Dallas Rd.  July 7, 1971	_238			- <del> </del>	
		MID-STATE MATERIALS CO., INC.:					
		Vulcan Materials Company, Mid-	·——			<del></del>	
		State Materials Co., Inc. and The Stone Man, Inc. for a Six					
		Months Supply of Road Material	s			, <u></u>	
		for_the_Hamilton_County_High- way Department.	280			: <del></del> >	
						e ·	
<u> </u>							42
				i			

	·					
	MOTIONS			MOTIONS		
					į	
	October 7, 1970 MOTION:			'January 6, 1971 MOTION:		
	To defer until the first meet-			That Mr. Walter Lusk, Attorney,		,
	ing in November, which will be			be employed as an AssistantCounty_Attorney,_at_a_retainer		
	November-4th, any-action-on-an- appeal from the Planning Com-			of \$10,000.00 a year to defend		
	mission for a conditional per-			the Sheriff and any deputies against law suits filed in		
	mit_to_move_and_store_explos= ives at Ooltewah, Tenn.	1		cases pertaining to the per-		
	October 21, 1970			formance-of-their-duties, etc. in keeping with Resolution set		
		-		out above. Judge Chester Frost	98	
	to Rezone (Petition #80-Gibson)			then_pointed_out_that_no_County money would be paid out in	<u></u>	
	until November 18, 1970.	18		connection with above matters,		
	MOTION:  That by agreement of all partic	s		including the salary for the	_	
	concerned Resolution to Rezone			added Assistant County Attorneyuntil-a-Court-of-competent		.a
	#85 (L. W.Rhodes) be sent back to-the-Zoning-and-Planning			jurisdiction had acted on the	-	
	Commission for their action.	19	·	matter. -MOTION:		
	MOTION:That_the_Reports_of_the_various	5		To confirm the appointment of	•	
	County Officials and County In-	1 1		Mrs. Holbert Law as a member of the Juvenile Court Commission		
	stitutions be accepted, treat same as read, approved, made a			to fill out the unexpired		
	matter of record and filed.	22		term-of-Mrs. Bruce-Bishop.  MOTION:	<b>1</b> 00	
	November 4, 1970			To discharge the Hamilton Count	-	
	MOTION:  To refer a drainage problem			Park-Superintendent,-MrHardie Stulce.	101	
	in-the-Murray-Hills-Estates			January 20, 1971		
	Subdivision to the County Mana ager and to the County Enginee			MOTION: That the certification with		<u> </u>
	for_their_study_and_recommen			respect-to-the-sale-&-award-of-		
	dations, and requesting that they report their findings to			the \$2,000,000.00 General Improvement Bonds, Series 1970,	<del></del> -	<u> </u>
	the County Council.	30		be_made_a_part_of_the_Minutes_	<u></u>	
	MOTION: To-deny-the-petition-of-Atlas-	-		of this Council. (For Photostat of Certification see Pages		
	Chemical Industries for Con-			105-A through	105	
	ditional Permit to constructand_operate_a_mixing_and_pack=			MOTION:		
	aging plant (mixture of ammon-	İ		That the Reports of the various County Officials and County	S'	
	ium nitrate and diesel fuel oi a low grade explosive) on thei	1 -		Institutions ne accepted, trea	ı	
	property in Ooltewah.	30		matter of record and filed.	107	
	That the Reports of the variou			February 17, 1971		
	County Officials and County In	+	c	MOTION: That the Reports of the various	 5	
,	stitutions_be_accepted,_treat_same as read, approved, made a	1		County Officials & County In-		
	matter of record and filed.	-40-		stitutions be accepted, treat same as read, approved, made a		
	December 2, 1970 MOTION:	<del></del>		matter_of_record_and_filed	_118	<u> </u>
	That-the-County-Council-Adopt-	_		MOTION: To employ Mr. Ernest Barker as		
	the Statement by Judge Chester L. Frost concerning a new Coun			Superintendent of the Hamilton	1	
	Jail	_ _63_		County Park.  MrJim-Booker-nominated-as-		
	MOTION: To-refer-RESOLUTION-TO-REZONE-			Superintendent of the Hamilton		
	(#120-Petition of Mr. & Mrs.			County Park.  Mr: Jim Booker_elected_as_the_		
	Woodrow Long to rezone from			Superintendent of the Hamilton		
	Agricultural, Urban-Residentia and Local Business Districts			County Park. MOTION:	-1:18	
	to Tourist Court and Motel Dis			To employ Mr. Ernest Barker as		
	trict (Trailer Park) a forty acre tract in Tiftonia South			Assistant-Superintendent-of- the White Oak Highway Dept.,		1
	of Cummings Highway near Moss			and that Mr. Hoyt Branham be	110	1
	Avenue) back to the Zoning & Planning Commission for their	-		made Shop Foreman.  March 3, 1971	_118	
	action 16, 1970	-65-		MOTION:		
		-		To delay action on Resolution #170, (Mr.Allie O. McDaniel),		
	ration for equipment to be	·		for 60 days.	-125	
	used-by-the-Sheriff's-Dept. Said Motion died for lack of a	<del> </del>		MOTION: To delay action on Resolution		<b> </b>
	second. Councilman Wilson			to-Rezone-(#173-(MrSam		
	withdrew_his_Motion	85		Keese & Mr. W. O. Nelson) unti	<del> </del>	
and the second second second second second second second second second second second second second second second second second second second second second second second second second second second second second second second second second second second second second second second second second second second second second second second second second second second second second second second second second second second second second second second second second second second second second second second second second second second second second second second second second second second second second second second second second second second second second second second second second second second second second second second second second second second second second second second second second second second second second second second second second second second second second second second second second second second second second second second second second second second second second second second second second second second second second second second second second second second second second second second second second second second second second second second second second second second second second second second second second second second second second second second second second second second second second second second second second second second second second second second second second second second second second second second second second second second second second second second second second second second second second second second second second second second second second second second second second second second second second second second second second second second second second second second second second second second second second second second second second second second second second second second second second second second second second second second second second second second second second second second second second second second second second second second second second second second s	To-authorize-the-County-Manage	<b>1</b>		concerning_R/W_for_a_road	125	<b> </b>
	to readvertise for the Radio			MOTION:  Judge Frost reported that		<u> </u>
	Equipment for the Sheriff's  Dept.	- 85-		Arthur Andersen & Co. had pro-		, I
		_		posed to do the Hamilton Coaudit-for-the-fiscal-year-of		,
				1970-71 for #35,000.00, the	- 	
				audit for Baroness Erlanger	129	47
,				audit for Wm. Bork Hosp. & the		
				Hamilton Co. Nursing Home for	Ş3°,75	30.00

		MOTIONS			MOTIONS		
		March 3, 1971 (Con't.)					
		MOTION:			May 5, 1971 (Con't.)  for Hamilton County, at a salary	,	
		That Mr. Tom Prestwood be elected as a member of the			of_\$10,000_per_year.	207	•
		Hamilton-GoBeer-Board,-fillir	ıg	<del></del>	MOTION: To-continue-for-an-indefinite-		
		the post formerly occupied by Chief Ray Evatt, & that Judge			time Resolution #170 (Mr. Allie	,	
*··	<b>-</b>	Frost_write_the_deceased's			O. McDaniel) to rezone a tract  near-Harrison-Bay-Road-from-		
		wife a letter of appreciation for the service rendered on			agricultural district to indus- trial district for a sanitary		
		this Board.	133		landfill. (Said Motion died		
		MOTION: That-the-County-Manager-Request			for lack of a second.)	207	
		that the Ooltewah-Georgetown		-	To deny Resolution #170 (Mr.		
		Road from Highway #11 to theMayhan_Gap_Road,_&_the_Champion			Allie O. McDaniel) to rezone a tract-near-Harrison-Bay-Road-		
		Road from Highway #58 to the			from agricultural to industrial		
		Booker T.Washington State Park be improved under the Federal			district for a sanitary land- fill. (Said Motion died for the		
		Secondary Road system. March 17, 1971	134		lack of a second.)	207	6
		MOTION:			MOTION:  To continue for an indefinite		·
		To delay any action on Resolution to Rezone #137 (C. K. McNabb) for	11		time, any action on Resolution		
		sixty (60) days.	155		#170-(MrAllie-OMcDaniel)-to- rezone a tract near Harrison		
		MOTION: That the Reports of the various			Bay Road from agricultural to		
***************************************		County Officials and County In-			industrial_district_for_a_sani- tary landfill, and that all		
		stitutions_be_accepted,_treat same as read, approved, made a		·	parties-concerned-be-notified-	· <del></del>	
		matter of record and filed.	-161-	**********	30 days prior to said Resolution coming before the Council again		*
		MOTION: Authorizing the County Manager			for-action.	-208-	
	G	&-County-Engineer-to-restore-a-		·	MOTION: (LEASING OF CONCESSION STANI AT HAMILTON COUNTY PARK)	)	
		small Road-side Park at Ryall Springs as a place for picnic			That the proposal and bid of Mr.		
	<b></b>	tables_and_recreation_area	_161_	·	Marvin E. Mahffey, who had made the highest bid, be accepted		
		April 7, 1971 MOTION:			subject to him signing the usual	•	
	:	To Accept the resignations of	<del></del>		contract wherein the county  Council-reserves-certain-author-		
		County Manager Raymond L. Proct- and-County-Maintenance-Super-	or	•	ity and control over said con-		
		visor Stewart M. Crowe effective	II		cession stand, said contract being the same that has been		
		April 20, 1971. MOTION:	173	•	used for several years.	214	
		To delay for 30 days any action			MOTION:  To set aside the Motion previous		,
		on the Bid of Power Equipment Co. for Highway Equipment.	180		ly Adopted to accept bid of B.		
		MOTION:		**************************************	FJones-Floor-Covering-Company- who was the lowest bidder for		
		of B. F. Jones Carpet Co. for		*******	carpeting for certain court		
		carpet for the Courthouse in			rooms in the Court House, since the sample of carpeting submit-	·	
-		the amount of \$5,445.00. The Purchasing Dept. had recommend-			ted-by-B.F.Jones-failed-to meet specifications, and to re-		
-	<b></b>	ed the bid of Arthur Paty in			advertise for bids.	215	
		the amount of \$7,535.00 inas- much as he had presented samples	5		May_19, 1971	· · · · · · · · · · · · · · · · · · ·	-
	, <u></u>				To Adopt Resolution to Rezone	·····	
2 ex <del>2 de</del> -		submit a sample until the matter			(No. 137-C. K. McNabb). The foregoing Motion died for lack	·	
		was_presented_in_open_Council	100	*	of-a-second.	_219	
	<b></b>	Meeting. MOTION:	180	<del></del>	MOTION:  To Delay any Action on Resolution	n	
*		That the Reports of the various County Officials and County In-			to_Rezone_(No137-CKMcNabb)	<del></del>	
		stitutions-be-Accepted,-treat-			for another thirdy (30) days.  MOTION:	219	
*( <del>****************</del> )		same as read, approved, made a matter of record and filed	180		To confirm the Appointment of		
		April 21, 1971			Mrs. Bradley C. Currey as a ——member-of-the-Juvenile-Court——		
111 <b>44</b> ( <del>11144</del> )		MOTION: To-delay-until-May-5,—1971—any-			Commission of Hamilton County,	-910-	
· · · · · · · · · · · · · · · · · · ·		action on a proposal to change			Tennessee for another term.  June 2, 1971		
		Precinct Boundaries in the Cityof-Chattanooga-and-the-Town-of-			MOTION: That Mr. Harry White be appoint	<u></u>	
· Bakk - weeks		East Ridge, and other changes			ed to the Board of Trustees of		
		in a number of places. MOTION:	182		Bork Memorial Hospital for a term of four (4) years.	-2:38	
. Deskins notes		To acknowledge receipt of & to			MOTION:		
=		consider the Health Dept. Budge for 1971-1972, in the amount of	ت 		And when no one appeared in the interest of said cause, the		
		\$611,280.00.	183		Council voted unanimously to		
t .		MOTION:		1	DENY the Petition of Mr. Wayne A. Butler and Mr. H. Charlie		The state of the state of the state of the state of the state of the state of the state of the state of the state of the state of the state of the state of the state of the state of the state of the state of the state of the state of the state of the state of the state of the state of the state of the state of the state of the state of the state of the state of the state of the state of the state of the state of the state of the state of the state of the state of the state of the state of the state of the state of the state of the state of the state of the state of the state of the state of the state of the state of the state of the state of the state of the state of the state of the state of the state of the state of the state of the state of the state of the state of the state of the state of the state of the state of the state of the state of the state of the state of the state of the state of the state of the state of the state of the state of the state of the state of the state of the state of the state of the state of the state of the state of the state of the state of the state of the state of the state of the state of the state of the state of the state of the state of the state of the state of the state of the state of the state of the state of the state of the state of the state of the state of the state of the state of the state of the state of the state of the state of the state of the state of the state of the state of the state of the state of the state of the state of the state of the state of the state of the state of the state of the state of the state of the state of the state of the state of the state of the state of the state of the state of the state of the state of the state of the state of the state of the state of the state of the state of the state of the state of the state of the state of the state of the state of the state of the state of the state of the state of the state of the state of the state of the state of the state of the state of the state of the state of the state of the s
garaganga e-again)		That Mr. Dalton Roberts be em- ployed as County Manager at the		<u> </u>	Holder to approve a Conditional		And the second second second second second second second second second second second second second second second second second second second second second second second second second second second second second second second second second second second second second second second second second second second second second second second second second second second second second second second second second second second second second second second second second second second second second second second second second second second second second second second second second second second second second second second second second second second second second second second second second second second second second second second second second second second second second second second second second second second second second second second second second second second second second second second second second second second second second second second second second second second second second second second second second second second second second second second second second second second second second second second second second second second second second second second second second second second second second second second second second second second second second second second second second second second second second second second second second second second second second second second second second second second second second second second second second second second second second second second second second second second second second second second second second second second second second second second second second second second second second second second second second second second second second second second second second second second second second second second second second second second second second second second second second second second second second second second second second second second second second second second second second second second second second second second second second second second s
		same salary as the former Manage	er		Permit to erect a three unit apartment on Austin Drive.	240	
		(\$16,500 per year).	207	;	MOTION:		
ga <del>gira v jagania</del> )		MOTION: That Mr. Robert Franks, Sr. be			To hear Resolution #52 (Petitio to rezone-Mrs. Albert Penney,	n	<b>6</b> .
<b>.</b> .		employed as Supt. of Maintenan			et al).		

		MOTIONS			MOTIONS		
		·				٠	
		June 16, 1971 MOTION:	1		August 18, 1971 (Con't.) MOTION:		
		To DENY Resolution #137 (C. K. McNabb), petition to rezone.		·	To authorize the County Manager to advertise for bids for the	s <del></del> .	
		(MrCKMcNabb-not-being present at this time).	245	<del></del>	sale-of-surplus-property-of-the Department of Education, locat-		
		MOTION:To_delay_any_action_on_Petition			ed on Bonny Oaks Drive.	314	
		#60 (Neil Vann and/or J. I.			To grant the request of Dr. Sam		
		McGhee) until the next meeting, which will be July 7, 1971.	247		McConnell for the approval of the Council to notify the Ham-		
		MOTION:Upon_the_appearance_of_MrCK.			ilton County Board of Education	,	
		McNabb, Councilman Wilson made	-	=	necessary suit might be brought	·	,
		a Motion to re-hear Resolution #137_(CKMcNabb).	248_	c	in the name of Hamilton County, to challenge the validity of a	-	
		MOTION: The Meeting was adjourned until		<del> </del>	Chattanooga annexation proposal which would leave certain		
		June 28, 1971, at 9:00 A. M., at which time the County Council			schools in the area under the county's jurisdiction.	314	-
<u></u>	<u> </u>	will-reconvene-for-general-pur-		:	Séptember-1-1971	214	:: <del>&gt;</del>
		poses. July 7, 1971	269	·	MOTION:  To defer any action on Resolu-		
		MOTION: That the salary of the Assessor			tion #95 (North Hill Land Co.) for 30 days, which will be the	( <del>=</del> )-	
		of-Property-be-increased-by		онт	meeting on Oct. 1, 1971. (No	r <del></del>	
		\$2,400.00 per year, pursuant to Section 67-3111 of the Code of			one being present to represent said land company.)	320	
	<u> </u>	Tennessee. In discussion, it was noted that the said \$2,400.0	0		-MOTION:  To pass and defer any action on		
		was in addition to the salary of \$18,900.00 set by Statute.		<u></u>	Resolution #101 (Kenneth Irwin)		
		July 21, 1971	_201		for_30_days(MrIrwin_not being present).	322	
		-MOTION:		- 1	MOTION:  To pass and defer any action on	,	-
		to Rezone (#65-Jack Crittenton) for thirty (30) days.	283_		Resolution #109 (Suburban Homes to-rezone for sixty-(60)-days.	-	
		MOTION:			(No one being present to repre-		
		To remove Mr. Herbert Granty from the position of Warden at	da s	ું જ્યારહીર	sent said Suburban Homes).	322	
		the Silverdale Workhouse.	286		To pass and defer any action on Resolution #110 (Suburban Homes		
		To employ Mr. Herbert Grant to be in charge of the sanitary			to rezone, for thirty (30) days	•	
		land_fill_at_Summit,_at_a_salary	1 1		(Nô§one being present to repre- sent-said-Surburban-Homes).		
		of \$400.00 per month, effective  July 26, 1971.	-287		MOTION: That Councilman New311 be elect-	<del></del>	
		MOTION:  To employ Mr. Carl Locke as			ed_to_serve_as_Vice=Chairman_of the County Council for the term		
					of one (1) year, effective Sept.		
		per month, effective July 26,			1, 1971. MOTION:	330	
		1971. August 4, 1971	287		The_Meeting_was_adjournedIt_ being noted that the Sept. 15th		
		-MOTION:			meeting will begin at 10:00 A.M for the purpose of holding		Samuel (1984)
		of the assistant County Attorne be_discharged_from_this_position	T I		necessary hearing on changes in		
		and be paid two weeks severance			zoning-regulations. Sept. 15, 1971 (10:00 A.M.	-330- Meeti	łł.
		motion:	-309-		MOTION:Judge_Frost_made_a-Motion_that_		
		That Ward Crutchfield be employ ed-as-an-assistant-County-Attor			10 Listed Amendments be Adopted		
Salaran Salaran Salaran Salaran Salaran Salaran Salaran Salaran Salaran Salaran Salaran Salaran Salaran Salara		to replace Leon Davis, at a salary of \$6,900.00 per year.	309		as a part of the Zoning Regula- tions for Hamilton County.	_331_	
		MOTION:	309		MOTION:  Judge-Frost-then-made-a-Motion-		
		Authorizing the County Manager to have the proper advertise			that Amendment No. 3 listed above be referred back to the		
		ment made giving notice of pro- posed Zoning Regulation Amend-			Planning-Commission-to-the-end-		<b></b>
		ments.  August 18, 1971	-310-		that same might be amended in keeping with the thinking of		
		MOTION:	: a <del></del> -	<u>.</u>	the County Council. Sept. 15, 1971 (2:00 P.M.	.332_ MEETI	NG)
	<u> </u>	To_refer_to_the_County_Engineer for his investigation the com-			MOTION:	:	
		plaint of Mr. Herman Strother, property owner, on the overflow		s	named to the Juvenile Court		
		of Falling Water Creek. The			Commission-to-replace-MrArving Reingold who resinged, effective		
No. 7 - Comment of the Comment of the Comment of the Comment of the Comment of the Comment of the Comment of the Comment of the Comment of the Comment of the Comment of the Comment of the Comment of the Comment of the Comment of the Comment of the Comment of the Comment of the Comment of the Comment of the Comment of the Comment of the Comment of the Comment of the Comment of the Comment of the Comment of the Comment of the Comment of the Comment of the Comment of the Comment of the Comment of the Comment of the Comment of the Comment of the Comment of the Comment of the Comment of the Comment of the Comment of the Comment of the Comment of the Comment of the Comment of the Comment of the Comment of the Comment of the Comment of the Comment of the Comment of the Comment of the Comment of the Comment of the Comment of the Comment of the Comment of the Comment of the Comment of the Comment of the Comment of the Comment of the Comment of the Comment of the Comment of the Comment of the Comment of the Comment of the Comment of the Comment of the Comment of the Comment of the Comment of the Comment of the Comment of the Comment of the Comment of the Comment of the Comment of the Comment of the Comment of the Comment of the Comment of the Comment of the Comment of the Comment of the Comment of the Comment of the Comment of the Comment of the Comment of the Comment of the Comment of the Comment of the Comment of the Comment of the Comment of the Comment of the Comment of the Comment of the Comment of the Comment of the Comment of the Comment of the Comment of the Comment of the Comment of the Comment of the Comment of the Comment of the Comment of the Comment of the Comment of the Comment of the Comment of the Comment of the Comment of the Comment of the Comment of the Comment of the Comment of the Comment of the Comment of the Comment of the Comment of the Comment of the Comment of the Comment of the Comment of the Comment of the Comment of the Comment of the Comment of the Comment of the Comment of the Comment of th		County-Engineer-will-report-bacton to the County Council!	311		Sept. 7, 1971. MOTION:	377	
		MOTION: To employ Mr. Donald Eugene			To authorize the County Legal		
		Downey as County Auditor, at a salary-of-\$14,000.00-per-year.	313-	5	Dept. to take legal action if necessary to acquire for park-		
		MOTION: That Mr. Hugh O. Maclellan, Jr.			ing facilities for the Regional Health-Center-the-property-lo-		
	C 44	be appointed to the Juvenile  Court Commission for a period			cated at the southwest corner	<u> </u>	
		of three (3) years.	314		of East 3rd Street and Palmette Street.	_381	
	<u> </u>						49
,					<u> </u>		[[

							•
		October 7, 1970			May 5, 1971 (Con't.)		
		McCANTS, JESSE L.:			McDANIEL, ALLIE O.:		
		Resolution-Authority to Accept Offer of Jesse L. McCants to			Motion-To continue for an in- definite period of time, any		
		Purchase Lot North 7-ft. of 3,			action on Resolution #170 (Mr.		
		E. E. Land Company #1, Reeves	<del></del>		Allie O. McDaniel) to rezone		
		Tax #142-19-23, as shown in Plat-Bk2,-P22,-in-the-Reg-			a tract near Harrison Bay Roadfrom-agricultural-to-industrial-		
		ister's Office of Hamilton			district for a sanitary landfill	,	
		County, Tenn. in the Amount of	0		and that all parties concerned		
		\$50.00.  McCULLOUGH ADD. TO HUDDLE FARM:	9	·	be notified 30 days prior to said Resolution coming before		
		Resolution-Authority-to-Accept-		······································	- the Council again for action.	208-	·
		Offer of E. K. Quarles & wife, Ruby P.Quarles to Purchase Lot			MAYFIELD, JACK & BERNARD H. BROWN:		
		33, Bl. 11, McCullough Add. to		(0 4 5 °s.	Resolution-Rezoning from Agricul tural-to-Rural-Residential-Dis-	-	
		Huddle Farm, Reeves Tax #119-			trict a Tract of Land Located on the North side of Fuller Road		
		P. 11, in the Register's Office		·	some 2380'East of East Brainerd		
		of Hamilton County, Tenn. in the			Road.	208	
		Amount_of_\$803.29	12	, <del></del> ,	May 19, 1971 McNABB, C. K.:		
		McGILL'S SUBDIVISION:  Resolution-Authority to Accept			Motion-To-Adopt-Resolution-to-		
		Offer of Wilbur Tigner & wife,			Rezone (No. 137-C. K. McNabb)		
		Mary I. Tigner to Purchase Lot 10, Ward 12, McGill's Sub-			Motion <u>died</u> for the lack of a second.	_219_	
		division, Reeves Tax #36-6-12,			Motion-To delay any action on		
·		as shown-in-Plat-Bk2, P. 20,			Resolution-to-Rezone-(No137		
		in the Register's Office of Hamilton County, Tenn. in the	:		C. K. McNabb) for another thirt (30) days. (Passed)	7 <u>219</u>	
		Amount_of_\$520.00	1-3-		June -2,-1971	219	
		January 6, 1971			MCKENZIE LANE:		
		McNABB, MARTIN: Resolution-Rezoning_from_Rural			Resolution-To Declare McKenzie Lane_a_District_Road	_242_	
		Residential District to Tourist			June 16, 1971	4.7.4	
		Court & Motel District a Tract			McNabb, C. K.:		3. Magamathagaphinapathaghiri raghagai namara na mhainniamha an aireinniaga a c s aga
		of Land Being Lots 5, 6 & part of 7 of the Jewell Tract.			Motion-To DENY Resolution #137 (C. K. McNabb), petition to re-		3
		(DENIED)	<del></del> 99		zone. (Mr. C. K. McNabb-not		4
		February 17, 1971			being present at this time).	245	
		McNABB, MARTIN:			Upon the appearance of Mr. C. K McNabb,_Councilman_Wilson_made_	•	
		cultural District to Rural			a Motion to re-hear Resolution		
		Residential District a Tract of			#137 (C. K. McNabb).	-248-	Samuel (1997)
		Land-Being a-Part of the South- west Quarter of Section 4 & the			Resolution-Rezoning from Rural Residential District to Local	<u></u>	Seminaria de la principa de la principa de la principa de la principa de la principa de la principa de la principa de la principa de la principa de la principa de la principa de la principa de la principa de la principa de la principa de la principa de la principa de la principa de la principa de la principa de la principa de la principa de la principa de la principa de la principa de la principa de la principa de la principa de la principa de la principa de la principa de la principa de la principa de la principa de la principa de la principa de la principa de la principa de la principa de la principa del la principa de la principa de la principa de la principa de la principa de la principa de la principa de la principa de la principa de la principa de la principa de la principa de la principa de la principa de la principa de la principa de la principa de la principa de la principa de la principa de la principa de la principa de la principa de la principa de la principa de la principa de la principa de la principa de la principa de la principa de la principa de la principa de la principa de la principa de la principa de la principa de la principa de la principa del la principa de la principa de la principa de la principa de la principa de la principa del la principa de la principa de la principa de la principa de la principa de la principa de la principa de la principa de la principa del la principa del la principa del la principa del la principa del la principa del la principa del la principa del la principa del la principa del la principa del la principa del la principa del la principa del la principa del la principa del la principa del la principa del la principa del la principa del la principa del la principa del la principa del la principa del la principa del la principa del la principa del la principa del la principa del la principa del la principa del la principa del la principa del la principa del la principa del la principa del la principa del la principa del la principa del la principa del la princip
		SE Quarter of Section 5, Town-	·		Business-District-a-Tract-of-		
		ship_1_South,Range_2,_West_of_			Land Being a Part of Lot of the Jewell Tract.	248	
		the Basis Line, Ocoee District. March 3, 1971	114		Agreement-By Mr. McNabb_to_make	i i	
		MCDANIEL, MR. ALLIE O.:		<u> </u>	any changes necessary.	249	
		Motion-To delay action on Reso- lution #170 (Mr. Allie O.			McGHEE, J. I. and/or NEIL VANN:		
		McDaniel), for 60 days.	125		Motion=To_delay_any_action_on_ Petition #60 ( eil Vann and/or		
		March-17,-1971		<u> </u>	J. I. McGhee) until the next		· · · · · · · · · · · · · · · · · · ·
		McNABB, C. K.:  Motion-To delay any action on			meeting, which will be July 7, 1971.	247	·
	····	Resolution_to_Rezone_#137_(C				<u></u>	
		K. McNabb) for sixty (60) days	155		:		
		April 7, 1971  McNABB, MARTIN & TERRY WALL:					
		Resolution-Rezoning from Agri-					
		cultural-to Rural-Residential- District a tract of Land Being	· • • • • • • • • • • • • • • • • • • •	<b></b>			
	·	the East ½ of the SE Quarter					
		of_Section_3,_Range_3,_West,		<b> </b>			
		Fractional Township 5 North.  April 21, 1971	177				
		McKINNEY, MRS. T. J.:					
		Resolution-Authorizing County					
		Judge to Exercise Certain Options for Right-of-way on					
	<del></del>	East Brainerd Road.	186				
·,		May 5, 1971 McDANIEL, ALLIE O.:	o				
		Motion-To-continue-for-an-in-					
		definite time Resolution #170	Company of the Assessment of the State of the State of the State of the State of the State of the State of the State of the State of the State of the State of the State of the State of the State of the State of the State of the State of the State of the State of the State of the State of the State of the State of the State of the State of the State of the State of the State of the State of the State of the State of the State of the State of the State of the State of the State of the State of the State of the State of the State of the State of the State of the State of the State of the State of the State of the State of the State of the State of the State of the State of the State of the State of the State of the State of the State of the State of the State of the State of the State of the State of the State of the State of the State of the State of the State of the State of the State of the State of the State of the State of the State of the State of the State of the State of the State of the State of the State of the State of the State of the State of the State of the State of the State of the State of the State of the State of the State of the State of the State of the State of the State of the State of the State of the State of the State of the State of the State of the State of the State of the State of the State of the State of the State of the State of the State of the State of the State of the State of the State of the State of the State of the State of the State of the State of the State of the State of the State of the State of the State of the State of the State of the State of the State of the State of the State of the State of the State of the State of the State of the State of the State of the State of the State of the State of the State of the State of the State of the State of the State of the State of the State of the State of the State of the State of the State of the State of the State of the State of the State of the State of the State of the State of the State of the State of the State of th				
		(Mr. Allie O. McDaniel) to re- zone-a-tract-near-Harrison-Bay					
		Road from agrilcultural dis-	. —				
	C	trict to industrial district					<u>*                                    </u>
		for a sanitary landfill. (SAID MOTION DIED FOR THE LACK OF A					-
		SECOND.)	-207-	<u> </u>			i dannami ilitara anti-matala direpatriativa e de AM - Matala Milata - Raya
	·	Motion-To rezone a tract near	·				
		Harrison Bay Road from agri	t				
		cultural-to-industrial-distric for a sanitary landfill. (SAID-MOTION-DIED-FOR-THE-LACK					
27	er e	OF A SECOND).	207				5
· · · · · · ·		<u> </u>	· <del></del>	1		I	

					·		
		October 7, 1970					
		NEWMAN GREEN LANE:				-	
		Resolution-To-Declare-Newman Green Lane A District Road.					
		October 21, 1970	2				
		NOBLES, W. R TRUSTEE:					
		Report for September, 1970.  November 18, 1970	25				
	c <del></del>	NOBLES, W. R TRUSTEE:					
	· <del></del> -	Report for October, 1970.  January 20, 1971	59				
, a obs. (*-austropation).)	· •	NOBLES, W. R TRUSTEE:					
		Report for December, 1970.  February-3,-1971	107-C				
***************************************		NILE ROAD:					
		Resolution-To Declare Clipper Drive, St. Lawrence-Road, Elbe	ــــــــــــــــــــــــــــــــــــــ				
		Drive, Nile Road & Danube Drive District-Roads.					
	: <del></del>	February 17, 1971	-112				
	·	NANCE, JESSIE, JR.:					·
	·	Resolution-Rezoning from Agri- cultural District to Rural					
<del></del> -		Residential District a Tract of	Ē				
		Land Being a Part of Lot 66, Chattanooga Garden Farms Sub-					
		division. This Tract is Locate 125' W. of Fairoaks Ave.					
		Fronts 300' on the N. Line of W. Crabtree Rd. & Extends					
	· · · · · · · · · · · · · · · · · · ·	Northeastwardly Between Paralle	 				
,		Lines for 400'. NOBLES, W. R TRUSTEE:	116				
, e <del>1000</del> - \- <del>-100</del>		Report for January, 1971.	120-	-1			- Naganatanda da a sa antana da alaguna aganasa a aganasa aganasa aganasa a
		March 3, 1971 -NELSON, W. O. & SAM KEESE:					
		Motion-To delay action on Reso			·		
		lution to Rezone #173 (Mr. Sam Keese & Mr. W. O. Nelson) unti					
		the State can be heard from co					
	,	cerning R/W for a road.	125				
		NOBLES, W. R TRUSTEE:					:
	: Start	Report for March, 1971.	201				
		NOBLES, W. R TRUSTEE:					
		Report for April, 1971.	225				
1	ia i <del>an</del> akinas	August 4, 1971 NORRIS, PERRY GLENWOOD, SR., & LEN	A B.:			<del></del>	
1- <b>=</b> e - <b>400</b> e 1 €		Resolution-Authority-to-Accept					
		Offer of Perry Glenwood Norris Sr., and wife, Lean B. Norris					
:		to-purchase-Part-of-Lot-23,					
**************************************	: <del></del> :	Loomis Tr., Ward 20, Reeves  Tax #54-2-8 & more particular-					
4		ly Described in Resolution.	294				
		NOBLES, W. RTRUSTEE:  Report for June, 1971	-309=A				
		Report for November, 1970	309 <b>-</b> c				
		Report for February, 1970	309-E				
		August 18, 1971  NUCLEAR PLANT HIGHWAY ADJUSTEMNTS:					
		RESOLUTION-Adopting Agreement					~
		with-Tenn. Valley-Authority— Relating to Highway Adjustment	s				
		In, Around, and Near the Se-	313_				,
		quoyah Nuclear Plant September 1, 1971	313				
		NORTH HILL LAND COMPANY:  Motion-To defer any action on					
		Resolution #95 (North Hill Land	<del></del>				
		Company) for 30 days, which will be the meeting on Oct. 1, 1971.				<u> </u>	
·		(No one being present to represent					STEERING CONTRACTOR OF THE STEERING CONTRACTOR OF THE STEERING CONTRACTOR OF THE STEERING CONTRACTOR OF THE STEERING CONTRACTOR OF THE STEERING CONTRACTOR OF THE STEERING CONTRACTOR OF THE STEERING CONTRACTOR OF THE STEERING CONTRACTOR OF THE STEERING CONTRACTOR OF THE STEERING CONTRACTOR OF THE STEERING CONTRACTOR OF THE STEERING CONTRACTOR OF THE STEERING CONTRACTOR OF THE STEERING CONTRACTOR OF THE STEERING CONTRACTOR OF THE STEERING CONTRACTOR OF THE STEERING CONTRACTOR OF THE STEERING CONTRACTOR OF THE STEERING CONTRACTOR OF THE STEERING CONTRACTOR OF THE STEERING CONTRACTOR OF THE STEERING CONTRACTOR OF THE STEERING CONTRACTOR OF THE STEERING CONTRACTOR OF THE STEERING CONTRACTOR OF THE STEERING CONTRACTOR OF THE STEERING CONTRACTOR OF THE STEERING CONTRACTOR OF THE STEERING CONTRACTOR OF THE STEERING CONTRACTOR OF THE STEERING CONTRACTOR OF THE STEERING CONTRACTOR OF THE STEERING CONTRACTOR OF THE STEERING CONTRACTOR OF THE STEERING CONTRACTOR OF THE STEERING CONTRACTOR OF THE STEERING CONTRACTOR OF THE STEERING CONTRACTOR OF THE STEERING CONTRACTOR OF THE STEERING CONTRACTOR OF THE STEERING CONTRACTOR OF THE STEERING CONTRACTOR OF THE STEERING CONTRACTOR OF THE STEERING CONTRACTOR OF THE STEERING CONTRACTOR OF THE STEERING CONTRACTOR OF THE STEERING CONTRACTOR OF THE STEERING CONTRACTOR OF THE STEERING CONTRACTOR OF THE STEERING CONTRACTOR OF THE STEERING CONTRACTOR OF THE STEERING CONTRACTOR OF THE STEERING CONTRACTOR OF THE STEERING CONTRACTOR OF THE STEERING CONTRACTOR OF THE STEERING CONTRACTOR OF THE STEERING CONTRACTOR OF THE STEERING CONTRACTOR OF THE STEERING CONTRACTOR OF THE STEERING CONTRACTOR OF THE STEERING CONTRACTOR OF THE STEERING CONTRACTOR OF THE STEERING CONTRACTOR OF THE STEERING CONTRACTOR OF THE STEERING CONTRACTOR OF THE STEERING CONTRACTOR OF THE STEERING CONTRACTOR OF THE STEERING CONTRACTOR OF THE STEERING CONTRACTOR OF THE STEERING CONTRACTOR OF THE STEERING CONTRACTOR OF THE STEERING CONTRACTOR OF THE STEERING CONTRACTOR OF THE STEERING CONTRACTOR OF THE STEERING CONTRACTOR O
		said Land_Company.)  NEWELL ELECTED VICE-CHAIRMAN OF	320_	ļ			
		COUNCIL:				<del> </del> -	
		Motion-That Councilman Newell be elected to serve as Vice-					
		chairman-of-the-County-Council				<u> </u>	
		for the term of one (1) year,	330				
		effective September 1, 1971Sept15,-1971-(2:00-P.M.)	1				
		NOBLES, W. RTRUSTEE:  Report for July, 1971.	387-				
		Report For August, 1971.	389_				
							1
					-		54
1:	<del></del>		1	(I			II

					,		. •
		October 7, 1970	•				
		OCTOBER 7, 1970  OOLTEWAH-STORING EXPLOSIVES:			April 7, 1971 (Con't.) OBSOLETE EQUIPMENT SALE:		
		Motion-To defer until the first			Resolution-Accepting the Bid of		
		meeting in November, which will be-Nov4, any-action-on-an-			Ralph Miller & Bennie Wicks for the Sale-of-Obsolete-Equipment-		
		appearl from the Planning Com-			Located at the White Oak Shop		
		mission for a conditional per-	· · · · · · · · · · · · · · · · · · ·		in the Amount of \$834.00. April 21, 1971	179	
		mit_to_move_and_store_explosives at Ooltewah, Tenn.	1		OPTIONS FOR RIGHT-OF-WAY (EAST		-
<u> </u>		OLMSTEDS SUB. OF MINDEL PARK:			-BRAINERD-ROAD):-		
-		Resolution-Authority to Accept	<del></del> -		Resolution-Authorizing County  Judge to Exercise Certain Optio		3 <del></del>
		Offer of Clyde W. Thompson & wife, Pearl-Thompson-to-Purchas	A		for_Right=of=way_on_East		
		Lot 2, Bl. 2, Olmsteds Sub. of			Brainerd Road.	186	
		Mindel Park, Reeves Tax #117-9-			(Mrs. Matie W. Wilson (Mrs. T. J. McKinney		
***					(Mr. R. L. Wilson & wife		- marketing and specific and administration of the same and administration of the same and administration of the same and administration of the same and administration of the same and administration of the same and administration of the same and administration of the same and administration of the same and administration of the same and administration of the same and administration of the same and administration of the same and administration of the same and administration of the same and administration of the same and administration of the same and administration of the same and administration of the same and administration of the same and administration of the same and administration of the same and administration of the same and administration of the same and administration of the same and administration of the same and administration of the same and administration of the same and administration of the same and administration of the same and administration of the same and administration of the same and administration of the same and administration of the same and administration of the same and administration of the same and administration of the same and administration of the same and administration of the same and administration of the same and administration of the same and administration of the same and administration of the same and administration of the same and administration of the same and administration of the same and administration of the same and administration of the same and administration of the same and administration of the same and administration of the same and administration of the same and administration of the same and administration of the same and administration of the same and administration of the same and administration of the same and administration of the same and administration of the same and administration of the same and administration of the same and administration of the same and administration of the same and administration of the same administration of the same administra
*	<del></del>	Hamilton County, Tenn. in the			August 4, 1971		
		Amount_of_\$358.00 November 4, 1970	15		OAKVIEW SUBDIVISION:  Resolution-Authority to Accept		
		OOLTEWAH-ATLAS CHEMICAL PERMIT:	·		Offer of <u>Jeffrie Deramus &amp; wife</u>	,	
		Motion-To deny the petition of Atlas-Chemical Industries for			Margaret Deramus to Purchase		
		Conditional Permit to construct			Oakview Subdivision, Reeves		
		and operate a mixing and pack-	,		Lot-\$70 of-5,-Bl1,-Ward-19,- Oakview Subdivision, Reeves Tax #157-2-6, as shown-in-Plat Bk. 5, P. 69, in the Register' Office of Hamilton County,	s	
		<pre>aging-plant-(mixture-of-ammon- ium nitrate and diesel fuel oil</pre>			Tennessee, in the Amount of		
		a low grade explosive) on their		<b> </b>	\$100.00.	-293-	
		property in Ooltewah.	30		OLMSTEAD'S SUB. OF MINDEL PARK:  Resolution-Authority to Accept		
		January 20, 1971 -OMNIBUS-CRIME-CONTROL-&-SAFE-STREET	s		Offer-of-Clyde-WThompson-&-		
		ACT OF 1968:			wife, Pearl Thompson to Purchas		
		Resolution-A Resolution Author- izing the County Judge of Ham-	,		of Mindel Park, Ward 11, Bl. 2,		
		ilton County to Make Application	n		Reeves Tax #117-9-20, 21-19, as		
		for_Funds_for-Planning & the Construction of a County Jail t			shown-in-Plat-Bk-6, P-7, in-		
		the Tennessee Law Enforcement	.0		the Register's Office of Hamil- ton County, Tenn. in the amount		
		Planning Commission, & the Law			of \$812.85.	297	
		Enforcement Assistance Administration, Under the Omnibus	-		Resolution-Authority to Accept Offer-of-DrJP. Hoover-to	-	CONTRACTOR CONTRACTOR CONTRACTOR
		Crime Control & Safe Streets			Purchase Lots 8,9,10, Block 11,		
		Act of 1968; as Amended. March 3, 1971	105		Ward 11, Olmstead Subdivision of Mindel Park, Reeves_Tax_#117-22		
	۷.۰	COLTEWAH HIGH SCHOOL PLASTER REPAIR			10, as shown in Plat Bk. 6, P. 7		
		Resolution-Accepting Bid of E.			in the Register's Office of		Carlo Carlos Carlos Carlos Carlos Carlos Carlos Carlos Carlos Carlos Carlos Carlos Carlos Carlos Carlos Carlos Carlos Carlos Carlos Carlos Carlos Carlos Carlos Carlos Carlos Carlos Carlos Carlos Carlos Carlos Carlos Carlos Carlos Carlos Carlos Carlos Carlos Carlos Carlos Carlos Carlos Carlos Carlos Carlos Carlos Carlos Carlos Carlos Carlos Carlos Carlos Carlos Carlos Carlos Carlos Carlos Carlos Carlos Carlos Carlos Carlos Carlos Carlos Carlos Carlos Carlos Carlos Carlos Carlos Carlos Carlos Carlos Carlos Carlos Carlos Carlos Carlos Carlos Carlos Carlos Carlos Carlos Carlos Carlos Carlos Carlos Carlos Carlos Carlos Carlos Carlos Carlos Carlos Carlos Carlos Carlos Carlos Carlos Carlos Carlos Carlos Carlos Carlos Carlos Carlos Carlos Carlos Carlos Carlos Carlos Carlos Carlos Carlos Carlos Carlos Carlos Carlos Carlos Carlos Carlos Carlos Carlos Carlos Carlos Carlos Carlos Carlos Carlos Carlos Carlos Carlos Carlos Carlos Carlos Carlos Carlos Carlos Carlos Carlos Carlos Carlos Carlos Carlos Carlos Carlos Carlos Carlos Carlos Carlos Carlos Carlos Carlos Carlos Carlos Carlos Carlos Carlos Carlos Carlos Carlos Carlos Carlos Carlos Carlos Carlos Carlos Carlos Carlos Carlos Carlos Carlos Carlos Carlos Carlos Carlos Carlos Carlos Carlos Carlos Carlos Carlos Carlos Carlos Carlos Carlos Carlos Carlos Carlos Carlos Carlos Carlos Carlos Carlos Carlos Carlos Carlos Carlos Carlos Carlos Carlos Carlos Carlos Carlos Carlos Carlos Carlos Carlos Carlos Carlos Carlos Carlos Carlos Carlos Carlos Carlos Carlos Carlos Carlos Carlos Carlos Carlos Carlos Carlos Carlos Carlos Carlos Carlos Carlos Carlos Carlos Carlos Carlos Carlos Carlos Carlos Carlos Carlos Carlos Carlos Carlos Carlos Carlos Carlos Carlos Carlos Carlos Carlos Carlos Carlos Carlos Carlos Carlos Carlos Carlos Carlos Carlos Carlos Carlos Carlos Carlos Carlos Carlos Carlos Carlos Carlos Carlos Carlos Carlos Carlos Carlos Carlos Carlos Carlos Carlos Carlos Carlos Carlos Carlos Carlos Carlos Carlos Carlos Carlos Carlos Carlos Carlos Carlos Carlos Carlos Carlos Carlos Carlos Car
		T. Schaerer to Furnish All of			Hamilton County, Tenn. in the 7 of \$311.00.	mount_	
		Labor & Material to Repair  Plaster at the Ooltewah High	133		Resolution-Authority to-Accept-		
		School in the Amount of \$527.40	)		Offer of Dr. J. P. Hoover to		
		OOLTEWAH-GEORGETOWN ROAD:			Purchase Lot 21, Bl. 7, Ward 11 Olmsteads Subdivision of Mindel	1 1	
		Motion-That the County Manager request that the Ooltewah-			Park, Reeves Tax #117-23-32,		
- publicanous oc.		Georgetown Road from Highway	·		as shown in Plat Bk. 6,P. 7, ir		
		#11-to-the-Mayhan-Gap-Road, &-		<b> </b>	the Register's Office of Hamil- ton County, Tenn. in the amount		
		the Champion Road from Highway #58 to the Booker T. Washington	<u> </u>		of-\$111.00.	-302	
: *****************		State_Park_be_improved_under	· <del></del>	<b> </b>	August 18, 1971 OLIVER, JOSEPH W.:		
		the Federal Secondary Road	- 134		Resolution-Rezoning from Agri-	.,	
		system. March 17, 1971	T04		cultural District to TouristCourt-&-Motel-District-a-Tract-		
	,	OAK PARK:			of Land Located on the South		
	(a <del></del>	Resolution-Authority to Accept Offer of Mrs. Aleen Hayes to			line of Sue Drive, some .2 Mile	1	
	( <del></del>	Purchase South ½ of Lot 3, Bl.			East of Green Shanty Road. (DENIED)	_312	Salara Company Company Company Company Company Company Company Company Company Company Company Company Company Company Company Company Company Company Company Company Company Company Company Company Company Company Company Company Company Company Company Company Company Company Company Company Company Company Company Company Company Company Company Company Company Company Company Company Company Company Company Company Company Company Company Company Company Company Company Company Company Company Company Company Company Company Company Company Company Company Company Company Company Company Company Company Company Company Company Company Company Company Company Company Company Company Company Company Company Company Company Company Company Company Company Company Company Company Company Company Company Company Company Company Company Company Company Company Company Company Company Company Company Company Company Company Company Company Company Company Company Company Company Company Company Company Company Company Company Company Company Company Company Company Company Company Company Company Company Company Company Company Company Company Company Company Company Company Company Company Company Company Company Company Company Company Company Company Company Company Company Company Company Company Company Company Company Company Company Company Company Company Company Company Company Company Company Company Company Company Company Company Company Company Company Company Company Company Company Company Company Company Company Company Company Company Company Company Company Company Company Company Company Company Company Company Company Company Company Company Company Company Company Company Company Company Company Company Company Company Company Company Company Company Company Company Company Company Company Company Company Company Company Company Company Company Company Company Company Company Company Company Company Company Company Company Company Company Company Company Company Company Company Company Company
		l, Oak_Park, as_shown_in_Plat_	·		O'NEAL AND COMPANY:		
		Bk. 9, P. 19 in the Register's Office of Hamilton County,			Resolution-Accepting the Bid of Ben O'Neal & Company for	<b> </b>	
		Tennessee in the Amount of		<b> </b>	Heating-Equipment-in-the-Amoun	<b> </b>	
		\$375.00.	159		of \$2,651.04.	316	
		OATH (TOM PRESTWOOD):Copy_of_Oath	-162				
		April 7, 1971	-102			·	
		-OSBORNE, FRED J.:				1	
		Resolution-Rezoning from Agri- cultural District to Urban					
		Residential_District-a-Tract		-		-	
		of Land Being the NW 91' of Lots 3,4,5, & All of Lots 26 &	174				
		27 of Chattanooga Garden Farms					
		OWNBEY SHEET METAL COMPANY:					
	,	Resolution-Accepting-Bid-of Ownbey Sheet Metal Co. for two					
	e manifestation and a sufficient of	Air Conditioners to be install		-			
		in the Amount of \$5675.00.				<del> </del>	
		One 5-Ton Unit for Mrs. Hixsor Office in the amount of \$2275.					
		and One 75 -Ton Unit for Mr.					
		Nobles's Office, in the amount of \$3400.00.	_174				5*
	<del></del>			li		1	II .

					•		
		October 7, 1970			November 18, 1970 (Con't.)		
		POLLUTION AMENDMENT:			PICKETT, AMY & MRS. LENA PICKETT BEN	NETT:	
		Resolution=A-Resolution_to_Amen	d		Resolution-Authority to Accept		
		A Regulation Entitled: "A Regu-			Offer of Amy L. Pickett, Single,		
	,	lation for Air Conservation and	S		&-MrsLena-Pickett-Bennett, Married, to Purchase Lot 83,		
		the Prevention: Abatement and Control of Air Pollution:			Ward 13, Lee Allen Subdivision,		` ` ` ` ` ` ` ` ` ` ` ` ` ` ` ` ` ` ` `
	· <del>··········</del> ··	Creating-an-Air-Pollution-Con-			as_shown_in_Plat_Bk,_P	ļ.,	
		trol Authority and Prescribing			in the Register's Office of		
		its Powers and Duties; And Es-			Hamilton County, Tenn. in the		
		tablishing_Standards,_Rules_and			Amount of \$627.72.  December 16, 1970	52	
		Regulations for the Abatement And Control of Air Pollution		·	PROJECTION-OF-BUILDING-NEEDS-FOR-SCH	OOLS:-	
		And providing Penalties for			School Board Presented a Project	1	
		Violations Thereof."	1		of Building Needs for Hamilton		
		POLICE & DEPUTY SHERIFF STANDARDS			County_Schools_in_the_Amount_of_		
	·	APPROVED:			\$8,054,000.00. (Projection not for copy, but filed with Minutes	81	***************************************
		Resolution-Standards for Select			for copy, but liled with Minutes for this meeting).		
		and-Training-of-Police-Officers Deputy Sheriffs in Accordance	-and-		January 6, 1971		
	: <del></del> :	with Chapter 575, Public Acts			PITNERS - ADDITION:		
	s	of_1970	1		Resolution-Rezoning from Agri-		
		PLOTT, C. C., CHARLES FRIDDELL & ANDY HOUSER:			cultural District to General		
		Resolution-Authority to Accept		e	Business-District-a-Tract-of		
		Offer-of-Charles-Fridell, CC.			Land Being Lots 25 & 26 of Pitners' Addition to East	99	
		Plott, Andy Houser, Trustees of			Brainerd. (DENIED)		
		Calvary Baptist Church to Pur-			PARK SUPERINTENDENT DISCHARGED:Motion-To_discharge_the_Hamilto		
		chase_Lot_11,_Ward_17,_Manning_ Sub., Reeves Tax #38-27-5, as			County Park Superintendent, Mr.		
	<del></del>	shown in Plat Bk. 1, P. 11, in	·		Hardie Stulce.	-101-	
		the Register's Office of Hamil-			February 17, 1971		
		ton County, Tenn., in the			PARK SUPERINTENDENT (HAMILTON COUNT	Y):	
*************	iga kindaanista	Amount of \$403.95. November 4, 1970	16		— Motion=To-employ-MrErnest-	<u> </u>	
	er nemerkaanse	PITNER'S-ADDITION-TO-EAST-BRAINERD:	·		Barker as Supt. of the Hamilton County Park. Mr. Jim Booker was		
		Resolution-Rezoning from Rural	i		nominated as Supt. of the Ham-		
	control of the control of	Residential District to General	•		ilton County Park. On a Roll		
		Business_District-A-Tract-of-			Call-vote- <u>Mr. Jim-Booker</u> was		
		Land Being Lot 5 of Pitner's  Addition to East.Brainerd.		and the same of the same of the same of the same of the same of the same of the same of the same of the same of the same of the same of the same of the same of the same of the same of the same of the same of the same of the same of the same of the same of the same of the same of the same of the same of the same of the same of the same of the same of the same of the same of the same of the same of the same of the same of the same of the same of the same of the same of the same of the same of the same of the same of the same of the same of the same of the same of the same of the same of the same of the same of the same of the same of the same of the same of the same of the same of the same of the same of the same of the same of the same of the same of the same of the same of the same of the same of the same of the same of the same of the same of the same of the same of the same of the same of the same of the same of the same of the same of the same of the same of the same of the same of the same of the same of the same of the same of the same of the same of the same of the same of the same of the same of the same of the same of the same of the same of the same of the same of the same of the same of the same of the same of the same of the same of the same of the same of the same of the same of the same of the same of the same of the same of the same of the same of the same of the same of the same of the same of the same of the same of the same of the same of the same of the same of the same of the same of the same of the same of the same of the same of the same of the same of the same of the same of the same of the same of the same of the same of the same of the same of the same of the same of the same of the same of the same of the same of the same of the same of the same of the same of the same of the same of the same of the same of the same of the same of the same of the same of the same of the same of the same of the same of the same of the same of the same of the same of the same of the same of the same of th	elected as the Supt. of the		communication and the communication and the communication and the communication and the communication and the communication and the communication and the communication and the communication and the communication and the communication and the communication and the communication and the communication and the communication and the communication and the communication and the communication and the communication and the communication and the communication and the communication and the communication and the communication and the communication and the communication and the communication and the communication and the communication and the communication and the communication and the communication and the communication and the communication and the communication and the communication and the communication and the communication and the communication and the communication and the communication and the communication and the communication and the communication and the communication and the communication and the communication and the communication and the communication and the communication and the communication and the communication and the communication and the communication and the communication and the communication and the communication and the communication and the communication and the communication and the communication and the communication and the communication and the communication and the communication and the communication and the communication and the communication and the communication and the communication and the communication and the communication and the communication and the communication and the communication and the communication and the communication and the communication and the communication and the communication and the communication and the communication and the communication and the communication and the communication and the communication and the communication and the communication and the communication and the communication and the communication and the communication and the communication and the
		PLANNING COMMISSION ("ROCK FESTIVAL	30		Hamilton County Park to serveat the present salary desig		
		Resolution- Proposal to Regu-	µ∂ <i>−)</i> :		nated for this particular post	118	
		late the Holding of "Rock			nated for this particular post.  March 3, 1971	110	
		Festivals" And to Refer Same			PRESTWOOD, TOM:  Motion-That Mr. Tom Prestwood		
		To The Chattanooga-Hamilton			be elected as a member of the	ļ	
	1: -	County-Planning-Commission	22		Hamilton County Beer Board,		
		for Study and Recommendation. PARKER, BILL:	33		filling-the-post-formerly-occu-	<u> </u>	
		Resolution-To-Abandon-A-Drain-			pied by Chief Ray Evatt, and		
		age Easement Between Two Lots.	34		that Judge Frost write the		
		PURSLEY HEIRS ADDITION:			deceased's_wife_a_letter_of appreciation for the service		
		Resolution-Authority-to-Accept	·		rendered on this Board.	-133	
		Offer of Allen R. Medlin to			March 17, 1971		
		Purchase Lots 11 & 12, Ward 13	,		PROCLAMATION OF NATIONAL DEMOLAY WE	EK:	
		Pursley Heirs Addition, as			A-Proclamation-Declaring_the	<u> </u>	
	· <del></del>	shown in Plat Bk. 7, P. 13, in the Register's Office of Ham-			Week of March 15-21 as Nationa Demolay Week in Chattanooga wa	1	
		ilton County, Tenn. in the			issued by Judge Chester L.	Γ	
•		Amount of \$200.00.	37		Frost.	155	
	· <del></del> -	-PRICE, JOE-E. JR.,:			Parker-Warren-Chrysler-PLYMOUTH-CO:		
	and branch and	Resolution-Authority to Accept			Resolution-Accepting Bid of		
		Offer of Joe E. Price, Jr. to Purchase Lots 10 & 11, Geo. W.			Parker-Warren Chrysler-PlymoutIncfor_2_Police_Cars_for_the	1 -	[
		Chamlee Sub. Reeves #3267-2-	· <del></del>		Sheriff's Department in the		
		12 & Reeves #3267-2-13, etc.	<del>38</del>		Amount of \$5,685.18.	160-	
		November, 18, 1970			PARK (ROADSIDE) AT RYALL SPRINGS:		
		PRICE ADDITION:			Motion-Authorizing the County	]	
		Resolution-Authority to Accept			Manager_and_County_Engineer_tore		
		Offer of John W. Cotten & wife Edna H. Cotten to Purchase	<b>'</b>		at Ryall Springs as a place	<u> </u>	
		Lots-7-&-8,-B14,-Ward-11,			for picnic tables and recreati	on	32440474
		Price Addition #2, as shown in			area.	161	
		Plat Bk. 22, P. 2, in the Reg-	1		PRESTWOOD, TOM-(OATH):	162	
		ister's Office of Hamilton			Copy of Oath. April 7, 1971	102	
		County, Tenn. in the Amount of	51		PROCTOR,_RAYMOND_(RESIGNATION):		
		PICKENS ADDITION:			Motion-To accept the resigna-		
		Resolution-Authority to Accept	<b>E</b>		tions-of-County-Manager-Ray-		
? ;	·				mond L. Proctor and County	<u> </u>	
		Wife, Charlotte Riley to Pur-	li I		Maintenance Supervisor Stewar  MCrowe-effective-April-207		
		chase Lots 86 to 89, Ward 14,	1		1971.	173	
		Pickens Subdivision as shown Plat Bk. 2, P. 1, in the Reg-	1		POWER EQUIPMENT COMPANY:	1	
		ister's-Office-of-Hamilton-Co	1	<b></b>	Motion-to delay for 30 days any action on the Bid of Power		
		Tenn. in the Amount of \$327.9			Equipment_company_for_Highway_		.a
					Equipment.	180	5.
			<u> </u>			<b> </b>	<b>1</b>
To appear ( and )						<u> </u>	

December 1s, 1970  COLREGIANT Aginoms Collewship  Resolution-lutchity-foid-the- december time-lutchity-foid-the- date as They Reits After the Amenation of Sec. 3, 1970, to boundaries of quick a foid-township  Resolution-lutchity-foid-the- december time-lutchity-foid-the- december time-lutchity-foid-the- december time-lutchity-foid-the- december time-lutchity-foid-the- precipital township time-lutchity-foid-the- precipital township time-lutchity-foid-the- precipital township time-lutchity-foid-the- precipital township time-lutchity-foid-the- precipital township time-lutchity-foid-the- december time-lutchity-foid-the- december time-lutchity-foid-the- stream of self-december time- time-lutchity-foid-the- december time-lutchity-foid-the- december time-lutchity-foid-the- december time-lutchity-foid-the- december time-lutchity-foid-the- december time-lutchity-foid-the- december time-lutchity-foid-the- december time-lutchity-foid-the- december time-lutchity-foid-the- december time-lutchity-foid-the- december time-lutchity-foid-the- december time-lutchity-foid-the- december time-lutchity-foid-the- december time-lutchity-foid-the- december time-lutchity-foid-the- december time-lutchity-foid-the- december time-lutchity-foid-the- december time-lutchity-foid-the- december time-lutchity-foid-the- december time-lutchity-foid-the- december time-lutchity-foid-the- december time-lutchity-foid-the- december time-lutchity-foid-the- december time-lutchity-foid-the- december time-lutchity-foid-the- december time-lutchity-foid-the- december time-lutchity-foid-the- december time-lutchity-foid-the- december time-lutchity-foid-the- december time-lutchity-foid-the- december time-lutchity-foid-the- december time-l							Ì	
ODS. DECEMBER. P. SECOND COLUMN PROBLEM PROBLEMS AND AND ADDRESS AND ADDRESS AND ADDRESS AND ADDRESS AND ADDRESS AND ADDRESS AND ADDRESS AND ADDRESS AND ADDRESS AND ADDRESS AND ADDRESS AND ADDRESS AND ADDRESS AND ADDRESS AND ADDRESS AND ADDRESS AND ADDRESS AND ADDRESS AND ADDRESS AND ADDRESS AND ADDRESS AND ADDRESS AND ADDRESS AND ADDRESS AND ADDRESS AND ADDRESS AND ADDRESS AND ADDRESS AND ADDRESS AND ADDRESS AND ADDRESS AND ADDRESS AND ADDRESS AND ADDRESS AND ADDRESS AND ADDRESS AND ADDRESS AND ADDRESS AND ADDRESS AND ADDRESS AND ADDRESS AND ADDRESS AND ADDRESS AND ADDRESS AND ADDRESS AND ADDRESS AND ADDRESS AND ADDRESS AND ADDRESS AND ADDRESS AND ADDRESS AND ADDRESS AND ADDRESS AND ADDRESS AND ADDRESS AND ADDRESS AND ADDRESS AND ADDRESS AND ADDRESS AND ADDRESS AND ADDRESS AND ADDRESS AND ADDRESS AND ADDRESS AND ADDRESS AND ADDRESS AND ADDRESS AND ADDRESS AND ADDRESS AND ADDRESS AND ADDRESS AND ADDRESS AND ADDRESS AND ADDRESS AND ADDRESS AND ADDRESS AND ADDRESS AND ADDRESS AND ADDRESS AND ADDRESS AND ADDRESS AND ADDRESS AND ADDRESS AND ADDRESS AND ADDRESS AND ADDRESS AND ADDRESS AND ADDRESS AND ADDRESS AND ADDRESS AND ADDRESS AND ADDRESS AND ADDRESS AND ADDRESS AND ADDRESS AND ADDRESS AND ADDRESS AND ADDRESS AND ADDRESS AND ADDRESS AND ADDRESS AND ADDRESS AND ADDRESS AND ADDRESS AND ADDRESS AND ADDRESS AND ADDRESS AND ADDRESS AND ADDRESS AND ADDRESS AND ADDRESS AND ADDRESS AND ADDRESS AND ADDRESS AND ADDRESS AND ADDRESS AND ADDRESS AND ADDRESS AND ADDRESS AND ADDRESS AND ADDRESS AND ADDRESS AND ADDRESS AND ADDRESS AND ADDRESS AND ADDRESS AND ADDRESS AND ADDRESS AND ADDRESS AND ADDRESS AND ADDRESS AND ADDRESS AND ADDRESS AND ADDRESS AND ADDRESS AND ADDRESS AND ADDRESS AND ADDRESS AND ADDRESS AND ADDRESS AND ADDRESS AND ADDRESS AND ADDRESS AND ADDRESS AND ADDRESS AND ADDRESS AND ADDRESS AND ADDRESS AND ADDRESS AND ADDRESS AND ADDRESS AND ADDRESS AND ADDRESS AND ADDRESS AND ADDRESS AND ADDRESS AND ADDRESS AND ADDRESS AND ADDRESS AND ADDRESS AND ADDRESS AND ADDRESS AND ADDRESS AND ADDRESS AND ADDRESS AND ADDRESS A			PRECINCT BOUNDARIES			,		
Henclatica "anthonic", for the Hamilton County Braciston County Braciston County Braciston County Braciston Foundation of Data 1, 1970; to be Co-Retansive with the Houndaries of the "tity of Cottled" County of County of County of County of County of County of County of County of County of County of County of County of County of County of County of County of County of County of County of County of County of County of County of County of County of County of County of County of County of County of County of County of County of County of County of County of County of County of County of County of County of County of County of County of County of County of County of County of County of County of County of County of County of County of County of County of County of County of County of County of County of County of County of County of County of County of County of County of County of County of County of County of County of County of County of County of County of County of County of County of County of County of County of County of County of County of County of County of County of County of County of County of County of County of County of County of County of County of County of County of County of County of County of County of County of County of County of County of County of County of County of County of County of County of County of County of County of County of County of County of County of County of County of County of County of County of County of County of County of County of County of County of County of County of County of County of County of County of County of County of County of County of County of County of County of County of County of County of County of County of County of County of County of County of County of County of County of County of County of County of County of County of County of County of County of County of County of County of County of County of County of County of County of County of County of County of County of County of County of County of County of County of County of County of County			December 16, 1970					
### Wantion County Microsity of College			COLLEGEDALE: Apison: Ooltewah:			,		
Decincy Lourings the Tailsting   Parcials Lourings the College   Internation of the City of College   Internation of the City of College   Internation of the City of College   Internation of the City of College   Internation of the City of College   Internation of the City of College   Internation of the City of College   Internation of City of City of City of City of City of City of City of City of City of City of City of City of City of City of City of City of City of City of City of City of City of City of City of City of City of City of City of City of City of City of City of City of City of City of City of City of City of City of City of City of City of City of City of City of City of City of City of City of City of City of City of City of City of City of City of City of City of City of City of City of City of City of City of City of City of City of City of City of City of City of City of City of City of City of City of City of City of City of City of City of City of City of City of City of City of City of City of City of City of City of City of City of City of City of City of City of City of City of City of City of City of City of City of City of City of City of City of City of City of City of City of City of City of City of City of City of City of City of City of City of City of City of City of City of City of City of City of City of City of City of City of City of City of City of City of City of City of City of City of City of City of City of City of City of City of City of City of City of City of City of City of City of City of City of City of City of City of City of City of City of City of City of City of City of City of City of City of City of City of City of City of City of City of City of City of City of City of City of City of City of City of City of City of City of City of City of City of City of City of City of City of City of City of City of City of City of City of City of City of City of City of City of City of City of City of City of City of City of City of City of City of City of City of Cit								
to be Co-Extensive with the boundaries of the City of College Boundaries of the City of College Boundaries of Aprices (College Boundaries of College Boun			mission to Change the Existing				· · · · · · · · · · · · · · · · · · ·	
dale as They Exist Affect the Ammaration of Des. 3, 1970, to Chastes the Author President Chastes the Author President Mader Scotchard by Tyre Chapsing Def. the. Collegedale Fracing Boundaries, to Designate said the Nap with the County Court Clerk Purpusant to 10, C.A. 2-701 and-to-Neep-Said-Map-as-Certic Clerk In 12 Possession, and to Amend the Official Ang. of the Frechot Doundaries as Provided Concern with the Chapter Node in this Resolution.  [MAN-ONE-PRESIDENT NODE [MAN-ONE-PRESIDENT NODE [MAN-ONE-PRESIDENT NODE [MAN-ONE-PRESIDENT NODE [MAN-ONE-PRESIDENT NODE [MAN-ONE-PRESIDENT NODE [MAN-ONE-PRESIDENT NODE [MAN-ONE-PRESIDENT NODE [MAN-ONE-PRESIDENT NODE [MAN-ONE-PRESIDENT NODE [MAN-ONE-PRESIDENT NODE [MAN-ONE-PRESIDENT NODE [MAN-ONE-PRESIDENT NODE [MAN-ONE-PRESIDENT NODE [MAN-ONE-PRESIDENT NODE [MAN-ONE-PRESIDENT NODE [MAN-ONE-PRESIDENT NODE [MAN-ONE-PRESIDENT NODE [MAN-ONE-PRESIDENT NODE [MAN-ONE-PRESIDENT NODE [MAN-ONE-PRESIDENT NODE [MAN-ONE-PRESIDENT NODE [MAN-ONE-PRESIDENT NODE [MAN-ONE-PRESIDENT NODE [MAN-ONE-PRESIDENT NODE [MAN-ONE-PRESIDENT NODE [MAN-ONE-PRESIDENT NODE [MAN-ONE-PRESIDENT NODE [MAN-ONE-PRESIDENT NODE [MAN-ONE-PRESIDENT NODE [MAN-ONE-PRESIDENT NODE [MAN-ONE-PRESIDENT NODE [MAN-ONE-PRESIDENT NODE [MAN-ONE-PRESIDENT NODE [MAN-ONE-PRESIDENT NODE [MAN-ONE-PRESIDENT NODE [MAN-ONE-PRESIDENT NODE [MAN-ONE-PRESIDENT NODE [MAN-ONE-PRESIDENT NODE [MAN-ONE-PRESIDENT NODE [MAN-ONE-PRESIDENT NODE [MAN-ONE-PRESIDENT NODE [MAN-ONE-PRESIDENT NODE [MAN-ONE-PRESIDENT NODE [MAN-ONE-PRESIDENT NODE [MAN-ONE-PRESIDENT NODE [MAN-ONE-PRESIDENT NODE [MAN-ONE-PRESIDENT NODE [MAN-ONE-PRESIDENT NODE [MAN-ONE-PRESIDENT NODE [MAN-ONE-PRESIDENT NODE [MAN-ONE-PRESIDENT NODE [MAN-ONE-PRESIDENT NODE [MAN-ONE-PRESIDENT NODE [MAN-ONE-PRESIDENT NODE [MAN-ONE-PRESIDENT NODE [MAN-ONE-PRESIDENT NODE [MAN-ONE-PRESIDENT NODE [MAN-ONE-PRESIDENT NODE [MAN-ONE-PRESIDENT NODE [MAN-ONE-PRESIDENT NODE [MAN-ONE-PRESIDENT NODE [MAN-ONE-PRESIDENT NODE [MAN-ONE-PRESIDENT NODE [MAN-ONE-PRESIDENT NODE [MAN-ONE-PRESIDENT NODE [MAN-ONE-PR				le				
Amnowation of Bec. 3, 1970, to Charge the bat tellor, Perceint Charge the State Intelligence Charge the State Intelligence of the Chilegedale, Present Boundaries, To Designate said Soundaries, To Generation and to Keep, Said Rep. as. Certit. Clark Fursuant to T.C.A. 2-701 and-to-Keep-Said-Rep. as. Certit. Clark Fursuant to T.C.A. 2-701 and-to-Keep-Said-Rep. as. Certit. Clark Fursuant to T.C.A. 2-701  Amend the Officials, Nep of the Freduct boundaries as Provided by President Control of the Freduct to Management of the Intelligence of the Control of the Intelligence of the Control of the Intelligence of the Control of the Intelligence of the Control of the Intelligence of the Control of the Intelligence of the Control of the Intelligence of the Control of the Intelligence of the Control of the Intelligence of the Control of the Intelligence of the Control of the Intelligence of the Control of the Intelligence of the Control of the Intelligence of the Control of the Intelligence of the Control of the Intelligence of the Control of the Intelligence of the Control of the Intelligence of the Control of the Intelligence of the Control of the Intelligence of the Control of the Intelligence of the Control of the Intelligence of the Control of the Intelligence of the Control of the Intelligence of the Control of the Intelligence of the Control of the Intelligence of the Control of the Intelligence of the Control of the Intelligence of the Control of the Intelligence of the Control of the Intelligence of the Control of the Intelligence of the Control of the Intelligence of the Control of the Intelligence of the Control of the Intelligence of the Control of the Intelligence of the Control of the Intelligence of the Control of t			Boundaries of the City of College	e				
Boundaries of Apison & Ontewah Mada Mecessary Dr. W. Champing of Line Collegedate Prochact Boundaries by - shape To Record the Man With the County Court Clark Pursuant to T. C.A. 2-701 flood to by the County Court Clark This Postersion, and to Assend the Official Man of the Assend the Official Man of the Assend the Official Man of the Assend the Official Man of the Assend the Official Man of the Conform with the Changes Made in this Resolution of The With The County Court CTATON CONTROLLED IN THE CTATON CONTROLLED IN THE CTATON CONTROLLED IN THE CTATON CONTROLLED IN THE CTATON CONTROLLED IN THE CTATON CONTROLLED IN THE CTATON CONTROLLED IN THE CTATON CONTROLLED IN THE CTATON CONTROLLED IN THE CTATON CONTROLLED IN THE CTATON CONTROLLED IN THE CTATON CONTROLLED IN THE CTATON CONTROLLED IN THE CTATON CONTROLLED IN THE CTATON CONTROLLED IN THE CTATON CONTROLLED IN THE CTATON CONTROLLED IN THE CTATON CONTROLLED IN THE CTATON CONTROLLED IN THE CTATON CONTROLLED IN THE CTATON CONTROLLED IN THE CTATON CONTROLLED IN THE CTATON CONTROLLED IN THE CTATON CONTROLLED IN THE CTATON CONTROLLED IN THE CTATON CONTROLLED IN THE CTATON CONTROLLED IN THE CTATON CONTROLLED IN THE CTATON CONTROLLED IN THE CTATON CONTROLLED IN THE CTATON CONTROLLED IN THE CTATON CONTROLLED IN THE CTATON CONTROLLED IN THE CTATON CONTROLLED IN THE CTATON CONTROLLED IN THE CTATON CONTROLLED IN THE CTATON CONTROLLED IN THE CTATON CONTROLLED IN THE CTATON CONTROLLED IN THE CTATON CONTROLLED IN THE CTATON CONTROLLED IN THE CTATON CONTROLLED IN THE CTATON CONTROLLED IN THE CTATON CONTROLLED IN THE CTATON CONTROLLED IN THE CTATON CONTROLLED IN THE CTATON CONTROLLED IN THE CTATON CONTROLLED IN THE CTATON CONTROLLED IN THE CTATON CONTROLLED IN THE CTATON CONTROLLED IN THE CTATON CONTROLLED IN THE CTATON CONTROLLED IN THE CTATON CONTROLLED IN THE CTATON CONTROLLED IN THE CTATON CONTROLLED IN THE CTATON CONTROLLED IN THE CTATON CONTROLLED IN THE CTATON CONTROLLED IN THE CTATON CONTROLLED IN THE CTATON CONTROLLED IN THE CTATON CONTROLLED IN THE CTATON CONTROLLED I	-						S	
Mage Nacessary by Use Changing of the Colleged precinct Boundaries, to Designate said the Heav With the County Court Clark Furguant to 7.C.A. 2-701 and to Assay-Said. App. as. Certi- Clark Furguant to 7.C.A. 2-701 and to Assay-Said. App. as. Certi- Clark Furguant to 7.C.A. 2-701 and to Assay-Said. App. as. Certi- Clark Thirty Forestellon; and to Assay the County Court  Clark Thirty Forestellon; and to Assay the County Court  Clark Thirty Forestellon; and to Assay the County Court  in this Resolution.  (Mar. On-Prode-D3)  PROCESSOR PRESCRIPT STORMARIES IN THE SITE OF THE COUNTY COUNTY  SITE OF THE COUNTY COUNTY  SITE OF THE COUNTY  SITE OF THE COUNTY COUNTY  SITE OF THE COUNTY COUNTY  SITE OF THE COUNTY COUNTY  SITE OF THE COUNTY  COUNTY FOR THE COUNTY  County Fracinct Boundaries in Down C. East Ridge, and other changes in a number of places.  132  CALL SEES, CLARK County Fine the county Fine the county Fore the County Fine the county County Fine the county County Fine the county County Fine the county County Fine the county County Fine the county County Fine the county County Fine the county County Fine the county County Fine the county County Fine the county County Fine the county County Fine the county County Fine the county County Fine the county County Fine the county County Fine the county County Fine the county County Fine the county County Fine the county County Fine the county County Fine the county County Fine the county County Fine the county Fine the City of E. Ridge, and to consider Other county Fine the Fourteent the county Fine the City of E. Ridge, and to County Fine the county Fine the Fourteent the county Fine the Fourteent the county Fine the Fourteent the county Fine the Fourteent the county Fine the Fourteent the county Fine the Fourteent the county Fine the Fourteent the county Fine the Fourteent the county Fine the Fourteent the county Fine the Fourteent the county Fine the Fourteent the county Fine the Fourteent the county Fine the Fourteent the county Fine the Fine the county Fine the Fi			1					
Boundaries Dy - Mapy 70 Removed the Map with the County Court the Map with the County Court in the Desertion of the Map and Certificate of the Map and Certificate of the Map and Certificate of the Map and Certificate of the Map and Certificate of the Map and Certificate of the Map and Certificate of the Map and Certificate of the Map and Certificate of the Map and Certificate of the Map and Certificate of the Map and Certificate of the Map and Certificate of the Map and Certificate of the Map and Certificate of the Map and Certificate of the Map and Certificate of the Map and Certificate of the Map and Certificate of the Map and Certificate of the Map and Certificate of the Map and Certificate of the Map and Certificate of the Map and Certificate of the Map and Certificate of the Map and Certificate of the Map and Certificate of the Map and Certificate of the Map and Certificate of the Map and Certificate of the Map and Certificate of the Map and Certificate of the Map and Certificate of the Map and Certificate of the Map and Certificate of the Map and Certificate of the Map and Certificate of the Map and Certificate of the Map and Certificate of the Map and Certificate of the Map and Certificate of the Map and Certificate of the Map and Certificate of the Map and Certificate of the Map and Certificate of the Map and Certificate of the Map and Certificate of the Map and Certificate of the Map and Certificate of the Map and Certificate of the Map and Certificate of the Map and Certificate of the Map and Certificate of the Map and Certificate of the Map and Certificate of the Map and Certificate of the Map and Certificate of the Map and Certificate of the Map and Certificate of the Map and Certificate of the Map and Certificate of the Map and Certificate of the Map and Certificate of the Map and Certificate of the Map and Certificate of the Map and Certificate of the Map and Certificate of the Map and Certificate of the Map and Certificate of the Map and Certificate of the Map and Certificate of the Map and Certi			Made Necessary by the Changing					
the Map with the County Court Clark Fursuant to T. C. A. 2-701 and to Deep Bald. Age. as cort: and to Deep Bald. Age. as cort: and to Deep Bald. Age. as cort: and to Clark In the Yossession, and to Amand the Official Map of the Precinct Boundaries as Provided By Resolution of Map of 1970; By Resolution of Map of 1970; By Resolution of Map of 1970; By Resolution of Map of 1970; By Resolution of Map of 1970; By Resolution of Map of 1970; By Resolution of Map of 1970; By Resolution of Map of 1970; By Resolution of Map of 1970; By Resolution of Map of 1970; By Resolution of Map of 1970; By Resolution of Map of 1970; By Resolution of Map of 1970; By Resolution of Map of 1970; By Resolution of Map of 1970; By Resolution of Map of 1970; By Resolution of Map of 1970; By Resolution of Map of 1970; By Resolution of Map of 1970; By Resolution of Map of 1970; By Resolution of Map of 1970; By Resolution of Map of 1970; By Resolution of Map of 1970; By Resolution of Map of 1970; By Resolution of Map of 1970; By Resolution of New York of 1970; By Resolution of New York of 1970; By Resolution of New York of 1970; By Resolution of New York of 1970; By Resolution of New York of 1970; By Resolution of New York of 1970; By Resolution of New York of 1970; By Resolution of New York of 1970; By Resolution of New York of 1970; By Resolution of New York of 1970; By Resolution of New York of 1970; By Resolution of New York of 1970; By Resolution of New York of 1970; By Resolution of New York of 1970; By Resolution of New York of 1970; By Resolution of New York of 1970; By Resolution of New York of 1970; By Resolution of New York of 1970; By Resolution of New York of 1970; By Resolution of New York of 1970; By Resolution of New York of 1970; By Resolution of New York of 1970; By Resolution of New York of 1970; By Resolution of New York of 1970; By Resolution of New York of 1970; By Resolution of New York of 1970; By Resolution of New York of 1970; By Resolution of New York of 1970; By Resolution of New York of 1970; By Resolution of New							· <del></del> >	
Clerk Pursuant to T.C.A. 2-701  and to Noves and Many sar. Contine field to by the Country Court  Amend the Official Name of the Prescinct boundaries as Provided  Dy Resolution of Nay 6-1070, to Conform with the Changes Made  (MAP - OF ARD 8-3)  PROPOSED PRESENCE BOUNDARIES IN THED  CITY-OF CHATTANGON A TOWN OF TAKET  KINGS SIMPLEMENT BOUNDARIES IN THED  COUNTY Any sction on a proposal to change Prescinct Boundaries in the City of Chattangona 6 the Thom of Rat Ridde, and other changes Prescinct Boundaries in the City of Chattangona 6 the Thom of Rat Ridde, and other changes a maker of places.  CALL SESSION 27, 1973  At the Bequest of Senator Dan Gebaidy cles-behis-of-the-Hambid  Changes and the City of Chatter  Changes within the Tity of Chatter  Changes and to consider Other  Three to Pive in the City of E.  Ridge, and to consider Other  And the Change the Rist- ing Boundaries of the Pourteent  Dark Three Changes the Rist- ing Boundaries of the Pourteent  Dark Three Charters of the Pourteent  Dark Three Charters of the City of E.  Ridge, and to consider Other  CITY-OF-CHATTANGORA POURTEBERT WARD  COUNTY PLEATING ON POURTEBERT WARD  COUNTY PLEATING ON POURTEBERT WARD  COUNTY PLEATING COMMISSION TO 125  May built the County of Charter  COUNTY PLEATING COMMISSION TO 125  May built the County of Charter  COUNTY PLEATING COMMISSION TO 125  May built the County Clear Charter  COMMISSION TO Change the Rist- ing Boundaries of the Fourteent  Dark Resolution-To Change the Exist-  Ing Boundaries of the Fourteent  Dark Resolution-To Change the Rist-  Ing Boundaries of the Fourteent  Dark Charter  COMMISSION TO Change the Rist-  Ing Boundaries of the Fourteent  Dark Charter  COMMISSION TO Change the Rist-  Ing Boundaries of the Fourteent  Dark Charter  Commission To Change the Rist-  Ing Boundaries of the Fourteent  Dark Charter  Resolution-To Change the Rist-  Ing Boundaries of the Fourteent  Dark Charter  Resolutio			· · · · · · · · · · · · · · · · · · ·				<del></del>	
fied to by the County Court Clerk'in 'tie Possession' and to Amend, the official, Map of the Day Resolution of thay 6-1970-to Conform with the Changes Hado in this Resolution.  [RAM-GR-MCH-B3]  [MAN-GR-MCH-B3]			<u> </u>					
CLERK IN the Powership of the Preclicat Boundaries as Provided Preclicat Boundaries as Provided Oxforon with the Changes Mede In this Resolution.    NAD-ON-FART-80    PROPOSENT PRECLICAT SUMDARIES IN THE PROPOSENT PRECLICAT SUMDARIES IN THE INTERCLICATION OF THE PROPOSENT PRECLICATION OF THE PROPOSENT OF THE PROPOSENT OF THE PROPOSENT OF THE PROPOSENT OF THE PROPOSENT OF THE PROPOSENT OF THE PROPOSENT OF THE PROPOSENT OF THE PROPOSENT OF THE PROPOSENT OF THE PROPOSENT OF THE PROPOSENT OF THE PROPOSENT OF THE PROPOSENT OF THE PROPOSENT OF THE PROPOSENT OF THE PROPOSENT OF THE PROPOSENT OF THE PROPOSENT OF THE PROPOSENT OF THE PROPOSENT OF THE PROPOSENT OF THE PROPOSENT OF THE PROPOSENT OF THE PROPOSENT OF THE PROPOSENT OF THE PROPOSENT OF THE PROPOSENT OF THE PROPOSENT OF THE PROPOSENT OF THE PROPOSENT OF THE PROPOSENT OF THE PROPOSENT OF THE PROPOSENT OF THE PROPOSENT OF THE PROPOSENT OF THE PROPOSENT OF THE PROPOSENT OF THE PROPOSENT OF THE PROPOSENT OF THE PROPOSENT OF THE PROPOSENT OF THE PROPOSENT OF THE PROPOSENT OF THE PROPOSENT OF THE PROPOSENT OF THE PROPOSENT OF THE PROPOSENT OF THE PROPOSENT OF THE PROPOSENT OF THE PROPOSENT OF THE PROPOSENT OF THE PROPOSENT OF THE PROPOSENT OF THE PROPOSENT OF THE PROPOSENT OF THE PROPOSENT OF THE PROPOSENT OF THE PROPOSENT OF THE PROPOSENT OF THE PROPOSENT OF THE PROPOSENT OF THE PROPOSENT OF THE PROPOSENT OF THE PROPOSENT OF THE PROPOSENT OF THE PROPOSENT OF THE PROPOSENT OF THE PROPOSENT OF THE PROPOSENT OF THE PROPOSENT OF THE PROPOSENT OF THE PROPOSENT OF THE PROPOSENT OF THE PROPOSENT OF THE PROPOSENT OF THE PROPOSENT OF THE PROPOSENT OF THE PROPOSENT OF THE PROPOSENT OF THE PROPOSENT OF THE PROPOSENT OF THE PROPOSENT OF THE PROPOSENT OF THE PROPOSENT OF THE PROPOSEN			· — — — — — — — — — — — — — — — — — — —					
Precinct Boundaries as Provided by Nessultation - 10 Confors with the Changes Made In this Resolution.  PROPOSETIPERCINCT BOUNDARIES IN THE CITATOT CHANGES AND AND AND AND AND AND AND AND AND AND			Clerk in its Possession, and to					
Conform with the Changes Made in this Resolution.  Bit this Resolution.  PROMAR-ON-FARD-63  PROMAR-ON-FARD-63  PROMAR-ON-FARD-63  RIDGR-53/ms.PARD-63  RIDGR-53/ms.PARD-61-20, 1771)  Motion-To delay until May 5,  1971-any-action on a-proposal-to-to-changes freeing Enumeries in  Changes freeing Enumeries in  Changes in a number of places.  April 25, 1971  CALL SESSION:  At the Request of Senator Dan  At the Request of Senator Dan  At the Request of Fernator Dan  At the Request of Fernator Dan  At the Request of Senator Dan  County Legislative Delays  Consistent of County Election  Commission to Change Procinct  Lines within the City of Senator  Resolution-To Change the Exist-  ing Boundaries of the Fourteenth  Nacid Within-the-City-of-Chatta-  Resolution-To Change the Exist-  ing Boundaries of the Fourteenth  Nacid Within-the-City-of-Chatta-  Resolution-To Change the Daniel Dan  Three Senator Dan Change the Daniel  And The Person Daniel  Resolution-To Change the Daniel  And The Person Daniel  Resolution-To Change the Daniel  And The Senator Daniel  Resolution-To Change the Daniel  And The Senator Daniel  Resolution-To Change the Daniel  And The County Election  Commission-to-Andrews Homother  And Three (3) to Previously Election  Commission-to-Andrews Homother  Andrews Home Daniel  Andrews Home Daniel  Andrews Home Daniel  Andrews Home Daniel  Andrews Home Daniel  Andrews Home Daniel  Andrews Home Daniel  Andrews Home Daniel  Andrews Home Daniel  Andrews Home Daniel  Andrews Home Daniel  Andrews Home Daniel  Andrews Home Danie						* 1	· · · · · · · · · · · · · · · · · · ·	
in this Resolution.    MAP-GN-FAME-5    PROPOSED PRECINCY BOUNDAIRS IN THE			_ <del>_</del>	<b>}</b>				
PROFOSELPRECINCY BOUNDARIES IN THE- CITY OF CHATTANOGA * TORNO TEACH RIDGE & SelderLick.* 1971.  Bution-ro delay until May Sal- change Precinct Boundaries in the City of Chattanoga & the Town of Bast Ridge, and other changes in a number of places.    CALL SESSION:   CALL SESSION:   Catternoon   Catternoon			in this Resolution.	82				
RIOSE SIJACAMPATI (ALL. 1971)  Motion-to delay until May 5,  1991-any-action-on-a-proposal-to-ohange Precinct Boundaries in the Otty of Funtanousa & the changes in a number of places.  April 27, 1971  CALL SESSION:  At the Request of Senator Den Oehmig-(on-behalf-of-the-Hemail- ton County Legislative Bologa- Lion), to Consider the Proposal  Commission to Change Precinct  Inner within the City of Chatten neoge and Reduce the said Pre- cincts from 38 to 31, Also to Increase-the-precincts-from Three to Pive in the City of E. Ridge, and to consider the Riset- ing Boundaries of Hembert Resolution-To Change the Exist- ing Boundaries of the Fourteenth Ward-Mithin-the-City-of-Chatten neogato Authorize the Ramilton County Election Commission to Sand Reduce and to Designate the Resist- Ing Boundaries of the Fourteenth Ward-Mithin-the-City-of-Chatten neogato Authorize the Ramilton County Election Commission to Sand Resolution-To Change upon the Resolution-To Change he Exist- Ing Boundaries of the Fourteenth Ward-Mithin-the-City-of-Chatten neogato Authorize the Ramilton County Election Commission to Sand to Designate the-said-Boundary Changes by Map and to Record eaid Nap with the Cophrycourt Clerk, (New on F 217) CIFF-OR-BATE-RIGGes, Order the Resolution-To Change the Exist- Ing Boundaries of the Pourteenth Ward-Mithin-the-City of Chatter Resolution-To Change the Exist- Ing Boundaries of the Pourteenth Three (3) to Five (8); to authorize the Mailton County Election Townshission Resolution-To Change the Exist- Ing Boundaries of the Pourteenth Resolution-To Change the Exist- Ing Boundaries of the Pourteenth Resolution-To Change the Exist- Ing Boundaries of the Pourteenth Resolution-To Change the Exist- Ing Boundaries of the Pourteenthe Resolution-To Change the Exist- Ing Boundaries of the Pourteenthe Resolution-To Change the Exist- Ing Boundaries of the Pourteenthe Resolution-To Change the Exist- Ing Boundaries of the Pourteenthe Resolution-To Change the Exist- Ing Boundaries of the Pourteenthe Resolution-To Change the Exis			PROPOSED PRECINCT BOUNDARIES IN THE	 			:	
Motion-To delay until lay 5,  1971-any-action-on-a-proposal-to- change Precinct Boundaries in the City of Chattanooga & the Town of Bast Ridge, and other changes in a number of places. 182  CALL SESSIGN 1 25, 1971  At the Request of Senator Dan Ochnig-(on-benalf-of-the-Hamil- ton County legislative Delega- tion), to Consider the Proposal of the Hamilton, County, Election Commission to Change Precinct Roose and Reduce the said Pro- cincts from 38 to 31, Also to Increase-the-Precinct-from- Three to Five in the City of E. Ridge, and to consider their Return of Market Consider Charles Return of Market Consider Charles Return of Market Consider Charles Return of Market Consider Charles Return of Market Consider Charles Return of Market Consider Charles Return of Market Consider Charles Resolution-To Change the Exist- Ing Boundaries of the Fourteenth Ward-Within-the-City-of-Chattan noogs to Authorize the Hamilton County Election Commission to The Resid Changes upon the Official Map Networker Adopted Report the County County Clark Report the County County Clark Report the County County Clark Report to Change the Exist- Ing Boundaries of the Fourteenth Resolution-To Change the Exist- Ing Boundaries of the Voting Resolution-To Change the Rist- Ing Boundaries of the Poting Pracincts within the City of East Ridge to Increase the Resolution-To Change the Rist- Ing Boundaries of the Voting President Within The City of East Ridge to Increase the Resolution-To Change the Rist- Ing Boundaries of the Voting President Within The City of East Ridge to Increase the Remoted Said Map with the County County Election Commission to make to Increase the Remoted Said Map with the County Court Clerk, (Map on P. 212)			CITY OF CHATTANOOGA & TOWN OF EAST				·	
change Precinct Boundaries in the City of Chattanoopa & the Town of East Ridge, and other changes in a number of places. April 25, 1971 CALL SESSION: At the Commission of Senator Dan At the chort-behalf-of-the-Handl- ton County Legislative Delega- tion). to Consider the Proposal of the Hand ton County, Election Commission to Change Precinct Lines within the City of Chatte- noogs and Reduce the said Pre- cincts from 36 to 31, Also to Lines within the City of E. Ridge, and to consider Cher Mary 1, 1971 CTT' OF-CHATTANOOGA FOUNTEENTH-WARD Resolution-Po Change the Exist- ing Boundaries of the Fourteenth Ward-Within-the-City-of-Chatta- noogs to Authorize the Handlton County Election Commission to County Election Commission to County Election Commission to County Election Commission to County Election Commission to County Election Commission to County Election Commission to County Election Commission to County Election Commission to County Election Commission to County Election Commission to County Election Commission to County Election Commission to County Election Commission to County Election Commission to County Election Commission to County Election Commission to County Election Commission to County Election Commission to County Election Commission to County Election Commission to County Election Commission to County Election Commission to County Election Commission to County Election Commission to County Election Commission to County Election Commission to County Election Commission to County Election Commission to County Election Commission to County Election Commission to County Election Commission to County Election Commission to County Election Commission to County Election Commission to County Election Commission to County Election Commission to County Election Commission to County Election Commission to County Election Commission to County Election Commission to County Election Commission to County Election Commission to County Election Commission to County Election Commission to County Election Commissio							· · · · · · · · · · · · · · · · · · ·	
the City of Chattanooga & the Town.of. East Ridge, and other changes in a number of places.  April 25, 1971  CALL SESSION:  At the Request of Senator Dan Obhisj-(on-beholf-of-the-Hamil- ton County Legislative Delega- tion). To Consider the Proposal Commission to Change Precinct Lines within the City of Chatta- nooga and Reduce the said Pre- cincts from 38 to 31, Also to Increase-the-Precincts-from Three to Five in the City of E. Ridge, and to consider Other Matters of Mutual Interest.  May 5, 1971  CITY-OF-CHATTANOOGA-FOURTENTH-WARD Resolution-To Change the Exist- ing Boundaries of the Fourteenth Market and Changes upon the Official Map Heretofore Adopted and-to-Designate-the-said-Boundary Changes by Nap and to Record said Map with the CountyOut Clerk. CITY-OF-SRY-RIDGE. Resolution-To change the Exist- ing Boundaries of the Fourteenth County Flaction Commission to make said Changes upon the Official Map Heretofore Adopted and-to-Designate-the-said-Boundary Changes by Nap and to Record said Map with the CountyOut Clerk. CITY-OF-SRY-RIDGE. Resolution-To change the Exist- ing Boundaries of the Woring Precincte within the City of East Ridge & to Increase-the Number of voting-Precincin-fich- Occuments-on-on-wake-said-Changes upon the Official Map Heretofore Adopted's to Designate the said Boundary Changes by Nap & to Record Said Map with the County Out* Clerk (Map on P. 218)				<b>-</b> :				
changes in a number of places. 182  Asial 25. 1971  CAL SESSION:  At the Request of Senator Dan Gehnig-(on-behalf-of-the-Hamid- ton County Legislative Delega- tion), to Consider the Proposal of the Hamid ton County Election Cines within the City of Chrite nooga and Reduce the said Pre- cincts from 38 to 31, Also to Increase-the-Precincts-from Three to Five in the City of E. Ridge, and to consider Other Matters of Natual Interest. May 5, 1971 CITY OT-CHATTANGOGA-FOURTEENTH-WARD Resolution-To Change the Exist- ing Boundaries of the Fourteenth Ward Within the City of Chrite and to Designate the said Pro- cincts and the County County Election Official Map Heretofore Adopted and to Designate the said Pro- changes by Map and to Record said May with the County County Clerk, CITY OF-CHANGE The County Clerk Resolution-To Change the Exist- ing Boundaries of the Voting Precincts within the City of East Ridge & to Increase the Number of Voting Precincts-from County State than Said-Doundary Changes by Map and to Record said Map with the County County Clerk, CITY OF-EAST-RIDGE: Resolution-To Change the Exist- ing Boundaries of the Voting Precincts within the City of East Ridge & to Increase the Number of Voting Precincts-from Commission-to-make-said-Changes upon the Official Map Heretofore Adopted& Ko Designate the said Boundary-Changes-by Map & to Record Said Map with the County Court Clerk, (Map on P. 218)			the City of Chattanooga & the					
CALL SESSION:  At the Request of Senator Dan Oehnds-(-on-bash2-of-the-Hamid- ton County Legislative Delega- tion), to Consider the Proposal Of. the Hamilton.County. Election Commission to Change Precinct Lines within the City of Chatta- nacoga and Reduce the said gre- consider the Precinct Senator of Chatta- nacoga and Reduce the said gre- consider the Precinct Senator of Chatta- nacoga and to consider Other Three to Precinct Senator May 5, 1971 CITY OF-CHATTAMOGA-FOURTENTH-WARD Resolution-To Change the Exist- ing Boundaries of the Fourteenth Ward-Within-the-City-Of-Chatta- nacoga: to Authorize the Hamilton Councy Election Commission to 215 male said Changes upon the Official Map Heretofore Adopted and-to-Designate-the-said-Boundary Changes by Map and to Record said Map with the CountyCount Clerk. (May on P 217) CTY-OF-ARC-NINGS: Dig Boundaries of the Province Dig Boundaries of the Province Dig Boundaries of the Province Dig Boundaries of the Province Councy Election Commission to 215 male said Changes upon the Official Map Heretofore Adopted and-to-Designate-the-said-Boundary Changes by Map and to Record said Map with the CountyCount Clerk. (May on P 217) CTY-OF-ARC-NINGS: Dig Boundaries of the Youting Prachinate within the City-of East Ridge at o Increase-the Number of Voting-Precincts-from Three (3) to Five (5); to auth- orize the Hamilton County Election Commission-to-make-said-Changes upon the Official Map Heretofore Adopted&a to Designate the said Boundary-Changes-by-Map-4-to Record Said Map with the County Court Clerk. (Map on P. 218)				182			· · · · · · · · · · · · · · · · · · ·	ļ
At the Request of Senator Dan Ochmisty-Con-chail-foot-the-Hamil- ton County Legislative Delega- tion), to Consider the Proposal of.the-Hamilton.County-Election Comession to Change Precinct Innew within the City of Chatta- nooga and Reduce the said Pre- cincts from 38 to 31, Also to Increase-the-Precincts-from— Three to Five in the City of E. Richers of Matual Interest Marters of Matual Interest May 3, 1971 CITY OF-CHATMONGA FOURTENTH-WAND Resolution-To Change the Exist- ing Boundaries of the Fourteenth Ward-Mithin-the-City-of-Chatta- nooga: to Authorize the Hamilton Councy Election Commassion to 215 make said Changes upon the Official Map Heretofore Adopted and-to-Designate-the-said-Boundary Changes by Map and to Record said Nap with the CountyCourt Clerk. Ing Boundaries of the Twelting Resolution-To Change the Exist- ing Boundaries of the Welting Resolution-To Change the Exist- ing Boundaries of the Welting Resolution-To Change the Exist- ing Boundaries of the Welting Ing Boundaries of the City-of Resolution-To Change the Exist- ing Boundaries of the Welting Ing Boundaries of the City-of Resolution-To Change the Exist- ing Boundaries of the Welting Ing Boundaries of the City-of Resolution-To Change the Exist- ing Boundaries of the Welting Ing Boundaries of the Welting Ing Boundaries of the County Court clerk. (Map on P. 218)			April 25. 1971				· · · · · · · · · · · · · · · · · · ·	
ton County Legislative Delegation Of the Hamilton County-Election Commission to Change Precinct Lines within the City of Chatten noogs and Reduce the said Pre- cincts from 38 to 31, Also to Increase—the-Precincts—from Three to Five in the City of E. Ridge, and to consider Other Matters of Nutual Interest.  Ney 5, 1971 CITY-OF-CHATTANOGGA-FOURTERNH-WARD. Resolution-TO Change the Exist- ing Boundaries of the Fourteenth Ward-Within-the-City-of-Chatten noogsato Authorize the Hamilton County Election Commission to 215 make said Changes upon the Official Nay Herstofore Adopted and to-Designate the said-Poundary Changes by Map and to Record said Map with the CountyCourt Cirk. CUTY-OF-CRAST-NIOBE. Resolution-To Change the Exist- ing Boundaries of the Voting Precincts within the City-of East Ridge A to Increase the Number of Woting Precincts from Three (3) to Prive (5); to authorize the Bamilton County Record Record Said Map With the County Court Clerk of Change the Exist- ing Boundaries of the Woting Precincts within the City-of East Ridge A to Increase the Number of Woting Precincts from Three (3) to Prive (5); to authorize the Bamilton County Record Record Said Map With the County Court Clerk, Changes by Map. As-to. Record Said Map with the County Court Clerk, Map on P. 218)							·	
tion), to Consider the Proposal of the Hamilton Commission to Change Precinct Lines within the City of Chattanooga and Reduce the said Precinct Science Trive for 18 to 31, Also to Increase the Precinct Science Trive in the City of E. Ridge, and to consider Other Matters of Mutual Interest. 205 May 5, 1971  CITY-OF-CHATTANOOGA-POURTEENTH-WARD Resolution-To Change the Existing Boundaries of the Fourteenth Ward within the City of Chattanoogas to Authorize the Hamilton County Election Commission to Make said Changes upon the Official Map Heretofore Adopted and to-Designate the said-Boundary Changes by Map and to Record said Map with the CountyCourt Clerk. (Map on F 217)  CITY-OF_EAST-RIDGE.  Resolution-To Change the Existing Boundaries of the Young Precincts within the City-of East Ridge & to Increase the Number of Voting-Precincts from Three (3) to Five (5); to authorize the Hamilton County Election Commission to Authorize the Hamilton Change the Existing Boundaries of the Young Precincts within the City-of East Ridge & to Increase the Number of Voting-Precincts from Three (3) to Five (5); to authorize the Hamilton County Election Commission-to-make said-changes upon the official Map Heretofore Adopted's to besignate the said Boundary Changes by Map & to Record Said Map with the County County Election County Changes by Map & to Record Said Map with the County County Clerk. (Map on P. 218)								
Commission to Change Precinct Lines within the City of Chattan nooga and Raduce the said Pre- cincts from 38 to 31, Also to Increase-the-Precincts from Three to Five in the City of E. Ridge, and to consider other Natters of Mutual Interest. 205  May 5, 1971 CITY-OF-CHATMANOGA-FOUNTEENTH-WARD! Resolution-To Change the Exist- ing Boundaries of the Fourteenth Ward-Within-the-City-of-Chattan nooga: to Authorize the Hamilton County Election Commission to make said Changes upon the Official Map Heretofore Adopted and-to-Designate-the-said-Boundary Changes by Map and to Record said Map with the CountyCourt Clerk. (Map on P CITY-OF-CAST-RIDGE: Resolution-To Change the Exist- ing Boundaries of the Votting Precincts within the City-of East Ridge s to Increase-the Number-of Voting-Precincts-from Three (3) to Five (5); to auth- orize the Hamilton (County Election Commission-to-make-said-Changes upon the Official Map Heretofore Adopted% to Designate the said Boundary-Changes-Dy-Map-&-to Record Said Map with the County CGNFT Clerk. (Map on P, 218)			tion), to Consider the Proposal				· <del></del>	
Lines within the city of Chattanoga and Reduce the said Precincts from 3 to 31, Also to Increase the Precincts from Three to Five in the City of E. Ridge, and to consider Other Matters of Mutual Interest. 205  May 5, 1971  CITY OF CHATTANOGAF FOURTENING WARD Resolution—To change the Emisting Soundaries of the Fourteenth Ward Mithin.the.City.of Chattanoga: to Authorize the Hamilton County Election Commission to 215  make said Changes upon the Official Map Heretofore Adopted and to Designate the said Hamilton County Election Commission to May With the County Count City. Of Chatse And to Designate the said Hamilton County Election Commission to May With the County County Official Map Heretofore Adopted And to Designate the said Hamilton County Election County Election For Change the Existing Soundaries of the Vocing Presincts within the City.of East Ridge & to Increase the Number of Voting Precincts from Three (3) to Five (5); to authorize the Hamilton County Election Commission to make, said Changes upon the Official Map Heretofore Adopted & Designate the Said Boundary Changes Dy Map & to Record Said Map with the County Court Citerk (Map on P. 218)			;					
cancts from 38 to 31, Also to Increase-the-Precients-from Three to Five in the City of E. Ridge, and to consider Other Matters of Mutual Interest. 205 May 5, 1971 CITY-OF-CHATTANOGA-FOUNTERNIH WARD Resolution-To Change the Exist- ing Boundaries of the Fourteenth Ward-Within-the-City-of-Chatta- nooga: to Authorize the Hamilton Country Election Commission to make Baid Changes upon the Official Map Heretofore Adopted and to Designate the waid Boundary Changes by Map and to Record said Map with the CountyCourt Clerk, (Map on F)  Presincts within the City of East Ridge & to Increase the Number of-Voting-Precknets from Three (3) to Five (5): to authorize the Hamilton Country Election Country the Hamilton Country Election Oxize the Hamilton Country Election Adopted% to Designate the said Boundary Changes-by-Map & to Record Said Map with the Country Court Clerk (Map on P. 218)			Lines within the City of Chatta	<u> </u>				
Three to Five in the City of E. Ridge, and to consider Other May 5, 1971  CCTT-OF-CHATTANOCGA-FOURTEENTH-WARD Resolution-To Change the Existing Boundaries of the Fourteenth Ward-Within-the-City-of-Chatten noogs: to Authorize the Hamilton County Election Commission to make said Changes upon the Official Map Heretofore Adopted and-to-Designate-the-said-Boundary Changes by Map and to Record said Map with the CountyCourt Clerk.  Mes oution-To Change the Existing Boundaries of the Voting Precincts within the City of East Ridge & to Increase-the Number-of-Voting-Precincts-from Three (3) to Five (5): to authorize the Hamilton icounty Election Commission-to-mak-isaid-Changes upon the Official Map Heretofore Adoptedit to Designate the said Boundary-Changes-by-Map-&-to Record Said Map with the County Court Clerk.  (Map on P. 218)			·				·	
Ridge, and to consider Other Matters of Mutual Interest. 205  May 5. 1971  CITY-OF-CHATTANOGA-FOURTEENTH-WARD Resolution-TO Change the Existing Boundaries of the Fourteenth Ward-Within-the-City-of-Chatteanoga: to Authorize the Hamilton Country Election Commission to 215 make said Changes upon the Official Map Heretofore Adopted and to-Designate the said-Boundary Changes by Map and to Record said Map with the CountyCourt Clerk. (Map on P 217)  CITY-OF-EAST-RIDE: Resolution-To Change the Existing Boundaries of the Voting Presincts within the City of East Ridge & to Increase the Number-of-Voting Precincts from Three (3) to Five (5): to authorize the Hamilton County Election Commission-to-make-said-Changes upon the Official Map Heretofors Adoptedi& to Designate the said Boundary-Changes-by-Map. &-to Record Said Map with the County Court Clerk. (Map on P. 218)								
May 5, 1971 -CITY-OP-CHATTANOGA-FOURTEENTH-WARD RESOLUTION-TO Change the Existing Boundaries of the Fourteenth Ward-Within-the-City-of-Chattan noogat to Authorize the Hamilton County Election Commission to make said Changes upon the Official Map Heretofore Adopted and-to-Designate the said-Boundary Changes by Map and to Record said Map with the CountyCourt Clerk. Map with the CountyCourt Clerk. Resolution-To Change the Existing Boundaries of the Voting Precincts within the City of East Ridge & to Increase the Number of Voting Precincts from Three (3) to Five (5); to auth- orize the Hamilton (County Election Commission-to-make; said-Changes upon the Official Map Heretofory Adopted:& to Designate the said Boundary-Changes-by-Map-&-to Record Said Map with the County Court-Clerk (Map on P. 218)	······································		Ridge, and to consider Other			t		
Resolution-To Change the Existing Boundaries of the Fourteenth Ward-Within-the-City-of-Chattanooga: to Authorize the Hamilton County Election Commission to 215 make said Changes upon the Official Map Heretofore Adopted and-to-Designate-the-said-Boundary Changes by Map and to Record said Map with the CountyCourt Clerk. (Map on P 217)  CITY-OR-EAST-RIDGE:  Resolution-To Change the Existing Boundaries of the Voting Precincts within the City of East Ridge & to Increase the Number-of-Voting-Precincts-from Three (3) to Five (5): to authorize the Hamilton (county Election Commission-to-make-said-Changes upon the Official Map Heretofore Adopted's to Designate the said Boundary-Changes-by-Map.&-to Record Said Map with the County Court Clerk. (Map on P. 218)		:		205				
ing Boundaries of the Fourteenth Ward-Within-the-City-of-Chatta- nooga: to Authorize the Hamilton County Election Commission to 215 make said Changes upon the Official Map Heretofore Adopted and-to-Designate-the-said-Boundary Changes by Map and to Record said Map with the CountyCourt Clerk. (Map on P. CITY-OF-EAST-RIDGE: Resolution-To Change the Exist- ing Boundaries of the Voting Presincts within the City of East Ridge & to Increase the Number of-Voting Precincts from Three (3) to Five (5); to auth- orize the Hamilton County Election Commission-to-make;said-Changes upon the Official Map Meretofors Adopted's to Designate the said Boundary-Changes-by-Map. & to Record Said Map with the County Court Clerk. (Map on P. 218)	······································		i ·			**************************************		
nooga:to Authorize the Hamilton County Election Commission to make said Changes upon the  Official Map Heretofore Adopted and to-Designate the said Boundary Changes by Map and to Record said  Map with the CountyCourt Clerk.  CITY-OF-EAST-RIDE: Resolution-To Change the Exist- ing Boundaries of the Voting Precincts within the City of East Ridge & to Increase the Number-of-Voting-Precincts-from Three (3) to Five (5); to auth- orize the Hamilton (County Election Commission-to-make,said-Changes upon the Official Map Heretofore Adopted-& to Designate the said Boundary-Changes-by-Map & to Record Said Map with the County Court Clerk. (Map on P. 218)		·	ing Boundaries of the Fourteent	h			· · · · · · ·	
County Blection Commission to make said Changes upon the Official Map Heretofore Adopted and-to-Designate-the-said-Boundary Changes by Map and to Record said Map with the CountyCourt Clerk. (Map on P 217)  CITY-OF-EAST-RIDGE: Resolution-To Change the Existing Boundaries of the Voting Presincts within the City. of East Ridge & to Increase the Number of Voting-Precincts-from Three (3) to Pive (5); to authorize the Hamilton County Election Commission-to-make-said-changes upon the Official Map Heretofore Adopted-& to Designate the said Boundary-Changes-by-Map-&-to- Record Said Map with the County Court Clerk (Map on P. 218)								
Official Map Heretofore Adopted and-to-Designate-the-said-Boundary Changes by Map and to Record said Map with the CountyCourt Clerk. (Map on P. 217)  CITY-OF-EAST-RIDGE: Resolution-To Change the Existing Boundaries of the Voting Precincts within the City.of East Ridge & to Increase-the Number-of-Voting-Precincts-from Three (3) to Five (5); to authorize the Hamilton (County Election Commission-to-make+said-Changes upon the Official Map Heretofors Adopted:& to Designate the said Boundary-Changes by-Map-&-to Record Said Map with the County Court Clerk. (Map on P. 218)			County Election Commission to		<del></del>	**************************************		
and to Designate the said Boundary Changes by Map and to Record said  Map with the CountyCourt Clerk.  CLTY_OF_EAST_RIDGE: Resolution-To Change the Existing Boundaries of the Voting Precincts within the City_of East Ridge & to Increase the Number of Voting-Precincts from Three (3) to Five (5); to auth orize the Hamilton County Election Commission-to-make-said-Changes upon the Official Map Heretofore Adopted% to Designate the said Boundary-Changes-by-Map.&-to Record Said Map with the County Court Clerk. (Map on P. 218)								
Map with the CountyCourt Clerk. (Map on P 217)  CITY-OF-EAST-RIDGE: Resolution-To Change the Existing Boundaries of the Voting Precincts within the City of East Ridge & to Increase the Number of-Voting-Precincts from Three (3) to Five (5); to authorize the Hamilton (county Election Commission-to-make;said-Changes upon the Official Map Heretofore Adopted & to Designate the said Boundary-Changes by-Map & to Record Said Map with the County Court Clerk. (Map on P. 218)			and-to-Designate-the-said-Bound	ary-				
Resolution-To Change the Existing Boundaries of the Voting Precincts within the City of  East Ridge & to Increase the Number of Voting Precincts from Three (3) to Five (5); to authorize the Hamilton County Election Commission-to-make; said-Changes upon the Official Map Heretofore Adopted:& to Designate the said Boundary-Changes by-Map.& to Record Said Map with the County Court Clerk. (Map on P. 218)			Map with the CountyCourt Clerk.		on P.	217)	·	
ing Boundaries of the Voting Precincts within the City of East Ridge & to Increase the Number-of-Voting-Precincts from Three (3) to Five (5); to auth- orize the Hamilton County Election Commission-to-make;said-Changes upon the Official Map Heretofore Adopted & to Designate the said Boundary Changes by-Map & to Record Said Map with the County Court Clerk. (Map on P. 218)			l , ,					
East Ridge & to Increase the Number of-Voting-Precincts from Three (3) to Five (5); to auth- orize the Hamilton County Election Commission-to-make; said-Changes upon the Official Map Heretofore Adopted: A to Designate the said Boundary-Changes-by-Map-&-to Record Said Map with the County Court Clerk. (Map on P. 218)			ing Boundaries of the Voting					
Three (3) to Five (5); to authorize the Hamilton County Election Commission—to—make_said—Changes upon the Official Map Heretofors Adopted & to Designate the said Boundary—Changes—by—Map—&—to Record Said Map with the County Court Clerk. (Map on P. 218)  215			East Ridge & to Increase the					
orize the Hamilton County Election Commission—to—make+said-Changes upon the Official Map Heretofore Adopted & to Designate the said Boundary-Changes—by—Map & to Record Said Map with the County Court Clerk. (Map on P. 218)		<del></del>	,					
upon the Official Map Heretofore  Adopted a to Designate the said Boundary Changes by Map a to Record Said Map with the County Court Clerk. (Map on P. 218)  Adopted a to Designate the said Boundary Changes by Map a to Record Said Map with the County Court Clerk. (Map on P. 218)			orize the Hamilton County Elect	ion	·	*		
Adopted & to Designate the said Boundary Changes by Map & to Record Said Map with the County Court Clerk. (Map on P. 218)	*		upon the Official Map Heretofor	e				
Record Said Map with the County Court Clerk. (Map on P. 218)			Adopted & to Designate the said					
(Map on P. 218)			Record Said Map with the County					
				215				
						A	· <del></del>	
					<del></del>	•		
					: <del></del>		S.	
					10			
					· · · · · · · · · · · · · · · · · · ·			
					1. <del>1. 1. 1. 1. 1. 1. 1. 1. 1. 1. 1. 1. 1. 1</del>	•		59

							·
		à .					·
		April 7, 1971(Continued)			July 7, 1971 (Continued)		
<del>- ••</del>		PATY, ARTHUR:			PROPERTY ASSESSOR-SALARY INCREASE:		
**		Motion=To_accept_the_bid_of_B F. Jones Carpet Company for			Motion-That the salary of the Assessor of Property be increas-		
		carpet for the Courthouse in			ed-by-\$2,400.00-per-year,-pur		
<del></del>		the amount of \$5,445.00.	180		suant to Section 67-3111 of the Code of Tennessee. In discussion	n.	
		PROPERTY TAX EXEMPTION (MARION C. Y Resolution-Authority to Grant	OUNG):		it_was_noted_that_the_said_\$2,40	0.00_	
<del></del>		Twenty-five Thousand Dollars			was in addition to the salary of \$18,900.00 set by Statute.	281	
		(\$25,000.00) Maximum Exemption from-Taxes-on-the-Property-of	-		July 21, 1971		
		Marion C. Young in Accordance with Tennessee Code Annotated			PLUMBING CODE OF 1967: At the direction of Judge Frost		
		with Tennessee Code Annotated (67-509) with Amendments Add-			copies of the following Building		•
		ing Exemptions to Disabled  Veterans.	<b>1</b> 80		County Court Clerk:		
		May 5, 1971	100		Plumbing Code Electrical_Code		
		PHILLIPS, JACK LOUIS:			Gas Code		
		cultural District to Wholesale			Building-Code August 4, 1971	-28-3-	
		& Light Industrial District a  Tract_of_Land_Located_some			PARK ROAD: (I=24 INTERSECTION)  Resolution-Rezoning from Agri-		•
		1265' East of Garfield Road on			cultural to Local Business Dis-		-
	,	South Line of Hunter Road.  POWER EQUIPMENT COMPANY:	209-		trict-a-Tract-of-Land-Located at the SW Intersection of I-24		
<del></del>		Resolution-Accepting Bid of			& Park Road.	290	
		Power-Equipment-Company-for One Warner & Swasy Model 300			-POSTING-OF-BONDS-PRIOR-TO-EXCAVATION Resolution-To Require Permits &		
		Hydro-Scopic Gradall With Re-			Posting of Bonds Through the		
		mote Control for the Hamilton County Highway Department in			County Engineer's Office by All Persons, Firms, or Corporations		
-		the Amount of \$44,116.00.	-214-		Prior-to-any-Excavations-Being-		
		PARK (COUNTY) CONCESSION STAND:  Motion-That the proposal and b	id of		Made in a County Road: To Pro- vide Specivications & Regulation		
~ <del>*****</del> ;		MrMarvin_EMahaffey,_who_ha	ā£		for_Reapirs:_To_rpovide_for	ıs	
		made the highest bid, be accepsubject to him signing the usual			Forfeiture of Bond: And to Pro- vide for Proper Safeguards for		
<del></del> >		contract wherein the County ,			the Public.	_308	
-		Countil reserves certain authority-and-control-over-said-con-	r <b>-</b>		August 18, 1971 -PAPER-PRODUCTS-FOR-HAMILTON-COUNTY-		
		cession stand, said contract			STORES:		
		being the same that has been used for several years.	_214_		Resolution-Accepting Bid of Chattanooga-Paper-&-Woodenware-		
		June 2, 1971 PENNEY, MRS. ALBERT G., ET AL:			Company for Paper Products for		
,,,,,,,,,,,,		Resolution-Rezoning from Agri-	1 .		Hamilton County Stores. September 15, 1971 (10:00 A	315 M Mee	ting)
		cultural_District_to_Industria District a Tract of Land Locat	i i		PHOTOSTATS OF ZONING REGULATION AME	DMENTS	
		ed on Both sides of Gold Point	1		Photostats of Zoning Regulation Amendments Adopted.	-333- 376	
Example 1280		Circle_Road_some_600 - Sof_it Intersection of Fairview Road.	1	2	PROJECT NO. F-060-1-(8) ROW: Sept.	15, 19	1 (2:00 P.M.)
		(DENIED)		,	Resolution-Accepting Proposal of Dept. of Highways of the State		
		PATY, ARTHUR A., JR.:  Resolution-Accepting the Bid	· · · · · · · · · · · · · · · · · · ·		of Tennessee Re: Project No.	_378_	
** 1.1		of-Arthur-APaty,-Jrfor			F-060-1-(8) ROW, Hamilton County PARKING FACILITIES FOR REGIONAL HEA		TER:
23 7 <del>4</del> 4 <b>3</b> 3.		1100 Square Yards of Carpet Fully Installed for the Hamil-	1. <del>(1. 1. 1. 1. 1. 1. 1. 1. 1. 1. 1. 1. 1. 1</del>	**************************************	Motion=To-authorize-the-County-		
4: <b>***</b> **		ton_County_Courtrooms_in_the Amount of \$7,535.00. Price			Legal Dept. to take legal action if necessary to acquire for	n ———	^
		per Yard \$6.85.	-243		parking facilities for the		
. <del> </del>		June 16, 1971			Regional Health Center the property-located at the sw corner	-	
		PATTERSON, RAMON G.:  Resolution-Rezoning-from-Rural-			of East 3rd Street and Palmetto Street.	381	
<b>4</b> · 3 <b>4</b> ***********************************		Residential District to Local Business District a Tract of	246		PERMITS, POSTING OF BONDS (AMENDED)		
	· · · · · · · · · · · · · · · · · · ·	Land Located in the 4400 Bl. of			Resolution-To Amend the Resolu- tion Passed on Aug. 4, 1971 to		
484 · · · · · · · · · · ·		Oakwood Dr., being on the South Side of Oakwood 97.8' E. of Hig	•		Require Permits & Posting of		
		way 58.			Bonds Through the County Engi- neer's Office by all Persons,		
		PRIVILEGE TAXES:Resolution_for_Levy-			Firms or Corporations Prior to		
		ing of Local Business Activitie	s		any Excavations Being Made in a County-Road:-To-Provide-Specifi		
		TaxPIKE FUND BUDGET_AMENDED:	249		cations & Regulations for Re-		
		Resolution-To Amend the Pike			pairs: To Provide for Forfeitur of-Bond:-And-to-Provide-for-Pro		
		Fund Budget by Adding \$60,000.00.	253		er Safeguards for the Public.	385	
-		PROFFITT ROAD: Resolution-To Declare Porffitt	<del></del>				
1.8187 7617		Road and Snow HIll Lane Dis-					
		trict Roads.	~253				
<del></del> :		July_7,_1971 PLUMBING SUPPLIES FOR DAISY ELEMENT	ARY				
		-SCHOOE: Resolution-Accepting Bid of					
· • <del></del>		Hajoca Corporation Plumbing					
** .		Supplies for Daisy Elementary					
		School in the Amount of \$821.80.	281				0
· Ç					79.4	<del>  </del>	

				-	1 .	1	
		October 7, 1970 QUARLES, E. K. & RUBY P. QUARLES:					
····		Resolution-Authority_to_Accept Offer of E. K. Quarles & wife,			·		
-		Ruby P. Quarles to Purchase					
		Lot 33, Bl. 11, McCullough Add to Huddle Farm, Reeves Tax					
6- <del>0</del>		#119-26-16, as-shown-in-Plat- Bk. 1, P. 11, in the Register's	,				
		Office of Hamilton County, Tenn. in the Amount of \$803.29.	·				
		QUIT CLAIM DEED TO LOOKOUT MOUNTAIN	L				
		Resolution-Authority for County					
:4 <del>                                     </del>		Judge in Consideration of \$1.00 to-Sign-Quit-Claim-Deed-Convey-				·	
		ing to the Town of Lookout Mt., Tenn. Lot 8, Bl. 3, L. M. Land			~		:
-		Company-Addition_as_Recorded_ir Plat Bk. 3, P. 32 in the Reg-					<u>*</u>
		ister's Office of Hamilton Co.	P.				
		Tenn. August 4, 1971	185_				
		QUARTERMAN, CLARENCE & FRANCES:  Resolution-Authority to Accept	,				
		Offer of Clarence Quarterman & wife, Frances Quarterman to					
		Purchase Lot 17, Bl. 13, Ward  19, Arlington-Place, Reeves					
		Tax #178-25-16, as shown in Plat Bk. 4, P. 2, in the Regis-	299	<b></b>			
		ter's Office of Hamilton County	· . — —				
******		Tenn. in the amount of \$300.00 Sept. 15, 1971 (2:00 P.M.)				:	
		QUIT CLAIM DEED (TAX LOT AT DODSON AVENUE & WILSON STREET):					
		Resolution-Authorizing the County Judge to Execute Quit Claim Deed to the City of					
		Chattanooga Transferring the	(*************************************				
		County's-Interest in a Tax Lot Located at Dodson Avenue and	e e e e e e e e e e e e e e e e e e e			**************************************	
		Wilson Street.	378				
	** <del>*********</del> **						
	<u> </u>						
			» <del>,,,,,,,,,,,,,,,,,,,,,,,,,,,,,,,,,,,,</del>	<b> </b>			
			n propagation and the control of the control of the control of the control of the control of the control of the control of the control of the control of the control of the control of the control of the control of the control of the control of the control of the control of the control of the control of the control of the control of the control of the control of the control of the control of the control of the control of the control of the control of the control of the control of the control of the control of the control of the control of the control of the control of the control of the control of the control of the control of the control of the control of the control of the control of the control of the control of the control of the control of the control of the control of the control of the control of the control of the control of the control of the control of the control of the control of the control of the control of the control of the control of the control of the control of the control of the control of the control of the control of the control of the control of the control of the control of the control of the control of the control of the control of the control of the control of the control of the control of the control of the control of the control of the control of the control of the control of the control of the control of the control of the control of the control of the control of the control of the control of the control of the control of the control of the control of the control of the control of the control of the control of the control of the control of the control of the control of the control of the control of the control of the control of the control of the control of the control of the control of the control of the control of the control of the control of the control of the control of the control of the control of the control of the control of the control of the control of the control of the control of the control of the control of the control of the control of the control of the control of the				(Managarahanananananananananananananananananan
					·		
							. 1878-1974-1874-1874-1874-1874-1874-1874-1874-18
							Carried States of the States of the States of the States of the States of the States of the States of the States of the States of the States of the States of the States of the States of the States of the States of the States of the States of the States of the States of the States of the States of the States of the States of the States of the States of the States of the States of the States of the States of the States of the States of the States of the States of the States of the States of the States of the States of the States of the States of the States of the States of the States of the States of the States of the States of the States of the States of the States of the States of the States of the States of the States of the States of the States of the States of the States of the States of the States of the States of the States of the States of the States of the States of the States of the States of the States of the States of the States of the States of the States of the States of the States of the States of the States of the States of the States of the States of the States of the States of the States of the States of the States of the States of the States of the States of the States of the States of the States of the States of the States of the States of the States of the States of the States of the States of the States of the States of the States of the States of the States of the States of the States of the States of the States of the States of the States of the States of the States of the States of the States of the States of the States of the States of the States of the States of the States of the States of the States of the States of the States of the States of the States of the States of the States of the States of the States of the States of the States of the States of the States of the States of the States of the States of the States of the States of the States of the States of the States of the States of the States of the States of the States of the States of the States of the States of the States o
err <del>de planulie</del> é	10						
		· · · · · · · · · · · · · · · · · · ·					
					;		
			-			C	
-				<b> </b>			-
•••				<u> </u>			
	<u></u>			<u> </u>			
						-	
		. •					
	H			l		1	
						<b> </b>	

							_
		October 7, 1970		.1	November 18, 1970 (Con't.)		
		RULES AND REGULATIONS=AIR POLLUTION Resolution-A Resolution to Amer	,		P. 45 in the Register's Office of Hamilton County, Tenn. in		
:		A Regulation Entitled: "A Regu-			the Amount of \$769.50.	54	
*******		lation-for-Air-Conservation-And the Prevention: Abatement and		-F	REGISTER=DOROTHY_PBRAMMER: Report for October, 1970.	57	
		Control of Air Pollution;			December 2, 1970		,
		Creating_an_Air_Pollution_Con-			RAINES, _CORA_LEE:		
		trol Authority and Prescribing Its Powers and Duties; And Es-			Resolution-To Amend the County  General Fund Budget by Adding:		
		tablishing Standards, Rules and			Miscellaneous Appropriation.	68	
		Regulations for the Abatement and-Control-of-Air-Pollution-Ar	9	I	ROWLAND, DANNY J.:		
		Providing Penalties for Viola-	α		——Resolution-Authority-to-Accept- Offer of H. Dean Gross, Charles		-
		tions Thereof."	1		A. Lee, Charles L. Alsobrook		
*		RAYMORE, FRANK L.:  Resolution-Authority to Accept			Lot 12, Block 40, Ward 12, Van		
******		Offer-of-Frank-L. Raymore-to-	<u></u>		Demans Subdivision.	<del></del> 70	
**********		Purchase Lots 9 through 13, Chattanooga Land Company, Divis	:	]	RANDALL, GARY EDWARD & MARTHA:  Resolution-Authority to Accept		
		ion_#4,_Ward_14,_Reeves_Tax	5 <b>-</b>		Offer of Gary Edward Randall &		
		#53-2-26, as shown in Plat Bk.			wife, Martha Randall to Purchas	е	
		8, P. 2, in the Register's Office of Hamilton_County,			Lot-11, Bl. 40, Ward-12, Van  Demans Subdivision, Reeves Tax		
		Tenn. in the Amount of \$400.00.	6		#9-1-31, as shown in P1. Bk. 2,		Telephonen v Marco Selver and Marco 1981 of the Marco 1981 of the Marco 1981 of the Marco 1981 of the Marco 1981 of the Marco 1981 of the Marco 1981 of the Marco 1981 of the Marco 1981 of the Marco 1981 of the Marco 1981 of the Marco 1981 of the Marco 1981 of the Marco 1981 of the Marco 1981 of the Marco 1981 of the Marco 1981 of the Marco 1981 of the Marco 1981 of the Marco 1981 of the Marco 1981 of the Marco 1981 of the Marco 1981 of the Marco 1981 of the Marco 1981 of the Marco 1981 of the Marco 1981 of the Marco 1981 of the Marco 1981 of the Marco 1981 of the Marco 1981 of the Marco 1981 of the Marco 1981 of the Marco 1981 of the Marco 1981 of the Marco 1981 of the Marco 1981 of the Marco 1981 of the Marco 1981 of the Marco 1981 of the Marco 1981 of the Marco 1981 of the Marco 1981 of the Marco 1981 of the Marco 1981 of the Marco 1981 of the Marco 1981 of the Marco 1981 of the Marco 1981 of the Marco 1981 of the Marco 1981 of the Marco 1981 of the Marco 1981 of the Marco 1981 of the Marco 1981 of the Marco 1981 of the Marco 1981 of the Marco 1981 of the Marco 1981 of the Marco 1981 of the Marco 1981 of the Marco 1981 of the Marco 1981 of the Marco 1981 of the Marco 1981 of the Marco 1981 of the Marco 1981 of the Marco 1981 of the Marco 1981 of the Marco 1981 of the Marco 1981 of the Marco 1981 of the Marco 1981 of the Marco 1981 of the Marco 1981 of the Marco 1981 of the Marco 1981 of the Marco 1981 of the Marco 1981 of the Marco 1981 of the Marco 1981 of the Marco 1981 of the Marco 1981 of the Marco 1981 of the Marco 1981 of the Marco 1981 of the Marco 1981 of the Marco 1981 of the Marco 1981 of the Marco 1981 of the Marco 1981 of the Marco 1981 of the Marco 1981 of the Marco 1981 of the Marco 1981 of the Marco 1981 of the Marco 1981 of the Marco 1981 of the Marco 1981 of the Marco 1981 of the Marco 1981 of the Marco 1981 of the Marco 1981 of the Marco 1981 of the Marco 1981 of the Marco 1981 of the Marco 1981 of the Marco 1981 of the Marco 1981 of the Marco 1981 of the Marco 1981 of the Marco 1981 of the
		-REGISTER-DOROTHY-PBRAMMER:	17-A		P18, in-the-Register's-Office of Hamilton County, Tennessee		
		Report for September, 1970.			in the Amount of \$100.00.	-71 -	Office of the state of the state of the state of the state of the state of the state of the state of the state of the state of the state of the state of the state of the state of the state of the state of the state of the state of the state of the state of the state of the state of the state of the state of the state of the state of the state of the state of the state of the state of the state of the state of the state of the state of the state of the state of the state of the state of the state of the state of the state of the state of the state of the state of the state of the state of the state of the state of the state of the state of the state of the state of the state of the state of the state of the state of the state of the state of the state of the state of the state of the state of the state of the state of the state of the state of the state of the state of the state of the state of the state of the state of the state of the state of the state of the state of the state of the state of the state of the state of the state of the state of the state of the state of the state of the state of the state of the state of the state of the state of the state of the state of the state of the state of the state of the state of the state of the state of the state of the state of the state of the state of the state of the state of the state of the state of the state of the state of the state of the state of the state of the state of the state of the state of the state of the state of the state of the state of the state of the state of the state of the state of the state of the state of the state of the state of the state of the state of the state of the state of the state of the state of the state of the state of the state of the state of the state of the state of the state of the state of the state of the state of the state of the state of the state of the state of the state of the state of the state of the state of the state of the state of the state of the state of the state of the state of the state of the stat
		REZONING RESOLUTION DEFERRED: (#80)  Motion-To defer action on Reso-			RAMSEY, DAVID M CO. CT. CLK.:		
en estender		lution-to-Rezone-(Petition #80			Report for November, 1970.  December-16,-1970	76	
***		Gibson) until Nov. 18, 1970.	18		ROBINSON, LEN G. & PERRY:		
		RESOLUTION TO REZONE (L.W. RHODES)  Motion-that by agreement of lal			Resolution-Rezoning from Agri- cultural District to Urban		
•••		parties concerned Resolution			Residential District a Tract		
********		to Rezone #85 (L. W.Rhodes) be			of_Land_Being_the-Len-G. Robin son Tract & a Part of the		
		sent back to the Zoning and Planning Commission for their			Perry Robinson Tract.	<del>7</del> 8	
		action.	<b>19</b>		R.C.A. CORPORATION:  Motion-To accept bid of R.C.A.		
		November 4, 1970			Corporation-for-equipment-to		
		RIEVLEY, BILLY G.:			be used by the Sheriff's Dept.		Commission of the Commission of the Commission of the Commission of the Commission of the Commission of the Commission of the Commission of the Commission of the Commission of the Commission of the Commission of the Commission of the Commission of the Commission of the Commission of the Commission of the Commission of the Commission of the Commission of the Commission of the Commission of the Commission of the Commission of the Commission of the Commission of the Commission of the Commission of the Commission of the Commission of the Commission of the Commission of the Commission of the Commission of the Commission of the Commission of the Commission of the Commission of the Commission of the Commission of the Commission of the Commission of the Commission of the Commission of the Commission of the Commission of the Commission of the Commission of the Commission of the Commission of the Commission of the Commission of the Commission of the Commission of the Commission of the Commission of the Commission of the Commission of the Commission of the Commission of the Commission of the Commission of the Commission of the Commission of the Commission of the Commission of the Commission of the Commission of the Commission of the Commission of the Commission of the Commission of the Commission of the Commission of the Commission of the Commission of the Commission of the Commission of the Commission of the Commission of the Commission of the Commission of the Commission of the Commission of the Commission of the Commission of the Commission of the Commission of the Commission of the Commission of the Commission of the Commission of the Commission of the Commission of the Commission of the Commission of the Commission of the Commission of the Commission of the Commission of the Commission of the Commission of the Commission of the Commission of the Commission of the Commission of the Commission of the Commission of the Commission of the Commission of the Commission of the Commission of the Commission of the Commission o
		cultural DistBict to Urban			Said Motion died for lack of a second.	85	
		Residential District a Tract of Land Being Lots 18 & 19 of			RADIO EQUIPMENT FOR SHERIFF'S DEPT	. io	
***********		the Leonard Hamil Subdivision.	31		Motion-To-authorize the County Manager to readvertise for the		
		REID, CLAUDE-N.:  Resolution-Rezoning from Agri-			Radio Equipment for the		
		cultural District to Urban			Sheriff's Dept.(Adopted) RCA WALKIE-TALKIES FOR SHERIFF'S D	_ 85 ЕРТ •	Constitution, Marie Constitution of the Constitution of the Constitution of the Constitution of the Constitution of the Constitution of the Constitution of the Constitution of the Constitution of the Constitution of the Constitution of the Constitution of the Constitution of the Constitution of the Constitution of the Constitution of the Constitution of the Constitution of the Constitution of the Constitution of the Constitution of the Constitution of the Constitution of the Constitution of the Constitution of the Constitution of the Constitution of the Constitution of the Constitution of the Constitution of the Constitution of the Constitution of the Constitution of the Constitution of the Constitution of the Constitution of the Constitution of the Constitution of the Constitution of the Constitution of the Constitution of the Constitution of the Constitution of the Constitution of the Constitution of the Constitution of the Constitution of the Constitution of the Constitution of the Constitution of the Constitution of the Constitution of the Constitution of the Constitution of the Constitution of the Constitution of the Constitution of the Constitution of the Constitution of the Constitution of the Constitution of the Constitution of the Constitution of the Constitution of the Constitution of the Constitution of the Constitution of the Constitution of the Constitution of the Constitution of the Constitution of the Constitution of the Constitution of the Constitution of the Constitution of the Constitution of the Constitution of the Constitution of the Constitution of the Constitution of the Constitution of the Constitution of the Constitution of the Constitution of the Constitution of the Constitution of the Constitution of the Constitution of the Constitution of the Constitution of the Constitution of the Constitution of the Constitution of the Constitution of the Constitution of the Constitution of the Constitution of the Constitution of the Constitution of the Constitution of the Constitution of the Consti
		Residential District A Tract o Land Being a Part of the NE ½	f		Resolution-Accepting-Bid-of		
		of Section 1, Township 6,	<u> </u>		RCA for Tow Walkie-Talkies for the Sheriff's Dept. in the		
	a	N. or Two S., Range 3, West of			Amount-of-\$1,361.40.	<u>     85                               </u>	
		the Basis Line Ocoee District	32		REGISTER-DOROTHY P. BRAMMER:		
		Resolution-Proposal to Regulat	e		Report for November, 1970.  January 20, 1971	<del></del> 90-	
		the Holding of "Rock Festivals"			REGISTER-DOROTHY P. BRAMMER:		·
						-107. <b>-</b> B.	
		Planning Commission for Study			RAMSEY, DAVID MCO. CT. CLK.:  Report for December, 1970.	107-F	
	/m	-&-Recommendation.	33		ROBBS, HERBERT, JR.:		
		RAMSEY, DAVID M CO. CT. CLK.:  Report for September, 1970.	47		Resolution-Setting the Terms		
	ļ,	Report for October, 1970.	48		of Service for Members of the		e
***************************************	<u>.                                    </u>	November 18, 1970			Providing for the Appointment	•	
		RILEY, DONALD E. & CHARLOTTE:  Resolution-Authority to Accept	-		of its Chairman. (2 years) February 3, 1971	107	
-		Offer of Donald E. Riley &	· . <del></del>		RHODES, MRS. L. W., SR.:		·
·		hcase Lots 86 to 897 Ward 14,			Rezoning from Rural Residenti	al	( The second second second second second second second second second second second second second second second second second second second second second second second second second second second second second second second second second second second second second second second second second second second second second second second second second second second second second second second second second second second second second second second second second second second second second second second second second second second second second second second second second second second second second second second second second second second second second second second second second second second second second second second second second second second second second second second second second second second second second second second second second second second second second second second second second second second second second second second second second second second second second second second second second second second second second second second second second second second second second second second second second second second second second second second second second second second second second second second second second second second second second second second second second second second second second second second second second second second second second second second second second second second second second second second second second second second second second second second second second second second second second second second second second second second second second second second second second second second second second second second second second second second second second second second second second second second second second second second second second second second second second second second second second second second second second second second second second second second second second second second second second second second second second second second second second second second sec
		Pickens Subdivision as shown		- <del></del>	& Agricultural Districts to Local Business District a Tra	ct	
		in-Plat-Bk2,_Pl, in_the				,	
		Register's Office of Hamilton County, Tenn. in the Amount			and Lot 2 of the John Rawlsto	n 108	-
		of \$327.91.	51		RCA ARADIOS FOR SHERIFF'S DEPT.:		
		RIVERS, WM. O., JR. & DEHAVILLAND			Resolution-Accepting Bid of		
		Offer of Wm. O. Rivers, Jr.,			RCA for 19-Two-Way-Radio Units for the Hamilton County	7	
·· <del>- • • • • • • •</del> •		& wife, DeHavilland Rivers to			Sheriff's Department in the		
····		Purchase Lot 18, Bl. 21, Ward 12, Stratton Sub., as shown			Amount_of_\$10,560.20 February 17, 1971	_111_	
		in Plat Bk, P,;	·		REPORTS ACCEPTED:		
	<b> </b>	Lot 53, Ward 12, Miss. Park Resub., as shown in Plat Bk.			Motion-that the Reports of the various County Officials		
		Resub., as shown in Plat Bk.			& County Institutions be		
20 m		14, P.S. Griffith Sub., as			accepted.	118	
		shown in Plat Bk. 3, P 46 &Lot-63, Ward-12, Mission-Pl					
• ,,,,,,		Lot-63, Ward-12, Mission Pl Resub. as shown in Plat Bk. 6					67
4.				, , , , , , , , , , , , , , , , , , ,			

				1			
		March 3, 1971			August 4, 1971		
		REPORTS ACCEPTED:		:	RANKIN, B. LAMAR, TRUSTEE:		
		Motion-that the Reports of the various County Officials &			Resolution-Rezoning-from-Agri		
		County-Institutions-be-accepted			cultural to Local Business Dis- trict a Tract of Land Located		
	<u> </u> !	treat same as read, approved, made a matter of record & filed	134		at_the_SW_Intersection_of_I=24_	330	
		(PHOTOSTATS_ON_PP135=153)	<u> </u>		& Park Road. -RIDGELAND-TERRACE:	290	
		RAMSEY, DAVID MCO. CT. CLK.:  Report for February, 1971.	-145	(————	Resolution-Authority to Accept Offer of Jas. B. Williams &	 	,
		REGISTER-DOROTHY P. BRAMMER: Report for January, 1971.	151		wife,-Alice-R.Williams,-&-Jas		
		March 17, 1971			H. Dill, Sr., & wife, Betty M. Dill to purchase Lots 6 & 26,		
		RANDOLPH, C. W., JR.:  Resolution-Authority to Accept			Block B, Ridgeland Terrace,		
		Offer of C. W. Randolph, Jr.			Ward 13, as shown in Plat Bk.		
		to Purchase Lots 2 & 6, Block NDel-Ray-Park, as-shown-in-			Office of Hamilton County,		
		Plat Bk. 11, P. 15, in the			Tenn. in the Amount of \$150.00.	301	
		Register's Office of Hamilton County, Tenn., in the Amount			Resolution-Authority to Accept		
		of \$262.52.	157		Offer of Leonard Deforest Arnold & wife, Virginia Arm-		
		RYALL SPRINGS:			strong Arnold, & L. D. Arnold,		
		Motion-Authorizing the County			Trustee, to Purchase Lot 77, Ward 13, Ruoff's #2 Addition,		
		Manager_and_County_Engineer_to restore a small Roadside Park			Reeves Tax #142-12-1, as shown		
		at Ryall Springs as a place			in-Plat-Bk6,-P57,-in-the- Register's Office of Hamilton	<del></del>	
		for picnic tables and recreati	on 161		Co., Tenn., in the Amount of		
		REGISTER-DOROTHY-P-BRAMMER:	165		\$500.00.  REGISTER-DOROTHY P. BRAMMER:	_303	
		Report for February, 1971.  April 7, 1971			Report for June, 1971	309-1	<b>1</b>
		RESIGNATION OF COUNTY MANAGER AND COUNTY MAINTENANCE SUPERVISOR:			Report for July, 1971 RAMSEY, DAVID M CO. CT. CLK.:	309-	<u> </u>
		Motion-To-Accept-the-resigna-			Report for June, 1971	309-	-
/ <del></del>		tions of County Manager Raymon L. Proctor & County Maintenance			Report for July, 1971 September-1, 1971	309-	X 
,		Supervisor_Stewart_MCrowe			RESOLUTIONS DEFERRED:  Motion-To defer any action on		ļ
		effective Apr. 20, 1971.	173		Resolution_#95_(North_Hill		
		REPORTS ACCEPTED:  Motion-To-accept-the-Reports-			Land Company) for 30 days, which will be the meeting on Oct. 1,	h	
		of the varioud County Official	ls		1971. (No one being present to		
		and County Institutions.  RAMSEY, DAVID MCO. CT. CLK.:	180		represent said land company.)  Motion-To-pass-and-defer-any	320	
		Report for March, 1971 April-21, 1971	181-	H	action on Resolution #101		
		RIGHT-OF-WAY ON EAST BRAINERD ROAD	1		(Kenneth Irwin) for 30 days. (Mr. Irwin not being present).	322	
		Resolution-Authorizing County Judge_to_Exercise_Certain			Motion-To pass and defer any		
		Options for Right-of-way on			action on Resolution #109 (Sub- urban Homes) to rezone, for		
		East-Brainerd-Road. (Mrs. Matie W. Wilson			sixty (60) days. (No one being		.
		(Mrs. T. J. McKinney		· · ·	present_to_represent_said_Sub_ urban Homes).	322	-
*		REGISTER-DOROTHY P. BRAMMER:	-186		Motion-To pass and defer any		
		Report for March, 1971.	⁻ 198		action on Resolution #110 (Suburban Homes) to rezone, for		
		May_5,_1971ROBERTS, DALTON:			thirty (30) days. (No one being	l 1	
		Motion-that Mr. Dalton Robert		·	present to represent said Sub- urban Homes).	322	
		be employed as County Manager at the same salary as the	i		RANDALL COURT: To Declare Randall Court a		
		former-Manager-(\$16,500-per-	<b>  </b>		District Road.	329	
		year). May 19, 1971	207		Sept. 15, 1971 (2:00 P.M.) RHODES, MRS. PHILLIP:		
		RAMSEY, DAVID M.: CO. CT. CLK.:			Motion-that Mrs. PhillipeRhodes be named to the Juvenile Court		
	<u>-</u>	Report for April, 1971.  June-2, 1971	221		Commission_to_replace_MrArvir	h	
		RESIGNATION OF COUNTY AUDITOR			Reingold who resigned, effective	ve	
		(MR. HARRY G. CARPENTER):  Judge Frost notified the Cour	nty_		Sept. 7, 1971. REGIONAL HEALTH CENTER PARKING FACIL	T377	<b>5:</b>
		Council that on June 1, 1971	1 11		Motion-To authorize the CountyLegal-Deptto-take-legal-action		
		Mr. Harry G. Carpenter, Count Auditor, tendered his resig-	. –		if necessary to acquire for	)11	
		nation, to be effective June			parking facilities for the Regional Health Center the		
		15, 1971., June 16, 1971	-244		property located at the sw		
		REGISTER-DOROTHY P. BRAMMER:	256		corner of East 3rd Street & Palmetto Street.	381	
		RAMSEY, DAVID M REGISTER:	256		RESOLUTION (RE: PERMITS & POSTING OF		
			263	ga ann agus agus agus agus agus agus agus agus	BOND) AMENDED: Resolution-To Amend the Reso-		
		RESOLUTION-DEFERRED ACTION:	, <del></del>	**************************************	lution Passed-on-Aug4,-1971- to Require Permits & Posting o	 F	
		Motion-To-defer any action			Bonds Thru the County Engineer	s	
		on Resolution to Rezone (#65-Jack Crittenton) for	ı <del>  </del>		Office by all Persons, firms of Corporations Prior to any Exca		
		thirty (30) days.	283	, - <del></del>	vations being made in a Co. Ro	ad:	
	!				To Provide Sepcifications & Relations for Reapirs: To Provid	gu- e	63
					for Forfeiture of Bond: & to P	rovid	e c.
1)	A '		, 1	i ''	<u> </u>		l

					•		
		Sept. 15, 1971 (2:00 P.M.)					
		(Continued) REGISTER-DOROTHY P. BRAMMER: Report for August, 1971.					
-		·	393				
			e		<u>v 2</u>		
			·6				
	·- <del></del>						
· <del></del>		· · · · · · · · · · · · · · · · · · ·					
		<u></u>	a <del>rin i sin anainsi mata</del>				
***************************************		t					
			5				
				<del>-</del>			
E		-		•			
			<del></del>			• =	
			<del></del>		•		
					•	3 <del>771-10-11-10-11-11-11-11-11-11-11-1</del> -1	
		,					
		·					
			\$ <del>70 at a la calla de la calla</del> l				
			.2				,
. , , , , , , , , , , , , , , , , , , ,							
a deservir recto			·			: a	
4 ( <b>94</b> 02) <b></b>			· · · · · · · · · · · · · · · · · · ·	· • • • • • • • • • • • • • • • • • • •			
			·				
·		•				)	
			< <del>, 1,000                                </del>				
to make any and the		<u> </u>	yout.				
		<u> </u>					
				· <del></del>			
£ 1-10-1-1			•	»			
10 dansar 100 minutes			- C <del></del>	· Lagranger	•		
					· .		
<del></del>			· · · · · · · · · · · · · · · · · · ·			i	
				,			.,
,							
				•			
100 111000 1110 1110 1110 1110 1110 11	. , Samue - 1-6 P (1998)   . , , , , , , , , , , , , , , , , , , ,		Carrent and Carrent and Carrent and Carrent and Carrent and Carrent and Carrent and Carrent and Carrent and Carrent and Carrent and Carrent and Carrent and Carrent and Carrent and Carrent and Carrent and Carrent and Carrent and Carrent and Carrent and Carrent and Carrent and Carrent and Carrent and Carrent and Carrent and Carrent and Carrent and Carrent and Carrent and Carrent and Carrent and Carrent and Carrent and Carrent and Carrent and Carrent and Carrent and Carrent and Carrent and Carrent and Carrent and Carrent and Carrent and Carrent and Carrent and Carrent and Carrent and Carrent and Carrent and Carrent and Carrent and Carrent and Carrent and Carrent and Carrent and Carrent and Carrent and Carrent and Carrent and Carrent and Carrent and Carrent and Carrent and Carrent and Carrent and Carrent and Carrent and Carrent and Carrent and Carrent and Carrent and Carrent and Carrent and Carrent and Carrent and Carrent and Carrent and Carrent and Carrent and Carrent and Carrent and Carrent and Carrent and Carrent and Carrent and Carrent and Carrent and Carrent and Carrent and Carrent and Carrent and Carrent and Carrent and Carrent and Carrent and Carrent and Carrent and Carrent and Carrent and Carrent and Carrent and Carrent and Carrent and Carrent and Carrent and Carrent and Carrent and Carrent and Carrent and Carrent and Carrent and Carrent and Carrent and Carrent and Carrent and Carrent and Carrent and Carrent and Carrent and Carrent and Carrent and Carrent and Carrent and Carrent and Carrent and Carrent and Carrent and Carrent and Carrent and Carrent and Carrent and Carrent and Carrent and Carrent and Carrent and Carrent and Carrent and Carrent and Carrent and Carrent and Carrent and Carrent and Carrent and Carrent and Carrent and Carrent and Carrent and Carrent and Carrent and Carrent and Carrent and Carrent and Carrent and Carrent and Carrent and Carrent and Carrent and Carrent and Carrent and Carrent and Carrent and Carrent and Carrent and Carrent and Carrent and Carrent and Carrent and Carrent and Carren	mar. or 44			ملہ
***							W.

		RESOLUTIONS			RESOLUTIONS		
		October 7, 1970			October 7, 1970 (Con't.)		
		RESOLUTION:A-Resolution&to-Amend-a-Regula-			RESOLUTION: Authority to Accept Offer of	:	
	·	tion Entitled: "A Regulation for Air Conservation and the Pre-		C	Carl L. Gibson to Purchase Lot ——22, Ward-12, Martin's-Add-of—		
		vention: Abatement And Control_		·	Glass Farm, Reeves Tax #20-7-9, as shown in Plat Bk. 1, P. 40,	. <del></del>	
	·	of Air Pollution: Creating an Air Pollution Control Authority		· ·	in_the_Register's_Office_of Hamilton County, Tenn. in the		
	.r	and Prescribing its Powers and Duties; and Establishing Stand-		c	Amount of \$201.00.	6	
`		ards, Rules-and-Regulations-for the Abatement and Control of			RESOLUTION: Authority to Accept Offer of		
		Air Pollution And Porviding Penalties_for_Violations_Thereon	1		Frank-L. Raymore-to-Purchase  Lots 9 through 13, Chattanooga	·	
		RESOLUTION: Standards for Selection and			Land Company, Division #4, Ward		
		Training of Police Officers and			shown in Plat Bk. 8, P. 2, in the Register's Office of Hamil-		
		Deputy Sheriffs in AccordanceWith-Chapter-575Public-Acts			ton County, Tenn. in the Amount		
		of 1970. RESOLUTION:			of \$400.00. RESOLUTION:	6	
	·	To_Declare_Harley_Lane_A_Distric	t		Authority to Accept Offer of Carl L. Gibson to Purchase Lot	·	
		-RESOLUTION:			South-50-of-3,-Ward-18,-AM Johnson Est. Plan, Reeves Tax	·· <del>······</del> >	
		To Declare Newman Green Dane A District Road.	2		#171-1-15, as shown in Plat Bk. 12, P. 51, in the Register's	<del></del>	
	S	-RESOLUTION:			Office of Hamilton County,		
		Between Two Lots. RESOLUTION: `	2		Tenn: in the Amount of \$101.00. RESOLUTION:		
		Authority to Grant Ten Thousand Dollars (\$10,000.00) Maximum			Authority to Accept Offer of William-HLewis,-Sr.,-to-Pur-	- <del></del> -	
	·	Exemption From Taxes on the Prop	 		chase Reeves Tax #184-1-3, Being 4 Acres More or Less and		
		erty of James M. Moore inAccordance-with-Tennessee-Code-			Bordering on the Tennessee-		<u> </u>
	d <u></u>	Annotated 67-509 With Amendments Adding Exemptions to Disabled	·		Georgia State Line St. Elmo, as shown in Plat Book J-19, P. 31,	1	
		Veterans,_and_to_Void_Resolution Dated April 2, 1969.	3	. <u>.</u>	in the Register's Office of Hamilton County, Tenn. in the		
		RESOLUTION: 'Accepting Bid of Forrest Cate			Amount-of-\$304.00.	8	
		Ford, Inc. for Seven (7) New			Authority to Accept Offer of Z.T.Crisp_and_wife, Frances		
		l97l-Model-Automobiles-for-the- Sheriff's Dept. in the Amount			Crisp to Purchase Lot 440, E.		
		of \$19,868.97. RESOLUTION:	4		Highlands, Ward 2, Reeves Tax #44C-11-16, as shown in Plat		
		Accepting Bid of Allison Motor & Equipment Company for (3) 1971			Bk. 8, P. 26, in the Register's Office-of-Hamilton-County,		
	· · · · · · · · · · · · · · · · · · ·	GMC ½ ton Pick-up Trucks for the Highway & Maintenance Department		•	Tenn. in the Amount of \$300.00. RESOLUTION:	8	
	:	in_the_Amount_of_\$7296.00	_4_		Authority to Accept Offer of Wilma Louise Bush to Purchase	; <del></del>	: <u></u> .
	Carte to the Carte to the Carte to the Carte to the Carte to the Carte to the Carte to the Carte to the Carte to the Carte to the Carte to the Carte to the Carte to the Carte to the Carte to the Carte to the Carte to the Carte to the Carte to the Carte to the Carte to the Carte to the Carte to the Carte to the Carte to the Carte to the Carte to the Carte to the Carte to the Carte to the Carte to the Carte to the Carte to the Carte to the Carte to the Carte to the Carte to the Carte to the Carte to the Carte to the Carte to the Carte to the Carte to the Carte to the Carte to the Carte to the Carte to the Carte to the Carte to the Carte to the Carte to the Carte to the Carte to the Carte to the Carte to the Carte to the Carte to the Carte to the Carte to the Carte to the Carte to the Carte to the Carte to the Carte to the Carte to the Carte to the Carte to the Carte to the Carte to the Carte to the Carte to the Carte to the Carte to the Carte to the Carte to the Carte to the Carte to the Carte to the Carte to the Carte to the Carte to the Carte to the Carte to the Carte to the Carte to the Carte to the Carte to the Carte to the Carte to the Carte to the Carte to the Carte to the Carte to the Carte to the Carte to the Carte to the Carte to the Carte to the Carte to the Carte to the Carte to the Carte to the Carte to the Carte to the Carte to the Carte to the Carte to the Carte to the Carte to the Carte to the Carte to the Carte to the Carte to the Carte to the Carte to the Carte to the Carte to the Carte to the Carte to the Carte to the Carte to the Carte to the Carte to the Carte to the Carte to the Carte to the Carte to the Carte to the Carte to the Carte to the Carte to the Carte to the Carte to the Carte to the Carte to the Carte to the Carte to the Carte to the Carte to the Carte to the Carte to the Carte to the Carte to the Carte to the Carte to the Carte to the Carte to the Carte to the Carte to the Carte to the Carte to the Carte to the Carte to the Carte to the Carte to the Carte to the Carte to the Carte	Authority to Grant Ten Thousand			Lot-31,-Block-2,-Ward-18, Johnson's Revised Addition to		
	~ <del></del>	Dollars_(\$10,000.00) Maximum Exemption from Taxes on the Prop			St.Elmo, Reeves Tax #171-12-3,	·: <del></del>	
		erty of James M. Moore in Accord ance with Tenn. Code Annotated			as shown in Plat Book 5, Page 6, in the Register's Office	• • • • •	
·		67-509 with Amendments Adding Exemptions_to_Disabled_Veterans,			of Hamilton County; Tenn. in the Amount of \$350.00.	9	
	4	and to Void Resolution Dated April 2, 1969.			RESOLUTION:		
	· · · · · · · · · · · · · · · · · · ·	RESOLUTION:	3		Jesse L. McCants to Purchase  Lot North 7 feet of 3, E.E.	: <del></del> -	
	· · · · · · · · · · · · · · · · · · ·	Accepting Bid of Forrest Cate Ford, Inc. for Seven (7) New			Land Company #1, Reeves Tax #142-19-23, as shown in Plat		<b> </b>
·	3 <del>-4</del>	1971 Model Automobiles for the Sheriff's Dept. in the Amount of			Bk. 2, P. 22, in the Register's	<i>*</i>	
	? <del></del>	======================================	_4_	14	Office of Hamilton County, Tenn. in the Amount of \$50.00.	9	
	×	Accepting Bid of Allison Motor & Equipment Co. for (3) 1971			-RESOLUTION: Authority to Accept Offer of	( <del>72.40.870.242</del> )	
		GMC ½ ton Pick-up Trucks for the			Arnold W. Beyer and wife,  Carolyn_Stephens_Beyer_to_Pur-		
		Highway and Maintenance Depart- ments in the Amount of \$7296.00.	_4		chase Lots 21 & 22, Bl. 27, Ward 17, C.L.L.I. RY #1,		
		RESOLUTION:Accepting Bid of Forrest Cate	************************		Reeves_Tax_#30-8-1 & #30-8-2,		
		Ford, Inc. for One (1) 1971 One Ton Rated Panel Van Truck for			as shown in Plat Book 3, P. 33, in the Register's Office of		
		the Maintenance Dept. in the Amount of \$2521.17.	5		Hamilton County, Tenn. in the Amount of \$403.32.	10	1 3.
		RESOLUTION:	J		- RESOLUTION: Authority to Accept Offer of		
		Authority_to_Accept_Offer_of Dewitt T. Sneed, Jr. & wife,		*	Herschel Hawkins and wife,		
		Nancy Elizabeth Sneed to Purchas Lot 11, Ward 15, Engerts S.	e		Lot 23, Block 5, Ward 12,		
· · · · · · · · · · · · · · · · · · ·		Ildewild, Reeves Tax #107-8-2, as shown in Plt. Bk. 9, P. 6, in			Cherokee Park, Reeves Tax #51-4-18, as shown in Plat Bk.		-
		the Register's Office of Hamilto County, Tenn. in the Amount of	n 		14, P. 8, in the Register's Office of Hamilton County, Tennessee in the Amount of	t a the Master (	:1
	******************	\$251.00.	5		Tennessee in the Amount of	11	61
(1) (1) (1) (1) (1) (1) (1) (1) (1) (1)	ν	•			•		

Detable 7, 1970 (Con*L.)  Detables 7, 1970 (Con*L.)  Detables 7, 1970 (Con*L.)  Detables 7, 1970 (Con*L.)  Detables 7, 1970 (Con*L.)  L. Hanlet on vice, Dainey L.  Gatter (Parcisland to 127, 3).  Cont immediate the sensity of the sensity of the sensity of the sensity of the sensity of the sensity of the sensity of the sensity of the sensity of the sensity of the sensity of the sensity of the sensity of the sensity of the sensity of the sensity of the sensity of the sensity of the sensity of the sensity of the sensity of the sensity of the sensity of the sensity of the sensity of the sensity of the sensity of the sensity of the sensity of the sensity of the sensity of the sensity of the sensity of the sensity of the sensity of the sensity of the sensity of the sensity of the sensity of the sensity of the sensity of the sensity of the sensity of the sensity of the sensity of the sensity of the sensity of the sensity of the sensity of the sensity of the sensity of the sensity of the sensity of the sensity of the sensity of the sensity of the sensity of the sensity of the sensity of the sensity of the sensity of the sensity of the sensity of the sensity of the sensity of the sensity of the sensity of the sensity of the sensity of the sensity of the sensity of the sensity of the sensity of the sensity of the sensity of the sensity of the sensity of the sensity of the sensity of the sensity of the sensity of the sensity of the sensity of the sensity of the sensity of the sensity of the sensity of the sensity of the sensity of the sensity of the sensity of the sensity of the sensity of the sensity of the sensity of the sensity of the sensity of the sensity of the sensity of the sensity of the sensity of the sensity of the sensity of the sensity of the sensity of the sensity of the sensity of the sensity of the sensity of the sensity of the sensity of the sensity of the sensity of the sensity of the sensity of the sensity of the sensity of the sensity of the sensity of the sensity of the sensity of the sensity of the s				R			j	
MEGOLITION:  Mindret and wife, Dalasey 1.  Medicition and wife, Dalasey 3.  Medicition and and an advantage 3.  Medicition and an advantage 3.  Medicition and an advantage 3.  Medicition and an advantage 3.  Medicition and an advantage 3.  Medicition and an advantage 3.  Medicition and an advantage 3.  Medicition and an advantage 3.  Medicition and an advantage 3.  Medicition and an advantage 3.  Medicition and an advantage 3.  Medicition and an advantage 3.  Medicition and an advantage 3.  Medicition and an advantage 3.  Medicition and an advantage 3.  Medicition and an advantage 3.  Medicition and an advantage 3.  Medicition and an advantage 3.  Medicition and an advantage 3.  Medicition and an advantage 3.  Medicition and an advantage 3.  Medicition and an advantage 3.  Medicition and an advantage 3.  Medicition and an advantage 3.  Medicition and an advantage 3.  Medicition and an advantage 3.  Medicition and an advantage 3.  Medicition and an advantage 3.  Medicition and an advantage 3.  Medicition and an advantage 3.  Medicition and an advantage 3.  Medicition and an advantage 3.  Medicition and an advantage 3.  Medicition and an advantage 3.  Medicition and an advantage 3.  Medicition and an advantage 3.  Medicition and an advantage 3.  Medicition and an advantage 3.  Medicition and an advantage 3.  Medicition and an advantage 3.  Medicition and an advantage 3.  Medicition and an advantage 3.  Medicition and an advantage 3.  Medicition and an advantage 3.  Medicition and an advantage 3.  Medicition and an advantage 3.  Medicition and an advantage 3.  Medicition and an advantage 3.  Medicition and an advantage 3.  Medicition and an advantage 3.  Medicition and an advantage 3.  Medicition and an advantage 3.  Medicition and an advantage 3.  Medicition and an advantage 3.  Medicition and an advantage 3.  Medicition and an advantage 3.  Medicition and an advantage 3.  Medicition and an advantage 3.  Medicition			RESOLUTIONS	<b>/</b> /		RESOLUTIONS		
Anthority, to Accept Offer of A. F. Resolution Remaining the Renil to The Renil to The Renil to The Renil to The Renil to The Renil to The Renil to The Renil to The Renil to The Renil to The Renil to The Renil to The Renil to The Renil to The Renil to The Renil to The Renil to The Renil to The Renil to The Renil to The Renil to The Renil to The Renil to The Renil to The Renil to The Renil to The Renil to The Renil to The Renil to The Renil to The Renil to The Renil to The Renil to The Renil to The Renil to The Renil to The Renil to The Renil to The Renil to The Renil to The Renil to The Renil to The Renil to The Renil to The Renil to The Renil to The Renil to The Renil to The Renil to The Renil to The Renil to The Renil to The Renil to The Renil to The Renil to The Renil to The Renil to The Renil to The Renil to The Renil to The Renil to The Renil to The Renil to The Renil to The Renil to The Renil to The Renil to The Renil to The Renil to The Renil to The Renil to The Renil to The Renil to The Renil to The Renil to The Renil to The Renil to The Renil to The Renil to The Renil to The Renil to The Renil to The Renil to The Renil to The Renil to The Renil to The Renil to The Renil to The Renil to The Renil to The Renil to The Renil to The Renil to The Renil to The Renil to The Renil to The Renil to The Renil to The Renil to The Renil to The Renil to The Renil to The Renil to The Renil to The Renil to The Renil to The Renil to The Renil to The Renil to The Renil to The Renil to The Renil to The Renil to The Renil to The Renil to The Renil to The Renil to The Renil to The Renil to The Renil to The Renil to The Renil to The Renil to The Renil to The Renil to The Renil to The Renil to The Renil to The Renil to The Renil to The Renil to The Renil to The Renil to The Renil to The Renil to The Renil to The Renil to The Renil to The Renil to The Renil to The Renil to The Renil to The Renil to The Renil to The Renil to The Renil to The Renil to The Renil to The Renil to The Renil to The Renil to The Renil to The Renil to			October 7, 1970 (Con't.)	·		October 21, 1970		•
O. Santer and wide, Dakey i.  Same of the control of the control of the control of the control of the control of the control of the control of the control of the control of the control of the control of the control of the control of the control of the control of the control of the control of the control of the control of the control of the control of the control of the control of the control of the control of the control of the control of the control of the control of the control of the control of the control of the control of the control of the control of the control of the control of the control of the control of the control of the control of the control of the control of the control of the control of the control of the control of the control of the control of the control of the control of the control of the control of the control of the control of the control of the control of the control of the control of the control of the control of the control of the control of the control of the control of the control of the control of the control of the control of the control of the control of the control of the control of the control of the control of the control of the control of the control of the control of the control of the control of the control of the control of the control of the control of the control of the control of the control of the control of the control of the control of the control of the control of the control of the control of the control of the control of the control of the control of the control of the control of the control of the control of the control of the control of the control of the control of the control of the control of the control of the control of the control of the control of the control of the control of the control of the control of the control of the control of the control of the control of the control of the control of the control of the control of the control of the control of the control of the control of the control of the control of the control of the control of the control o								
Member for Purchaser Lor. 17 at. 2.  2. Parel 13, Activation 1881.  1. 1-Plate Nov. 4-P-P-2-5-1-the Register's Office of feasiton County, Team. In the Amount of County, Team. 1 the Amount of County, Team. 1 the Amount of County, Team. 1 the Amount of County, Team. 1 the Amount of County, Team. 1 the Amount of County, Team. 1 the Amount of County, Team. 1 the Amount of County, Team. 1 the Amount of County, Team. 1 the Amount of County, Team. 1 the Amount of County, Team. 1 the Amount of County, Team. 1 the Amount of County, Team. 1 the Amount of County, Team. 1 the Amount of County, Team. 1 the Amount of County, Team. 1 the Amount of County, Team. 1 the Amount of County, Team. 1 the Amount of County, Team. 1 the Amount of County, Team. 1 the Amount of County, Team. 1 the Amount of County, Team. 1 the Amount of County, Team. 1 the Amount of County, Team. 1 the Amount of County, Team. 1 the Amount of County, Team. 1 the Amount of County, Team. 1 the Amount of County, Team. 1 the Amount of County, Team. 1 the Amount of County, Team. 1 the Amount of County, Team. 1 the Amount of County, Team. 1 the Amount of County, Team. 1 the Amount of County, Team. 1 the Amount of County, Team. 1 the Amount of County, Team. 1 the Amount of County, Team. 1 the Amount of County, Team. 1 the Amount of County, Team. 1 the Amount of County, Team. 2 the County Team. County, Team. 2 the County Team. County, Team. 1 the Amount of County, Team. 2 the County Team. County, Team. 2 the County Team. County, Team. 2 the County Team. County, Team. 2 the County Team. County, Team. 2 the County Team. County, Team. 2 the County Team. County, Team. 2 the County Team. County, Team. 3 the Amount of County, Team. 3 the Amount of County, Team. 3 the Amount of County, Team. 3 the County, Team. 3 the County County Team. 5 the County County Team. 5 the County County Team. 5 the County County Team. 5 the County County Team. 5 the County County Team. 5 the County County Team. 5 the County County Team. 5 the County County Team. 5 the County County Team. 5 th		<del>,,,,,,,,,,,,,,,,,,,,,,,,,,,,,,,,,,,,,</del>				ton County Zoning Regulations to	•	
Service Tax #127-2-10A, to shown   Service Tax #127-2-10A, to shown   Service Tax #127-2-10A, to shown   Service Tax #127-2-10A, to shown   Service Tax #127-2-10A, to shown   Service Tax #127-2-10A, to shown   Service Tax #127-2-10A, to shown   Service Tax #127-2-10A, to shown   Service Tax #127-2-10A, to shown   Service Tax #127-2-10A, to shown   Service Tax #127-2-10A, to shown   Service Tax #127-2-10A, to shown   Service Tax #127-2-10A, to shown   Service Tax #127-2-10A, to shown   Service Tax #127-2-10A, to shown   Service Tax #127-2-10A, to shown   Service Tax #127-2-10A, to shown   Service Tax #127-2-10A, to shown   Service Tax #127-2-10A, to shown   Service Tax #127-2-10A, to shown   Service Tax #127-2-10A, to shown   Service Tax #127-2-10A, to shown   Service Tax #127-2-10A, to shown   Service Tax #127-2-10A, to shown   Service Tax #127-2-10A, to shown   Service Tax #127-2-10A, to shown   Service Tax #127-2-10A, to shown   Service Tax #127-2-10A, to shown   Service Tax #127-2-10A, to shown   Service Tax #127-2-10A, to shown   Service Tax #127-2-10A, to shown   Service Tax #127-2-10A, to shown   Service Tax #127-2-10A, to shown   Service Tax #127-2-10A, to shown   Service Tax #127-2-10A, to shown   Service Tax #127-2-10A, to shown   Service Tax #127-2-10A, to shown   Service Tax #127-2-10A, to shown   Service Tax #127-2-10A, to shown   Service Tax #127-2-10A, to shown   Service Tax #127-2-10A, to shown   Service Tax #127-2-10A, to shown   Service Tax #127-2-10A, to shown   Service Tax #127-2-10A, to shown   Service Tax #127-2-10A, to shown   Service Tax #127-2-10A, to shown   Service Tax #127-2-10A, to shown   Service Tax #127-2-10A, to shown   Service Tax #127-2-10A, to shown   Service Tax #127-2-10A, to shown   Service Tax #127-2-10A, to shown   Service Tax #127-2-10A, to shown   Service Tax #127-2-10A, to shown   Service Tax #127-2-10A, to shown   Service Tax #127-2-10A, to shown   Service Tax #127-2-10A, to shown   Service Tax #127-2-10A, to shown   Service Tax #127-2-10A, to shown   Service Tax #1			Hamler to Purchase Lot 13, Bl.		. 15	·		•
Register's Office of Hemilton   County, Fenn. In the Amount of \$185.00.   In the Amount of \$185.00.   Second of \$185.00.   Second of \$185.00.   Second of \$185.00.   Second of \$185.00.   Second of \$185.00.   Second of \$185.00.   Second of \$185.00.   Second of \$185.00.   Second of \$185.00.   Second of \$185.00.   Second of \$185.00.   Second of \$185.00.   Second of \$185.00.   Second of \$185.00.   Second of \$185.00.   Second of \$185.00.   Second of \$185.00.   Second of \$185.00.   Second of \$185.00.   Second of \$185.00.   Second of \$185.00.   Second of \$185.00.   Second of \$185.00.   Second of \$185.00.   Second of \$185.00.   Second of \$185.00.   Second of \$185.00.   Second of \$185.00.   Second of \$185.00.   Second of \$185.00.   Second of \$185.00.   Second of \$185.00.   Second of \$185.00.   Second of \$185.00.   Second of \$185.00.   Second of \$185.00.   Second of \$185.00.   Second of \$185.00.   Second of \$185.00.   Second of \$185.00.   Second of \$185.00.   Second of \$185.00.   Second of \$185.00.   Second of \$185.00.   Second of \$185.00.   Second of \$185.00.   Second of \$185.00.   Second of \$185.00.   Second of \$185.00.   Second of \$185.00.   Second of \$185.00.   Second of \$185.00.   Second of \$185.00.   Second of \$185.00.   Second of \$185.00.   Second of \$185.00.   Second of \$185.00.   Second of \$185.00.   Second of \$185.00.   Second of \$185.00.   Second of \$185.00.   Second of \$185.00.   Second of \$185.00.   Second of \$185.00.   Second of \$185.00.   Second of \$185.00.   Second of \$185.00.   Second of \$185.00.   Second of \$185.00.   Second of \$185.00.   Second of \$185.00.   Second of \$185.00.   Second of \$185.00.   Second of \$185.00.   Second of \$185.00.   Second of \$185.00.   Second of \$185.00.   Second of \$185.00.   Second of \$185.00.   Second of \$185.00.   Second of \$185.00.   Second of \$185.00.   Second of \$185.00.   Second of \$185.00.   Second of \$185.00.   Second of \$185.00.   Second of \$185.00.   Second of \$185.00.   Second of \$185.00.   Second of \$185.00.   Second of \$185.00.   Second of \$185.00.   Second of						ditions in Residential Zones.	18	<u> </u>
County, Fann. In the Amount of 16:50.00.  SERECUTTON.  A. J. Realer & Attis. Paisey L. To Amend the School Fund Sudget Syndromy and the State of State of State of State of State of State of State of State of State of State of State of State of State of State of State of State of State of State of State of State of State of State of State of State of State of State of State of State of State of State of State of State of State of State of State of State of State of State of State of State of State of State of State of State of State of State of State of State of State of State of State of State of State of State of State of State of State of State of State of State of State of State of State of State of State of State of State of State of State of State of State of State of State of State of State of State of State of State of State of State of State of State of State of State of State of State of State of State of State of State of State of State of State of State of State of State of State of State of State of State of State of State of State of State of State of State of State of State of State of State of State of State of State of State of State of State of State of State of State of State of State of State of State of State of State of State of State of State of State of State of State of State of State of State of State of State of State of State of State of State of State of State of State of State of State of State of State of State of State of State of State of State of State of State of State of State of State of State of State of State of State of State of State of State of State of State of State of State of State of State of State of State of State of State of State of State of State of State of State of State of State of State of State of State of State of State of State of State of State of State of State of State of State of State of State of State of State of State of State of State of State of State of State of State of State of State of State of State of State of State of State of State of St			in-Plat-Bk: 4, P. 2-5, in-the-	·				
Authority to Accept offer of A. J. Hamilton County, Tennessee. 19  A. J. Hamilton County, Tennessee. 19  A. J. Hamilton County, Tennessee. 19  Beauve Tox. #172-9-10. as shown in Plat Bit. 47, 7-25, in the Beginter of England County. 19  Beginter of England County. 19  Beginter of England County. 19  Beginter of England County. 19  Beginter of England County. 19  Beginter of England County. 19  Beginter of England County. 19  Beginter of England County. 19  Beginter of England County. 19  Beginter of England County. 19  Beginter of England County. 19  Beginter of England County. 19  Beginter of England County. 19  Beginter of England County. 19  Beginter of England County. 19  Beginter of England County. 19  Beginter of England County. 19  Beginter of England County. 19  Beginter of England County. 19  Beginter of England County. 19  Beginter of England County. 19  Beginter of England County. 19  Beginter of England County. 19  Beginter of England County. 19  Beginter of England County. 19  Beginter of England County. 19  Beginter of England County. 19  Beginter of England County. 19  Beginter of England County. 19  Beginter of England County. 19  Beginter of England County. 19  Beginter of England County. 19  Beginter of England County. 19  Beginter of England County. 19  Beginter of England County. 19  Beginter of England County. 19  Beginter of England County. 19  Beginter of England County. 19  Beginter of England County. 19  Beginter of England County. 19  Beginter of England County. 19  Beginter of England County. 19  Beginter of England County. 19  Beginter of England County. 19  Beginter of England County. 19  Beginter of England County. 19  Beginter of England County. 19  Beginter of England County. 19  Beginter of England County. 19  Beginter of England County. 19  Beginter of England County. 19  Beginter of England County. 19  Beginter of England County. 19  Beginter of England County. 19  Beginter of England County. 19  Beginter of England County. 19  Beginter of England County. 19  Beginter of Engla						the-Issuance-of-\$2,000,000.00-		
Tathority to Accept offer of A. J. Malber A. M.S. Dalays, J. Dalays, J. Dalays, J. Dalays, J. Dalays, J. Dalays, J. Dalays, J. Dalays, J. Dalays, J. Dalays, J. Dalays, J. Dalays, J. Dalays, J. Dalays, J. Dalays, J. Dalays, J. Dalays, J. Dalays, J. Dalays, J. Dalays, J. Dalays, J. Dalays, J. Dalays, J. Dalays, J. Dalays, J. Dalays, J. Dalays, J. Dalays, J. Dalays, J. Dalays, J. Dalays, J. Dalays, J. Dalays, J. Dalays, J. Dalays, J. Dalays, J. Dalays, J. Dalays, J. Dalays, J. Dalays, J. Dalays, J. Dalays, J. Dalays, J. Dalays, J. Dalays, J. Dalays, J. Dalays, J. Dalays, J. Dalays, J. Dalays, J. Dalays, J. Dalays, J. Dalays, J. Dalays, J. Dalays, J. Dalays, J. Dalays, J. Dalays, J. Dalays, J. Dalays, J. Dalays, J. Dalays, J. Dalays, J. Dalays, J. Dalays, J. Dalays, J. Dalays, J. Dalays, J. Dalays, J. Dalays, J. Dalays, J. Dalays, J. Dalays, J. Dalays, J. Dalays, J. Dalays, J. Dalays, J. Dalays, J. Dalays, J. Dalays, J. Dalays, J. Dalays, J. Dalays, J. Dalays, J. Dalays, J. Dalays, J. Dalays, J. Dalays, J. Dalays, J. Dalays, J. Dalays, J. Dalays, J. Dalays, J. Dalays, J. Dalays, J. Dalays, J. Dalays, J. Dalays, J. Dalays, J. Dalays, J. Dalays, J. Dalays, J. Dalays, J. Dalays, J. Dalays, J. Dalays, J. Dalays, J. Dalays, J. Dalays, J. Dalays, J. Dalays, J. Dalays, J. Dalays, J. Dalays, J. Dalays, J. Dalays, J. Dalays, J. Dalays, J. Dalays, J. Dalays, J. Dalays, J. Dalays, J. Dalays, J. Dalays, J. Dalays, J. Dalays, J. Dalays, J. Dalays, J. Dalays, J. Dalays, J. Dalays, J. Dalays, J. Dalays, J. Dalays, J. Dalays, J. Dalays, J. Dalays, J. Dalays, J. Dalays, J. Dalays, J. Dalays, J. Dalays, J. Dalays, J. Dalays, J. Dalays, J. Dalays, J. Dalays, J. Dalays, J. Dalays, J. Dalays, J. Dalays, J. Dalays, J. Dalays, J. Dalays, J. Dalays, J. Dalays, J. Dalays, J. Dalays, J. Dalays, J. Dalays, J. Dalays, J. Dalays, J. Dalays, J. Dalays, J. Dalays, J. Dalays, J. Dalays, J. Dalays, J. Dalays, J. Dalays, J. Dalays, J. Dalays, J. Dalays, J. Dalays, J. Dalays, J. Dalays, J. Dalays, J. Dalays, J. Dalays, J. Dalays, J. Dalays, J. Dalay			•	11			19	
dender to purchase Lot 13, Block  2-Ward-19-Arington-Plann, Beaves Tax H172-3-10, as shown Beaves Tax H172-3-10, as shown Beaves Tax H172-3-10, as shown Attandance Services  County, Tenn. in the Amount of 310:000.  ERBOURTION:  12 RESOURTION:  13 PROGRAMM AND AND ARISE SERVICES  13 PROGRAMM AND ARISE SERVICES  13 PROGRAMM AND ARISE SERVICES  13 PROGRAMM AND ARISE SERVICES  14 PROGRAMM AND ARISE SERVICES  15 PROGRAMM AND ARISE SERVICES  16 PROGRAMM AND ARISE SERVICES  17 PROGRAMM AND ARISE SERVICES  18 PROGRAMM AND ARISE SERVICES  19 PROGRAMM AND ARISE SERVICES  19 PROGRAMM AND ARISE SERVICES  10 PROGRAMM AND ARISE SERVICES  10 PROGRAMM AND ARISE SERVICES  10 PROGRAMM AND ARISE SERVICES  11 PROGRAMM AND ARISE SERVICES  12 PROGRAMM AND ARISE SERVICES  13 PROGRAMM AND ARISE SERVICES  14 PROGRAMM AND ARISE SERVICES  15 PROGRAMM AND ARISE SERVICES  16 PROGRAMM AND ARISE SERVICES  17 PROGRAMM AND ARISE SERVICES  18 PROGRAMM AND ARISE SERVICES  18 PROGRAMM AND ARISE SERVICES  19 PROGRAMM AND ARISE SERVICES  19 PROGRAMM AND ARISE SERVICES  19 PROGRAMM AND ARISE SERVICES  10 PROGRAMM AND ARISE SERVICES  10 PROGRAMM AND ARISE SERVICES  10 PROGRAMM AND ARISE SERVICES  10 PROGRAMM AND ARISE SERVICES  10 PROGRAMM AND ARISE SERVICES  10 PROGRAMM AND ARISE SERVICES  10 PROGRAMM AND ARISE SERVICES  10 PROGRAMM AND ARISE SERVICES  10 PROGRAMM AND ARISE SERVICES  11 PROGRAMM AND ARISE SERVICES  12 PROGRAMM AND ARISE SERVICES  12 PROGRAMM AND ARISE SERVICES  13 PROGRAMM AND ARISE SERVICES  14 PROGRAMM AND ARISE SERVICES  15 PROGRAMM AND ARISE SERVICES  16 PROGRAMM AND ARISE SERVICES  17 PROGRAMM AND ARISE SERVICES  18 PROGRAMM AND ARISE SERVICES  18 PROGRAMM AND ARISE SERVICES  19 PROGRAMM AND ARISE SERVICES  19 PROGRAMM AND ARISE SERVICES  19 PROGRAMM AND ARISE SERVICES  10 PROGRAMM AND ARISE SERVICES  10 PROGRAMM AND ARISE SERVICES  10 PROGRAMM AND ARISE SERVICES  10 PROGRAMM AND ARISE SERVICES  10 PROGRAMM AND ARISE SERVICES  10 PROGRAMM AND ARISE SERVICES  10 PROGRAMM AND ARISE SERVICES  10 PROGRAMM AND ARISE SERVICES  10 PRO						-RESOLUTION:-		
Accepting Mid of Household Service (1997) A service from the Service (1997) A service from the Service (1997) A service from the Service (1997) A service from the Service (1997) A service from the Service (1997) A service from the Service (1997) A service from the Service (1997) A service from the Service (1997) A service from the Service (1997) A service from the Service (1997) A service from the Service from the Service from the Service from the Service from the Service from the Service from the Service from the Service from the Service from the Service from the Service from the Service from the Service from the Service from the Service from the Service from the Service from the Service from the Service from the Service from the Service from the Service from the Service from the Service from the Service from the Service from the Service from the Service from the Service from the Service from the Service from the Service from the Service from the Service from the Service from the Service from the Service from the Service from the Service from the Service from the Service from the Service from the Service from the Service from the Service from the Service from the Service from the Service from the Service from the Service from the Service from the Service from the Service from the Service from the Service from the Service from the Service from the Service from the Service from the Service from the Service from the Service from the Service from the Service from the Service from the Service from the Service from the Service from the Service from the Service from the Service from the Service from the Service from the Service from the Service from the Service from the Service from the Service from the Service from the Service from the Service from the Service from the Service from the Service from the Service from the Service from the Service from the Service from the Service from the Service from the Service from the Service from the Service from the Service from the Service from the Service from the Service from				·		l ,		
in Filst Ni. 4, F. 2-5, in the Registaries offices of Hamilton Country, Team. in the Amount of Stillion of Stillion of Stillion of Stillion of Stillion of Stillion of Stillion of Stillion of Stillion of Stillion of Stillion of Stillion of Stillion of Stillion of Stillion of Stillion of Stillion of Stillion of Stillion of Stillion of Stillion of Stillion of Stillion of Stillion of Stillion of Stillion of Stillion of Stillion of Stillion of Stillion of Stillion of Stillion of Stillion of Stillion of Stillion of Stillion of Stillion of Stillion of Stillion of Stillion of Stillion of Stillion of Stillion of Stillion of Stillion of Stillion of Stillion of Stillion of Stillion of Stillion of Stillion of Stillion of Stillion of Stillion of Stillion of Stillion of Stillion of Stillion of Stillion of Stillion of Stillion of Stillion of Stillion of Stillion of Stillion of Stillion of Stillion of Stillion of Stillion of Stillion of Stillion of Stillion of Stillion of Stillion of Stillion of Stillion of Stillion of Stillion of Stillion of Stillion of Stillion of Stillion of Stillion of Stillion of Stillion of Stillion of Stillion of Stillion of Stillion of Stillion of Stillion of Stillion of Stillion of Stillion of Stillion of Stillion of Stillion of Stillion of Stillion of Stillion of Stillion of Stillion of Stillion of Stillion of Stillion of Stillion of Stillion of Stillion of Stillion of Stillion of Stillion of Stillion of Stillion of Stillion of Stillion of Stillion of Stillion of Stillion of Stillion of Stillion of Stillion of Stillion of Stillion of Stillion of Stillion of Stillion of Stillion of Stillion of Stillion of Stillion of Stillion of Stillion of Stillion of Stillion of Stillion of Stillion of Stillion of Stillion of Stillion of Stillion of Stillion of Stillion of Stillion of Stillion of Stillion of Stillion of Stillion of Stillion of Stillion of Stillion of Stillion of Stillion of Stillion of Stillion of Stillion of Stillion of Stillion of Stillion of Stillion of Stillion of Stillion of Stillion of Stillio						Instruction: \$126,000.00		
Register's.office.of.familton County, Tenn. in the Amount of 1  Authority to Accept Offer of 2  E. W. Quartes to Prichage Lot 33, 81, 11  Authority to Accept Offer of 2  E. W. Quartes to Prichage Lot 33, 81, 11  II. R.Collough Add to Roddie 38, 11  II. R.Collough Add to Roddie 38, 11  II. R.Collough Add to Roddie 38, 11  II. R.Collough Add to Roddie 38, 12  II. R. R. R. R. R. R. R. R. R. R. R. R. R.				s		•		3-p
RESOLUTION:  RESOLUTION:  RESOLUTION:  Authority to Accept offer of F. F. Chullers and wife F. Hoby P. D. Charles T. Chuller and P. D. Befferting.  Dark Reversian Company and the Property of the Project State of The Project State of The Project State of The Project State of The Project State of The Project State of The Project State of The Project State of The Project State of The Project State of The Project State of The Project State of The Project State of The Project State of The Project State of The Project State of The Project State of The Project State of The Project State of The Project State of The Project State of The Project State of The Project State of The Project State of The Project State of The Project State of The Project State of The Project State of The Project State of The Project State of The Project State of The Project State of The Project State of The Project State of The Project State of The Project State of The Project State of The Project State of The Project State of The Project State of The Project State of The Project State of The Project State of The Project State of The Project State of The Project State of The Project State of The Project State of The Project State of The Project State of The Project State of The Project State of The Project State of The Project State of The Project State of The Project State of The Project State of The Project State of The Project State of The Project State of The Project State of The Project State of The Project State of The Project State of The Project State of The Project State of The Project State of The Project State of The Project State of The Project State of The Project State of The Project State of The Project State of The Project State of The Project State of The Project State of The Project State of The Project State of The Project State of The Project State of The Project State of The Project State of The Project State of The Project State of The Project State of The Project State of The Project State of The Project State of The Pro			Register's_Office_of_Hamilton		**************************************			<u> </u>
ANSOLUTION:  Authority to Accept offer of  E. R. Culaires and with publy 1.  Authority to Accept offer of  E. R. Culaires and with publy 1.  Lin Monil land had to Baddio.  Farm, Reeves Tax. #119-26-16, as shown in Plat Bk, 1, P. 11, in the Keylister's Offices of Hamiltonian Common and the Manual Common and the Manual Common and the Manual Common and the Manual Common and the Manual Common and the Manual Common and the Manual Common and the Manual Common and the Manual Common and the Manual Common and the Manual Common and the Manual Common and the Manual Common and the Manual Common and the Manual Common and the Manual Common and the Manual Common and the Manual Common and the Manual Common and the Manual Common and the Manual Common and the Manual Common and the Manual Common and the Manual Common and the Manual Common and the Manual Common and the Manual Common and the Manual Common and the Manual Common and the Manual Common and the Manual Common and the Manual Common and the Manual Common and the Manual Common and the Manual Common and the Manual Common and the Manual Common and the Manual Common and the Manual Common and the Manual Common and the Manual Common and the Manual Common and the Manual Common and the Manual Common and the Manual Common and the Manual Common and the Manual Common and the Manual Common and the Manual Common and the Manual Common and the Manual Common and the Manual Common and the Manual Common and the Manual Common and the Manual Common and the Manual Common and the Manual Common and the Manual Common and the Manual Common and the Manual Common and the Manual Common and the Manual Common and the Manual Common and the Manual Common and the Manual Common and the Manual Common and the Manual Common and the Manual Common and the Manual Common and the Manual Common and the Manual Common and the Manual Common and the Manual Common and the Manual Common and the Manual Common and the Manual Common and the Manual Common and the Manual Common and the Manual Common and the Manual Common and		·	=	12			20	
guerles to Putchase Dot 31 Bl.  Querles to Putchase Dot 31 Bl.  11. Nocollough Add to Buddle Farm, Reeves Tax Hally-26-16, as shown in Plat Bk. 1, P. 11, in the Putchase of Story of Story of Story of Story of Story of Story of Story of Story of Story of Story of Story of Story of Story of Story of Story of Story of Story of Story of Story of Story of Story of Story of Story of Story of Story of Story of Story of Story of Story of Story of Story of Story of Story of Story of Story of Story of Story of Story of Story of Story of Story of Story of Story of Story of Story of Story of Story of Story of Story of Story of Story of Story of Story of Story of Story of Story of Story of Story of Story of Story of Story of Story of Story of Story of Story of Story of Story of Story of Story of Story of Story of Story of Story of Story of Story of Story of Story of Story of Story of Story of Story of Story of Story of Story of Story of Story of Story of Story of Story of Story of Story of Story of Story of Story of Story of Story of Story of Story of Story of Story of Story of Story of Story of Story of Story of Story of Story of Story of Story of Story of Story of Story of Story of Story of Story of Story of Story of Story of Story of Story of Story of Story of Story of Story of Story of Story of Story of Story of Story of Story of Story of Story of Story of Story of Story of Story of Story of Story of Story of Story of Story of Story of Story of Story of Story of Story of Story of Story of Story of Story of Story of Story of Story of Story of Story of Story of Story of Story of Story of Story of Story of Story of Story of Story of Story of Story of Story of Story of Story of Story of Story of Story of Story of Story of Story of Story of Story of Story of Story of Story of Story of Story of Story of Story of Story of Story of Story of Story of Story of Story of Story of Story of Story of Story of Story of Story of Story of Story of Story of Story of Story of Story of Story of Story of Story of Story of Story of Story of S			RESOLUTION:					
Duarles to Purchase Lot 33, Bl.  11. Social lough Add to middle  Parm. Recove. Tax. Sills. Sci. 15. as  Add. realth Department. The inject  12. Parm. Recove. Tax. Sills. Sci. 15. as  Add. realth Department. Terminian  tion. County. Tenn. in the Amount  of \$903.79.  RESOLUTION:  Authority to Accept Offer of  Internation to Durchase Lot 10. Ward  12. Nocialis Subdivision. Recove  Tax. Besc-12. as amoon in Plat  Br. 2. p. 20, in, the, Register's  office of Remilton County.  Text Besc-12. as amoon in Plat  Br. 2. p. 20, in, the, Register's  office of Remilton County.  RESOLUTION:  RESOLUTION:  RESOLUTION:  Authority to Accept Offer of  Rely. Smith. Do. Burchase Lot 7.  \$\frac{1}{2}\$ \$\frac{1}{2}\$\$ \$1						• · · · · · · · · · · · · · · · · · · ·		
Parm. Newcows. Two. #10-26-15. ns above in Plat Rk. 1, P. 11, in the Newgister's Officer of Hamilton County, Tenn. in the Amount of S003.79.  RESOLUTION:  RESOLUTION:  RESOLUTION:  RESOLUTION:  RESOLUTION:  RESOLUTION:  RESOLUTION:  RESOLUTION:  RESOLUTION:  RESOLUTION:  RESOLUTION:  RESOLUTION:  RESOLUTION:  RESOLUTION:  RESOLUTION:  RESOLUTION:  RESOLUTION:  RESOLUTION:  RESOLUTION:  RESOLUTION:  RESOLUTION:  RESOLUTION:  RESOLUTION:  RESOLUTION:  RESOLUTION:  RESOLUTION:  RESOLUTION:  RESOLUTION:  RESOLUTION:  RESOLUTION:  RESOLUTION:  RESOLUTION:  RESOLUTION:  RESOLUTION:  RESOLUTION:  RESOLUTION:  RESOLUTION:  RESOLUTION:  RESOLUTION:  RESOLUTION:  RESOLUTION:  RESOLUTION:  RESOLUTION:  RESOLUTION:  RESOLUTION:  RESOLUTION:  RESOLUTION:  RESOLUTION:  RESOLUTION:  RESOLUTION:  RESOLUTION:  RESOLUTION:  RESOLUTION:  RESOLUTION:  RESOLUTION:  RESOLUTION:  RESOLUTION:  RESOLUTION:  RESOLUTION:  RESOLUTION:  RESOLUTION:  RESOLUTION:  RESOLUTION:  RESOLUTION:  RESOLUTION:  RESOLUTION:  RESOLUTION:  RESOLUTION:  RESOLUTION:  RESOLUTION:  RESOLUTION:  RESOLUTION:  RESOLUTION:  RESOLUTION:  RESOLUTION:  RESOLUTION:  RESOLUTION:  RESOLUTION:  RESOLUTION:  RESOLUTION:  RESOLUTION:  RESOLUTION:  RESOLUTION:  RESOLUTION:  RESOLUTION:  RESOLUTION:  RESOLUTION:  RESOLUTION:  RESOLUTION:  RESOLUTION:  RESOLUTION:  RESOLUTION:  RESOLUTION:  RESOLUTION:  RESOLUTION:  RESOLUTION:  RESOLUTION:  RESOLUTION:  RESOLUTION:  RESOLUTION:  RESOLUTION:  RESOLUTION:  RESOLUTION:  RESOLUTION:  RESOLUTION:  RESOLUTION:  RESOLUTION:  RESOLUTION:  RESOLUTION:  RESOLUTION:  RESOLUTION:  RESOLUTION:  RESOLUTION:  RESOLUTION:  RESOLUTION:  RESOLUTION:  RESOLUTION:  RESOLUTION:  RESOLUTION:  RESOLUTION:  RESOLUTION:  RESOLUTION:  RESOLUTION:  RESOLUTION:  RESOLUTION:  RESOLUTION:  RESOLUTION:  RESOLUTION:  RESOLUTION:  RESOLUTION:  RESOLUTION:  RESOLUTION:  RESOLUTION:  RESOLUTION:  RESOLUTION:  RESOLUTION:  RESOLUTION:  RESOLUTION:  RESOLUTION:  RESOLUTION:  RESOLUTION:  RESOLUTION:  RESOLUTION:  RESOLUTION:  RESOLUTION:  RESOLUTION:  RESOLU		,	Quarles to Purchase Lot 33, Bl.			l		
abown in Plat BK. 1, P. 11, in the Register's Toffice of Esmil- ton County, Town, in the Amount of SEGS. 22.  RESOLUTION: RESOLUTION: Willow Tigner & wife, Mary I. Tigner to Purchase Lot 10, Ward 12, McGalls Suddwission, Reeves Tax 396-6-12, as shown in Plat BK. 2, P. 20, and the Register's Office of Hamilton County, Resolution: Register's Office of Mary I. Resolution: Resolution: Resolution: Resolution: Resolution: Resolution: Resolution: Resolution: Resolution: Resolution: Resolution: Resolution: Resolution: Resolution: Resolution: Resolution: Resolution: Resolution: Resolution: Resolution: Resolution: Resolution: Resolution: Resolution: Resolution: Resolution: Resolution: Resolution: Resolution: Resolution: Resolution: Resolution: Resolution: Resolution: Resolution: Resolution: Resolution: Resolution: Resolution: Resolution: Resolution: Resolution: Resolution: Resolution: Resolution: Resolution: Resolution: Resolution: Resolution: Resolution: Resolution: Resolution: Resolution: Resolution: Resolution: Resolution: Resolution: Resolution: Resolution: Resolution: Resolution: Resolution: Resolution: Resolution: Resolution: Resolution: Resolution: Resolution: Resolution: Resolution: Resolution: Resolution: Resolution: Resolution: Resolution: Resolution: Resolution: Resolution: Resolution: Resolution: Resolution: Resolution: Resolution: Resolution: Resolution: Resolution: Resolution: Resolution: Resolution: Resolution: Resolution: Resolution: Resolution: Resolution: Resolution: Resolution: Resolution: Resolution: Resolution: Resolution: Resolution: Resolution: Resolution: Resolution: Resolution: Resolution: Resolution: Resolution: Resolution: Resolution: Resolution: Resolution: Resolution: Resolution: Resolution: Resolution: Resolution: Resolution: Resolution: Resolution: Resolution: Resolution: Resolution: Resolution: Resolution: Resolution: Resolution: Resolution: Resolution: Resolution: Resolution: Resolution: Resolution: Resolution: Resolution: Resolution: Resolution: Resolution: Resolution: Resolution: Resolu				in the second second second second second second second second second second second second second second second second second second second second second second second second second second second second second second second second second second second second second second second second second second second second second second second second second second second second second second second second second second second second second second second second second second second second second second second second second second second second second second second second second second second second second second second second second second second second second second second second second second second second second second second second second second second second second second second second second second second second second second second second second second second second second second second second second second second second second second second second second second second second second second second second second second second second second second second second second second second second second second second second second second second second second second second second second second second second second second second second second second second second second second second second second second second second second second second second second second second second second second second second second second second second second second second second second second second second second second second second second second second second second second second second second second second second second second second second second second second second second second second second second second second second second second second second second second second second second second second second second second second second second second second second second second second second second second second second second second second second second second second second second second second second second second second second second second second se	ļ	\$105,376.00		
ton. Country. Teon. in the Assount of \$803.29.2    RESOLUTION: Authority to Accept Offer of Wilbur Tigner 4 wife, Nary 1. Tigner. to June 10.10. Award 12. Miles Tigner 4 wife, Nary 1. Tigner. to June 10.10. Award 12. Miles Tigner 4 wife, Nary 1. Tigner. to June 10.10. Award 12. Miles Tigner 4 wife, Nary 1. Tigner. to June 10.10. Award 12. Miles Tigner. to June 10.10. Award 12. Miles Tigner. to June 10.10. Award 12. Miles Tigner. to June 10.10. Award 12. Miles Tigner. to June 10.10. Award 12. Miles Tigner. to June 10.10. Award 12. Miles Tigner. to June 10.10. Award 12. Miles Tigner. to June 10.10. Award 12. Miles Tigner. to June 10.10. Award 12. Miles Tigner. The Miles Tigner. The Miles Tigner. The Miles Tigner. The Miles Tigner. The Miles Tigner. The Miles Tigner. The Miles Tigner. The Miles Tigner. The Miles Tigner. The Miles Tigner. The Miles Tigner. The Miles Tigner. The Miles Tigner. The Miles Tigner. The Miles Tigner. The Miles Tigner. The Miles Tigner. The Miles Tigner. The Miles Tigner. The Miles Tigner. The Miles Tigner. The Miles Tigner. The Miles Tigner. The Miles Tigner. The Miles Tigner. The Miles Tigner. The Miles Tigner. The Miles Tigner. The Miles Tigner. The Miles Tigner. The Miles Tigner. The Miles Tigner. The Miles Tigner. The Miles Tigner. The Miles Tigner. The Miles Tigner. The Miles Tigner. The Miles Tigner. The Miles Tigner. The Miles Tigner. The Miles Tigner. The Miles Tigner. The Miles Tigner. The Miles Tigner. The Miles Tigner. The Miles Tigner. The Miles Tigner. The Miles Tigner. The Miles Tigner. The Miles Tigner. The Miles Tigner. The Miles Tigner. The Miles Tigner. The Miles Tigner. The Miles Tigner. The Miles Tigner. The Miles Tigner. The Miles Tigner. The Miles Tigner. The Miles Tigner. The Miles Tigner. The Miles Tigner. The Miles Tigner. The Miles Tigner. The Miles Tigner. The Miles Tigner. The Miles Tigner. The Miles Tigner. The Miles Tigner. The Miles Tigner. The Miles Tigner. The Miles Tigner. The Miles Tigner. The Miles Tigner. The Miles Tigner. The Miles Tigner. The Miles T			shown in Plat Bk. l, P. ll, in			·		
of \$903.29.  RESOLUTION: Authority to Accept Offer of Wilbur Tigner & wife, Mary I. Tigner-to-Purchase Lot-10. Ward Tigner-to-Purchase Lot-10. Ward Tigner-to-Purchase Lot-10. Ward Tigner-to-Purchase Lot-10. Ward Tigner-to-Purchase Lot-10. Ward Tigner-to-Purchase Lot-10. Ward Tigner-to-Purchase Lot-10. Ward To Declare Industrial Boulevard To Declare						8,764.00		
Muthority to Accept Offer of Wilbur Tigner & wife, May I.  Milbur Tigner & wife, May I.  May Milbur Tigner & wife, May I.  May Milbur Tigner & wife, May I.  Milbur Tigner & wife, May I.  Milbur Tigner & wife, May I.  Milbur Tigner & wife, May I.  Milbur Tigner & wife, May I.  Milbur Tigner & wife, May I.  Milbur Tigner & wife, May I.  Milbur Tigner & wife, May I.  Milbur Tigner & wife, May I.  Milbur Tigner & wife, May I.  Milbur Tigner & wife, May I.  Milbur Tigner & wife, May I.  Milbur Tigner & wife, May I.  Milbur Tigner & wife, May I.  Milbur Tigner & wife, May I.  Milbur Tigner & wife, May I.  Milbur Tigner & wife, May I.  Milbur Tigner & wife, May I.  Milbur Tigner & wife, May I.  Milbur Tigner & wife, May I.  Milbur Tigner & wife, May I.  Milbur Tigner & wife, May I.  Milbur Tigner & wife, May I.  Milbur Tigner & wife, May I.  Milbur Tigner & wife, May I.  Milbur Tigner & wife, May I.  Milbur Tigner & wife, May I.  Milbur Tigner & wife, May I.  Milbur Tigner & wife, May I.  Milbur Tigner & wife, May I.  Milbur Tigner & wife, May I.  Milbur Tigner & wife, May I.  Milbur Tigner & wife, May I.  Milbur Tigner & wife, May I.  Milbur Tigner & wife, May I.  Milbur Tigner & wife, May I.  Milbur Tigner & wife, May I.  Milbur Tigner & wife, May I.  Milbur Tigner & wife, May I.  Milbur Tigner & wife, May I.  Milbur Tigner & wife, May I.  Milbur Tigner & wife, May I.  Milbur Tigner & wife, May I.			of \$803.29.	12		)		
Wilder Tigner & wife, Mary I.  Tigner to Purchase Job 10, Ward  12, McGills Subdivision, Reeves  To Daclars Industrial Boulevard  A District Soad.  A District Soad.  A District Soad.  A District Soad.  A District Soad.  A District Soad.  A District Soad.  A District Soad.  A District Soad.  A District Soad.  A District Soad.  A District Soad.  A District Soad.  A District Soad.  A District Soad.  A District Soad.  A District Soad.  A District Soad.  A District Soad.  A District Soad.  A District Soad.  A District Soad.  A District Soad.  A District Soad.  A District Soad.  A District Soad.  A District Soad.  A District Soad.  A District Soad.  A District Soad.  A District Soad.  A District Soad.  A District Soad.  A District Soad.  A District Soad.  A District Soad.  A District Soad.  A District Soad.  A District Soad.  A District Soad.  A District Soad.  A District Soad.  A District Soad.  A District Soad.  A District Soad.  A District Soad.  A District Soad.  A District Soad.  A District Soad.  A District Soad.  A District Soad.  A District Soad.  A District Soad.  A District Soad.  A District Soad.  A District Soad.  A District Soad.  A District Soad.  A District Soad.  A District Soad.  A District Soad.  A District Soad.  A District Soad.  A District Soad.  A District Soad.  A District Soad.  A District Soad.  A District Soad.  A District Soad.  A District Soad.  A District Soad.  A District Soad.  A District Soad.  A District Soad.  A District Soad.  A District Soad.  A District Soad.  A District Soad.  A District Soad.  A District Soad.  A District Soad.  A District Soad.  A District Soad.  A District Soad.  A District Soad.  A District Soad.  A District Soad.  A District Soad.  A District Soad.  A District Soad.  A District Soad.  A District Soad.  A District Soad.  A District Soad.  A District Soad.  A District Soad.  A District Soad.  A District Soad.  A District Soad.  A District Soad.  A District Soad.  A District Soad.  A District Soad.  A District Soad.  A District Soad.  A District Soad.  A Distri			"			(4,521.00)		
To Declare Industrial Boulevard  Park #36-6-21, as above in Flat  RK. 2, P. 20, in the Register's Office of Hamilton County, Tenn: in the Amount of \$520.00   RESOLUTION: Authority to Accept Offer of RESOLUTION: Authority to Accept offer of RESOLUTION: RESOLUTION: Authority to Accept offer of RESOLUTION: RESOLUTION: Authority to Accept offer of RESOLUTION: RESOLUTION: RESOLUTION: RESOLUTION: RESOLUTION: RESOLUTION: RESOLUTION: RESOLUTION: RESOlution Bld of Austin Motors, Inc. for Threw (3)-1971 Model RESOLUTION: Authority to Accept offer of RESOLUTION: RESOLUTION: RESOLUTION: RESOLUTION: RESOLUTION: RESOLUTION: RESOLUTION: RESOLUTION: RESOLUTION: RESOLUTION: RESOLUTION: RESOLUTION: RESOLUTION: RESOLUTION: RESOLUTION: RESOLUTION: RESOLUTION: RESOLUTION: RESOLUTION: RESOLUTION: RESOLUTION: RESOLUTION: RESOLUTION: RESOLUTION: RESOLUTION: RESOLUTION: RESOLUTION: RESOLUTION: RESOLUTION: RESOLUTION: RESOLUTION: RESOLUTION: RESOLUTION: RESOLUTION: RESOLUTION: RESOLUTION: RESOLUTION: RESOLUTION: RESOLUTION: RESOLUTION: RESOLUTION: RESOLUTION: RESOLUTION: RESOLUTION: RESOLUTION: RESOLUTION: RESOLUTION: RESOLUTION: RESOLUTION: RESOLUTION: RESOLUTION: RESOLUTION: RESOLUTION: RESOLUTION: RESOLUTION: RESOLUTION: RESOLUTION: RESOLUTION: RESOLUTION: RESOLUTION: RESOLUTION: RESOLUTION: RESOLUTION: RESOLUTION: RESOLUTION: RESOLUTION: RESOLUTION: RESOLUTION: RESOLUTION: RESOLUTION: RESOLUTION: RESOLUTION: RESOLUTION: RESOLUTION: RESOLUTION: RESOLUTION: RESOLUTION: RESOLUTION: RESOLUTION: RESOLUTION: RESOLUTION: RESOLUTION: RESOlution of Public Residential District and Besing Low Resolution from Agricultural District and Besing Low Resolution from Resolutial District and Resolutial District and Resolutial District and Resolutial District and Resolutial District and Resolutial Dist			Wilbur Tigner & wife, Mary I.				21	
REA. 2, P. 20, in the Register's RESOLUTION:  RESOLUTION:  Accepting Bid of Austin Motors, Inc. for Three (3) 1-971 Model Authority to Accept Offer of Ruby-Smith-to-Purchase-Lot-7. Styoft, Inc. for Three (3) 1-971 Model Authority to Accept Offer of Ruby-Smith-to-Purchase-Lot-7. Styoft, P. 8, Giffith Sherman RESOLUTION:  RESOLUTION:  RESOLUTION:  RESOLUTION:  RESOLUTION:  RESOLUTION:  RESOLUTION:  RESOLUTION:  RESOLUTION:  RESOLUTION:  RESOLUTION:  RESOLUTION:  RESOLUTION:  RESOLUTION:  RESOLUTION:  RESOLUTION:  RESOLUTION:  RESOLUTION:  RESOLUTION:  RESOLUTION:  RESOLUTION:  RESOLUTION:  RESOLUTION:  RESOLUTION:  RESOLUTION:  RESOLUTION:  RESOLUTION:  RESOLUTION:  RESOLUTION:  RESOLUTION:  RESOLUTION:  RESOLUTION:  RESOLUTION:  RESOLUTION:  RESOLUTION:  RESOLUTION:  RESOLUTION:  RESOLUTION:  RESOLUTION:  RESOLUTION:  RESOLUTION:  RESOLUTION:  RESOLUTION:  RESOLUTION:  RESOLUTION:  RESOLUTION:  RESOLUTION:  RESOLUTION:  RESOLUTION:  RESOLUTION:  RESOLUTION:  RESOLUTION:  RESOLUTION:  RESOLUTION:  RESOLUTION:  RESOLUTION:  RESOLUTION:  RESOLUTION:  RESOLUTION:  RESOLUTION:  RESOLUTION:  RESOLUTION:  RESOLUTION:  RESOLUTION:  RESOLUTION:  RESOLUTION:  RESOLUTION:  RESOLUTION:  RESOLUTION:  RESOLUTION:  RESOLUTION:  RESOLUTION:  RESOLUTION:  RESOLUTION:  RESOLUTION:  RESOLUTION:  RESOLUTION:  RESOLUTION:  RESOLUTION:  RESOLUTION:  RESOLUTION:  RESOLUTION:  RESOLUTION:  RESOLUTION:  RESOLUTION:  RESOLUTION:  RESOLUTION:  RESOLUTION:  RESOLUTION:  RESOLUTION:  RESOLUTION:  RESOLUTION:  RESOLUTION:  RESOLUTION:  RESOLUTION:  RESOLUTION:  RESOLUTION:  RESOLUTION:  RESOLUTION:  RESOLUTION:  RESOLUTION:  RESOLUTION:  RESOLUTION:  RESOLUTION:  RESOLUTION:  RESOLUTION:  RESOLUTION:  RESOLUTION:  RESOLUTION:  RESOLUTION:  RESOLUTION:  RESOLUTION:  RESOLUTION:  RESOLUTION:  RESOLUTION:  RESOLUTION:  RESOLUTION:  RESOLUTION:  RESOLUTION:  RESOLUTION:  RESOLUTION:  RESOLUTION:  RESOLUTION:  RESOLUTION:  RESOLUTION:  RESOLUTION:  RESOLUTION:  RESOLUTION:  RESOLUTION:  RESOLUTION:  RESOLUTION:  RESOLUTION:  RESOLUTION:  RESOLUTI	·					l '	о <del>на на прина на по</del>	
Office of Hamilton County, Tenn. in-the-Amount-of-\$\$25,00.0  RRSSOLUTION:  Authority to Accept Offer of Ruby-Smith-to-Burchase-Lot-7. \$\$4 of 8, p. 5, G. Griffiths Sherman Heighta, Resves Tax #9-6-6, as Shown in Plata Book 3, Page 46.  C. Engerts to South Idlewild Addition-Resves-Tax-#10-6-6, as Shown in Plata Book 1, Bases 78.  Amount of \$305.00.  Amount of \$305.00.  Authority, to-Accept Offer of Hamilton-County, Tenn in the Amount of \$311.00.  RRSOLUTION:  RESOLUTION:   \$111.00.  Addition-Reseves-Tax-#10-8-4, as shown in Plata Bx, p. p. 6, In The Register's Office of Hamilton County, Tenn in the Amount of \$311.00.  RESOLUTION:  RESOLUTION:  RESOLUTION:  RESOLUTION:  RESOLUTION:  RESOLUTION:  RESOLUTION:  RESOLUTION:  RESOLUTION:  RESOLUTION:  RESOLUTION:  RESOLUTION:  RESOLUTION:  RESOLUTION:  RESOLUTION:  RESOLUTION:  RESOLUTION:  RESOLUTION:  RESOLUTION:  RESOLUTION:  RESOLUTION:  RESOLUTION:  RESOLUTION:  RESOLUTION:  RESOLUTION:  RESOLUTION:  RESOLUTION:  RESOLUTION:  RESOLUTION:  RESOLUTION:  RESOLUTION:  RESOLUTION:  RESOLUTION:  RESOLUTION:  RESOLUTION:  RESOLUTION:  RESOLUTION:  RESOLUTION:  RESOLUTION:  RESOLUTION:  RESOLUTION:  RESOLUTION:  RESOLUTION:  RESOLUTION:  RESOLUTION:  RESOLUTION:  RESOLUTION:  RESOLUTION:  RESOLUTION:  RESOLUTION:  RESOLUTION:  RESOLUTION:  RESOLUTION:  RESOLUTION:  RESOLUTION:  RESOLUTION:  RESOLUTION:  RESOLUTION:  RESOLUTION:  RESOLUTION:  RESOLUTION:  RESOLUTION:  RESOLUTION:  RESOLUTION:  RESOLUTION:  RESOLUTION:  RESOLUTION:  RESOLUTION:  RESOLUTION:  RESOLUTION:  RESOLUTION:  RESOLUTION:  RESOLUTION:  RESOLUTION:  RESOLUTION:  RESOLUTION:  RESOLUTION:  RESOLUTION:  RESOLUTION:  RESOLUTION:  RESOLUTION:  RESOL	* <del></del>		Tax #36-6-12, as shown in Plat			A District Road.	21	-
RESOLUTION:  Authority to Accept Offer of Ruby-Gmith to. Purchase-Lot-7.  Rights Resource of Ruby-Gmith to. Purchase Lot-7.  Resource of Ruby-Gmith to. Purchase Lot-7.  Resource of Ruby-Gmith to. Purchase Lot-7.  Resource of Ruby-Gmith to. Purchase Lot-7.  Resource of Ruby-Gmith to. Purchase Lot-7.  Resource of Ruby-Gmith to. Purchase Lot-7.  Resource of Ruby-Gmith to. Purchase Lot-7.  Resource of Ruby-Gmith to. Purchase Lot-7.  Resource of Ruby-Gmith to. Purchase Lot-7.  Resource of Ruby-Gmith to. Purchase Lot-7.  Resource of Ruby-Gmith to. Purchase Lot-7.  Resource of Ruby-Gmith to. Purchase Lot-7.  Resource of Ruby-Gmith to. Purchase Lot-7.  Resource of Ruby-Gmith to. Purchase Lot-7.  Resource of Ruby-Gmith to. Purchase Lot-7.  Resource of Ruby-Gmith to. Purchase Lot-7.  Resource of Ruby-Gmith to. Purchase Lot-7.  Resource of Ruby-Gmith to. Purchase Lot-7.  Resource of Ruby-Gmith to. Purchase Lot-7.  Resource of Ruby-Gmith to. Purchase Lot-7.  Resource of Ruby-Gmith to. Purchase Lot-7.  Resource of Ruby-Gmith to. Purchase Lot-7.  Resource of Ruby-Gmith to. Purchase Lot-7.  Resource of Ruby-Gmith to. Purchase Lot-7.  Resource of Ruby-Gmith to. Purchase Lot-7.  Resource of Ruby-Gmith to. Purchase Lot-7.  Resource of Ruby-Gmith to. Purchase Lot-7.  Resource of Ruby-Gmith to. Purchase Lot-7.  Resource of Ruby-Gmith to. Purchase Lot-7.  Resource of Ruby-Gmith to. Purchase Lot-7.  Resource of Ruby-Gmith to. Purchase Lot-7.  Resource of Ruby-Gmith to. Purchase Lot-7.  Resource of Ruby-Gmith to. Purchase Lot-7.  Resource of Ruby-Gmith to. Purchase Lot-7.  Resource of Ruby-Gmith to. Purchase Lot-7.  Resource of Ruby-Gmith to. Purchase Lot-7.  Resource of Ruby-Gmith to. Purchase Lot-7.  Resource of Ruby-Gmith to. Purchase Lot-7.  Resource of Ruby-Gmith to. Purchase Lot-7.  Resource of Ruby-Gmith to. Purchase Lot-7.  Resource of Ruby-Gmith to. Purchase Lot-7.  Resource		!		· · · · · · · · · · · · · · · · · · ·				
Authority to Accept Offer of Report No. 1			Tenn: in the Amount of \$520.00.	12		Inc. for Three (3) 1971 Model		
Ruby-Smith-to-Purchase-Lot-7, Sh of 8, Pt. S. Griffiths Sherman Heights, Resves Tax #9-6-6, as Shown in Plat Bock 3, Page_46, in the Register's Office of Hamilton-County. Tennassee in the Amount of \$305.00.  RESOLUTION: Authority_to.Accept.Offer.of Dewitt T. Sneed, Jr. & wife, Nancy Elizabeth to Purchase Lot C. Regetts to South Idlewild Addition, Resves-Tax #107-8-4, as shown in Plat Bk. 9, P. 6, in Tiche Register's Office of Hamilton County. Tenn. in the Amount of \$111.00.  RESOLUTION:  Accepting Bid of Guif Oil Accepting Bid of Freium Gaso- line for the Gas Station in the Amount of \$1269.  22 RESOLUTION: Accepting Bid of Hajoca-Corpora- tion for One (1) Gas Fired Water Heating System, Model No. CP_470-CPhilochinave, for the East Ridge Ebementary School in the Register's Office of Hamilton County, Tenn. in the Amount of \$111.00. RESOLUTION: RESOLUTION:  RESOLUTION:  RESOLUTION:  RESOLUTION:  Accepting Bid of Guif Oil Accepting Bid of Guif Oil Accepting Bid of Fuel Corporation. For Amount of \$100. Accepting Bid of Guif Oil Accepting Bid of Guif Oil Accepting Bid of Guif Oil Accepting Bid of Guif Oil Accepting Bid of Guif Oil Accepting Bid of Guif Oil Accepting Bid of Guif Oil Accepting Bid of Guif Oil Accepting Bid of Guif Oil Accepting Bid of Guif Oil Accepting Bid of Guif Oil Accepting Bid of Guif Oil Accepting Bid of Guif Oil Accepting Bid of Guif Oil Accepting Bid of Guif Oil Accepting Bid of Guif Oil Accepting Bid of Guif Oil Accepting Bid of Guif Oil Accepting Bid of Guif Oil Accepting Bid of Guif Oil Accepting Bid of Guif Oil Accepting Bid of Guif Oil Accepting Bid of Guif Oil Accepting Bid of Guif Oil Accepting Bid of Guif Oil Accepting Bid of Guif Oil Accepting Bid of Guif Oil Accepting Bid of Guif Oil Accepting Bid oil Accepting Bid oil Accepting Bid Oil Accepting Bid oil Accepting Bid oil Accepting Bid oil Accepting Bid oil Accepting Bid oil Accepting Bid oil Accepting Bid oil Accepting Bid oil Accepting Bid oil Accepting Bid oil Accepting Bid oil Accepting Bid oil Accepting Bid oil Accepting Bid oil	- <del></del>	. <del></del>		<u> </u>	( <del></del>		·	
Heights, Neeves Tax #9=6-6, as   Shown in Plat Bko. 3. Page 46,   Corporation for Approximately   in the Register's Office of   Hamilton County. Tenn   Lorent Face   Corporation for Approximately   in the Register's Office of   Hamilton County. Tenn   in the Amount of \$305.00.   14   Amount of \$3.05.00.   RESOLUTION:   Authority_to_Accept.offer.of   Dewitt T. Sneed_ir. & wife.   RESOLUTION:   Accept.offer.of   Dewitt T. Sneed_ir. & wife.   De		5	Ruby_Smith_to_Purchase_Lot_7,			\$7.90709	2-1	
Shown in Plat Book 3. Page 46. in the Register's Office of Hamilton-County: Tennessee in the Amount of \$305.00.  RESOLUTION: Authority.to.Accept.Offer.of Dewitt T. Sneed. Jr. & wife. Nancy Elizabeth to Purchase Lot 13 & and the N25 of 14. Ward 15 C. Engerts to South Idewild Addition, Reeves-Tax #107-8-4; as shown in Plat Bk. 9, P. 6, Inlihe Register's Office of Authority to accept offer of Lloyd E. Whitman & wife, Clara Edith-Whitman-to-purchase-Lot 739, Bl. 52, Ward 13, W. R. Land Co. East Lake, Reeves Tax #152-8-20, as.shown in.Plat Bk. 2, P. 25, in the Register's 640,00. RESOLUTION: RESOLUTION: RESOLUTION: RESOLUTION: Authority to accept offer of Clyde W. Thompson & wife, Pearl Thompson to-Purchase Lot Clyde W. Thompson & wife, Pearl Thompson to-Purchase Lot Resolution: RESOLUTION: RESOLUTION: RESOLUTION: RESOLUTION: RESOLUTION: RESOLUTION: RESOLUTION: RESOLUTION: RESOLUTION: RESOLUTION: RESOLUTION: RESOLUTION: RESOLUTION: RESOLUTION: RESOLUTION: RESOLUTION: RESOLUTION: RESOLUTION: RESOLUTION: RESOLUTION: RESOLUTION: RESOLUTION: RESOLUTION: RESOLUTION: RESOLUTION: RESOLUTION: RESOLUTION: RESOLUTION: RESOLUTION: RESOLUTION: RESOLUTION: RESOLUTION: RESOLUTION: RESOLUTION: RESOLUTION: RESOLUTION: RESOLUTION: RESOLUTION: RESOLUTION: RESOLUTION: RESOLUTION: RESOLUTION: RESOLUTION: RESOLUTION: RESOLUTION: RESOLUTION: RESOLUTION: RESOLUTION: RESOLUTION: RESOLUTION: RESOLUTION: RESOLUTION: RESOLUTION: RESOLUTION: RESOLUTION: RESOLUTION: RESOLUTION: RESOLUTION: RESOLUTION: RESOLUTION: RESOLUTION: RESOLUTION: RESOLUTION: RESOLUTION: RESOLUTION: RESOLUTION: RESOLUTION: RESOLUTION: RESOLUTION: RESOLUTION: RESOLUTION: RESOLUTION: RESOLUTION: RESOLUTION: RESOLUTION: RESOLUTION: RESOLUTION: RESOLUTION: RESOLUTION: RESOLUTION: RESOLUTION: RESOLUTION: RESOLUTION: RESOLUTION: RESOLUTION: RESOLUTION: RESOLUTION: RESOLUTION: RESOLUTION: RESOLUTION: RESOLUTION: RESOLUTION: RESOLUTION: RESOLUTION: RESOLUTION: RESOLUTION: RESOLUTION: RESOLUTION: RESOLUTION: RESOLUTION: RESOLUTION: RESOLUTION: RESOLUTION: RESOLUTION: RESOLUTION: RE		·	-	<del></del>				
Hamilton County, Tennessee in the Amount of \$315,00.  RESOLUTION: Authority, to Accept Offer of Dewitt T. Sneed, Jr. & wife, Nancy Elizabeth to Purchase Lot 13 e and the W25 of 14, Ward 15 C. Engerts to South Idewild Addition, Reeves-Fax-#107-8-4, as shown in Plat Bk. 9, P. 6, in The Register's Office of Hamilton County, Tenn. in the Amount of \$111.00.  RESOLUTION: Authority to accept offer of Lloyd E. Whitman & wife, Clara Edith-whitman-to-purchase-Lot 739, Bl. 52, Ward 13, M. R. Land Co. East Lake, Reeves Tax #152-8-20(, as. shown in. Plat Bk. 2, P. 25, in the Register's 640.00. RESOLUTION: RESOLUTION: RESOLUTION: RESOLUTION: Authority to Accept Offer of In the Amount of \$400.00. RESOLUTION: RESOLUTION: RESOLUTION: RESOLUTION: RESOLUTION: RESOLUTION: RESOLUTION: RESOLUTION: RESOLUTION: RESOLUTION: RESOLUTION: RESOLUTION: RESOLUTION: RESOLUTION: RESOLUTION: RESOLUTION: RESOLUTION: RESOLUTION: RESOLUTION: RESOLUTION: RESOLUTION: RESOLUTION: RESOLUTION: RESOLUTION: RESOLUTION: RESOLUTION: RESOLUTION: RESOLUTION: RESOLUTION: RESOLUTION: RESOLUTION: RESOLUTION: RESOLUTION: RESOLUTION: RESOLUTION: RESOLUTION: RESOLUTION: RESOLUTION: RESOLUTION: RESOLUTION: RESOLUTION: RESOLUTION: RESOLUTION: RESOLUTION: RESOLUTION: RESOLUTION: RESOLUTION: RESOLUTION: RESOLUTION: RESOLUTION: RESOLUTION: RESOLUTION: RESOLUTION: RESOLUTION: RESOLUTION: RESOLUTION: RESOLUTION: RESOLUTION: RESOLUTION: RESOLUTION: RESOLUTION: RESOLUTION: RESOLUTION: RESOLUTION: RESOLUTION: RESOLUTION: RESOLUTION: RESOLUTION: RESOLUTION: RESOLUTION: RESOLUTION: RESOLUTION: RESOLUTION: RESOLUTION: RESOLUTION: RESOLUTION: RESOLUTION: RESOLUTION: RESOLUTION: RESOLUTION: RESOLUTION: RESOLUTION: RESOLUTION: RESOLUTION: RESOLUTION: RESOLUTION: RESOLUTION: RESOLUTION: RESOLUTION: RESOLUTION: RESOLUTION: RESOLUTION: RESOLUTION: RESOLUTION: RESOLUTION: RESOLUTION: RESOLUTION: RESOLUTION: RESOLUTION: RESOLUTION: RESOLUTION: RESOLUTION: RESOLUTION: RESOLUTION: RESOLUTION: RESOLUTION: RESOLUTION: RESOLUTION: RESOLUTION: RESOLUTION: RESOLUTION: RESOLUTION: RESOLUTION:		<del></del>	Shown in Plat Book 3, Page 46,		<del></del>	Corporation_for_Approximately		
RESOLUTION: Authority to Accept Offer of Dewitt T. Sneed, Jr. & wife, Nancy Elizabeth to Purchase Lot 13 & and the W23 of 14, Ward 15 C. Engerts to South Idlewild East Ridge Elementary School in Addition, Reeves Tax #107-8-4, as shown in Plat Bk. 9, P. 6, November 4, 1970  RESOLUTION: Authority to accept Offer of Liny & East Lake, Reeves Tax #152-8-20, as shown in Plat Bk. 14, Parl 15	м	<i>-</i>				·		
Authority_to_Accept_Offer_of Dawitt T. Sneed, Jr. & wife, Nancy Elizabeth to Purchase_Lot 13 & and the W25 of 14, Ward 15 C. Engerts to South Idlewild Addition_Reeves_Tax_#107-8-4, as shown in Plat Bk. 9, P. 6, InTitle Register's Office of Hamilton County, Tenn. in the Amount of \$110.00.  ERSOLUTION: Authority to accept offer of C. P. 2, P. 25, in the Register's office of Authority to-Purchase_Lot Authority to-Accept_Offer_of C. Engerts of South Idlewild Amount of \$111.00.  RESOLUTION: Authority to Accept offer of C. Engerts of South Idlewild Amount of \$111.00.  RESOLUTION: Authority to accept_Offer of Lioyd E. Whitman & wife, Clara Edith_Whitman-to-Purchase_Lot 739, Bl. 52, Ward 13, M. R. Land Co., East Lake, Reeves Tax Lioyd E. Whitman of \$400.00.  RESOLUTION: Authority to-Accept_Offer_of Clyde W. Thompson & wife, Pearl Thompson to Purchase Lot 2, Bl2,-Olmsteds_Sub-of-Mindel Park, Reeves Tax #117-9-3, as Shown in Plat Bk. 6, P. 7, in the Register's Office of Hamilton Officer of Fasse Company Authority to Accept Offer of Charles_Friddell_C.C. RESOLUTION: RESOLUTION: RESOLUTION: RESOLUTION: RESOLUTION: RESOLUTION: RESOLUTION: RESOLUTION: RESOLUTION: RESOLUTION: RESOLUTION: RESOLUTION: RESOLUTION: RESOLUTION: RESOLUTION: RESOLUTION: RESOLUTION: RESOLUTION: RESOLUTION: RESOLUTION: RESOLUTION: RESOLUTION: RESOLUTION: RESOLUTION: RESOLUTION: RESOLUTION: RESOLUTION: RESOLUTION: RESOLUTION: RESOLUTION: RESOLUTION: RESOLUTION: RESOLUTION: RESOLUTION: RESOLUTION: RESOLUTION: RESOLUTION: RESOLUTION: RESOLUTION: RESOlution: And to Refer Sale of Real Improvement Of \$358.00 RESOLUTION: RESOLUTION: RESOLUTION: RESOLUTION: RESOLUTION: RESOLUTION: RESOLUTION: RESOLUTION: RESOLUTION: RESOLUTION: RESOLUTION: RESOLUTION: RESOLUTION: RESOLUTION: RESOLUTION: RESOLUTION: RESOLUTION: RESOLUTION: RESOLUTION: RESOLUTION: RESOLUTION: RESOLUTION: RESOLUTION: RESOLUTION: RESOLUTION: RESOLUTION: RESOLUTION: RESOLUTION: RESOLUTION: RESOLUTION: RESOLUTION: RESOLUTION: RESOLUTION: RESOLUTION: RESOLUTION: RESOLUTION: RESOLUTION: RESOLUTION:		· <del></del> -		14		Amount of \$.1269.		
Nancy Elizabeth to Purchase Lot 13 & and the W25 of 14, Ward 15		· <del>- · · · · · · · · · · ·</del> ·		····				
13 & and the W25 of 14, Ward 15 C. Engerts to South Idlewild Addition, Reeves-Tax.#107-8-4, as shown in Plat Bk, 9, P. 6, inThe Register's Office of Hamilton_County, Tenn, in the Amount of \$111,00.  14 District to General Business Dis- trict a Tract of Land Being Lot 5 of Pitner's Addition to Fast Lloyd E. Whitman & wife, Clara Edith-Whitman-to-Purchase-Lot 739, Bl. 52, Ward 13, M. R. Land Co., East Lake, Reeves Tax #152-8-20, as shown in Plat Bk. 2, P. 25, in the Register's Office of Hamilton County, Tenn in the Amount of \$400.00. RESOLUTION: Authority to Accept Offer of Clyde W. Thompson & wife, Pearl Thompson to Purchase Lot 2, Bl. 2, -Olmsteds-Sub-of-Mindel Park, Reeves Tax #117-9-3, as shown in Plat Bk. 6, P. 7, in the Register's Office of Hamilton County, Tenn. in the Amount of \$388,00. RESOLUTION: RESOLUTION: RESOLUTION: RESOLUTION: RESOLUTION: RESOLUTION: RESOLUTION: RESOLUTION: RESOLUTION: RESOLUTION: RESOLUTION: RESOLUTION: RESOLUTION: RESOLUTION: RESOLUTION: RESOLUTION: RESOLUTION: RESOLUTION: RESOLUTION: RESOLUTION: RESOLUTION: RESOLUTION: RESOLUTION: RESOLUTION: RESOLUTION: RESOLUTION: RESOLUTION: RESOLUTION: RESOLUTION: RESOLUTION: RESOLUTION: RESOLUTION: RESOLUTION: RESOLUTION: RESOLUTION: RESOLUTION: RESOLUTION: RESOLUTION: RESOLUTION: RESOLUTION: RESOLUTION: RESOLUTION: RESOLUTION: RESOLUTION: RESOLUTION: RESOLUTION: RESOLUTION: RESOLUTION: RESOLUTION: RESOLUTION: RESOLUTION: RESOLUTION: RESOLUTION: RESOLUTION: RESOLUTION: RESOLUTION: RESOLUTION: RESOLUTION: RESOLUTION: RESOLUTION: RESOLUTION: RESOLUTION: RESOLUTION: RESOLUTION: RESOLUTION: RESOLUTION: RESOLUTION: RESOLUTION: RESOLUTION: RESOLUTION: RESOLUTION: RESOLUTION: RESOLUTION: RESOLUTION: RESOLUTION: RESOLUTION: RESOLUTION: RESOLUTION: RESOLUTION: RESOLUTION: RESOLUTION: RESOLUTION: RESOLUTION: RESOLUTION: RESOLUTION: RESOLUTION: RESOLUTION: RESOLUTION: RESOLUTION: RESOLUTION: RESOLUTION: RESOLUTION: RESOLUTION: RESOLUTION: RESOLUTION: RESOLUTION: RESOLUTION: RESOLUTION: RESOLUTION: RESOLUTION: RESOLUTION: RESOLUTION: RESOLUTION: RESOLU	9 <u></u>							
Addition, Reeves-Tax #107-8-4, as shown in Plat Bk. 9, P. 6, in The Register's Office of Hamilton County, Tenn. in the Amount of \$111.00.  RESOLUTION: Authority to accept offer of Lloyd E. Whitman & wife, Clara Edith-Whitman-to-Purchase-Lot 739, Bl. 52, Ward 13, M. R. Land Co., East Lake, Reeves Tax #152-8-20, as shown in Plat Bk. 2, P. 25, in the Register's Office of Glyde W. Thompson & wife, Pearl 1 the Register's Clyde W. Thompson & wife, Pearl Park, Reeves Tax #117-9-3, as shown in Plat Bk. 6, P. 7, in the Register's Coffice of Hamilton County, Tenn. in the Register's Coffice of Hamilton County, Tenn. ton County, Tenn. in the Register's Coffice of Hamilton County, Tenn. Authority-to-Accept-Offer of Shown in Plat Bk. 6, P. 7, in the Register's Coffice of Hamilton County, Tenn. and the Resolution Pears as shown in Plat Bk. 6, P. 7, in the Register's Coffice of Hamilton County, Tenn. in the Amount Conty, Tenn. in the Amount Coffice of Hamilton County, Tenn. in the Amount Coffice of Hamilton County, Tenn. in the Amount Coffice of Hamilton County, Tenn. in the Amount Coffice of Calvary Resolution Providing the Details Coffice of Calvary Resolution Providing the Details County, Tenn. in the Amount Coffice Series 1970, Coff-Hamilton County, Tenn. Authority to Accept Offer of Charles-Friddell, C-C-Plott, Andy Mouser, Trustees of Calvary Resolution Providing the Details County, Tenn., Authorizing & Directing the Sale Thereof & Directing the Sale Thereof & Li, Ward-17, Manning Sub., Register's Office of Hamilton County, Tenn., Authorizing & Directing the Sale Thereof & Levying Faxes to Pay the Principal	****		, =		.04	I		
as shown in Plat Bk. 9, P. 6, in The Register's Office of Hamilton County, Tenn. in the Amount of \$111.00.  RESOLUTION: Authority to accept offer of Lloyd E. Whitman & wife, Clara Edith-Whitman-to-Purchase-Lot 739, Bl. 52, Ward l3, M. R. Land Co., East Lake, Reeves Tax #152-8-20, as shown in Plat Bk. 2, P. 25, in the Register's Office of Hamilton County, Tenn in the Amount of \$400.00.  RESOLUTION: Authority to-Accept Offer of Clyde W. Thompson & wife, Pearl Thompson to Purchase Lot 2, Bl. 2, Olmsteds-Sub-of-Mindel park, Reeves Tax #117-9-3, as shown in Plat Bk. 6, P. 7, in the, Register's Office of Hamil- ton County, Tenn, in the Amount of \$358.00. RESOLUTION: Authority to Accept Offer of Charles-Friddell,—C-C-Plotty Andy Mouser, Trustees of Calvary Baptist Church to Purchase Lot 11, Ward 17, Manning Sub. Resolution: Resolution: Resolution: RESOLUTION: RESOLUTION: RESOLUTION: RESOLUTION: RESOLUTION: RESOLUTION: RESOLUTION: RESOLUTION: RESOLUTION: RESOLUTION: RESOLUTION: RESOLUTION: RESOLUTION: RESOLUTION: RESOLUTION: RESOLUTION: RESOLUTION: RESOLUTION: RESOLUTION: RESOLUTION: RESOLUTION: RESOLUTION: RESOLUTION: RESOLUTION: RESOLUTION: RESOLUTION: RESOLUTION: RESOLUTION: RESOLUTION: RESOLUTION: RESOLUTION: RESOLUTION: RESOLUTION: RESOLUTION: RESOLUTION: RESOLUTION: RESOLUTION: RESOLUTION: RESOLUTION: RESOLUTION: RESOLUTION: RESOLUTION: RESOLUTION: RESOLUTION: RESOLUTION: RESOLUTION: RESOLUTION: RESOLUTION: RESOLUTION: RESOLUTION: RESOLUTION: RESOLUTION: RESOLUTION: RESOLUTION: RESOLUTION: RESOLUTION: RESOLUTION: RESOLUTION: RESOLUTION: RESOLUTION: RESOLUTION: RESOLUTION: RESOLUTION: RESOLUTION: RESOLUTION: RESOLUTION: RESOLUTION: RESOLUTION: RESOLUTION: RESOLUTION: RESOLUTION: RESOLUTION: RESOLUTION: RESOLUTION: RESOLUTION: RESOLUTION: RESOLUTION: RESOLUTION: RESOLUTION: RESOLUTION: RESOLUTION: RESOLUTION: RESOLUTION: RESOLUTION: RESOLUTION: RESOLUTION: RESOLUTION: RESOLUTION: RESOLUTION: RESOLUTION: RESOLUTION: RESOLUTION: RESOLUTION: RESOLUTION: RESOLUTION: RESOLUTION: RESOLUTION: RESOLUTION: RESOLUTION: RESOL								
Hamilton County, Tenn. in the Anount of \$111.00.  Hamilton County, Tenn. in the Anount of \$111.00.  RESOLUTION:  Authority to accept offer of Livyd E. Whitman & wife, Pearl Thompson to Purchase Lot 2. Bl. 2. Politicate Clyde W. Thompson & wife, Pearl Thompson to Purchase Lot 2. Bl. 2. Politicate Shown in Plat Bk. 6. P. 7. in the Register's Office of Hamilton County, Tenn. in the Amount of \$400.00.  Bl. 2. Politicate Clyde W. Thompson & wife, Pearl Thompson to Purchase Lot 2. Bl. 2. Politicate Clyde W. Thompson & wife, Pearl Clyde W. Thompson to Purchase Lot 2. Bl. 2. Politicate Clyde W. Thompson to Purchase Lot 2. Bl. 2. Politicate Clyde W. Thompson to Purchase Lot 2. Bl. 2. Politicate Clyde W. Thompson & wife, Pearl Thompson to Purchase Lot 2. Bl. 2. Part of the NE Quarter of Section 1. Township-6, N. or Wo-S. Range 2. White Clyde W. Thompson to Purchase Lot 2. Bl. 2. Olisteds Sub-of-Mindel park, Reeves Tax #117-9-3, as shown in Flat Bk. 6, P. 7, in the Register's Office of Hamilton County, Tenn. in the Amount of "Rock Pestivals" And to Refer Charles-Friedell, C. C. Plott, Andy Houser, Trustees of Calvary Baptist Church to Purchase Lot 11, Ward 17, Manning Sub., Register's Office of Hamilton County, Tenn., Authorizing & Directing the Sale Thereof & Directing the Sale Thereof & Directing the Sale Thereof & Directing the Sale Thereof & Directing the Sale Thereof & Directing the Sale Thereof & Directing the Sale Thereof & Directing the Sale Thereof & Directing the Sale Thereof & Directing the Sale Thereof & Directing the Sale Thereof & Directing the Sale Thereof & Directing the Sale Thereof & Directing the Sale Thereof & Directing the Sale Thereof & Directing the Sale Thereof & Directing the Sale Thereof & Directing the Sale Thereof & Directing the Sale Thereof & Directing the Sale Thereof & Directing the Sale Thereof & Directing the Sale Thereof & Directing the Sale Thereof & Directing the Sale Thereof & Directing the Sale Thereof & Directing the Sale Thereof & Directing the Sale Thereof & Directing the Sale The			as shown in Plat Bk. 9, P. 6,		•	November 4, 1970	23	
Amount of \$111.00.  RESOLUTION: Authority to accept offer of Authority to accept offer of Authority to accept offer of Lloyd E. Whitman & wife, Clara Edith-Whitman-to-Purchase-Lot RESOLUTION: And Co., East Lake, Reeves Tax #152-8-20, as shown in Plat. Bk. Office of Hamilton County, Tenn. in the Amount of \$400.00.  RESOLUTION: Authority to Accept Offer of Clyde W. Thompson & wife, Pearl Thompson to Purchase Lot 2, Bl. 2, Olmsteds-Sub-of-Mindel. Shown in Plat Bk. 6, P. 7, in the Register's Office of Hamilton County, Tenn. in the Amount Of \$38700- RESOLUTION; Authority to Accept Offer of Charles-Friddell-C-C-Plott, Andy Houser, Trustees of Calvary Register's Office of Hamilton RESOLUTION: RESOLUTION; Resolution Providing the Details Of "Rock Festivals" And to Refer Same to the Chatta; Hamilton County, Tenn. in the Amount of "Rock Festivals" And to Refer Same to the Chatta; Hamilton County, Tenn. in the Amount of "Rock Festivals" And to Refer Same to the Chatta; Hamilton County, Tenn. in the Amount of "Rock Festivals" And to Refer Same to the Chatta; Hamilton County, Tenn. in the Amount of "Rock Festivals" And to Refer Same to the Chatta; Hamilton County, Tenn. in the Amount of "Rock Festivals" And to Refer Same to the Chatta; Hamilton County, Tenn. in the Amount of "Rock Festivals" And to Refer Same to the Chatta; Hamilton County, Tenn. in Authority to Accept Offer of Authority to Accept Offer of Charles-Friddell-C-C-Plott, Andy Houser, Trustees of Calvary Resolution Providing the Details of \$2,000,000 General Improvement Ends, Series-1970, of Hamilton County, Tenn., Authorizing & Directing the Sale Thereof & Levying Taxes to Pay the Principal							,	
Authority to accept offer of Lloyd E. Whitman & wife, Clara Edith-Whitman-to-Purchase-Lot 739, Bl. 52, Ward 13, M. R. Land Co., East Lake, Reeves Tax #152-8-20, as_shown in Plat Bk. Office of Hamilton County, Tenn in the Amount of \$400.00.  RESOLUTION: RESOLUTION: RESOLUTION: RESOLUTION: RESOLUTION: RESOLUTION: RESOLUTION: RESOLUTION: RESOLUTION: RESOLUTION: RESOLUTION: RESOLUTION: RESOLUTION: RESOLUTION: RESOLUTION: RESOLUTION: RESOLUTION: RESOLUTION: RESOLUTION: RESOLUTION: RESOLUTION: RESOLUTION: RESOLUTION: RESOLUTION: RESOLUTION: RESOLUTION: RESOLUTION: RESOLUTION: RESOLUTION: RESOLUTION: RESOLUTION: RESOLUTION: RESOLUTION: RESOLUTION: RESOLUTION: RESOLUTION: RESOLUTION: RESOLUTION: RESOLUTION: RESOLUTION: RESOLUTION: RESOLUTION: RESOLUTION: RESOLUTION: RESOLUTION: RESOLUTION: RESOLUTION: RESOLUTION: RESOLUTION: RESOLUTION: RESOLUTION: RESOLUTION: RESOLUTION: RESOLUTION: RESOLUTION: RESOLUTION: RESOLUTION: RESOLUTION: RESOLUTION: RESOLUTION: RESOLUTION: RESOLUTION: RESOLUTION: RESOLUTION: RESOLUTION: RESOLUTION: RESOLUTION: RESOLUTION: RESOLUTION: RESOLUTION: RESOLUTION: RESOLUTION: RESOLUTION: RESOLUTION: RESOLUTION: RESOLUTION: RESOLUTION: RESOLUTION: RESOLUTION: RESOLUTION: RESOLUTION: RESOLUTION: RESOLUTION: RESOLUTION: RESOLUTION: RESOLUTION: RESOLUTION: RESOLUTION: RESOLUTION: RESOLUTION: RESOLUTION: RESOLUTION: RESOLUTION: RESOLUTION: RESOLUTION: RESOLUTION: RESOLUTION: RESOLUTION: RESOLUTION: RESOLUTION: RESOLUTION: RESOLUTION: RESOLUTION: RESOLUTION: RESOLUTION: RESOLUTION: RESOLUTION: RESOLUTION: RESOLUTION: RESOLUTION: RESOLUTION: RESOLUTION: RESOLUTION: RESOLUTION: RESOLUTION: RESOLUTION: RESOLUTION: RESOLUTION: RESOLUTION: RESOLUTION: RESOLUTION: RESOLUTION: RESOLUTION: RESOLUTION: RESOLUTION: RESOLUTION: RESOLUTION: RESOLUTION: RESOLUTION: RESOLUTION: RESOLUTION: RESOLUTION: RESOLUTION: RESOLUTION: RESOLUTION: RESOLUTION: RESOLUTION: RESOLUTION: RESOLUTION: RESOLUTION: RESOLUTION: RESOLUTION: RESOLUTION: RESOLUTION: RESOLUTION: RESOLUTION: RESOLUTION: RESOLUTION: RESOLUTION: RESOLUTION: RESOL	***************************************	·	Amount of \$111.00.	14		District to General Business Dis		
Lloyd E. Whitman & wife, Clara  Edith-Whitman-to-Purchase-Lot 739, Bl. 52, Ward 13, M. R.  Land Co., East Lake, Reeves Tax #152-8-20, as shown in Plat.Bk. 2, P. 25, in the Register's  Office of Hamilton County, Tenn in the Amount of \$400.00.  RESOLUTION:  Authority to -Accept-Offer-of Clyde W. Thompson & wife, Pearl Thompson to Purchase Lot 2, Bl. 2, -Olmsteds Sub-of-Mindel Park, Reeves Tax #117-9-3, as shown in Plat Bk. 6, P. 7, in the Register's Office of Hamilt Ton County, Tenn. in the Amount of *358:700.  RESOLUTION:  RESOLUTION:  RESOLUTION:  RESOLUTION:  RESOLUTION:  RESOLUTION:  RESOLUTION:  RESOLUTION:  RESOLUTION:  RESOLUTION:  RESOLUTION:  RESOLUTION:  RESOLUTION:  RESOLUTION:  RESOLUTION:  RESOLUTION:  RESOLUTION:  RESOLUTION:  RESOLUTION:  RESOLUTION:  RESOLUTION:  RESOLUTION:  RESOLUTION:  RESOLUTION:  RESOLUTION:  RESOLUTION:  RESOLUTION:  RESOLUTION:  RESOLUTION:  RESOLUTION:  RESOLUTION:  RESOLUTION:  RESOLUTION:  RESOLUTION:  RESOLUTION:  RESOLUTION:  RESOLUTION:  RESOLUTION:  RESOLUTION:  RESOLUTION:  RESOLUTION:  RESOLUTION:  RESOLUTION:  RESOLUTION:  RESOLUTION:  RESOLUTION:  RESOLUTION:  RESOLUTION:  RESOLUTION:  RESOLUTION:  RESOLUTION:  RESOLUTION:  RESOLUTION:  RESOLUTION:  RESOLUTION:  RESOLUTION:  RESOLUTION:  RESOLUTION:  RESOLUTION:  RESOLUTION:  RESOLUTION:  RESOLUTION:  RESOLUTION:  RESOLUTION:  RESOLUTION:  RESOLUTION:  RESOLUTION:  RESOLUTION:  RESOLUTION:  RESOLUTION:  RESOLUTION:  RESOLUTION:  RESOLUTION:  RESOLUTION:  RESOLUTION:  RESOLUTION:  RESOLUTION:  RESOLUTION:  RESOLUTION:  RESOLUTION:  RESOLUTION:  RESOLUTION:  RESOLUTION:  RESOLUTION:  RESOLUTION:  RESOLUTION:  RESOLUTION:  RESOLUTION:  RESOLUTION:  RESOLUTION:  RESOLUTION:  RESOLUTION:  RESOLUTION:  RESOLUTION:  RESOLUTION:  RESOLUTION:  RESOLUTION:  RESOLUTION:  RESOLUTION:  RESOLUTION:  RESOLUTION:  RESOLUTION:  RESOLUTION:  RESOLUTION:  RESOLUTION:  RESOLUTION:  RESOLUTION:  RESOLUTION:  RESOLUTION:  RESOLUTION:  RESOLUTION:  RESOLUTION:  RESOLUTION:  RESOLUTION:  RESOLUTION:  RESOLUTION:  RESOLUTION:  RESOLUTION	· :							
739, Bl. 52, Ward 13, M. R.  Land Co., East Lake, Reeves Tax  #152-8-20, as shown in Plat Bk.  2, P. 25, in the Register's  Office of Hamilton County, Tenn in the Amount of \$400.00.  RESOLUTION:  Authority to Accept Offer of Clyde W. Thompson & wife, Pearl Park, Reeves Tax #117-9-3, as shown in Plat Bk. 6, P. 7, in the Register's Office of Hamilton County, Tenn. in the Amount of \$388:00- RESOLUTION:  Authority to Accept Offer of Clyde W. Thompson & wife, Pearl Park, Reeves Tax #117-9-3, as shown in Plat Bk. 6, P. 7, in the Register's Office of Hamil- ton County, Tenn. in the Amount of "Rock Festivals" and to Refer of: \$358:00- RESOLUTION; Authority to Accept Offer of Charles-Friddell, Cr. Cr. Plott, Andy Houser, Trustees of Calvary Baptist Church to Purchase Lot 11, Ward 17, Manning Sub., Reeves Tax #38-27-5, as shown in Plat Bk. 12 of the Leonard Hamil Sub- division. RESOLUTION: RESOLUTION: RESOLUTION: RESOLUTION: RESOLUTION: RESOLUTION: RESOLUTION: RESOLUTION: RESOLUTION: RESOLUTION: RESOLUTION: RESOLUTION: RESOLUTION: RESOLUTION: RESOLUTION: RESOLUTION: RESOLUTION: RESOLUTION: RESOLUTION: RESOLUTION: RESOLUTION: RESOLUTION: RESOLUTION: RESOLUTION: RESOLUTION: RESOLUTION: RESOLUTION: RESOLUTION: RESOLUTION: RESOLUTION: RESOLUTION: RESOLUTION: RESOLUTION: RESOLUTION: RESOLUTION: RESOLUTION: RESOLUTION: RESOLUTION: RESOLUTION: RESOLUTION: RESOLUTION: RESOLUTION: RESOLUTION: RESOLUTION: RESOLUTION: RESOLUTION: RESOLUTION: RESOLUTION: RESOLUTION: RESOLUTION: RESOLUTION: RESOLUTION: RESOLUTION: RESOLUTION: RESOLUTION: RESOLUTION: RESOLUTION: RESOLUTION: RESOLUTION: RESOLUTION: RESOLUTION: RESOLUTION: RESOLUTION: RESOLUTION: RESOLUTION: RESOLUTION: RESOLUTION: RESOLUTION: RESOLUTION: RESOLUTION: RESOLUTION: RESOLUTION: RESOLUTION: RESOLUTION: RESOLUTION: RESOLUTION: RESOLUTION: RESOLUTION: RESOLUTION: RESOLUTION: RESOLUTION: RESOLUTION: RESOLUTION: RESOLUTION: RESOLUTION: RESOLUTION: RESOLUTION: RESOLUTION: RESOLUTION: RESOLUTION: RESOLUTION: RESOLUTION: RESOLUTION: RESOLUTION: RESOLUTION: RESOLUTION: RESOLUTION: R			Lloyd E. Whitman & wife, Clara			Brainerd.	30	
Land Co., East Lake, Reeves Tax #152-8-20, as shown in Plat Bk. 2, P. 25, in the Register's Office of Hamilton County, Tenn in the Amount of \$400.00.  RESOLUTION: Authority to Accept Offer of Clyde W. Thompson & wife, Pearl Thompson to Purchase Lot 2, Park Reeves Tax #117-9-3, as Shown in Plat Bk. 6, P. 7, in the Register's Office of Hamilton County, Tenn. in the Amount of "Rock Festivals" And to Refer of "Resolution, Authority to Accept Offer of County, Tenn. in the Amount of "Rock Festivals" And to Refer of "S358-00.  RESOLUTION; Authority to Accept Offer of Charles-Friddell, CCPlott, Andy Houser, Trustees of Calvary Register's Office of Hamilton Reeves Tax #38-27-5, as shown in Plat Bk1, -P11, in the Plat Bk1, -P11, in the Register's Office of Hamilton County, Tenn. And thorizing & Directing the Sale Thereof & County, Tenn. Authorizing & Directing the Sale Thereof & County, Tenn. Authorizing & Directing the Sale Thereof & County, Tenn. Authorizing & Directing the Sale Thereof & County, Tenn. Authorizing & Directing the Sale Thereof & County, Tenn. Authorizing & Directing the Sale Thereof & Levying Taxes to Pay the Principal			1			i ·		
2, P. 25, in the Register's Office of Hamilton County, Tenn. in the Amount of \$400.00.  RESOLUTION: Authority-to-Accept-Offer-of Clyde W. Thompson & wife, Pearl Thompson to Purchase Lot 2, Bl2, Olmsteds-Sub-of-Mindel Park, Reeves Tax #117-9-3, as Shown in Plat Bk. 6, P. 7, in the Register's Office of Hamilton Authority to Accept Offer of Charles-Friddell, CC. Plott, Andy Houser, Trustees of Calvary Register's Office of Hamilton Register's Office of Hamilton Register's Office of Hamilton Register's Office of Hamilton Register's Office of Hamilton Register's Office of Hamilton Register's Office of Hamilton Register's Office of Hamilton Register's Office of Hamilton Register's Office of Hamilton Register's Office of Hamilton Register's Office of Hamilton Register's Office of Hamilton Register's Office of Hamilton Register's Office of Hamilton Levying Taxes to Pay the Principal		z <del> </del>	Land Co., East Lake, Reeves Tax			trictkto Urban Residential Dis-		
Office of Hamilton County, Tenn in the Amount of \$400.00.  RESOLUTION:  RESOLUTION:  Authority-to-Accept-Offer-of  Clyde W. Thompson & wife, Pearl  Thompson to Purchase Lot 2,  Bl2, Olmsteds-Sub-of-Mindel  Park, Reeves Tax #117-9-3, as  shown in Plat Bk. 6, P. 7, in  the Register's Office of Hamilton  of \$358:00.  RESOLUTION:  RESOLUTION:  RESOLUTION:  RESOLUTION:  RESOLUTION:  RESOLUTION:  RESOLUTION:  RESOLUTION:  RESOLUTION:  Andy Houser, Trustees of Calvary  Baptist Church to Purchase Lot  11, Ward 17, Manning Sub.,  Reeves Tax #38-27-5, as shown in  Plat-Bk1, P11, in the  Register's Office of Hamilton  Register's Office of Hamilton  Register's Office of Hamilton  Levying Taxes to Pay the Principal			l					
RESOLUTION:  Authority to Accept Offer of Clyde W. Thompson & wife, Pearl Thompson to Purchase Lot 2, Bl. 2, Olmsteds Sub of Mindel Park, Reeves Tax #117-9-3, as shown in Plat Bk. 6, P. 7, in the Register's Office of Hamilton County, Tenn. in the Amount Authority to Accept Offer of Charles Friddell, C. C. Plott, Andy Houser, Trustees of Calvary Register's Office of Hamilton Register's Office of Hamilton Reeves Tax #38-27-5, as shown in Plat Bk1, P11, in the Register's Office of Hamilton Register's Office of Hamilton Register's Office of Hamilton Register's Office of Hamilton Register's Office of Hamilton Register's Office of Hamilton Register's Office of Hamilton Register's Office of Hamilton Register's Office of Hamilton Register's Office of Hamilton Levying Taxes to Pay the Principal			Office of Hamilton County, Tenn	1		division.	1	
Authority-to-Accept-Offer of Clyde W. Thompson & wife, Pearl Thompson to Purchase Lot 2, Bl2,-Olmsteds-Sub-of-Mindel Park, Reeves Tax #117-9-3, as shown in Plat Bk. 6, P. 7, in the Register's Office of Hamil- ton County, Tenn. in the Amount Of "Rock Festivals" And to Refer Same to the Chatta: Hamilton Confered and Recommendation.  RESOLUTION: Andy Houser, Trustees of Calvary Reeves Tax #38-27-5, as shown in Plat-Bk1,-P11, in the Register's Office of Hamilton Register's Office of Hamilton County, Tenn. in the Amount County, Tenn. in the Amount Of "Rock Festivals" And to Refer Same to the Chatta: Hamilton Confered and Recommendation. Resolution Providing the Details Of \$2,000,000 General Improvement Bonds, Series-1970, of-Hamilton County, Tenn., Authorizing & County, Tenn., Authorizing & Directing the Sale Thereof & Levying Taxes to Pay the Principal	~ <del></del>		{ <u></u>	15	<u> </u>	land the second of the second of the second of the second of the second of the second of the second of the second of the second of the second of the second of the second of the second of the second of the second of the second of the second of the second of the second of the second of the second of the second of the second of the second of the second of the second of the second of the second of the second of the second of the second of the second of the second of the second of the second of the second of the second of the second of the second of the second of the second of the second of the second of the second of the second of the second of the second of the second of the second of the second of the second of the second of the second of the second of the second of the second of the second of the second of the second of the second of the second of the second of the second of the second of the second of the second of the second of the second of the second of the second of the second of the second of the second of the second of the second of the second of the second of the second of the second of the second of the second of the second of the second of the second of the second of the second of the second of the second of the second of the second of the second of the second of the second of the second of the second of the second of the second of the second of the second of the second of the second of the second of the second of the second of the second of the second of the second of the second of the second of the second of the second of the second of the second of the second of the second of the second of the second of the second of the second of the second of the second of the second of the second of the second of the second of the second of the second of the second of the second of the second of the second of the second of the second of the second of the second of the second of the second of the second of the second of the second of the second of the second of the second of the second of the second of the second		
Thompson to Purchase Lot 2, B12,-Olmsteds-Sub-of-Mindel Park, Reeves Tax #117-9-3, as Shown in Plat Bk. 6, P. 7, in the Register's Office of Hamil- ton County, Tenn. in the Amount of "Rock Festivals" And to Refer of-\$358:00. RESOLUTION: Authority to Accept Offer of Charles-Friddell, C. C. Plott, Andy Houser, Trustees of Calvary Baptist Church to Purchase Lot 11, Ward-17, Manning Sub., Reeves Tax #38-27-5, as shown in Plat Bk. 1, P11, in the Register's Office of Hamilton Register's Office of Hamilton Register's Office of Hamilton Register's Office of Hamilton Register's Office of Hamilton Rever Tax #38-27-5, as shown in Plat Bk. 1, P11, in the Register's Office of Hamilton Levying Taxes to Pay the Principal			Authority-to-Accept-Offer-of			trict-to-Urban-Residential-Dis-		
B12, Olmsteds-Sub-of-Mindel Park, Reeves Tax #117-9-3, as Shown in Plat Bk. 6, P. 7, in the Register's Office of Hamil- of \$358:00. RESOLUTION; Authority to Accept Offer of Charles-Friddell, C. C. Plott, Andy Houser, Trustees of Calvary Baptist Church to Purchase Lot 11, Ward 17, Manning Sub., Register's Office of Hamilton Reeves Tax #38-27-5, as shown in Plat-Bk1,-P11, in the Register's Office of Hamilton Register's Office of Hamilton Register's Office of Hamilton Register's Office of Hamilton Register's Office of Hamilton Revers Tax #117-9-3, as RESOLUTION: RESOLUTION: Resolution Providing the Details Of \$2,000,000 General Improvement Bonds, Series-1970, of-Hamilton County, Tenn., Authorizing & Directing the Sale Thereof & Levying Taxes to Pay the Principal		( <del></del> )	I	 	<b></b>	<u> </u>		
shown in Plat Bk. 6, P. 7, in the Register's Office of Hamil- ton County, Tenn. in the Amount of "Rock Festivals" And to Refer Same to the Chatta.—Hamilton Co. RESOLUTION: Authority to Accept Offer of Charles-Friddell, C. C. Plott, Andy Houser, Trustees of Calvary Baptist Church to Purchase Lot 11, Ward 17, Manning Sub., Reeves Tax #38-27-5, as shown in Plat Bk1, -P11, in the RESOLUTION: RESOLUTION: RESOLUTION: Resolution Providing the Details of \$2,000,000 General Improvement Bonds, Series 1970, of Hamilton County, Tenn., Authorizing & Directing the Sale Thereof & Levying Taxes to Pay the Principal	900 r par <b>ga</b> ny 1390 000	·	B12,-Olmsteds-Sub-of-Mindel-			l,Township-6,-Nor-Two-S.,Range		
the Register's Office of Hamil- ton County, Tenn. in the Amount of "Rock Festivals" And to Refer of \$358.00. RESOLUTION; Authority to Accept Offer of Charles-Friddell, C. C. Plott, Andy Houser, Trustees of Calvary Baptist Church to Purchase Lot 11, Ward 17, Manning Sub., Reeves Tax #38-27-5, as shown in Plat-Bkl,-Pll, in the Register's Office of Hamilton Register's Office of Hamilton Resolution Providing the Details Of \$2,000,000 General Improvement Bonds, Series_1970, of-Hamilton County, Tenn., Authorizing & Directing the Sale Thereof & Levying Taxes to Pay the Principal					<b> </b>	· · · · · · · · · · · · · · · · · · ·	strict	•
of \$358.00.  RESOLUTION; Authority to Accept Offer of Charles-Friddell, C. C. Plott, Andy Houser, Trustees of Calvary Baptist Church to Purchase Lot 11, Ward 17, Manning Sub., Reeves Tax #38-27-5, as shown in Plat-Bk1,-P11, in the Register's Office of Hamilton  Resolution Providing the Details Of \$2,000,000 General Improvement Bonds, Series 1970, of Hamilton County, Tenn., Authorizing & Directing the Sale Thereof & Levying Taxes to Pay the Principal			the Register's Office of Hamil-			Proposal_to_Regulate_the_Holding	1	
RESOLUTION; Authority to Accept Offer of Charles-Friddell, C. C. Plott, Andy Houser, Trustees of Calvary Baptist Church to Purchase Lot 11, Ward-17, Manning Sub., Reeves Tax #38-27-5, as shown in Plat-Bk1,-P11, in the Register's Office of Hamilton Register's Office of Hamilton Resolution Providing the Details Of \$2,000,000 General Improvement Bonds, Series-1970, of-Hamilton County, Tenn., Authorizing & Directing the Sale Thereof & Levying Taxes to Pay the Principal	<u>.</u>			15	<u> </u>	*		
Charles-Friddell, C. C. Plott, Andy Houser, Trustees of Calvary  Baptist Church to Purchase Lot 11, Ward 17, Manning Sub., Reeves Tax #38-27-5, as shown in Plat-Bkl,-Pll, in the Register's Office of Hamilton Resolution Providing the Details of \$2,000,000 General Improvement Bonds, Series-1970, of-Hamilton County, Tenn., Authorizing & Directing the Sale Thereof & Levying Taxes to Pay the Principal			RESOLUTION;			Planning Commission for Study		
Andy Houser, Trustees of Calvary  Baptist Church to Purchase Lot  11, Ward 17, Manning Sub.,  Reeves Tax #38-27-5, as shown in  Plat-Bkl,-Pll, in the  Register's Office of Hamilton  Resolution Providing the Details  of \$2,000,000 General Improvement  Bonds, Series-1970, of-Hamilton  County, Tenn., Authorizing &  Directing the Sale Thereof &  Levying Taxes to Pay the Principal			,			• • • • • • • • • • • • • • • • • • • •	33	
11, Ward 17, Manning Sub., Reeves Tax #38-27-5, as shown in Plat-Bk1,-P11, in the Register's Office of Hamilton Register's Office of Hamilton Register's Office of Hamilton Register's Office of Hamilton Register's Office of Hamilton Register's Office of Hamilton Register's Office of Hamilton Register's Office of Hamilton Register's Office of Hamilton Register's Office of Hamilton Register's Office of Hamilton Register's Office of Hamilton Register's Office of Hamilton Register's Office of Hamilton Register's Office of Hamilton Register's Office of Hamilton Register's Office of Hamilton Register's Office of Hamilton			Andy Houser, Trustees of Calvary			Resolution Providing the Details		
Reeves Tax #38-27-5, as shown in Plat-Bk1,-P11, in the Directing the Sale Thereof & Levying Taxes to Pay the Principal	<b>P.</b>		,				it	
Register's Office of Hamilton Levying Taxes to Pay the Principal	3 3 3	,		n 16		County, Tenn., Authorizing &		
The same of the same of the same of the same of the same of the same of the same of the same of the same of the same of the same of the same of the same of the same of the same of the same of the same of the same of the same of the same of the same of the same of the same of the same of the same of the same of the same of the same of the same of the same of the same of the same of the same of the same of the same of the same of the same of the same of the same of the same of the same of the same of the same of the same of the same of the same of the same of the same of the same of the same of the same of the same of the same of the same of the same of the same of the same of the same of the same of the same of the same of the same of the same of the same of the same of the same of the same of the same of the same of the same of the same of the same of the same of the same of the same of the same of the same of the same of the same of the same of the same of the same of the same of the same of the same of the same of the same of the same of the same of the same of the same of the same of the same of the same of the same of the same of the same of the same of the same of the same of the same of the same of the same of the same of the same of the same of the same of the same of the same of the same of the same of the same of the same of the same of the same of the same of the same of the same of the same of the same of the same of the same of the same of the same of the same of the same of the same of the same of the same of the same of the same of the same of the same of the same of the same of the same of the same of the same of the same of the same of the same of the same of the same of the same of the same of the same of the same of the same of the same of the same of the same of the same of the same of the same of the same of the same of the same of the same of the same of the same of the same of the same of the same of the same of the same of the same of the same of the same of the same of the same of the sa			Register's Office of Hamilton			-	pal	13
		* S	. Co., Tenn. in the Amount of \$40	3.95.	300 100 100 100	of the second contract of the contract of the contract of the contract of the contract of the contract of the contract of the contract of the contract of the contract of the contract of the contract of the contract of the contract of the contract of the contract of the contract of the contract of the contract of the contract of the contract of the contract of the contract of the contract of the contract of the contract of the contract of the contract of the contract of the contract of the contract of the contract of the contract of the contract of the contract of the contract of the contract of the contract of the contract of the contract of the contract of the contract of the contract of the contract of the contract of the contract of the contract of the contract of the contract of the contract of the contract of the contract of the contract of the contract of the contract of the contract of the contract of the contract of the contract of the contract of the contract of the contract of the contract of the contract of the contract of the contract of the contract of the contract of the contract of the contract of the contract of the contract of the contract of the contract of the contract of the contract of the contract of the contract of the contract of the contract of the contract of the contract of the contract of the contract of the contract of the contract of the contract of the contract of the contract of the contract of the contract of the contract of the contract of the contract of the contract of the contract of the contract of the contract of the contract of the contract of the contract of the contract of the contract of the contract of the contract of the contract of the contract of the contract of the contract of the contract of the contract of the contract of the contract of the contract of the contract of the contract of the contract of the contract of the contract of the contract of the contract of the contract of the contract of the contract of the contract of the contract of the contract of the	T	

					·		
		RESOLUTIONS			RESOLUTIONS		
		November 4, 1970 (Con't.)			' November 18,1970 (@pm 1 % ) }		
		RESOLUTION:			RESOLUTION: Rezoning from Agricultural &		
. –	: :	To Abandon a Drainage Easement_ Between Two Lots.	34	,,	Rural Residential Districts to		
		RESOLUTION:		(C	General Business District A  Tract of Land Being Part of Lot		
		To Amend the General County Fund Budget By Adding:			21, Section 13, Township 6,		
		Miscellaneous-Appropriation	( <del></del>	D	Range 3W on E. Brainerd Road. RESOLUTION:	49	
		\$80.75 RESOLUTION:			Accepting-Bid-of-Forrest-Cate- Ford, Inc. for one 1971 Model	************	<b></b>
		Accepting_Bid_of_Forrest=Cate Ford, Inc. for Three (3) New			10 Passenger Station Wagon for		
		1971-Model-Automobiles-and-One-			the Sheriff's Department in the Amount of \$3,526.00.	50	
		(1) Station Wagon, New 1971 for the Health Dept., in the Amount		· <del>// · · · · · · · · · · · · · · · · · </del>	RESOLUTION:		<b> </b>
· <del></del>		of-\$10,979.02.	<del></del> 35-	·	Amending Resolution of August 19, 1970. Authority to Accept		
		Authority to Accpet Offer of	- <del></del> -		Offer-of-Harold-LMiller-&wife, Mary H. & Ron Murphy &		
	<b>,</b>	Ansel H. Jordan and wifw, Zaida S. Jordan to Purchase Pt. SE ½			wife, Linda Kaye to Purchase	: 	
		of SW4 of Section 36, T1-R4,			more or less, Reeves # 1750A-	50	
		Harrison Creek Reeves #3205-8- 2,150' x 200', more or Less in			1-12 in the Amount of \$1,800.00	}	ļ. <u> </u>
**************************************		the Amount-of-\$107.00.	<del>35-</del>	· s <del> </del>	RESOLUTION: Authority@to Accept Offer of		
		Authority to Accept Offer of			John-W. Cotten-and-wife, Edna- H. Cotten to Purchase Lots 7 &		
4	· · · · · · · · · · · · · · · · · · ·	Ralph_DWilson_&_wife,_Ella Wilson to Purchase Lot 151, 152	·		8, Bl. 4, Ward ll, Price Addi-		
		White City, Ward 13, as shown in			tion #2, as Shown in Plat Book 22, Page 2, in the Regis-	. A	
		Plat Bk. 6, P. 56, in the Reg- ister's Office of Hamilton			ter's Office of Hamilton County	 	
		County, Tenn. in the Amount of \$200.00.	36		Tennessee in the Amount of \$100.00.	51	ļ
Annual to the second second second second second second second second second second second second second second second second second second second second second second second second second second second second second second second second second second second second second second second second second second second second second second second second second second second second second second second second second second second second second second second second second second second second second second second second second second second second second second second second second second second second second second second second second second second second second second second second second second second second second second second second second second second second second second second second second second second second second second second second second second second second second second second second second second second second second second second second second second second second second second second second second second second second second second second second second second second second second second second second second second second second second second second second second second second second second second second second second second second second second second second second second second second second second second second second second second second second second second second second second second second second second second second second second second second second second second second second second second second second second second second second second second second second second second second second second second second second second second second second second second second second second second second second second second second second second second second second second second second second second second second second second second second second second second second second second second second second second second second second second second second second second second second second second second se		RESOLUTION:			-RESOLUTION:		
·	<del></del>	Authority_to_Accept_Offer_of Allen R. Medlin to Purchase Lots		· <del></del>	donald E. Riley & wife, Char-		ļ
<del></del>		11 & 12, Ward 13, Pursley Heirs			lotte Riley to Purchase Lots 86 to 89, Ward 14, Pickens Sub-		
		Addition, as shown in Plat Bk. 7, P. 13, in the Register's	· · · · · · · · · · · · · · · · · · ·		division as shown in Plat Bk.		
		Office-of-Hamilton-County,Tenn. in the Amount of \$200.00.	37		2, P. 1, in the Register's Office of Hamilton County,	51	
		RESOLUTION:		, <del></del>	Tenn.—in-the-Amount-of-\$327.91 RESOLUTION:		
	); <del>«———————</del> »	Authority_to_Accept_Offer_of Mary Eileen Short to Purchase			Authority to Accept Offer of		
		W 33.2 of Lot 4, Block 6, Kings	·		Amy_L. Pickett, Single, & Mrs. Lena Pickett Bennett, Married,	c <del></del> >	
		Point Sub. as shown in Plat Bk. 16, P. 43 of the Register's	»	·	to Purchase Lot 83, Ward 13,		
	<u> </u>	Office-of-Hamilton-Co., Tenn., in the Amount of \$220.00.	37	CHECK MADE	Lee Allen Subdivision, as show in Plat Bk, P in	1	
		RESOLUTION:			the Register's-Office-of-Ham ilton County, Tenn. in the	· · · · · · · · · · · · · · · · · · ·	- v-
		Authority to Accept Offer of Ralph G. Lewis, Jr. to Purchase		· · · · · · · · · · · · · · · · · · ·	Amount of \$627.72.	52	
		Lots-61-&-65, Dallas-View-Sub division as shown in Plat Bk.			RESOLUTION: Authority to Accept Offer of		<b></b>
		14, P. 137 in the Register's	***************************************	:	Willie A. Mitchell & wife, Sheraline Mitchell to Purchase		
	···································	Office-of-Hamilton-County,-Tenn in the Amount of \$700.00.	38		Lots 9, 10, 11, 12 & 13,	,	<b> </b>
	-	RESOLUTION:			——— Wayne's-Subof-Hamilton's-Sub (Griffiths) of Glass Farm, as		<b></b>
: v		Authority to Accept Offer of Joe E. Price, Jr. to Purchase	·,	s	Shown in Plat Bk. 3, P. 9, in		<b> </b>
		Lots-10-&-11, Geo. WChamlee- Sub. Reeves #3267-2-12 & Reeves		: <del></del>	the Register's Office of Ham- ilton County, Tenn. in the		
		#3267-2-5; Pt. of Dl, Evans Tr.	<del></del>	-	Amount of \$327.49.	-53 -	-
		#10, HClay-Evans-Sub., Reeves #3223-14-13; & Lot 6, Bl. 41,,	<del></del>		Authority to Accept Offer of		
***		E. Chatta. Land Co. as shown in Plt . Bk. 3, P. 17 & 21, Reeves	<del>- Consistent and accord</del> e		Chas. Whitley-&-wife, Reita-M. Whitley to Purchase Lot 170,		
The state of the state of the state of the state of the state of the state of the state of the state of the state of the state of the state of the state of the state of the state of the state of the state of the state of the state of the state of the state of the state of the state of the state of the state of the state of the state of the state of the state of the state of the state of the state of the state of the state of the state of the state of the state of the state of the state of the state of the state of the state of the state of the state of the state of the state of the state of the state of the state of the state of the state of the state of the state of the state of the state of the state of the state of the state of the state of the state of the state of the state of the state of the state of the state of the state of the state of the state of the state of the state of the state of the state of the state of the state of the state of the state of the state of the state of the state of the state of the state of the state of the state of the state of the state of the state of the state of the state of the state of the state of the state of the state of the state of the state of the state of the state of the state of the state of the state of the state of the state of the state of the state of the state of the state of the state of the state of the state of the state of the state of the state of the state of the state of the state of the state of the state of the state of the state of the state of the state of the state of the state of the state of the state of the state of the state of the state of the state of the state of the state of the state of the state of the state of the state of the state of the state of the state of the state of the state of the state of the state of the state of the state of the state of the state of the state of the state of the state of the state of the state of the state of the state of the state of the state of the state of the state of the state of the state of the s		#3244-14-11 as shown in the	<del>elemente</del> e s		White City, as shown in Plat  Bk. 6, P. 39 or 56, in the		
		Register's-Office-of-Hamilton- County, Tenn. in the Amount of	,	·	Register's Office of Hamilton		
- Control Control Control Control Control Control Control Control Control Control Control Control Control Control Control Control Control Control Control Control Control Control Control Control Control Control Control Control Control Control Control Control Control Control Control Control Control Control Control Control Control Control Control Control Control Control Control Control Control Control Control Control Control Control Control Control Control Control Control Control Control Control Control Control Control Control Control Control Control Control Control Control Control Control Control Control Control Control Control Control Control Control Control Control Control Control Control Control Control Control Control Control Control Control Control Control Control Control Control Control Control Control Control Control Control Control Control Control Control Control Control Control Control Control Control Control Control Control Control Control Control Control Control Control Control Control Control Control Control Control Control Control Control Control Control Control Control Control Control Control Control Control Control Control Control Control Control Control Control Control Control Control Control Control Control Control Control Control Control Control Control Control Control Control Control Control Control Control Control Control Control Control Control Control Control Control Control Control Control Control Control Control Control Control Control Control Control Control Control Control Control Control Control Control Control Control Control Control Control Control Control Control Control Control Control Control Control Control Control Control Control Control Control Control Control Control Control Control Control Control Control Control Control Control Control Control Control Control Control Control Control Control Control Control Control Control Control Control Control Control Control Control Control Control Control Control Control Control Control Control Control Control Control Control Control Cont		\$653.00.	38	(	County, Tenn. in the Amount of \$225.50.	53	
	***************************************	-RESOLUTION:	-	Million Bengar (Apathicipaly)	RESOLUTION:		
		Carl L. Gibson, Jr., to Purchase Lots 3 & 4, Bl. 6, Anderson,	•	( The second section of the second second second second second second second second second second second second second second second second second second second second second second second second second second second second second second second second second second second second second second second second second second second second second second second second second second second second second second second second second second second second second second second second second second second second second second second second second second second second second second second second second second second second second second second second second second second second second second second second second second second second second second second second second second second second second second second second second second second second second second second second second second second second second second second second second second second second second second second second second second second second second second second second second second second second second second second second second second second second second second second second second second second second second second second second second second second second second second second second second second second second second second second second second second second second second second second second second second second second second second second second second second second second second second second second second second second second second second second second second second second second second second second second second second second second second second second second second second second second second second second second second second second second second second second second second second second second second second second second second second second second second second second second second second second second second second second second second second second second second second second second second second second second second second second second se	Authority to Accept-Offer of Wm. L. Thomas to Purchase Lot		,
		Ford & Reed Subdivision, as sho	vn		s. 25 ft. of 15, Bl. 5, Boyce town, as shown in-Plat Bk.	· · · · · · · · · · · · · · · · · · ·	
		in Pl. Bk. 6, P. 5 in the Reg- ister's Office of Hamilton Co.,			P, in the Register's	<b>,</b>	
		Tenn. & E5 of 12 All of 13 to 1	5,	Programme and a result of the control of the control of the control of the control of the control of the control of the control of the control of the control of the control of the control of the control of the control of the control of the control of the control of the control of the control of the control of the control of the control of the control of the control of the control of the control of the control of the control of the control of the control of the control of the control of the control of the control of the control of the control of the control of the control of the control of the control of the control of the control of the control of the control of the control of the control of the control of the control of the control of the control of the control of the control of the control of the control of the control of the control of the control of the control of the control of the control of the control of the control of the control of the control of the control of the control of the control of the control of the control of the control of the control of the control of the control of the control of the control of the control of the control of the control of the control of the control of the control of the control of the control of the control of the control of the control of the control of the control of the control of the control of the control of the control of the control of the control of the control of the control of the control of the control of the control of the control of the control of the control of the control of the control of the control of the control of the control of the control of the control of the control of the control of the control of the control of the control of the control of the control of the control of the control of the control of the control of the control of the control of the control of the control of the control of the control of the control of the control of the control of the control of the control of the control of the control of the control of the control of the contro	Office of Hamilton County,  Tenn. in the Amount of \$200.00	54	
		Bl. 41, E. Chatta. Middle Sec., Reeves #3244-14-2 as shown in			RESOLUTION:		
		Pl. Bk. 3, P. 17 & 21 in the			Authority to Accept Offer of Wm. O. Rivers, Jr. & wife, De-	· · · · · · · · · · · · · · · · · · ·	
		Co., Tenn. in the Amount of			havilland Rivers to Purchase	,	
	,	\$1,500.00. RESOLUTION:	39	-	Stratton Sub., as shown in Pl.		
		Authority to Accept Offer of Jos. C. Herman & wife, Louise		g. sa de san i A saar	Bk , P. ; Lot 53, Ward 12, Miss. Park Resub., as shown	N	<b>71</b>
		T. to Purchast Pt. S.E. of	********	. )	in Pl. Bk. 6, P. 45; Lots 37 & 38, Ward 12, P.S. Griffith Sub		Pa
-	grand of the second of the sec	more or less Reeyes #3194-10-3	39	و په د بريت مستخدمه د سي	as shown in Plat Bk. 3, P. 46	▼. <u> </u>	

	¥	RESOLUTIONS		•	RESOLUTIONS		
		' November 18, 1970 (Con't.)			December 2, 1970 (Con't.)		,
		and Lot 63, Ward 12, Mission Pl. Resub., as-shown-in-Plat-			RESOLUTION: Authority to Accept Offer of		
		Bk. 6, P. 45 in the Register's			Gary Edward Randall & wife, ——Martha-Randall-to-Purchase-Lot-		
· <del></del> ,	c- <del></del>	Office of Hamilton County,Tennin_the_Amount_of_\$769.50	54		11, Bl. 40, Ward 12, Van Demans Subdivision, Reeves Tax #9-1-31,	·	
	-:	RESOLUTION: Authority to Accept Offer of	/		as_shown_in_Plat_Bk2,_P18,_	·	
		Chas. H. Friddell & wife, Call: Lee Fridell to Purchase-Parcel	.e		in the Register's Office of Ham- ilton County, Tenn. in the		
		#1,-Lots-17-&-18,-Bl2,-High- lands Subdivision, as shown in			Amount of \$100.00. RESOLUTION:	74	
		Pl. Bk. 29, P. 6; Parcel #2,	· ( <del>*</del>		Authority-to-Accept-Offer_of Roy D. Cronon to Purchase Lots		
- 119000 - 120000 1		Lot 23, Block 22, Ward 17,  CLCIRy #1 Subdivision as shown			16 & 17, Block 25, Ward 13,		
+		in Plat Bk. 31, P. 3, & Parcel #3, Lots 16, 19, 20, 23, 24,27			Blvd. Park, Reeves Tax #167-27-6 and #167-27-7, as shown in Plat	9	·
<del></del>		28 & 31, Ward 17, J. T. Thomas ——Subdivision-as-shown-in-Plat—			Book , Page , in the Register's Office of Hamilton		
		Bk. 10, P. 28, in the Register			County, Tenn. in the Amount of	72	
		Office of Hamilton County, Teni in_the_Amount_of_\$1,463.00	1.		Decembér 16, 1970 RESOLUTION:		
		December 2, 1970 RESOLUTION:	,		Rezoning from Agricultural Dis-		
10 <b>91</b> Co-100-00-0	< <del></del>	Accepting Option from Chatta-			trict to Urban Residential Dis- 	·	
		nooga Disposal, Inc., & Pur- chasing-Eleven-&-one-half-(-11½	)	1	Len G. Robinson Tract and a  Part of the Perry Robinson		
		Acres of Land Adjacent to the City of Chattanooga Landfill			Tract. RESOLUTION:	_78	
	:	at_Summit, in_Hamilton_County, Tennessee.	65			·	
r 0		RESOLUTION:			Rezoning from Agricultural Dis-		
		Rezoning from Agricultural District to Rural Residential		ļ. <del></del> -	trict-to-Urban-Residential-Dis- trict:A Tract of Land Being A		
	<del></del>	District-a-Tract-of-Land-Being in the SW ¼ of the NW ¼ of			Portion of the S.R.& T.B. SHOE-		
-		Section 32, Township 3, Range 2, W. of the Basis Line, Ocoee			RESOLUTION:	79	
		District.	66		To Declare Forest Dale Lane and Forest Wood Lane District Roads	l l	. Art
, - /	:	RESOLUTION: Rezoning from Agricultural			RESOLUTION:To-Amend-Resolution-Dated-Aug-		
		District to Rural Residential District-a-Tract-of-Land,			ust 5, 1970: Decrease Federal		
		Being a Part of the Wallace Moon Tract.	66		Programs-Summer Camping Program \$4,200.00 in School Fund. In-		
		RESOLUTION:			crease Federal Program-Summer Camping Program \$4,200.00 in		
• • <del>•••</del> ••		Rezoning from Rural Residentia  District to Local Business	1.		89-10 Fund. RESOLUTION:	80	
		District a Tract of Land Being a Part of the NW 1/4 of Section	,		Accepting-Bid-of-Forrest-Gate-		
1449 - 140 1		31, Township 5, Range 3, W. of the Basis Line in the Ocoee	:	<b></b>	Ford, Inc., for Two new 1971  Model Automobiles for the High-		
		District.	<del></del> 67-		way Department in the Amount of \$5,947.80.	81	
: acades, ac Names : 1		RESOLUTION: To Amend theCounty General			-RESOLUTION:		
		Fund-Budget-by-Adding; Miscellaneous Appropriation .	68		Hamilton County Election Com-		
· <del></del>	,,	RESOLUTION:			mission_to_Chnge_the_Existing Precinct Boundaries of College-		
*** - 1		To Declare Stonehenge Drive A District Road.	68		dale to be Co-Extensive with the Boundaries of the City of		
g der i stagen i saget		RESOLUTION: ToDeclare Granda Drive &			Collegedale as they Exist after the Annexation of Dec. 3, 1970.		
płowy <del>nia i</del>		Maromede Lane District RoadsRESOLUTION:	69		(CITY OF COLLEGEDALE MAP)	83	Marie de la companya de la companya de la companya de la companya de la companya de la companya de la companya
	: <del></del>	To Declare Esquire Drive and Esquire Lane District Roads.	69		RESOLUTION:Accepting_Bids_of_Vulcan_Materi		
e 1944		RESOLUTION:		ļ <del></del> -:	als Co. & Mid-State Materials Co., Inc. for a Six Months		Callegrature and Callegrature as the Control of State and Callegrature and Callegrature and Callegrature and Callegrature and Callegrature and Callegrature and Callegrature and Callegrature and Callegrature and Callegrature and Callegrature and Callegrature and Callegrature and Callegrature and Callegrature and Callegrature and Callegrature and Callegrature and Callegrature and Callegrature and Callegrature and Callegrature and Callegrature and Callegrature and Callegrature and Callegrature and Callegrature and Callegrature and Callegrature and Callegrature and Callegrature and Callegrature and Callegrature and Callegrature and Callegrature and Callegrature and Callegrature and Callegrature and Callegrature and Callegrature and Callegrature and Callegrature and Callegrature and Callegrature and Callegrature and Callegrature and Callegrature and Callegrature and Callegrature and Callegrature and Callegrature and Callegrature and Callegrature and Callegrature and Callegrature and Callegrature and Callegrature and Callegrature and Callegrature and Callegrature and Callegrature and Callegrature and Callegrature and Callegrature and Callegrature and Callegrature and Callegrature and Callegrature and Callegrature and Callegrature and Callegrature and Callegrature and Callegrature and Callegrature and Callegrature and Callegrature and Callegrature and Callegrature and Callegrature and Callegrature and Callegrature and Callegrature and Callegrature and Callegrature and Callegrature and Callegrature and Callegrature and Callegrature and Callegrature and Callegrature and Callegrature and Callegrature and Callegrature and Callegrature and Callegrature and Callegrature and Callegrature and Callegrature and Callegrature and Callegrature and Callegrature and Callegrature and Callegrature and Callegrature and Callegrature and Callegrature and Callegrature and Callegrature and Callegrature and Callegrature and Callegrature and Callegrature and Callegrature and Callegrature and Callegrature and Callegrature and Callegrature and
ndedo	, <del></del>	To Declare Cary Lane & Dana Lane District Roads.	69		Supply of Road Materials for the Hamilton County Highway De-		
		RESOLUTION: Authority to Accept Offer of			partment.	-84	
tole described	andersones and	H. Dean Gross, Charles A. Lee, Charles L. Alsobrook & Danny			RESOLUTION: Authority to Grant Twenty-five		
· #www.c	- · - ·	J. Rowland to Purchase Lot 12,	وهجه مهار مهدا التجالسجي		Thousand Dollars (\$25,000.00) —  Maximum Exemption from Taxes		
		Bl. 40, Ward 12, Van Demans Subdivision, Reeves Tax #9-1-30	) ,		on the Property of Willis Aller in-Accordance with Tenn. Code	)	
	,,,,,	as shown in Plat Bk. 2, P. 18, in the Register's Office of			Annotated 67-509 with Amendment	s	
		Hamilton County, Tenn. in the			Adding Exemptions to Disabled Veterans.	84	and the second second second second second second second second second second second second second second second second second second second second second second second second second second second second second second second second second second second second second second second second second second second second second second second second second second second second second second second second second second second second second second second second second second second second second second second second second second second second second second second second second second second second second second second second second second second second second second second second second second second second second second second second second second second second second second second second second second second second second second second second second second second second second second second second second second second second second second second second second second second second second second second second second second second second second second second second second second second second second second second second second second second second second second second second second second second second second second second second second second second second second second second second second second second second second second second second second second second second second second second second second second second second second second second second second second second second second second second second second second second second second second second second second second second second second second second second second second second second second second second second second second second second second second second second second second second second second second second second second second second second second second second second second second second second second second second second second second second second second second second second second second second second second second second second second second second s
•		Amount of \$100.00. RESOLUTION:	70	<u></u>	RESOLUTION:		
		Authority to Accept Offer of Ronnie E. Hawk to Purchase Lot		<b></b>	Thousand Dollars (\$25,000.00)  Maximum Exemption from Taxes		
		121, Frazier's #2, Reeves Tax #29-22-5, as shown in Pl.	of c <del>algori</del> tors = 0 to	<b> </b>	on the Property of C. A. Windso	r	Champion and Champion (Champion) and Champion (Champion)
* **	. 184 - 19	Bk. 5, P. 62, in the Register'			in Accordance with Tenn. Code Annotated 67-509 With Amendmen	ts -	e consiste species of the species and the species and the species and the species and the species and the species and the species and the species and the species and the species and the species and the species and the species and the species and the species and the species and the species and the species and the species and the species and the species and the species and the species and the species and the species and the species and the species and the species and the species and the species and the species and the species and the species and the species and the species and the species and the species and the species and the species and the species and the species and the species and the species and the species and the species and the species and the species and the species and the species and the species and the species and the species and the species and the species and the species and the species and the species and the species and the species and the species and the species and the species and the species and the species and the species and the species and the species and the species and the species and the species and the species and the species and the species and the species and the species and the species and the species and the species and the species and the species and the species and the species and the species and the species and the species and the species and the species and the species and the species and the species and the species and the species and the species and the species and the species and the species and the species and the species and the species and the species and the species and the species and the species and the species and the species and the species and the species and the species and the species and the species and the species and the species and the species and the species and the species and the species and the species and the species and the species and the species and the species and the species and the species and the species and the species and the species and the spec
		Office of Hamilton County, Tenn. in the Amount of \$50.00.	71		Adding Exemptions to Disabled Veterans.	-85	-0
	٠.	e e e e e e e e e e e e e e e e e e e				gener with ga agenty	

		RESOLUTIONS			RESOLUTIONS		
		December 16, 1970 (Con't.)			January 20, 1971 (Con't.)		
		RESOLUTION:	0.5		Act of 1968, as Amended.	105	
		Accepting_Bid_of_RCA_for_Two Walkie-Talkies for the Sheriff's	_85_ s		RESOLUTION: Resolution-Authorizing the	<del> </del>	
		Dept. in the Amount of \$1,361.40 RESOLUTION:	) <del>.      </del>		County-Judge-to-Contract-with- the City of Chattanooga for		
		Authority to Accept Offer of			the Joint Operation of a Sani-		
		William-L. Ventress-&-Dorothy-Y Ventress, Widow, to Purchase			tary-Landfill-on-a-Temporary Basis.	106	
		Lot 2, T. P. Davis Subdivision,		· · · · · · · · · · · · · · · · · · ·	RESOLUTION:Setting_the_Terms_of_Service		
		Reeves_Tax_#181-13-9, Ward_18, as shown in Plat Bk. 5, P. 56,			for Members of the Hamilton		
		in the Register's Office of Hamilton Co., Tenn. in the	,	<u>.</u>	County-Beer-Board-&-Providing- for the Appointment of its		
		Amount of \$150.00.	86		Chairman.	107	
		-RESOLUTION: Authority to Accept Offer of	,		February 3, 1971 RESOLUTION:		
		George Stanley Woods & wife,  Hannah Woods to Purchase Lot	<del></del>		Resolution-Rezoning from Rural Residential & Agricultural Dis-	1	
<u></u>		17, Bl. 40, Ward 12, Van Demans	· <del></del>		tricts to Local Business Dis-		
		Subdivision Reeves Tax #931-25, as Shown in Plat Bk. 2, P. 18,	*		trict-a-Tract-of-Land-Being A Part of Lot 1 & Lot 2 of the		
		in the Register's Office of			John Rawlston Estate. RESOLUTION:	108	
		Hamilton-County, Tenn. in the Amount of \$100.00.	86		Rezoning from Agricultural Dis-		
	:	RESOLUTION:Authority_to_Accept_Offer_of			trict to Rural Residential District the Following Tracts of		
	:	Tom Woods & wife, Norma J.			Land Being a Part of the Forme	-	
<del></del>		Woods to Purchase Lot 18, Bl.  f 40, Ward 12, Van Demans Subdivis			Same-E:-Keese-Tract-&-Located- at the Intersection of Dallas		
		ion, Reeves Tax #9-1-24, as			Hollow Road & Smith Morgan	_109	
		Shown in Plat Bk. 2, P. 18, in the Register's Office of Hamilton	on		RESOLUTION:		
		County, Tenn. in the Amount of	87_		Accepting Bid of Forrest Cate Ford, Inc. for one new 1971		
	,	January 6, 1971	O:/_		Police Car for the Sheriff's		
		RESOLUTION: (No Heading) (Additional County Attorney for			Department—in—the—Amount—of——\$3,170.34.	110	
	,	(Sheriff's Office.	97	<u> </u>	RESOLUTION:To_Declare_Clipper_Drive,_St		
		-RESOLUTION: Rezoning from Rural Residential			Lawrence Road, Elbe Drive,		
		District to Tourist Court &Motel_District_A_Tract_of_Land_			Nile Road & Danube Drive Dis- trict Roads.	112	
		Being Lots 5, 6 & Part of 7 of			RESOLUTION:		•
-		the Jewell Tract. (DENIED) RESOLUTION:	-99—		Changing-the-Name-of-Canyon		
		Rezoning from Agricultural Dis- trict-to-General-Business-Dis-			and/or Thrasher Canyon Road to	_112	
		trict a Tract of Land Being			Cash_Canyon_Road. February 17, 1971 		
		Lots 25 & 26 of Pitners' Addi- tion to East Brainerd. (DENIED)	99		Rezoning from Agricultural Dis	1	
		RESOLUTION:			trict to Rural Residential Dis		
		Authority to Accept Offer of Wm. F. Hatfield & wife, Aline			Part of the Southwest Quarter of-Section-4-&-and-the-Southea	a.t.	
	,	R. to Purchase Lots 8 & 9, Bl.  8, Signal-Hills-Subdivision_as_			Quarter of Section 5, Township	1	
		Recorded in Plat Bk. 8, Page 5			1 South, Range 2, West of the Basis_Line,_Ocoee_District	114_	
		in the Register's Office of  Hamilton County, Tenn. in the			RESOLUTION:		
		Amount of \$200.00.	100		Rezoning from Rural Residentia  District To Local Business Dis	1	
		RESOLUTION: (No Heading) (Bids for Contracts to be sub-		1	trict a Tract of Land Being A Part-of-Section-20, Township		
		(mitted to Council Members, (before-vote-is-taken.	_101		5, Range 3, West of the Basis		
		January 20, 1971			Line, Ocoee District. (DENIED)  RESOLUTION:	115	
		RESOLUTION: Rezoning from Rural Residential			Rezoning from Agricultural Dis	1	
		District to Local Business Dis- trict-a-Tract-Adjoining-the-			trict to Rural Residential Dis		
		Signal Terrace Subdivision.	103		A Part of Lot 66, Chattanooga Garden-Farms-Subdivision.	-116-	
		RESOLUTION:			RESOLUTION:		
		trict to Urban Residential Dis-			Accepting the Bid of Gulf Oil Company-for-Approximately-		,
	·	trict a Tract of Land Being A Part of the Northeast Quarter	<del></del>		65,000 Gallons of Premium Gas-	1	
		of Section 17 & a Part of the South Half of Section 18,	· <del></del> >		oline, 98 Octane or Better, in the Amount of \$ .1323.	116_	<u> </u>
		Township 1, Range 2, West of			RESOLUTION: To Declare Highcrest Drive,		
		the Basis Line Ocoee DistrictRESOLUTION:	104		Highcrest Court and Wingate		) (2
·		A Resolution authorizing the	,	 	Lane District Roads	117	
		County Judge of Hamilton County to Make Application for Funds			To Declare Battlefield Trail	<del> </del>	
		For Planning and the Construction of a County Jail to the	« <del></del>		A District Road.	117	l _i
		Tennessee Law Enforcement Plan-	:		, , , , , , , , , , , , , , , , , , , ,	ļ	
		ning Commission, & the Law Enforcement-Assistance-Adminis	<b>-</b>				-1-
		tration, Under the Omnibus	: <del></del>				77'
		Crime Control & Safe Streets					

ļ		•	·				
		RESOLUTIONS			RESOLUTIONS		
		March 3, 1971			March 3, 1971 (Con't.)		,
		RESOLUTION:			RESOLUTION:		
		Rezoning from Agricultural District to Rural Residential Dis-		<del></del>	Authority_to_Accept_Offer_of ' ' Lillian Mae Mulkey to Purchase		
		trict-A-Tract-of-Land-Being-A-	41	-	Lot 20, Allen Brothers Sub-of		
		Part of the Edgar W. Dent Estat RESOLUTION:	e.	<del></del> .	Pt. 10 & 11, DeSabla Home Place Reeves Tax #160-1-3, as shown in		**************************************
		Rezoning-from-Local-Business			Plat-Bk.5,-P.51,-in-the-Regis	<u> </u>	
		District to General Business District a Tract of Land Being			ter's Office of Hamilton County Tenn. in the Amount of \$100.00.	1 1	
		Tracts 2, Part of 4, 6, 8, Tracts 10, 12, 14, 16, 18, &			-RESOLUTION:	_	
		Part of 20 of Lee Parkway.	124-		Authority to Accept Offer of  Harold E. Shrader to Purchase		
		RESOLUTION:  Rezoning from Agricultural Dis-			Lot 8, Bl. 24, Ward 12, Sherman		
			41		Park, Reeves Tax #8-18-3; as shown-in-Plat-Bk. 4-P. 30-in-		
		A Tract of Land Being A Part of the Rebecca Hamill Wilson	<u> </u>		the Register's Office of Hamil- ton County, Tennessee in the		
		Tract	125		Amount_of_\$200.00.	132	
.1		RESOLUTION:  Rezoning from Agricultural Dist			RESOLUTION: Accepting Bid of E. T. Schaerer		-
		trict to Urban Residential Dis-			to Furnish All ôf Labor &		
	•	trict A Tract of Land Known as the Late-Fred-Hixson-Tract.	126_		Material to Repair Plaster at ———————————————————————————————————		
		RESOLUTION:			Amount of \$527.40.	133	
		Rezoning from Agricultural Dis- trict_to_Urban_Residential_Dis-			March 17, 1971 -RESOLUTION:		
		trict a Tract of Land Being the	11		To Amend County General Fund		
		North 30 Acres of Lot No. 4 & a Part of Lot 5 of the Fred			Budget By Adding the Following: Miscellaneous Appropriation in		
		Lovelady EstateRESOLUTION:	126		the Amount of \$170.19, Unclaimed		
		Rezoning from A ricultural Dis-			Check-Voided-June-30, 1970-R. P. Scott Construction Company.	155	
		trict to Urban Residential Dis- trict_a_Tract_of_Land_Being_in			RESOLUTION:		· · · · · · · · · · · · · · · · · · ·
•		the Third Civil District.	127		To-Declare-Jenkins-Lane-A District Road.	156	***************************************
		RESOLUTION:  Rezoning from Agricultural Dis-			RESOLUTION:		
		trict to Rural Residential Dis			To Declare Midfield Drive, Brookside Drive, Edgefield Drive	· · · · · · · · · · · · · · · · · · ·	
		trict-a-Tract-of-Land-Being-a- Part of the NW 1/4 of Section			Edgefreld-Court, Dalefield-Lane and Glenfield Lane District		
		16, Township 1, Range 2, W. of	· · ·		Roads 2nd Class.	156	
	: <del></del>	the_Basis_Line,_Ocoee_District. RESOLUTION:	_128		-RESOLUTION: To Declare Echo Glen Drive,		
		Authority to Accept Offer of			Juliana Lane and Valerie Lane		
		James B.Williams & wife,Alice R. Williams, & James H. Dill,			District_Roads	_156	<u> </u>
		Sr., &-wife, Betty-MDill,			Authority to Accept Offer of		,
		to Purchase Lot 28, Spears Addition, Ward 17, Reeves Tx.			C. W. Randolph, Jr. to Purchase Lots 2 and 6, Block N. Del Ray		-
		#22-3-6, as shown in Plat Bk.			Park, as shown in Plat Book		
		<pre>1, P. 27, in the Register's Office of Hamilton County, Tenn.</pre>			11, Page 15, in the Register's Office of Hamilton County, Tenn.		
		in the Amount of \$150.00.  RESOLUTION:	129		in the Amount of \$262.52.	157	
	·	Authority-to-Accept-Offer-of-	· .		RESOLUTION:Authority-to-Accept-Offer-of		
	·	Phillip T. Mann & wife, Marilyn M. Mann, & John David Lane &	1		Johnny E. Harden and wife, Mary		
		wife, Martha V. Lane to Pur-			M. to Purchase Pt. N.E. of 4 of N.W. 4 of Section 12, T2, R4,	<u> </u>	
		chase Lot W20 N½ of 11, Bl. B, ———Ward-6, Forts-No. 2-Subdivision	1		30' X 150' More or Less, Reeves		-
		Reeves Tax #101@13-6, as shown			Tax #3246-1-15D in the Amount of \$50.00.	157	
		in Plat Bk. 5, P. 15, in the Register's-Office-of-Hamilton			RESOLUTION:  Authority-to-Accept-Offer-of-		
		County, Tenn. in the Amount of			Charles Norman Bradley and wife		
		\$100.00.  RESOLUTION:	130		Frances W. Bradley to Purchase Lot_6, Block_15, Ward_12, Cagles		
		Authority to Accept Offer of			2nd Addition, Reeves Tax #12-21-		
		Jake Jefferson & wife, Mattie Jefferson to Purchase Lot N30			5, as shown in Plat Bk. 4, P. 22 in the Register's Office of	,	
		of E90 of Bl. 2, Ward 19,			Hamilton County, Tenn. in the		
		Rogers-Addition, Reeves-Tax	130		Amount-of-\$100.00.	-158	
		Bk. 6, P. 60, in the Register's	5    T		Authority to Accept Offer of		
		Office-of-Hamilton-County, Tenn. in the Amount of \$750.00			Mrs. Aleen-Hayes-to-Purchase South 2 of Lot 3, Block 1, Oak		The state of the state of the state of the state of the state of the state of the state of the state of the state of the state of the state of the state of the state of the state of the state of the state of the state of the state of the state of the state of the state of the state of the state of the state of the state of the state of the state of the state of the state of the state of the state of the state of the state of the state of the state of the state of the state of the state of the state of the state of the state of the state of the state of the state of the state of the state of the state of the state of the state of the state of the state of the state of the state of the state of the state of the state of the state of the state of the state of the state of the state of the state of the state of the state of the state of the state of the state of the state of the state of the state of the state of the state of the state of the state of the state of the state of the state of the state of the state of the state of the state of the state of the state of the state of the state of the state of the state of the state of the state of the state of the state of the state of the state of the state of the state of the state of the state of the state of the state of the state of the state of the state of the state of the state of the state of the state of the state of the state of the state of the state of the state of the state of the state of the state of the state of the state of the state of the state of the state of the state of the state of the state of the state of the state of the state of the state of the state of the state of the state of the state of the state of the state of the state of the state of the state of the state of the state of the state of the state of the state of the state of the state of the state of the state of the state of the state of the state of the state of the state of the state of the state of the state of the state of the state of the state of the state of the state of the s
		RESOLUTION:Authority_to_Accept_Offercof			Park, as shown in Plat Bk. 9,		
		William L. Burns & wife, Doris			P. 19-in-the-Register's Office of Hamilton County, Tenn. in	<del></del>	·
		Bl. 5, Ward 15, Belvoir Park,			the Amount of \$375.00.	159	·
	<del></del>	Reeves Tax #97-1-6, as shown			RESOLUTION: Authority to Accept Offer of		
		in-Plat-Bk. 8, P. 49, in-the- Register's Office of Hamilton			Allie-Taylor-to-Purchase-South-		,
	<u> </u>	County, Tenn. in the Amount of			25' of Lot 3, Lot 6 & Lot 7, Block O, Del Ray Park, as shown		
<u> </u>		\$200.00.	_131		in Plat Bk. 11, P. 15 in the		
	F. Y				Register's Office of Hamilton Co. Tenn. in the Amount of	150	
<u> </u>	- C. C.				\$278.63.	159	
- 11	- 1		li li				

:		RESOLUTIONS			RESOLUTIONS		
·							
		March 17, 1971 (Con't.) RESOLUTION:			April 7, 1971 (Con't.)  Adding Exemptions to Disabled		
-	•	Authority_to_Accept_Offer_of			Veterans. April 21, 1971	180	
		David Boliles to Purchase Lot 3, Block M, & Lot 4, Bl. G, Del Ray	7		-RESOLUTION:		
		Park, as shown in Plat Bk. 11, P. 15, in the Register's Office	- <del></del>		Closure & Abandonment of the Following Unopened & Unnamed		
		of-Hamilton-County, Tennin	· <del>*!*****</del> *		Streets-Being-in-the-Grubb		
		the Amount of \$816.00.	160		Subdivision: -RESOLUTION:	182	
		Accepting_Bid_of_Parker=Warren_		- C	Accepting the Proposal of the	, <del></del>	
		Chrysler-Plymouth, Inc. for 2 Police Cars for the Sheriff's	160		Burroughs Corporation for A  Check-Signing-Machine-in-the-	<u> </u>	
		Dept. in the Amount of \$5,685.18	<b>.</b>	· · · · · · · · · · · · · · · · · · ·	Amount of \$2,112.75. RESOLUTION:	183	
		To-Amend-the-County-General-Fund	1		Ratifying-And-Approving-House-	<del></del>	
		Budget by Adding the Following: Miscellaneous Appropriation in			Bill No. 185, Chapter No. 55, Private Acts of 1971.	183	
		the_Amount_of_\$124.00,_Tax	7.63		_RESOLUTION: To Amend the County General		
	es <del></del>	Refund. April 7, 1971	161		Fund Budget by Adding the		
		RESOLUTION:  Rezoning from Agricultural Dis-			Following: Miscellaneous Appropriations inthe Amount		
		trict-to-Urban-Residential-Dis-		S	of-\$6.90	_184	
	i	trict a Tract of Land Being the Northwest 91' of Lots 3, 4,5,	s	5	RESOLUTION: Authority for County Judge in		
·		and-all-of-Lots-26'-& 27-of			Consideration_of_\$1.00_to_Sign_	<u> </u>	
		Chattanooga Garden Farms. RESOLUTION:	174		Quit Claim Deed Conveying to the Town of Lookout Mountain,		
		Accepting Bid of Ownbey Sheet  Metal Co. for Two air condition			Tennessee Lot 8, Block 3, L. M. Land Company Addition as Record		-
		ers to be Installed in the			ed-in-Plat-Bk3,-P32-in-the-	1	
		Amount of \$5675.00. One 5-Ton Unit for Mrs. Hixson's Office			Register's Office of Hamilton County, Tennessee.	185	iliz <del>oar</del> e <del>se</del>
		in_the-Amount-of-\$2275.00-and-			RESOLUTION:		<u> </u>
		One 7½ Ton Unit for Mr. Noble's Office, in the Amount of \$3400.	1	· · · · · · · · · · · · · · · · · · ·	Authority to Accept Offer of Reed L. Bacon & wife, Bessie W.		
		RESOLUTION:  Rezoning from Rural Residential			to Purchase Pt. SE 25 of SW 25 Sec. 9 T2-R3, Reeves No. 3239-	- 24	
which the party of the party of the party of the party of the party of the party of the party of the party of the party of the party of the party of the party of the party of the party of the party of the party of the party of the party of the party of the party of the party of the party of the party of the party of the party of the party of the party of the party of the party of the party of the party of the party of the party of the party of the party of the party of the party of the party of the party of the party of the party of the party of the party of the party of the party of the party of the party of the party of the party of the party of the party of the party of the party of the party of the party of the party of the party of the party of the party of the party of the party of the party of the party of the party of the party of the party of the party of the party of the party of the party of the party of the party of the party of the party of the party of the party of the party of the party of the party of the party of the party of the party of the party of the party of the party of the party of the party of the party of the party of the party of the party of the party of the party of the party of the party of the party of the party of the party of the party of the party of the party of the party of the party of the party of the party of the party of the party of the party of the party of the party of the party of the party of the party of the party of the party of the party of the party of the party of the party of the party of the party of the party of the party of the party of the party of the party of the party of the party of the party of the party of the party of the party of the party of the party of the party of the party of the party of the party of the party of the party of the party of the party of the party of the party of the party of the party of the party of the party of the party of the party of the party of the party of the party of the party of the party of the party of the party of	· · · · · · · · · · · · · · · · · · ·	and Agricultural Districts to			24-1-in-the-Amount-of-\$200.00	-185	
		Local Business District the Following Tracts of Land Being			RESOLUTION:  Authority to Accept Offer of	·	
		a-Part-of-the-SE Quarter-of-the		·	George A. Hassler to Purchase_	· c ===================================	
		SE Quarter of Section 11, Town- ship 2, Range 5, West of the			N 15' of Lot 1, Bl. P, Del Ray Park, Reeves No. 318-8-16		<u> </u>
		Basis_Line_Ocoee_District RESOLUTION:	_175		in the Amount of \$50.00.  RESOLUTION:	186	
		Rezoning-from-Agricultural Dis-			Authorizing-County-Judge-to		
		trict to Urban Residential Dis- trict a Tract of Land Being A			Exercise Certain Options for Right-Of-Way on East Brainerd		
		Part of the SW Quarter of Section			Road.	_186	
		19, Township 5, North or 1 South Range 2, West of the Basis Line			RESOLUTION:		
:		in the Ocoee District. (DENIED) RESOLUTION:	_176		for Approximately 65,000  Gallons of Premium Gasoline for		
		Rezoning-from-Agricultural-to-			the-Gas-Station-&-Silverdale	·	, <u>, , , , , , , , , , , , , , , , , , </u>
	.,	Rural Residential District as Tract of Land Being the East			Shop in the Amount of \$.1279.  Bid to be for a Three Months	 	
			5 <del>111</del>		Supply 4-26-71 thru 7-26-71.  May 5, 1971	188	
*		3, Range 3, West, Fractional Township 5 North.	_177_		-RESOLUTION:		
		RESOLUTION:  Rezoning from Agricultural Dis-	< <del></del>		Rezoning From Agricultural Dis- trict to Rural Residential Dis-	i	
		triet-to-Urban-Residential-Dis-			trict a_Tract of Land Located_		
		trict a Tract of Land Being in the NW ¼ of Section 23, Town-	»		on the North Side of Browntown Road West of the Intersection		
		ship 6, North 2 South, Range 3, West of the Basis Line Ocoee			of Old Dayton Pike & Browntown Road.	208	
		District.	178-		-RESOLUTION:	200	ļ
in a settler a sa telephological third comprehension of the phological consistence of		RESOLUTION:  Rezoning from Agricultural &			Rezoning from Agricultural to Rural Residential District a		<b> </b>
		Rural-Residential-Districts to		-			
		Urban Residential District A Tract of Land Being a part of			North Side of Fuller Road some 2380' E. of E. Brainerd Road.	208	
		Lot-6, Wendy-Hills-Subdivision- & some Undeveloped Land South	rengament amount		RESOLUTION:  Rezoning from Agricultural Dis-	<u></u>	
and the second second second second second second second second second second second second second second second second second second second second second second second second second second second second second second second second second second second second second second second second second second second second second second second second second second second second second second second second second second second second second second second second second second second second second second second second second second second second second second second second second second second second second second second second second second second second second second second second second second second second second second second second second second second second second second second second second second second second second second second second second second second second second second second second second second second second second second second second second second second second second second second second second second second second second second second second second second second second second second second second second second second second second second second second second second second second second second second second second second second second second second second second second second second second second second second second second second second second second second second second second second second second second second second second second second second second second second second second second second second second second second second second second second second second second second second second second second second second second second second second second second second second second second second second second second second second second second second second second second second second second second second second second second second second second second second second second second second second second second second second second second second second second second second second second second second s		of Charwood Estates.	178	e (. <del>najvernostas) e este districto</del> e este antica (.	trict to Wholesale & Light In-	~ <del></del>	
المستدر والمستدرين المستدرين المستدرين	. angunda in Propinsion and American	RESOLUTION:  Accepting the Bid of Ralph Mill	 er		dustrial District a Tract of Land Located some 1265' E. of		
		and Bennie Wicks for the Sale	<del></del>   <del></del>	***	- Garfield Rd. on South Line of Hunter Road.	209	<b>[</b>
	, <u></u> ,	of Obsolete Equipment Located at the White Oak Shop in the	: <del></del> :		RESOLUTION:	209	
		Amount of \$834.00.	179		To Declare Meadowood Drive a District Road.	210	
		Authority to Grant Twenty-Five			RESOLUTION:		
والمرابق المعادية الموادية المستحدد		Thousand Dollars (\$25,000.00)  Maximum Exemption from Taxes on		Laphania de la laco de Calabara (	To Declare Moore Lane a Distric	t 210	
		the Property of Marion C. Young					3
		in accordance with Tenn. Code Annotated 67-509 with Amendment	s -		and the state of the state of the state of the state of the state of the state of the state of the state of the state of the state of the state of the state of the state of the state of the state of the state of the state of the state of the state of the state of the state of the state of the state of the state of the state of the state of the state of the state of the state of the state of the state of the state of the state of the state of the state of the state of the state of the state of the state of the state of the state of the state of the state of the state of the state of the state of the state of the state of the state of the state of the state of the state of the state of the state of the state of the state of the state of the state of the state of the state of the state of the state of the state of the state of the state of the state of the state of the state of the state of the state of the state of the state of the state of the state of the state of the state of the state of the state of the state of the state of the state of the state of the state of the state of the state of the state of the state of the state of the state of the state of the state of the state of the state of the state of the state of the state of the state of the state of the state of the state of the state of the state of the state of the state of the state of the state of the state of the state of the state of the state of the state of the state of the state of the state of the state of the state of the state of the state of the state of the state of the state of the state of the state of the state of the state of the state of the state of the state of the state of the state of the state of the state of the state of the state of the state of the state of the state of the state of the state of the state of the state of the state of the state of the state of the state of the state of the state of the state of the state of the state of the state of the state of the state of the state of the state of the state of the state of t		

		RESOLUTIONS			RESOLUTIONS	,	
		'May 5, 1971 (Continued)			June 2, 1971		
		RESOLUTION: To Amend the 89.10 Fund Budget		·	RESOLUTION: Rezoning from Agricultural to	9.	
•		as Follows:Increase-ESEA-Title-I			Rural Residential District aTract-of-Land-Located-at-the	• •	
		\$433,011.00 Increase ESEA Title II			NE Intersection of Lovell Road & Daisy-Dallas Road.	238	
		40,201.94 \$473,212.94	211		RESOLUTION: Rezoning from Agricultural Dis-		
· • • • • • • • • • • • • • • • • • • •		RESOLUTION:	<u></u>		trict to Local Business District		
<b></b>		To Amend the School Fund Budget As follows:	<b>30</b>		A Tract of Land Located at the SW Intersection of Bramlett Road	······································	
		Increase-Head-Start-\$186,476.00	· · · · · · · · · · · · · · · · · · ·			239	
	-	Increase Y.O.P.	o		RESOLUTION:		
		4,832.00 \$191,308.00	211		Rezoning_from_Rural_Residential- to Local Business District a		
		RESOLUTION: To Amend County General Fund	<del></del>		Tract of Land Located in the 4900 Block of Highway 58, Being		
	. e <del></del> .	Budget By Adding the Following:			the E Side of Highway 58, 500		
		Miscellaneous-Appropriations- In the Amount of \$705.84			RESOLUTION:	-240	
		Unclaimed Funds of Elizabeth Corry Zinderstein 352.92			Rezoning from Agricultural Dis- trict_to_Industrial_District_a_		
		Unclaimed Funds of Margaret			Tract of Land Located on Both		
		Corry Farron 352.92 RESOLUTION:	212		Sides of Gold Point Circle Road some 600' South of its Inter-		
		To Amend the County GeneralFund-Budget-by Adding-the			section of Fairview Road. RESOLUTION:	241	
		Following: Miscellaneous	~		To Amend the County General Fund		
		Appropriations in the Amount of \$1,188.50, Unclaimed Funds of		· · · · · · · · · · · · · · · · · · ·	Budget by Adding or Deducting the following:		
<b>*</b>	Company of Management of Spaces	George M. Dyar.	212		Add - Health Dept Immunizatio	n	
N		RESOLUTION:Authorize Transfer of Uenencum-	o <del></del> :-		Project Federal - \$6,700.00  Deduct - Health Dept County	· · · · · · · · · · · · · · · · · · ·	
	-	bered BalancesRESOLUTION:	213	,	Wide Family Planning Federal (41.00)		
	•	Accepting Bid of James E. Cox		•	\$6,659.00	242	
		Company, Inc. for One Automated 45-lbWasher-&-One-50-lbGas-			RESOLUTION:To_Declare_McKenzie_Lane_A		
		Heated Dryer for the Silverdale Workhouse in the Amount of	:- <del></del>		District Road.	242	
**************************************		\$2597.00.	_213_		RESOLUTION: Accepting the Bid of Arthur A.	· <del></del>	
		RESOLUTION:			Paty, Jr. for 1100 Square Yards of-Carpet-Fully-Installed-for-	s	
		ment Company for One Warner &	S <del>alasa sam die Walland</del> o		the Hamilton County Courtrooms		
		Swasy Model 300 Hydro-Scopic Gradall_with_Remote_Control_for			in the Amount of \$7,535.00.  Price-per-Yard-\$6.85.	-243	State of the late of the contract of the contract of the contract of the contract of the contract of the contract of the contract of the contract of the contract of the contract of the contract of the contract of the contract of the contract of the contract of the contract of the contract of the contract of the contract of the contract of the contract of the contract of the contract of the contract of the contract of the contract of the contract of the contract of the contract of the contract of the contract of the contract of the contract of the contract of the contract of the contract of the contract of the contract of the contract of the contract of the contract of the contract of the contract of the contract of the contract of the contract of the contract of the contract of the contract of the contract of the contract of the contract of the contract of the contract of the contract of the contract of the contract of the contract of the contract of the contract of the contract of the contract of the contract of the contract of the contract of the contract of the contract of the contract of the contract of the contract of the contract of the contract of the contract of the contract of the contract of the contract of the contract of the contract of the contract of the contract of the contract of the contract of the contract of the contract of the contract of the contract of the contract of the contract of the contract of the contract of the contract of the contract of the contract of the contract of the contract of the contract of the contract of the contract of the contract of the contract of the contract of the contract of the contract of the contract of the contract of the contract of the contract of the contract of the contract of the contract of the contract of the contract of the contract of the contract of the contract of the contract of the contract of the contract of the contract of the contract of the contract of the contract of the contract of the contract of the contract of the contract of the contr
		the Hamilton County Highway  Department in the Amount of			RESOLUTION: Accepting Bid of Austin Motors,	-	
i (faar - waard):		\$44,116,00.	214	. ————	Inc. for Two New 1971 Model		
le <del>tte a point to t</del> te		RESOLUTION:To_Change_the_Existing_Boundari	es		Plymouth Automobiles Less TwoTrade-Ins-for-the-Assessor-of	· <del></del>	
		of the Fourteenth Ward Within the City of Chattanooga: to			Property in the Amount of \$4801.22.	243	
		Authorize the Hamilton County	n		RESOLUTION:		
	- <del></del>	Election Commission to makesaid-Changes-upon the-Official-			To Declare Lakeshore Lodge Circl Road a District Road.	e 244	
<u> </u>		Map Heretofore Adopted and to Designate the said Boundary			June 16, 1971 RESOLUTION:		
	· :=	Changes_by_Map_and_to_Record	······································		RESOLUTION:	y	
		said Map with the CountyCourt Clerk.	-215		trict to Rural Residential Dis- trict a Tract of Land Located in		
en university		RESOLUTION:  To Change the Existing Boundari		3	the 6300 Block of Dayton Pike_or	l I	
		of-the-Voting-Precincts-Within-			U.S. 27, Between Dayton Pike & ——Highway-153-Adjoining the Grace-		
*	<b></b>	the City of East Ridge & to In- crease the Number of Voting Pre			Nazarene Church. RESOLUTION:	245	
	· · · · · · · · · · · · · · · · · · ·	cincts_from_Three_(3)_to_Five_			Rezoning-from-Rural-Residential-	·	
		(5); to Authorize the Hamilton  County Election Commission to	-		District to Local Business Dis- trict a tract of Land Located in		Consequence or an extra contraction of the contraction of the contraction of the contraction of the contraction of the contraction of the contraction of the contraction of the contraction of the contraction of the contraction of the contraction of the contraction of the contraction of the contraction of the contraction of the contraction of the contraction of the contraction of the contraction of the contraction of the contraction of the contraction of the contraction of the contraction of the contraction of the contraction of the contraction of the contraction of the contraction of the contraction of the contraction of the contraction of the contraction of the contraction of the contraction of the contraction of the contraction of the contraction of the contraction of the contraction of the contraction of the contraction of the contraction of the contraction of the contraction of the contraction of the contraction of the contraction of the contraction of the contraction of the contraction of the contraction of the contraction of the contraction of the contraction of the contraction of the contraction of the contraction of the contraction of the contraction of the contraction of the contraction of the contraction of the contraction of the contraction of the contraction of the contraction of the contraction of the contraction of the contraction of the contraction of the contraction of the contraction of the contraction of the contraction of the contraction of the contraction of the contraction of the contraction of the contraction of the contraction of the contraction of the contraction of the contraction of the contraction of the contraction of the contraction of the contraction of the contraction of the contraction of the contraction of the contraction of the contraction of the contraction of the contraction of the contraction of the contraction of the contraction of the contraction of the contraction of the contraction of the contraction of the contraction of the contraction of the contraction of the contract
الوالويون الالر		make said Changes upon the Official Map Heretofore Adopted	r		the 400 Block of Oakwood Drive, Being on the South Side of Oak-		
e	<b>-</b> ,	- & to Designate the said Boundar	у		wood 97.8' East of Highway 58.	246	
	( <u>.</u>	Changes by Map & to Record said Map with the County Court Clerk			RESOLUTION: Rezoning from Agricultural to		- administrações participas de la capacida de participa de la capacida de la capacida de la capacida de la capacida de la capacida de la capacida de la capacida de la capacida de la capacida de la capacida de la capacida de la capacida de la capacida de la capacida de la capacida de la capacida de la capacida de la capacida de la capacida de la capacida de la capacida de la capacida de la capacida de la capacida de la capacida de la capacida de la capacida de la capacida de la capacida de la capacida de la capacida de la capacida de la capacida de la capacida de la capacida de la capacida de la capacida de la capacida de la capacida de la capacida de la capacida de la capacida de la capacida de la capacida de la capacida de la capacida de la capacida de la capacida de la capacida de la capacida de la capacida de la capacida de la capacida de la capacida de la capacida de la capacida de la capacida de la capacida de la capacida de la capacida de la capacida de la capacida de la capacida de la capacida de la capacida de la capacida de la capacida de la capacida de la capacida de la capacida de la capacida de la capacida de la capacida de la capacida de la capacida de la capacida de la capacida de la capacida de la capacida de la capacida de la capacida de la capacida de la capacida de la capacida de la capacida de la capacida de la capacida de la capacida de la capacida de la capacida de la capacida de la capacida de la capacida de la capacida de la capacida de la capacida de la capacida de la capacida de la capacida de la capacida de la capacida de la capacida de la capacida de la capacida de la capacida de la capacida de la capacida de la capacida de la capacida de la capacida de la capacida de la capacida de la capacida de la capacida de la capacida de la capacida de la capacida de la capacida de la capacida de la capacida de la capacida de la capacida de la capacida de la capacida de la capacida de la capacida de la capacida de la capacida de la capacida de la capacida de la capacida de la capacida de la capa
		RESOLUTION:	. •••••		Tract of Land Located in the		
		To Amend County General Fund by	,		7800 Blk. of Stanidfer Gap Rd.,		
		Adding the Following: Miscel- laneous Appropriations in the	, and the same of the same		Being on the No Side of Standifer Gap Rd., Across the Street from		
		Amount of \$705.30 Representing Legacy for Charles I. Williams.			Holly Hills Sub.	247_	
+		RESOLUTION:			RESOLUTION:  Rezoning from AGricultura to Lo-	l .	
		To Declare Franks Road & Elmar Drive District Roads.	220		cal Business District a Tract of Land Located in the 5600 Bl. of		
	,	RESOLUTION: To Declare Cherwood Lane A	igas a sampangan — An — Same sa <u>mba</u> nan (		Highway 153, Being Between High-		\
•	<i>j</i>	District Road.	220		- way 153 & Winding Lane.	248_	74
•	1					,	The same of the same of the same of the same of the same of the same of the same of the same of the same of the same of the same of the same of the same of the same of the same of the same of the same of the same of the same of the same of the same of the same of the same of the same of the same of the same of the same of the same of the same of the same of the same of the same of the same of the same of the same of the same of the same of the same of the same of the same of the same of the same of the same of the same of the same of the same of the same of the same of the same of the same of the same of the same of the same of the same of the same of the same of the same of the same of the same of the same of the same of the same of the same of the same of the same of the same of the same of the same of the same of the same of the same of the same of the same of the same of the same of the same of the same of the same of the same of the same of the same of the same of the same of the same of the same of the same of the same of the same of the same of the same of the same of the same of the same of the same of the same of the same of the same of the same of the same of the same of the same of the same of the same of the same of the same of the same of the same of the same of the same of the same of the same of the same of the same of the same of the same of the same of the same of the same of the same of the same of the same of the same of the same of the same of the same of the same of the same of the same of the same of the same of the same of the same of the same of the same of the same of the same of the same of the same of the same of the same of the same of the same of the same of the same of the same of the same of the same of the same of the same of the same of the same of the same of the same of the same of the same of the same of the same of the same of the same of the same of the same of the same of the same of the same of the same of the same of the same of the same of the same of the same of the sa

		RESOLUTIONS			RESOLUTIONS		
		2077 (7 1 2 2 2 2 2 2 2 2 2 2 2 2 2 2 2 2 2 2				,	
	***	June 16, 1971 (Continued) RESOLUTION:	Į.		July 7, 1971 (Continued)  Land Located on the North Side		
		Rezoning_from_Rural_Residential			of East Crabtree Rd., Across		**************************************
		District to Local Business <b>D</b> is- trict-a-Tract-of-Land-Being-a-			the Street from Dallas BayAirport.	-277-	
		Part of Lot 7 of the Jewell			RESOLUTION:		
		TractRESOLUTION:	248		Rezoning from Agricultural &Rural_Residential_Districts_to_		
		Resolution For Levying of Local			Tourist Court and Motel Distric	t	
		Business Activities Tax. RESOLUTION:	-249		A Tract of Land Located at the Intersection of I-75 & Hunter		
		Ratifying And Approving House			Rd.; Being on the West Side of		-
		Bill-No939, Chapter-No135,	250			-278-	
		Private Acts of 1971. RESOLUTION:	250		Rezoning from Agricultural Dis-		
		Ratifying-and-Approving-House			<pre>trict-to-Local-Business-Distric A Tract of Land Located in the</pre>	t	
		Bill No. 937, Chapter No. 134, Private Acts of 1971.	251		6300 Bl. of Highway 153, Being		
		RESOLUTION:			on the East Side of Highway 153 North of Grubb Road.	279	
		Ratifying And Approving House Bill No. 812, Chapter No. 148,			RESOLUTION:	2/9	
		Private Acts of 1971	251		Rezoning from Agricultural Dis-		
		RESOLUTION:			trict to Urban Residential Dis- trict_a_Tract_of_Land_Located	·	
		Bill No. 1381, Chapter No. 191,			in the 7600 Block ofGann Rd.,		
		Private Acts of 1971RESOLUTION:	⁻ 252		Being on the North Line of Gann Road.	280	
		To Amend the School Fund Budget		C	RESOLUTION:		
		by Adding the Following: Operation of Plant \$48,600.00		c <del></del>	Accepting-Bids-of-Vulcan-Materi Company, Mid-State Materials	als—	
		School Lunch Program 50,000.00			Co., Inc. & The Stone Man, Inc.	, i	
	<del></del>		. ,	<b></b>	for-a-Six-Months-Supply-of-Road Materials for the Hamilton Coun	I .	
	·····	Instruction 22,000.00 \$169,600.00	252	,	Highway Department.	280	
		RESOLUTION:	`		RESOLUTION:  Accepting Bid of Hajoca Corpora		
		To Amend the Pike Fund Budget by Adding \$60,000.00.	-253	o <del></del>	tion-Plumbing-Supplies for Dais		
		RESOLUTION: To Declare Proffitt Road and		<del></del>	Elementary School in the Amount of \$821.80.	281	
		Snow-Hill-Lane-District-Roads	253		July 21, 1971	201	
	<del></del> -	RESOLUTION:			RESOLUTION:		
		Accepting the Bid of Bobby J.  Bowman & wife, Monteen Smith			Cate Ford, Inc. for One New		
		Bowman to Purchase All of Lots		•	1971 Model Ford Custom for the County Engineer in the Amount		
		Nos. 786 thru 704, Mission Ridge Land Company's Addition.	254		of \$2649.16.	283	
		June 28, 1971			RESOLUTION: Accepting Bid of Chevron Oil		
***	<del></del>	-RESOLUTION: Accepting Bid of Forrest Cate			. Company for a Three Months	,	
		Ford, Inc. for One (1) New 1971			Supply-of-Hightest-Gasoline-for Various Departments of Hamilton	1	
		Model Automobile for the Health Department in the Amount of			County in the amount of \$.1275		
		\$2-548.32, with-Trade-In.	-2-70-		Per_Gallon. RESOLUTION:	_284_	
	. ··	RESOLUTION: Adopting Budget Covering the			To Declare Grubb Road, Lori	,	
	· · · · · · · · · · · · · · · · · · ·	Fiscal Year 1971-72 for Hamilton	i 1		Lane, and Truan Drive District Roads.	284	
		County, Tennessee. July 7, 1971	271	2 <del>4-14-2-2-1-4-114</del>	-RESOLUTION:		
		RESOLUTION:  Rezoning from Rural Residential			To Declare Gypsy Lane a Distric	t 285	<b></b>
		Rezoning from Rural Residential to-Local-Business-District-a-			RESOLUTION:		
		Tract of Land Located in the 7700 Block of Hixson Pike,			To Declare Delores Drive A  District Road.	285-	<b></b>
		Being on the E. Side of Hixson			RESOLUTION:		
		Pike Agross the Street from Yardumain Hardware Store.	-274-	ę ·····	To Declare Holland Lane A  District-Road.	-285-	
		RESOLUTION:			RESOLUTION:		
		Rezoning from Rural Residentialand-Agricultural-District-to		,	To Declare Blanche Road ADistrict Road	286_	
		Local Business District a Tract			RESOLUTION:		
		. of Land Located Between Daisy- Dallas Rd. & N. Prairie Cir. on			Establishing Regular Meeting  Dates and Times of County Coun-		
· :		N. Side of Hixson Pike.	275		cil, and Meeting Dates and Time	S	
		RESOLUTION: Rezoning from Rural Residential			of Executive Sessions of Counci and Recognizing County Manager'	1 -	
	<del></del>	District to Local Business Dis-			Duty to Require Presence of		
		trict-a-Tract-of-Land-Located-in the 6800 Block of Shallow-			County-Employees-at Executive- Sessions of County Council.	287	
	<del></del>	ford Road, Being the NE Inter-	, <del></del>		August 4, 1971	207	
		section_of_Shallowford_Rd&	276		RESOLUTION:  Rezoning from Agricultural to		
		Hickory Valley Rd. RESOLUTION:	276		Rural-Residential-District-a		
		Rezoning_from_Agricultural_Dis-			Tract of Land Located in the 9300 Block of E. Brainerd Rd.,		
	· · · · · · · · · · · · · · · · · · ·	trict to Urban Residential Dis- trict a Tract of Land Located		· · · · · · · · · · · · · · · · · · ·	Being_on_the_North_Side_of_E	<b></b>	
		in the 4600 & 4700 Blocks of Do	·	<u></u>	Brainerd East of Banks Rd.	289	-#
		lyn Lane. RESOLUTION:	276				5
*		RESOLUTION: Rezoning from Agricultural District'to Wholesale & Light					
		Industrial District a Tract of			\		

		RESOLUTIONS			RESOLUTIONS		
		August 4, 1971			August 4, 1971		
		RESOLUTION: Rezoning from Agricultural to			RESOLUTION:		
		Local Business District a		l <del></del>	Authority to Accept Offer of Jennie Lee Gunter to Purchase		
		Tract_of_Land_Located_at_the SW Intersection of I-24 & Park			Lots-10-&-11, Block-8, Signal-Hills Subdivision as Recorded		
		Road.	290-		in Plat Bk. 8, P. 5, in the		
		RESOLUTION:  Rezoning from Rural Residential			Register s-Office of Hamilton County, Tenn. in the Amount of		
		District-to-Local-Business-Dis- trict a Tract of Land Located		<u> </u>	\$200.00. Reeves No. 1920-2-6.	296	
		at 8182 E. Brainerd Rd. Being		<u></u>	RESOLUTION: Authority to Acceet Offer of		
		on the South Side of E. Beainer Rd., 100' West of Gray Dr.	d	~~~~	Mrs. Lucy F. Forbes-to-Purchase-		
		-RESOLUTION:			Lot 7, Bl. C., Wayne Cook Sub- division, Lookout Mountain Land		
		Rezoning from Agricultural Dis- trict to Local Business Distric			Co#2,_Reeves_No507=9=2_& Lot 3, Bl. 5, Lookout Land Co.		
		A-Tract-of-Land-Located-at-the- SW Intersection of Gadd Road &			#2, Reeves No. 504-27-13 as Re-		
		Highway 153, Being 175' West		, <u></u>	corded in Plat Bk. 3, P. 32 in the Register's Office of Hamilton	n	
		of_Highway_153 RESOLUTION:	291_		Co., Tenn. in-the-Amount-of-		
		Resolution Authorizing Hamilton			\$375.00. RESOLUTION:	296	
		County, Tenn. to Borrow The Sum of \$600,000.00 Of Which Sum	,,		Authority_to_Accept_Offer_of		
				<del></del>	Juanita Z. Vaughn to Purchase Lots 4 & 5, Block 5, Lookout Mt.		:
		from American National Bank & Trust Co. of Chattanooga,		31	Land Co. Addition #2, as shown		
		Chattanooga, Tenn., \$200,000.00			in Plat Bk. 3, P. 32 in the Register's Office of Hamilton Co.,		
		from Hamilton National Bank of Chattanooga, Chattanooga, Tenn.			Tenn., Reeves No. 504-27-14 & 15 in the Amount of \$150.00.	297	
		& \$200,000.00 from Pioneer Bank			-RESOLUTION:	291	
-	<del></del>	Chattanooga, Tenn. said Borrow- ing-to-be-upon-Notes-to-be			Authority to Accept Offer of .Clyde W. Thompson & wife, Pearl		
		Signed by the Co. Judge & the Co. Court Clerk of said Co.			Thompson to Purchase Lots 32,		
	···	with_Seal_Attached_&_to_Auth			33,34, Olmsteads Sub. of Mindel Park, Ward-ll, Bl. 2, Reeves		
		orize the Renewal of such Notes in Accordance with Sections 5,	,		Tax #117-9-20, 21-19, as shown	· · · · · · · · · · · · · · · · · · ·	
		6 & 7 of Chapter 358 of the			in Plat Bk. 6, P. 7, in the		•
		Public Acts of 1957 of the  General-Assembly-of-the-State-			County, Tenn. in the Amount of		
		of Tennessee.	292		\$812.85. RESOLUTION:	297	
		RESOLUTION:Authority_to_Accept_Offer_of			Authority to Accept Offer of		
		Dr. J. P. Hoover to Purchase			Nathan E. Taylor & wife Carolyr Diane Taylor to Purchase Lot		
		Lot 15, Ward 11, Fairfield Sub- division, Reeves Tax #118-22-1,			180, Ward 13, Cedar Hills Monta- ——gue_Subdivision,—Reeves_Tax		
		as shown in Plat Bk. 6, P. 38, ——in-the-Register's-Office-of			#168-6-6, as shown in Plat Bk.		
		Hamilton Co., Tenn., in the			6, P. 54, in the Register's offi of Hamilton County, Tenn. in	ce	
		Amount of \$326.00./ RESOLUTION:	292		the Amount of \$351.00.	298	
		Authority to Accept Offer of			-RESOLUTION: Authority to Accept Offer of		
		Jeffrie-Deramus-&-wife, Margare Deramus to Purchase Lot S70	t		Clarence Quarterman & wife,		
		of 5, Bl. 1, Ward 19, Oakview			Frances_Quarterman_to_Purchase_ Lot 17, Bl. 13, Ward 19, Arling-	· · · · · · · · · · · · · · · · · · ·	
		Subdivision, Reeves Tax #157-2- 5, as Shown in Plat Book 5, P.			ton Place, Reeves Tax No. 178-	•	
		69, in the Register's Office			25-16, as shown in Plat Bk. 4, P. 2, in the Register's Office		
		of Hamilton County, Tenn., in the Amount of \$100.00.	293		of-Hami-lton-County, Tenn.in	299	<u></u>
		-RESOLUTION: Authority to Accept Offer of			RESOLUTION:	<u> </u>	<u> </u>
		Perry Glenwood Norris, Sr. &			Authority_to_Accept_Offer_of Ron A. Murphy &Swife, Kage Murph	v	
		wife, Lena_BNorris_to_Purchas Part of Lot 23, Loomis Tr.,	<b>9</b>		to Purchase Lot 4, Block 2,		
		Ward 20, Reeves Tax #54-2-8			Ward 19, Arlington Plan, Reeves Tax #172-3-4, as shown in Plat		
		& More Particularly Described in Resolution.	294		Bk4,-P5,-in-the-Register-s-		
		-RESOLUTION:			Office of Hamilton County, Tenn- essee in the Amount of \$61.00.	299	
		Authority to Accept Offer of Seba S. Welch to Purchase 1.9			-RESOLUTION:		
		Acres-More-or-Less-on-Grass			Authority to Accept Offer of Dr.  J. P. Hoover to Purchase Lot N.		
-		hopper Road, Reeves No. 3037-1- 3 in the Amount of \$250.00.	295		5_of_17,_Bl3,_Ward_13,_Curtis Subdivision, Reeves Tax #127-14-		-
		RESOLUTION:			9 as shown in Plat Bk. 2, P. 12		
		Authority to Accept Offer of Roy Lee Gunter & wife, Jennie			in the Register's Office of Ham- ilton County, Tenn. in the		1
-		to Purchase Lots 20, 21,22, & 23, Signal Hills Subdivision as		<u> </u>	Amount-of-\$656.00	_300	, .
		Recorded in Plat Bk. 8, P. 5,			RESOLUTION: Authority to Accept Offer of		
		in the Register's Office of Hamilton County, Tenn., Reeves			Algie_MJohnson_&_wife,_Carolyr	B	
		No1930A=2=3-&-1930A-2-4-in			L. Johnson, & W. C.White & wife, Linda F.White to Purchase Lot		,
-		the Amount of \$400.00.	295		N34 of 57, S15 of 57: N35 W106		
		**************************************		 	of 58, Ward 18, Ward-Bates- Bradford Sub., Reeves Tax #181- 6-18, as shown in Pl. Bk. 8,P.	300	1.0
-		**************************************			51, in the Register's Office of Ham. Co., Tenn. in amt. of \$100	. 00	
					nam. Co., Tenn. In amt. or \$100	1.00	

	RESOLUTIONS			RESOLUTIONS		
	August 4, 1971 (Con't.)			' August 4, 1971 (Con't.)		
	Authority to Accept Offer of			Corporations Prior to Any Exca- vations Being Made in a County_		aya <b>ng admini</b> kasa
	Jas. B. Williams I wife, Alice R. Williams, & James H. Dill,			Road: To Provide Specifications & Regulations for Repairs: To		
	Sr., & wife, Betty M. Dill to Purchase Lots 6 & 26, Block B,	or the same of the same of		Provide for Forfeiture of Bond: And to Provide for Proper Safe-		
. de la companya de la companya de la companya de la companya de la companya de la companya de la companya de la companya de la companya de la companya de la companya de la companya de la companya de la companya de la companya de la companya de la companya de la companya de la companya de la companya de la companya de la companya de la companya de la companya de la companya de la companya de la companya de la companya de la companya de la companya de la companya de la companya de la companya de la companya de la companya de la companya de la companya de la companya de la companya de la companya de la companya del companya de la companya del companya de la companya de la companya de la companya de la companya de la companya de la companya de la companya de la companya de la companya de la companya de la companya de la companya de la companya de la companya de la companya de la companya de la companya de la companya de la companya de la companya de la companya de la companya de la companya de la companya de la companya de la companya de la companya de la companya de la companya de la companya de la companya de la companya de la companya de la companya de la companya de la companya de la companya de la companya del la companya de la companya de la companya de la companya de la companya de la companya de la companya de la companya de la companya de la companya de la companya de la companya de la companya de la companya de la companya de la companya de la companya de la companya de la companya de la companya de la companya de la companya de la companya de la companya de la companya de la companya de la companya de la companya de la companya de la companya de la companya de la companya de la companya de la companya de la companya de la companya de la companya de la companya de la companya de la companya de la companya de la companya de la companya de la companya de la companya de la companya de la companya de la companya de la companya de la companya de la companya de la companya de la companya de la companya de la c	Ridgeland-Terrace, Ward-13, as- shown in Plat Bk. 12, P. 17, in			guards-for the Public	308	
	the Register's Office of Hamilto County, Tenn. in the Amount of	n		RESOLUTION:  Rezoning from Agricultural Dis-	:	
	\$150.00.	301	· • • • • • • • • • • • • • • • • • • •	trict to Local Business Dis-		
	RESOLUTION: Authority to Accept Offer of			trict-a-Tract of-Land-Located at 5427 Hixson Pike, Being on		
: .	Dr. J. P. Hoover to Purchase Lots-8,9,10,-Block-11,-Ward-11,-	:		the North side of Hixson Pike &-the-West-Line-of-Skillern		
	Olmstead Subdivision of Mindel park, Reeves Tax #117-23-32, as			Drive. 'RESOLUTION:	311	
	shown in Plat Book 6, P. 7, in the Register's Office of Hamilton	n	<del></del> -	Rezoning from Agricultural Dis- trict to Tourist Court & Motel	- x	
	County, Tennin-the-Amount-of- \$111.00.	302		District a Tract of Land Locat-		anni (dhan)
	RESOLUTION:	302	Acceptation with any Electronic Control	ed on the South Line of Sue Dr. some .2 Miles East of Green		
	J. W. Honeycutt to Purchase Lot			RESOLUTION:	-312 -	
	10, Bl. 1, Ward 13, Desabla Addition, Reeves Tax #160-11-1			Adopting Agreement with Tenness Valley Authority Relating to	ee	
	as shown in Plat Bk. 6, P. 66,in-the-Register's Office of Ham-	lager selection of the selection of the selection of the selection of the selection of the selection of the selection of the selection of the selection of the selection of the selection of the selection of the selection of the selection of the selection of the selection of the selection of the selection of the selection of the selection of the selection of the selection of the selection of the selection of the selection of the selection of the selection of the selection of the selection of the selection of the selection of the selection of the selection of the selection of the selection of the selection of the selection of the selection of the selection of the selection of the selection of the selection of the selection of the selection of the selection of the selection of the selection of the selection of the selection of the selection of the selection of the selection of the selection of the selection of the selection of the selection of the selection of the selection of the selection of the selection of the selection of the selection of the selection of the selection of the selection of the selection of the selection of the selection of the selection of the selection of the selection of the selection of the selection of the selection of the selection of the selection of the selection of the selection of the selection of the selection of the selection of the selection of the selection of the selection of the selection of the selection of the selection of the selection of the selection of the selection of the selection of the selection of the selection of the selection of the selection of the selection of the selection of the selection of the selection of the selection of the selection of the selection of the selection of the selection of the selection of the selection of the selection of the selection of the selection of the selection of the selection of the selection of the selection of the selection of the selection of the selection of the selection of the selection of the selection of the selection of the		Highway Adjustments in, Around, and Near the Sequoyah Nuclear		
* .	ilton County, Tenn., in the Amount of \$125.00.	303	<del>                                    </del>	Plant. RESOLUTION:	313	
	RESOLUTION:		(Not elementaria	Awarding Bid-for Fire, Theft-&		
	Authority to Accept Offer of Leonard Deforest Arnold & wife,	el voel a sa a <del>a persona</del> e e	to the terms of the terms of the terms of the terms of the terms of the terms of the terms of the terms of the terms of the terms of the terms of the terms of the terms of the terms of the terms of the terms of the terms of the terms of the terms of the terms of the terms of the terms of the terms of the terms of the terms of the terms of the terms of the terms of the terms of the terms of the terms of the terms of the terms of the terms of the terms of the terms of the terms of the terms of the terms of the terms of the terms of the terms of the terms of the terms of the terms of the terms of the terms of the terms of the terms of the terms of the terms of the terms of the terms of the terms of the terms of the terms of the terms of the terms of the terms of the terms of the terms of the terms of the terms of the terms of the terms of the terms of the terms of the terms of the terms of the terms of the terms of the terms of the terms of the terms of the terms of the terms of the terms of the terms of the terms of the terms of the terms of the terms of the terms of the terms of the terms of the terms of the terms of the terms of the terms of the terms of the terms of the terms of the terms of the terms of the terms of the terms of the terms of the terms of the terms of the terms of the terms of the terms of the terms of the terms of the terms of the terms of the terms of the terms of the terms of the terms of the terms of the terms of the terms of the terms of the terms of the terms of the terms of the terms of the terms of the terms of the terms of the terms of the terms of the terms of the terms of the terms of the terms of the terms of the terms of the terms of the terms of the terms of the terms of the terms of the terms of the terms of the terms of the terms of the terms of the terms of the terms of the terms of the terms of the terms of the terms of the terms of the terms of the terms of the terms of the terms of the terms of the terms of the terms of the terms of the terms of the terms of the terms of th	Liability Insurance to Hartford Insurance Company on County		es comme a
	Virginia Armstrong Arnold, & L.  D. Arnold, Trustee, to Purchase	r. <del></del>		Vehicles in the Amount of \$25,463.00.	313	Constitution to the second
	Lot-77; Ward-13; Ruoffs-#2-Add ition, Reeves Tax #142-12-1, as		S-1	RESOLUTION:		
	shown in Plat Bk. 6, P. 57, in the Register's Office of Hamilto	n	· • · · · · · · · · · · · · · · · · · ·	Ford, Inc. for One new 1971 —Model-4-Door-Sedan-For-the Alco-		
	County, Tenn. in the Amount of			holic Rehabilitation Officer in		Promoder *
	RESOLUTION:	303	Cartegio - Maria v J. Probaction, artifalls	the Amount of \$3098.37. RESOLUTION:	315	
	Authority to Accept Offer of ChasWBrandon-to-Purchase			Accepting Bid of Chattanooga Paper-and Woodenware Co. for		
**	Lots 10 & 11, Thurmans Subdivisi Ward 18, Reeves Tax #182-4-5- &	on,	2 <b>8</b>	Paper Products for Hamilton County Stores For:Paper Towels		
	#182-4-6, as shown in Plat Bk. 3 P. 29, in the Register's Office	,		&-Toilet-Tissue RESOLUTION:	-315	s ==== =
	of Hamilton County, Tenn. in the Amount of \$110.00.	304		Accepting Bid of Thurman Bryant		
	RESOLUTION:		F - 18 C - 18 C - 18 C - 18 C - 18 C - 18 C - 18 C - 18 C - 18 C - 18 C - 18 C - 18 C - 18 C - 18 C - 18 C - 18 C - 18 C - 18 C - 18 C - 18 C - 18 C - 18 C - 18 C - 18 C - 18 C - 18 C - 18 C - 18 C - 18 C - 18 C - 18 C - 18 C - 18 C - 18 C - 18 C - 18 C - 18 C - 18 C - 18 C - 18 C - 18 C - 18 C - 18 C - 18 C - 18 C - 18 C - 18 C - 18 C - 18 C - 18 C - 18 C - 18 C - 18 C - 18 C - 18 C - 18 C - 18 C - 18 C - 18 C - 18 C - 18 C - 18 C - 18 C - 18 C - 18 C - 18 C - 18 C - 18 C - 18 C - 18 C - 18 C - 18 C - 18 C - 18 C - 18 C - 18 C - 18 C - 18 C - 18 C - 18 C - 18 C - 18 C - 18 C - 18 C - 18 C - 18 C - 18 C - 18 C - 18 C - 18 C - 18 C - 18 C - 18 C - 18 C - 18 C - 18 C - 18 C - 18 C - 18 C - 18 C - 18 C - 18 C - 18 C - 18 C - 18 C - 18 C - 18 C - 18 C - 18 C - 18 C - 18 C - 18 C - 18 C - 18 C - 18 C - 18 C - 18 C - 18 C - 18 C - 18 C - 18 C - 18 C - 18 C - 18 C - 18 C - 18 C - 18 C - 18 C - 18 C - 18 C - 18 C - 18 C - 18 C - 18 C - 18 C - 18 C - 18 C - 18 C - 18 C - 18 C - 18 C - 18 C - 18 C - 18 C - 18 C - 18 C - 18 C - 18 C - 18 C - 18 C - 18 C - 18 C - 18 C - 18 C - 18 C - 18 C - 18 C - 18 C - 18 C - 18 C - 18 C - 18 C - 18 C - 18 C - 18 C - 18 C - 18 C - 18 C - 18 C - 18 C - 18 C - 18 C - 18 C - 18 C - 18 C - 18 C - 18 C - 18 C - 18 C - 18 C - 18 C - 18 C - 18 C - 18 C - 18 C - 18 C - 18 C - 18 C - 18 C - 18 C - 18 C - 18 C - 18 C - 18 C - 18 C - 18 C - 18 C - 18 C - 18 C - 18 C - 18 C - 18 C - 18 C - 18 C - 18 C - 18 C - 18 C - 18 C - 18 C - 18 C - 18 C - 18 C - 18 C - 18 C - 18 C - 18 C - 18 C - 18 C - 18 C - 18 C - 18 C - 18 C - 18 C - 18 C - 18 C - 18 C - 18 C - 18 C - 18 C - 18 C - 18 C - 18 C - 18 C - 18 C - 18 C - 18 C - 18 C - 18 C - 18 C - 18 C - 18 C - 18 C - 18 C - 18 C - 18 C - 18 C - 18 C - 18 C - 18 C - 18 C - 18 C - 18 C - 18 C - 18 C - 18 C - 18 C - 18 C - 18 C - 18 C - 18 C - 18 C - 18 C - 18 C - 18 C - 18 C - 18 C - 18 C - 18 C - 18 C - 18 C - 18 C - 18 C - 18 C - 18 C - 18 C - 18 C - 18 C - 18 C - 18 C - 18 C - 18 C - 18 C - 18 C - 18 C - 18 C - 18 C - 18 C - 18 C - 18 C - 18 C - 18 C - 18 C	Electric Supply for the Purchase of Various Light Bulbs.	316	EAP 2
	Authority to Accept-Offer-of Joh C. Ellis to Purchase Lot S50 of	n — -		RESOLUTION: Accepting the Bid of Ben O'Neal		
6 6 - Addition of the section of	A, Ward 13, Cedar Hills No. 2, Reeves Tax #168-14-5, as shown			& Company for Heating Equipment in the Amount of \$2,651.04.	-316	
	in Plat Bk. 6, P. 19, in the Register's Office of Hamilton			RESOLUTION: Authorizing the County Manager		
	County, Tenn. which is more particularly Described in the	. <del></del>		to Apply for Funds Under the Emergency Employment Act.	317	
	Resolution.	-305	·	RESOLUTION:	217	, to a water continue to
A second control of the control of the control of the control of the control of the control of the control of the control of the control of the control of the control of the control of the control of the control of the control of the control of the control of the control of the control of the control of the control of the control of the control of the control of the control of the control of the control of the control of the control of the control of the control of the control of the control of the control of the control of the control of the control of the control of the control of the control of the control of the control of the control of the control of the control of the control of the control of the control of the control of the control of the control of the control of the control of the control of the control of the control of the control of the control of the control of the control of the control of the control of the control of the control of the control of the control of the control of the control of the control of the control of the control of the control of the control of the control of the control of the control of the control of the control of the control of the control of the control of the control of the control of the control of the control of the control of the control of the control of the control of the control of the control of the control of the control of the control of the control of the control of the control of the control of the control of the control of the control of the control of the control of the control of the control of the control of the control of the control of the control of the control of the control of the control of the control of the control of the control of the control of the control of the control of the control of the control of the control of the control of the control of the control of the control of the control of the control of the control of the control of the control of the control of the control of the control of the control of the control of the control of t	Authority to Accept Offer of Dr.	·		To Declare Dogwood Drive & Willowpoint Lane District Roads.	318	es ====::
district the minimum district district to the second	J. P. Hoover to Purchase Lot 23, Ward ll, Fairfields' Subdivision			RESOLUTION: To Declare Ledford Lane A Dis-	o winds of the c	
	of Part of Brock Farm, Reeves Tax #118-15-6, as shown in Plat		-	resolution:	318	
	Book 6, Page 38, in the Register Office-of-Hamilton-County, Tenn.	's	·	To Abandon A Drainage Easement  Between Two-Lots.	-319~	
) · · · · · · · · · · · · · · · · · · ·	in the Amount of \$256.00. RESOLUTION:	306	S NOT COLUMN TO THE OWNER OF THE OWNER OF THE OWNER OF THE OWNER OF THE OWNER OF THE OWNER OF THE OWNER OF THE OWNER OF THE OWNER OF THE OWNER OF THE OWNER OF THE OWNER OF THE OWNER OF THE OWNER OF THE OWNER OF THE OWNER OF THE OWNER OF THE OWNER OF THE OWNER OF THE OWNER OF THE OWNER OF THE OWNER OF THE OWNER OF THE OWNER OF THE OWNER OF THE OWNER OF THE OWNER OF THE OWNER OF THE OWNER OF THE OWNER OF THE OWNER OF THE OWNER OF THE OWNER OF THE OWNER OF THE OWNER OF THE OWNER OF THE OWNER OF THE OWNER OF THE OWNER OF THE OWNER OF THE OWNER OF THE OWNER OF THE OWNER OWNER OF THE OWNER OWNER OF THE OWNER OWNER OWNER OWNER OWNER OWNER OWNER OWNER OWNER OWNER OWNER OWNER OWNER OWNER OWNER OWNER OWNER OWNER OWNER OWNER OWNER OWNER OWNER OWNER OWNER OWNER OWNER OWNER OWNER OWNER OWNER OWNER OWNER OWNER OWNER OWNER OWNER OWNER OWNER OWNER OWNER OWNER OWNER OWNER OWNER OWNER OWNER OWNER OWNER OWNER OWNER OWNER OWNER OWNER OWNER OWNER OWNER OWNER OWNER OWNER OWNER OWNER OWNER OWNER OWNER OWNER OWNER OWNER OWNER OWNER OWNER OWNER OWNER OWNER OWNER OWNER OWNER OWNER OWNER OWNER OWNER OWNER OWNER OWNER OWNER OWNER OWNER OWNER OWNER OWNER OWNER OWNER OWNER OWNER OWNER OWNER OWNER OWNER OWNER OWNER OWNER OWNER OWNER OWNER OWNER OWNER OWNER OWNER OWNER OWNER OWNER OWNER OWNER OWNER OWNER OWNER OWNER OWNER OWNER OWNER OWNER OWNER OWNER OWNER OWNER OWNER OWNER OWNER OWNER OWNER OWNER OWNER OWNER OWNER OWNER OWNER OWNER OWNER OWNER OWNER OWNER OWNER OWNER OWNER OWNER OWNER OWNER OWNER OWNER OWNER OWNER OWNER OWNER OWNER OWNER OWNER OWNER OWNER OWNER OWNER OWNER OWNER OWNER OWNER OWNER OWNER OWNER OWNER OWNER OWNER OWNER OWNER OWNER OWNER OWNER OWNER OWNER OWNER OWNER OWNER OWNER OWNER OWNER OWNER OWNER OWNER OWNER OWNER OWNER OWNER OWNER OWNER OWNER OWNER OWNER OWNER OWNER OWNER OWNER OWNER OWNER OWNER OWNER OWNER OWNER OWNER OWNER OWNER OWNER OWNER OWNER OWNER OWNER OWNER OWNER OWNER OWNER OWNER OWNER OWNER OWNER OWNER OWNER OWNER OWNER OWNER OWNER OWNER OWNER OWNER OWNER OWNER OWNER OWNER OWNER OWNER OWNER OWNER OWNER OWNER OW	September 1, 1971 RESOLUTION:		· · · •
	Authority to Accept Offer of Bob George, Inc. to Purchase Lot W.			- Rezoning from Rural Residential to Local Business District A		
	Part of 50, Ward 18, Ward-Bates- Bradford Subdivision, Reeves Tax	التنايير يست		Tract of Land Located at 1324		
A SECOND CONTRACTOR OF THE SECOND CONTRACTOR OF THE SECOND CONTRACTOR OF THE SECOND CONTRACTOR OF THE SECOND CONTRACTOR OF THE SECOND CONTRACTOR OF THE SECOND CONTRACTOR OF THE SECOND CONTRACTOR OF THE SECOND CONTRACTOR OF THE SECOND CONTRACTOR OF THE SECOND CONTRACTOR OF THE SECOND CONTRACTOR OF THE SECOND CONTRACTOR OF THE SECOND CONTRACTOR OF THE SECOND CONTRACTOR OF THE SECOND CONTRACTOR OF THE SECOND CONTRACTOR OF THE SECOND CONTRACTOR OF THE SECOND CONTRACTOR OF THE SECOND CONTRACTOR OF THE SECOND CONTRACTOR OF THE SECOND CONTRACTOR OF THE SECOND CONTRACTOR OF THE SECOND CONTRACTOR OF THE SECOND CONTRACTOR OF THE SECOND CONTRACTOR OF THE SECOND CONTRACTOR OF THE SECOND CONTRACTOR OF THE SECOND CONTRACTOR OF THE SECOND CONTRACTOR OF THE SECOND CONTRACTOR OF THE SECOND CONTRACTOR OF THE SECOND CONTRACTOR OF THE SECOND CONTRACTOR OF THE SECOND CONTRACTOR OF THE SECOND CONTRACTOR OF THE SECOND CONTRACTOR OF THE SECOND CONTRACTOR OF THE SECOND CONTRACTOR OF THE SECOND CONTRACTOR OF THE SECOND CONTRACTOR OF THE SECOND CONTRACTOR OF THE SECOND CONTRACTOR OF THE SECOND CONTRACTOR OF THE SECOND CONTRACTOR OF THE SECOND CONTRACTOR OF THE SECOND CONTRACTOR OF THE SECOND CONTRACTOR OF THE SECOND CONTRACTOR OF THE SECOND CONTRACTOR OF THE SECOND CONTRACTOR OF THE SECOND CONTRACTOR OF THE SECOND CONTRACTOR OF THE SECOND CONTRACTOR OF THE SECOND CONTRACTOR OF THE SECOND CONTRACTOR OF THE SECOND CONTRACTOR OF THE SECOND CONTRACTOR OF THE SECOND CONTRACTOR OF THE SECOND CONTRACTOR OF THE SECOND CONTRACTOR OF THE SECOND CONTRACTOR OF THE SECOND CONTRACTOR OF THE SECOND CONTRACTOR OF THE SECOND CONTRACTOR OF THE SECOND CONTRACTOR OF THE SECOND CONTRACTOR OF THE SECOND CONTRACTOR OF THE SECOND CONTRACTOR OF THE SECOND CONTRACTOR OF THE SECOND CONTRACTOR OF THE SECOND CONTRACTOR OF THE SECOND CONTRACTOR OF THE SECOND CONTRACTOR OF THE SECOND CONTRACTOR OF THE SECOND CONTRACTOR OF THE SECOND CONTRACTOR OF THE SECOND CONTRACTOR OF THE SECOND CONTRACTOR OF THE SECOND CONTRACTOR OF THE SECOND CONTRACTOR OF THE SECOND CONTRACTOR O	No. 181-6-17, as shown in Plat		and the second second second second	GAdd Road, Being on the South Side of Gadd Road 154' W. of		-
	Book 8, Page 51, in the Register Office of Hamilton County, Tenn.		و دودها د متواهد	the Intersection of Gadd and School Roads. ( <u>DENIED</u> )	320	
	in the Amount of \$60.50. RESOLUTION:	306		RESOLUTION:  Rezoning from Agricultural To	<b>-</b> .	
,	To Declare West Freedom Circle, Middle Road, East Freedom Circle			Local Business District a Tract of Land Located at the NE Inter-		
	& Friendly Court District Roads. RESOLUTION:	307		-section of Tallent Rd. & McDonal	d	
	To Declare Bay Hill Drive,			Road. RESOLUTION:	321	1 WF
	Seqouyah Terrace & Joseph Terrace District ROads.	307		Accepting Bid of AFCO Constructi Co. for Construction of "Trust' Shack" At The Silverdale Work-	on .	
	RESOLUTION: To Require Permits & Posting of Bonds Through the County Enginee	rel		house in the sum of \$14,400.00.		1
	Office by All Persons, Firms, or		1	Mentric Section (1988) in the second control of the control of the control of the control of the control of the control of the control of the control of the control of the control of the control of the control of the control of the control of the control of the control of the control of the control of the control of the control of the control of the control of the control of the control of the control of the control of the control of the control of the control of the control of the control of the control of the control of the control of the control of the control of the control of the control of the control of the control of the control of the control of the control of the control of the control of the control of the control of the control of the control of the control of the control of the control of the control of the control of the control of the control of the control of the control of the control of the control of the control of the control of the control of the control of the control of the control of the control of the control of the control of the control of the control of the control of the control of the control of the control of the control of the control of the control of the control of the control of the control of the control of the control of the control of the control of the control of the control of the control of the control of the control of the control of the control of the control of the control of the control of the control of the control of the control of the control of the control of the control of the control of the control of the control of the control of the control of the control of the control of the control of the control of the control of the control of the control of the control of the control of the control of the control of the control of the control of the control of the control of the control of the control of the control of the control of the control of the control of the control of the control of the control of the control of the control of the control of the control of the	k na s	÷

	. [						<b>\</b>
							-
	Ì				· · · · · · · · · · · · · · · · · · ·		
	.	'September 1, 1971 (Con't.)			September 1, 1971 (Con't.)	·	
		RESOLUTION:			RESOLUTION:		
	·	Authority to Accept Offer of			Authority to Accept Offer of		
		S. N. & W. R. Hetzler to Pur- chase_Lot-24,-BlN,-Ward-17,-			S. N. Hetzler, Jr. & wife, Va. LHetzler-to-Purchase-Lot-76,-		
		Frazier & Colville, Reeves Tax			Ward 17, Spears Addition,		
		#39-13-9, as shown in Plat Bk.			Reeves Tax #29-2-3, as shown in		
		4, P. 26, in the Register's			Plat Bk. 1, P. 27, in the Regis-	1	· <del></del>
		Office of Hamilton County, Tennin-the-Amount-of-\$200.00.	323-		ter's Office of Hamilton County, Tenn. in the Amount of \$100.00.	I	·
		RESOLUTION:			RESOLUTION:		
		Authority to Accept Offer of			To Amend the School Fund Budget		4.
		Dean_Lowrance_&_wife,_Patricia- Lowrance to Purchase Original	-		by-Adding-the-Following:	220	
		Lot No. 1 of DeSabla Home Place,			P.I.P. Program \$31,938.00. RESOLUTION:	329	
		Lots_9_&_10_&_Lots_6_&_7,_B14,	11		To_Declare_Randall_Court_A_Dis=_		
		of E. B. Anderson's Sub of Lot			trict Road.	329	
		2, DeSabla Home Place, Ward 13, as shown in Plat Bk. 5, P.			RESOLUTION: To Declare Sherida Lane A Dis-		
		9, In the Register's Office of			trict Road.	329	
	<del> </del>	Hamilton-County,-Tennessee,			-RESOLUTION:		
,		Reeves Tax #153-7-2 in the			To Declare Edgewood Drive and		
		Amount of \$255.00. RESOLUTION:	323		Lynn Road District Roads. September 15., 1971 (2:00 P. 1	330 Meet	ing)
		Authority to Accept Offer of			RESOLUTION:		
	•	Dr. J. P. Hoover to Purchase			Rezoning, from Agricultural Dis-		
		Lot 12, Ward 12, Woolsons #1,		<del></del> ]	trict to Rural Residential Dis-		
		Reeves Tax #20-16-3, as shown in-Plat-Bk2,-P20,-in-the			trict a.Tract of Land Locatedat-1519-Thrasher-Pike, Being-on-	<u> </u>	
	_ [	Register's Office of Hamilton			the N. Side of Thrasher Pike,		* '
		County, Tenn. in the Amount of			W. of the Ganns-Middle Valley		
		\$101.00.  RESOLUTION:	324		School.	_37.7	· · · · · · · · · · · · · · · · · · ·
		Authority to Accept Offer of			RESOLUTION: Authorizing the County Judge to		
		W. F. Hetzler & wife, Mary D.,			Execute Quit Claim Deed to the		1
	,	& W. F. Hetzler, Jr. & John			City of Chattanooga Transferring	<b>a</b>	
		Peter-Hetzler-to-Purchase-Lot- 6, Bl. 3, Ward 13, Andersons		·	the-County's-Interest-in-a-Tax- ,Lot Located at Dodson,Avenue &		
·		E5 of Lot 2, DeSabla, Reeves			Wilson Street.	378	
		Tax_No152-40-3,_as_shown_in			RESOLUTION:		
		Plat Bk. 8, P. 12, in the			Accepting Proposal of Department	<u> </u>	
		Register's Office of Hamilton County, Tenn., in the Amount			of Highways of the State of Tennessee Re: Project No.	378	
	£	of \$100.00.	324		F-060-1-(8) ROW, Hamilton County		Control of the state of the state of the state of the state of the state of the state of the state of the state of the state of the state of the state of the state of the state of the state of the state of the state of the state of the state of the state of the state of the state of the state of the state of the state of the state of the state of the state of the state of the state of the state of the state of the state of the state of the state of the state of the state of the state of the state of the state of the state of the state of the state of the state of the state of the state of the state of the state of the state of the state of the state of the state of the state of the state of the state of the state of the state of the state of the state of the state of the state of the state of the state of the state of the state of the state of the state of the state of the state of the state of the state of the state of the state of the state of the state of the state of the state of the state of the state of the state of the state of the state of the state of the state of the state of the state of the state of the state of the state of the state of the state of the state of the state of the state of the state of the state of the state of the state of the state of the state of the state of the state of the state of the state of the state of the state of the state of the state of the state of the state of the state of the state of the state of the state of the state of the state of the state of the state of the state of the state of the state of the state of the state of the state of the state of the state of the state of the state of the state of the state of the state of the state of the state of the state of the state of the state of the state of the state of the state of the state of the state of the state of the state of the state of the state of the state of the state of the state of the state of the state of the state of the state of the state of the state of the state of the state of the state of the sta
		-RESOLUTION:			-RESOLUTION:	`* <u>*</u>	
		Authority to Accept Offer of			Authorizing Payment of the Appro	<b> -</b>	
		Charles F. Key, Trustee, to Purchase Lot 51, and S. Pt. of			priation Heretofore Made to the Team Evaluation Cetner, Inc.		
		52, Loomis Tr., Ward 20, Reeves			for the Fiscal Year 1971-72, to	1 .	
, <del></del>		Tax-#53-2-3, as shown in Plat	-325- <b> </b> -		the Dept. of Public Welfare,		
		Book 2, Page 16, in the Register's Office of Hamilton County,			State of Tenn., in Order to  Match Certain Federal Funds		
		Tenn. in the Amount of \$1,000.00			<pre>match Certain Federal FundsAvailable_for_Evaluation_and</pre>		
<u> </u>		RESOLUTION:			Diagnostic Services.	380	
	: <del></del> 4:: <del>4</del> :	Authority to Accept Offer of			RESOLUTION:		
	*****	Scott-Schroeder Landscape Co., Inc., to Purchase Lot 22, Ward	-		Authority to Accept Offer of Gail E. Shipley to Purchase Lot	ļ	
					12, Pt. of 13, & 35, Bl. 2,		442.
		Ridgedale, Reeves Tax #106-23-6			Chamlee Heights, as Recorded in		
		as shown in Plat Bk. 1, P. 16,			Plat Bk. 10, P. 23, in the Reg-		
		in_the_Register's_Office_of Hamilton County, Tenn. in the		- <del></del> ,	ister_s_Office_of_Hamilton_Co.,- Tenn., Reeves Tax #3246-4-13 &		
		Amount of \$235.00.	326		#3246-4-12 in the Amount of		
		RESOLUTION:		₁	\$450.00.	381	
		Authority to Accept offer of  Dr. J. P. Hoover To Purchase			RESOLUTION: 'Authority-to-Accept-Offer-of		·
	·	Lot S70 N220 of B, Doty Tr.,			J. R. Jenkins & wife, Elizabeth		
		Being an Unrecorded Subdivision		t	P. to Purchase 60 X 50 Lot,		The second second second second second second second second second second second second second second second second second second second second second second second second second second second second second second second second second second second second second second second second second second second second second second second second second second second second second second second second second second second second second second second second second second second second second second second second second second second second second second second second second second second second second second second second second second second second second second second second second second second second second second second second second second second second second second second second second second second second second second second second second second second second second second second second second second second second second second second second second second second second second second second second second second second second second second second second second second second second second second second second second second second second second second second second second second second second second second second second second second second second second second second second second second second second second second second second second second second second second second second second second second second second second second second second second second second second second second second second second second second second second second second second second second second second second second second second second second second second second second second second second second second second second second second second second second second second second second second second second second second second second second second second second second second second second second second second second second second second second second second second second second second second second second second second second second second secon
		Ward_19,_Reeves_Tax_#172-2-2-			Reeves_Tax_#1400B=2=2,_Soddy,	-	
		in the Amount of \$1,000.00.	326		Tenn., R. R. Street in the Amount of \$100.00.	-382	
		Authority to Accept Offer of	<u>·</u>   .		RESOLUTION:		-
		Dean Lowrance and wife, PatriciaLowrance to Purchase Lots 8 & 9,			Authority to Accept Offer of		<i>:</i>
	And the second second	Ward 13, E. B. Anderson S Subs			Louise D. Taylor & James R.  Denham & Charles Raymond Denham		
		of Lot 2, DeSabla Home Place,			to Purchase 92 x Irregular Lot,		
		Reeves_Tax_#161-1-1, as_shown			Evans,-Tract-11,-Harrison-Pike,	1	
		in Plat Bk. 6, Page 26, in the Register's Office of Hamilton		<del></del> /	Reeves Tax #3223-11-21 in the Amount of \$1,250.00.	383	4 - ;
		Co., Tenn. in the Amount of			RESOLUTION:	303	
		\$155.00.	327		, Accepting Bid of Benton Oil		
		RESOLUTION: Authority to Accept Offer of		,	Service for #2 Heating Oil for		
		Rufus J. Hawkins and wife,			the School Term of 1971-72 De- livered to Hamilton Co. Schools	<del> </del>	
	· · · · · · · · · · · · · · · · · · ·	Priscilla J. Hawkins to Purchase	<b>:</b>   .		& the Chambliss Home in the	<u> </u>	
		Lot 23, Bl. 22, Ward 12, Miss.			Amount of \$.1325 Per Gallon.	383	L CONTROL CONTROL CONTROL CONTROL CONTROL CONTROL CONTROL CONTROL CONTROL CONTROL CONTROL CONTROL CONTROL CONTROL CONTROL CONTROL CONTROL CONTROL CONTROL CONTROL CONTROL CONTROL CONTROL CONTROL CONTROL CONTROL CONTROL CONTROL CONTROL CONTROL CONTROL CONTROL CONTROL CONTROL CONTROL CONTROL CONTROL CONTROL CONTROL CONTROL CONTROL CONTROL CONTROL CONTROL CONTROL CONTROL CONTROL CONTROL CONTROL CONTROL CONTROL CONTROL CONTROL CONTROL CONTROL CONTROL CONTROL CONTROL CONTROL CONTROL CONTROL CONTROL CONTROL CONTROL CONTROL CONTROL CONTROL CONTROL CONTROL CONTROL CONTROL CONTROL CONTROL CONTROL CONTROL CONTROL CONTROL CONTROL CONTROL CONTROL CONTROL CONTROL CONTROL CONTROL CONTROL CONTROL CONTROL CONTROL CONTROL CONTROL CONTROL CONTROL CONTROL CONTROL CONTROL CONTROL CONTROL CONTROL CONTROL CONTROL CONTROL CONTROL CONTROL CONTROL CONTROL CONTROL CONTROL CONTROL CONTROL CONTROL CONTROL CONTROL CONTROL CONTROL CONTROL CONTROL CONTROL CONTROL CONTROL CONTROL CONTROL CONTROL CONTROL CONTROL CONTROL CONTROL CONTROL CONTROL CONTROL CONTROL CONTROL CONTROL CONTROL CONTROL CONTROL CONTROL CONTROL CONTROL CONTROL CONTROL CONTROL CONTROL CONTROL CONTROL CONTROL CONTROL CONTROL CONTROL CONTROL CONTROL CONTROL CONTROL CONTROL CONTROL CONTROL CONTROL CONTROL CONTROL CONTROL CONTROL CONTROL CONTROL CONTROL CONTROL CONTROL CONTROL CONTROL CONTROL CONTROL CONTROL CONTROL CONTROL CONTROL CONTROL CONTROL CONTROL CONTROL CONTROL CONTROL CONTROL CONTROL CONTROL CONTROL CONTROL CONTROL CONTROL CONTROL CONTROL CONTROL CONTROL CONTROL CONTROL CONTROL CONTROL CONTROL CONTROL CONTROL CONTROL CONTROL CONTROL CONTROL CONTROL CONTROL CONTROL CONTROL CONTROL CONTROL CONTROL CONTROL CONTROL CONTROL CONTROL CONTROL CONTROL CONTROL CONTROL CONTROL CONTROL CONTROL CONTROL CONTROL CONTROL CONTROL CONTROL CONTROL CONTROL CONTROL CONTROL CONTROL CONTROL CONTROL CONTROL CONTROL CONTROL CONTROL CONTROL CONTROL CONTROL CONTROL CONTROL CONTROL CONTROL CONTROL CONTROL CONTROL CONTROL CONTROL CONTROL CONTROL CONTROL CONTROL CONTROL CONTROL CONTROL CONTROL CONT
		Heights, Reeves Tax #43-25-3, a shown in Pl. Bk. 5, P. 29, in the Register's Office of Ham-	s		RESOLUTION: Authorizing the County Manager		
	F 80 18	the Register's Office of Ham- ilton County, Tenn. in the			to Contract with the U.S. Dept	,	78
. 4	<b>/</b> 3	Amount of \$125.00.	327	!	of Labor for Additional Funds Under the Emergency Employmnet Act of 1971.	384	<u> </u>
'					ACT OI 19/1.	704	

		· •					
H		RESOLUTIONS			RESOLUTIONS		
		September 15 (2:00 P.M.) (Con	't.)				
		RESOLUTION:					
The state of the state of the state of the state of the state of the state of the state of the state of the state of the state of the state of the state of the state of the state of the state of the state of the state of the state of the state of the state of the state of the state of the state of the state of the state of the state of the state of the state of the state of the state of the state of the state of the state of the state of the state of the state of the state of the state of the state of the state of the state of the state of the state of the state of the state of the state of the state of the state of the state of the state of the state of the state of the state of the state of the state of the state of the state of the state of the state of the state of the state of the state of the state of the state of the state of the state of the state of the state of the state of the state of the state of the state of the state of the state of the state of the state of the state of the state of the state of the state of the state of the state of the state of the state of the state of the state of the state of the state of the state of the state of the state of the state of the state of the state of the state of the state of the state of the state of the state of the state of the state of the state of the state of the state of the state of the state of the state of the state of the state of the state of the state of the state of the state of the state of the state of the state of the state of the state of the state of the state of the state of the state of the state of the state of the state of the state of the state of the state of the state of the state of the state of the state of the state of the state of the state of the state of the state of the state of the state of the state of the state of the state of the state of the state of the state of the state of the state of the state of the state of the state of the state of the state of the state of the state of the state of the state of the state of the s		To Declare Randall Court A District Road.	385			<	
		RESOLUTION:To Amend the Resolution Passed					
		on Aug. 4, 1971 to Require Per- mits-& Posting-of-Bonds-Through				minus manus	
	-	the County Engineer's Office by All Persons, firms or Corporation					
		Prior to-any-excavations-Being-					
	<del></del>	Made in a County Road: To Provide Specifications & Regulations for	<del> </del>				
		Reapirs: To Provide for Forfeit- ure of Bond: & To Provide for	1385	- 400, 1000 501 100 1100			~
-		Proper-Safeguards-for-the-Public	•				
i nama nama na indonesia na indonesia na del di banco					Committee Window Committee Car Southern Assessmental Committee Committee Committee Committee Committee Committee Committee Committee Committee Committee Committee Committee Committee Committee Committee Committee Committee Committee Committee Committee Committee Committee Committee Committee Committee Committee Committee Committee Committee Committee Committee Committee Committee Committee Committee Committee Committee Committee Committee Committee Committee Committee Committee Committee Committee Committee Committee Committee Committee Committee Committee Committee Committee Committee Committee Committee Committee Committee Committee Committee Committee Committee Committee Committee Committee Committee Committee Committee Committee Committee Committee Committee Committee Committee Committee Committee Committee Committee Committee Committee Committee Committee Committee Committee Committee Committee Committee Committee Committee Committee Committee Committee Committee Committee Committee Committee Committee Committee Committee Committee Committee Committee Committee Committee Committee Committee Committee Committee Committee Committee Committee Committee Committee Committee Committee Committee Committee Committee Committee Committee Committee Committee Committee Committee Committee Committee Committee Committee Committee Committee Committee Committee Committee Committee Committee Committee Committee Committee Committee Committee Committee Committee Committee Committee Committee Committee Committee Committee Committee Committee Committee Committee Committee Committee Committee Committee Committee Committee Committee Committee Committee Committee Committee Committee Committee Committee Committee Committee Committee Committee Committee Committee Committee Committee Committee Committee Committee Committee Committee Committee Committee Committee Committee Committee Committee Committee Committee Committee Committee Committee Committee Committee Committee Committee Committee Committee Committee Committee Committee Com	the open desirable	
						···	بوري مصافحها
						: <del>aller ( alle )</del>	
				,		·	<b>-</b>
						(···	
				The tribe section of Allice			
						> <del></del>	
Contribution (Space Contribution Contribution Contribution Contribution Contribution Contribution Contribution Contribution Contribution Contribution Contribution Contribution Contribution Contribution Contribution Contribution Contribution Contribution Contribution Contribution Contribution Contribution Contribution Contribution Contribution Contribution Contribution Contribution Contribution Contribution Contribution Contribution Contribution Contribution Contribution Contribution Contribution Contribution Contribution Contribution Contribution Contribution Contribution Contribution Contribution Contribution Contribution Contribution Contribution Contribution Contribution Contribution Contribution Contribution Contribution Contribution Contribution Contribution Contribution Contribution Contribution Contribution Contribution Contribution Contribution Contribution Contribution Contribution Contribution Contribution Contribution Contribution Contribution Contribution Contribution Contribution Contribution Contribution Contribution Contribution Contribution Contribution Contribution Contribution Contribution Contribution Contribution Contribution Contribution Contribution Contribution Contribution Contribution Contribution Contribution Contribution Contribution Contribution Contribution Contribution Contribution Contribution Contribution Contribution Contribution Contribution Contribution Contribution Contribution Contribution Contribution Contribution Contribution Contribution Contribution Contribution Contribution Contribution Contribution Contribution Contribution Contribution Contribution Contribution Contribution Contribution Contribution Contribution Contribution Contribution Contribution Contribution Contribution Contribution Contribution Contribution Contribution Contribution Contribution Contribution Contribution Contribution Contribution Contribution Contribution Contribution Contribution Contribution Contribution Contribution Contribution Contribution Contribution Contribution Contribution Contributio		Wildelige to the title and the season of the season of the season of the season of the season of the season of the season of the season of the season of the season of the season of the season of the season of the season of the season of the season of the season of the season of the season of the season of the season of the season of the season of the season of the season of the season of the season of the season of the season of the season of the season of the season of the season of the season of the season of the season of the season of the season of the season of the season of the season of the season of the season of the season of the season of the season of the season of the season of the season of the season of the season of the season of the season of the season of the season of the season of the season of the season of the season of the season of the season of the season of the season of the season of the season of the season of the season of the season of the season of the season of the season of the season of the season of the season of the season of the season of the season of the season of the season of the season of the season of the season of the season of the season of the season of the season of the season of the season of the season of the season of the season of the season of the season of the season of the season of the season of the season of the season of the season of the season of the season of the season of the season of the season of the season of the season of the season of the season of the season of the season of the season of the season of the season of the season of the season of the season of the season of the season of the season of the season of the season of the season of the season of the season of the season of the season of the season of the season of the season of the season of the season of the season of the season of the season of the season of the season of the season of the season of the season of the season of the season of the season of the season of the season of the			A MANIGORIAN POR PROPERTY OF THE PROPERTY OF THE PROPERTY OF THE PROPERTY OF THE PROPERTY OF THE PROPERTY OF THE PROPERTY OF THE PROPERTY OF THE PROPERTY OF THE PROPERTY OF THE PROPERTY OF THE PROPERTY OF THE PROPERTY OF THE PROPERTY OF THE PROPERTY OF THE PROPERTY OF THE PROPERTY OF THE PROPERTY OF THE PROPERTY OF THE PROPERTY OF THE PROPERTY OF THE PROPERTY OF THE PROPERTY OF THE PROPERTY OF THE PROPERTY OF THE PROPERTY OF THE PROPERTY OF THE PROPERTY OF THE PROPERTY OF THE PROPERTY OF THE PROPERTY OF THE PROPERTY OF THE PROPERTY OF THE PROPERTY OF THE PROPERTY OF THE PROPERTY OF THE PROPERTY OF THE PROPERTY OF THE PROPERTY OF THE PROPERTY OF THE PROPERTY OF THE PROPERTY OF THE PROPERTY OF THE PROPERTY OF THE PROPERTY OF THE PROPERTY OF THE PROPERTY OF THE PROPERTY OF THE PROPERTY OF THE PROPERTY OF THE PROPERTY OF THE PROPERTY OF THE PROPERTY OF THE PROPERTY OF THE PROPERTY OF THE PROPERTY OF THE PROPERTY OF THE PROPERTY OF THE PROPERTY OF THE PROPERTY OF THE PROPERTY OF THE PROPERTY OF THE PROPERTY OF THE PROPERTY OF THE PROPERTY OF THE PROPERTY OF THE PROPERTY OF THE PROPERTY OF THE PROPERTY OF THE PROPERTY OF THE PROPERTY OF THE PROPERTY OF THE PROPERTY OF THE PROPERTY OF THE PROPERTY OF THE PROPERTY OF THE PROPERTY OF THE PROPERTY OF THE PROPERTY OF THE PROPERTY OF THE PROPERTY OF THE PROPERTY OF THE PROPERTY OF THE PROPERTY OF THE PROPERTY OF THE PROPERTY OF THE PROPERTY OF THE PROPERTY OF THE PROPERTY OF THE PROPERTY OF THE PROPERTY OF THE PROPERTY OF THE PROPERTY OF THE PROPERTY OF THE PROPERTY OF THE PROPERTY OF THE PROPERTY OF THE PROPERTY OF THE PROPERTY OF THE PROPERTY OF THE PROPERTY OF THE PROPERTY OF THE PROPERTY OF THE PROPERTY OF THE PROPERTY OF THE PROPERTY OF THE PROPERTY OF THE PROPERTY OF THE PROPERTY OF THE PROPERTY OF THE PROPERTY OF THE PROPERTY OF THE PROPERTY OF THE PROPERTY OF THE PROPERTY OF THE PROPERTY OF THE PROPERTY OF THE PROPERTY OF THE PROPERTY OF THE PROPERTY OF THE PROPERTY OF THE PROPERTY OF THE PROPERTY OF THE PROPERTY OF THE PROPERTY OF THE PROPERTY OF THE PROPERTY OF T		
***							
						· ···	> <b>***</b>
				C. P. Marian and M. Marian and M. Marian and M. Marian and M. Marian and M. Marian and M. Marian and M. Marian		(gra- <del>paneau</del> s)	
						e <del>n a</del>	
,					s target ( ) a a distinguish ship to a target many many support and a support of support and a support of support of a support of support of support of support of support of support of support of support of support of support of support of support of support of support of support of support of support of support of support of support of support of support of support of support of support of support of support of support of support of support of support of support of support of support of support of support of support of support of support of support of support of support of support of support of support of support of support of support of support of support of support of support of support of support of support of support of support of support of support of support of support of support of support of support of support of support of support of support of support of support of support of support of support of support of support of support of support of support of support of support of support of support of support of support of support of support of support of support of support of support of support of support of support of support of support of support of support of support of support of support of support of support of support of support of support of support of support of support of support of support of support of support of support of support of support of support of support of support of support of support of support of support of support of support of support of support of support of support of support of support of support of support of support of support of support of support of support of support of support of support of support of support of support of support of support of support of support of support of support of support of support of support of support of support of support of support of support of support of support of support of support of support of support of support of support of support of support of support of support of support of support of support of support of support of support of su		
				· · · · · · · · · · · · · · · · · · ·		1 <del>10</del>	
	,» <u>,                                   </u>						
						care and	
	<del></del>					20 - 10 - 10 - 10 - 10 - 10 - 10 - 10 -	3000-000-0-000-0
ge generalise (; ) instant as in g , , , , , and instant as page.	* · =		· <u></u> · · · · · ·		Completes - American de Servicio de Servicio de American de Campani de Campani de Campani de Campani de Campani de Campani de Campani de Campani de Campani de Campani de Campani de Campani de Campani de Campani de Campani de Campani de Campani de Campani de Campani de Campani de Campani de Campani de Campani de Campani de Campani de Campani de Campani de Campani de Campani de Campani de Campani de Campani de Campani de Campani de Campani de Campani de Campani de Campani de Campani de Campani de Campani de Campani de Campani de Campani de Campani de Campani de Campani de Campani de Campani de Campani de Campani de Campani de Campani de Campani de Campani de Campani de Campani de Campani de Campani de Campani de Campani de Campani de Campani de Campani de Campani de Campani de Campani de Campani de Campani de Campani de Campani de Campani de Campani de Campani de Campani de Campani de Campani de Campani de Campani de Campani de Campani de Campani de Campani de Campani de Campani de Campani de Campani de Campani de Campani de Campani de Campani de Campani de Campani de Campani de Campani de Campani de Campani de Campani de Campani de Campani de Campani de Campani de Campani de Campani de Campani de Campani de Campani de Campani de Campani de Campani de Campani de Campani de Campani de Campani de Campani de Campani de Campani de Campani de Campani de Campani de Campani de Campani de Campani de Campani de Campani de Campani de Campani de Campani de Campani de Campani de Campani de Campani de Campani de Campani de Campani de Campani de Campani de Campani de Campani de Campani de Campani de Campani de Campani de Campani de Campani de Campani de Campani de Campani de Campani de Campani de Campani de Campani de Campani de Campani de Campani de Campani de Campani de Campani de Campani de Campani de Campani de Campani de Campani de Campani de Campani de Campani de Campani de Campani de Campani de Campani de Campani de Campani de Campani de Campani de Campani de Campani de Campani de Campani de Campani de Campani de Campan		
		·	: <del></del>			2 <del></del>	
,						ايمره هجت ال	
50.000				Capacity of States, Capacity		enter de la companya de la companya de la companya de la companya de la companya de la companya de la companya de la companya de la companya de la companya de la companya de la companya de la companya de la companya de la companya de la companya de la companya de la companya de la companya de la companya de la companya de la companya de la companya de la companya de la companya de la companya de la companya de la companya de la companya de la companya de la companya de la companya de la companya de la companya de la companya de la companya de la companya de la companya de la companya de la companya de la companya de la companya de la companya de la companya de la companya de la companya de la companya de la companya de la companya de la companya de la companya de la companya de la companya de la companya de la companya de la companya de la companya de la companya de la companya de la companya de la companya de la companya de la companya de la companya de la companya de la companya de la companya de la companya de la companya de la companya de la companya de la companya de la companya de la companya de la companya de la companya de la companya de la companya de la companya de la companya de la companya de la companya de la companya de la companya de la companya de la companya de la companya de la companya de la companya de la companya de la companya de la companya de la companya de la companya de la companya de la companya de la companya de la companya de la companya de la companya de la companya de la companya de la companya de la companya de la companya de la companya de la companya de la companya de la companya de la companya de la companya de la companya de la companya de la companya de la companya de la companya de la companya de la companya de la companya de la companya de la companya de la companya de la companya de la companya de la companya de la companya de la companya de la companya de la companya de la companya de la companya de la companya de la companya de la companya de la companya de la companya	
			7			romanism mining	
	~ · · · · · · · · · · · · · · · · · · ·					<b></b> :	
				, and		•	
	ار موسود ک	ti canada estasse singe de secundo e secundo casa e constituido de secundo de secundo de secundo de secundo de					
<u> </u>				r upotolika volike / a októba		. w. nomental are of	
- 30	<del></del>						
			الو المنتسدان				
	1 Total Co. 1 Total		*			•	. 🛕
							17

					· ·	1	
		REZONING			REZONING		
		November 4, 1970			January 20, 1971 (Con't	.)	
		REZONING:			REZONING:		
		Resolution-Rezoning_from_Rural_ Residential District to General			Resolution-Rezoning from Agri- cultural District to Urban		
		Business District a Tract of			Residential-District-A-Tract-of	. <del></del>	
		Land Being Lot 5 of Pitner's Addition to E. Brainerd.	30		Land Being A Part of the NE quarter of Section 17 & a		
	· <del></del>	-REZONING:			Part_of_the_South_Half_of		
		Resolution-Rezoning from Agri- cultural District to Urban Resi		· <del></del>	Section 18, Township 1, Range  2, West of the Basis Line Ocoee		
	,- <del></del>	dential_District_a_Tract_of		<	District. February 3, 1971	104	
		Land Being Lots 18 & 19 of the Leonard Hamil Subdivision.	-31		REZONING:		
		REZONING:			Resolution-Rezoning from Rural Residential & Agricultural Dis-		n •••/
	·	Resolution-Rezoning from Agri	<b>-</b>		tricts_to_Local_Business_Dis		
		dential District a Tract of Lan	<u>d</u>		trict a Tract of Land Being A  Part of Lot 1 & Lot 2 of the		
		Being a Part of the NE Quarter of Section 1, Township 6, North			John Rawlston Estate.	108	
		or Two South, Range 3, W. of th	e		REZONING:		
		Basis Line Ocoee District. November 18, 1970	32		cultural District to Rural		
	9 <del>-11-1-1</del> -1-1	REZONING:			Residential District the follow ing Tracts of Land Being A		-
·		<pre>Resolution-Rezoning-from-Agri cultural and Rural Residential</pre>	~ <del>~~~~</del>	/ <del>940-1-1-1-1-1-1-1-1-1-1-1-1-1-1-1-1-1-1-1</del>	Part of the former Same E.	, <del></del> ,	
		Districts to General Business	49	· · · · · · · · · · · · · · · · · · ·	Keese Tract & Located at the Intersection of Dallas Hollow		
		District A Tract of Land Being Part of Lot 21, Section 13,		<del></del>	Road & Smith Morgan Road.	109	
		Township-6, Range-3W on-E. Brai	n		February 17, 1971 REZONING:	· (************************************	stramba, - nd make
		erd Road.  December 2, 1970			REsolution-Rezoning from Agri-		
	:: <del></del>	-REZONING:	·——·		cultural District to Rural  Residential District a Tract of		
		Resolution-Rezoning from Agri- cultural District to Rural	: · <del></del>	( <del></del>	Land Being A Part of the South-		F * * .
		Residential District a Tract of Land Being in the SW 1/4 of the	· ·		west Quarter of Section 4 and t Southeast Quarter of Section 5,		
	1. <del></del> :	NW-4-of Section-32, Township			Township_1-South,-Range-2,-West		
	· <del></del>	3, Range 2, W. of the Basis Line, Ocoee District.	66		of the Basis Line, Ocoee Distri	ct.	
	,	-REZONING:			Resolution-Rezoning from Rural	<b></b> -	
	-	Resolution-Rezoning from Agri- cultural District to Rural		·,	Residential District to Local Business District A Tract of	· ·	<u> </u>
		Residential District a Tract of		·	Land Being a Part of Section		
	· •	Land, Being A Part of the Wallace-Moon Tract.	-66-		20, Township 5, Range 3, West of the Basis-Line, Ocoee-Dis-		
	·	REZONING:		41. <del></del>	trict. (DENIED) REZONING:	115	
	·	Resolution-Rezoning from Rural			Resolution-Rezoning_from_Agri-		
	· (	Business District a Tract of	7		cultural District to Rural  Residential District a Tract		-90 -
		Land Being a Part of the North- west 4 of Section 31, Township	,		of Land Being a Part of Lot 66,		
		5, Range 3, W. of the Basis ——Line-in-the-Ocoee-District.	67		Chattanooga Garden Farms Sub- division.	_116	
	***************************************	December 16, 1970	-67—		March 3, 1971		
	4. <del></del>	REZONING:	(m. )	e en c <del>aracterístico</del> de sentes,	REZONING:  Resolut@on-Rezoning from Agri-	**************************************	
	. <del> </del>	Resolution-Rezoning-from Agri- cultural District to Urban Res-	:	· · · · · · · · · · · · · · · · · · ·	cultural District to Rural	·	344
		idential District a Tract of	, <del></del> ;	( <del></del>	Residential District a Tract - of Land Being A Part of the		
		Land Being the Len G. Robinson Tract & a Part of the Perry			Edgar W.Dent Estate.	123	
		Robinson Tract.	- <b>7</b> 8-	· · · · · · · · · · · · · · · · · · ·	REZONING:  Resolution-Rezoning from Local		
		REZONING: Resolution-Rezoning from Agri-			Business District to General Business District a Tract of		
		<pre>cultural-District-to-Urban-Resi dential District a Tract of</pre>			Land Being Tracts 2, Part of		
Careck		Land Being a Portion of the		(2014) (2014) (2014) (2014) (2014) (2014) (2014)	4,-6,-8,-Tracts-10,-12,-14,-16, 18, & Part of 20 of Lee Park-		is appearing the
		S.R.& T. B. Shoemate Tract.  January 6, 1971	-79		way.	124	
	2-in	REZONING:		1 <del>/10.00</del>	REZONING:  Resolution-Rezoning from Agri-		
		Resolution-Rezoning from Rural Residential District to Tourist	s.		cultural District to Local		
		Court and Motel District a	g gamen Bri <del>Ngambay na</del> 1921 - 12	:	Business District a Tract of Land Being a Part of the	i hadinamadibə	ele a religi
	; <del></del>	Tract of Land Being Lots 56 6 & Part of 7 of the Jewell		1	Rebecca Hamill Wilson Tract.	-125	
		Tract. (DENIED)	-99-	. <del></del>	REZONING:  Resolution-Rezoning from Agri-	ruse and we rus	
		REZONING:  Resolution-Rezoning from Agri-	• •		cultural-District-to-Urban		
	·			*// <b>*</b>	Residential District a Tract of Land Known as the Late		
a company of the company of the company of the company of the company of the company of the company of the company of the company of the company of the company of the company of the company of the company of the company of the company of the company of the company of the company of the company of the company of the company of the company of the company of the company of the company of the company of the company of the company of the company of the company of the company of the company of the company of the company of the company of the company of the company of the company of the company of the company of the company of the company of the company of the company of the company of the company of the company of the company of the company of the company of the company of the company of the company of the company of the company of the company of the company of the company of the company of the company of the company of the company of the company of the company of the company of the company of the company of the company of the company of the company of the company of the company of the company of the company of the company of the company of the company of the company of the company of the company of the company of the company of the company of the company of the company of the company of the company of the company of the company of the company of the company of the company of the company of the company of the company of the company of the company of the company of the company of the company of the company of the company of the company of the company of the company of the company of the company of the company of the company of the company of the company of the company of the company of the company of the company of the company of the company of the company of the company of the company of the company of the company of the company of the company of the company of the company of the company of the company of the company of the company of the company of the company of the company of the company of the company of the comp		Business District a Tract of Land Being Lots 25 & 26 of			Fred Hixson Tract.	126	
		Pitners' Addition to East Brainerd. (DENIED)		الاينديس همسر	REZONING:  Resolution-Rezoning from Agri-		-
	-	January-20,-1971	99		cultural_District_to_Urban Residential District a Tract	, <del></del>	
. and any the same of the same of the same of the same of the same of the same of the same of the same of the same of the same of the same of the same of the same of the same of the same of the same of the same of the same of the same of the same of the same of the same of the same of the same of the same of the same of the same of the same of the same of the same of the same of the same of the same of the same of the same of the same of the same of the same of the same of the same of the same of the same of the same of the same of the same of the same of the same of the same of the same of the same of the same of the same of the same of the same of the same of the same of the same of the same of the same of the same of the same of the same of the same of the same of the same of the same of the same of the same of the same of the same of the same of the same of the same of the same of the same of the same of the same of the same of the same of the same of the same of the same of the same of the same of the same of the same of the same of the same of the same of the same of the same of the same of the same of the same of the same of the same of the same of the same of the same of the same of the same of the same of the same of the same of the same of the same of the same of the same of the same of the same of the same of the same of the same of the same of the same of the same of the same of the same of the same of the same of the same of the same of the same of the same of the same of the same of the same of the same of the same of the same of the same of the same of the same of the same of the same of the same of the same of the same of the same of the same of the same of the same of the same of the same of the same of the same of the same of the same of the same of the same of the same of the same of the same of the same of the same of the same of the same of the same of the same of the same of the same of the same of the same of the same of the same of the same of the same of the same of the same of the same		REZONING:  Resolution-Rezoning from Rural		to the company are a specific to the	of-Land-Being-the North 30		
	· ''	Residential District to Local			Acres of Lot no. 4 & a Part		
	randag takgiran a <b>ga</b> ara	Business District a Tract Ad- joining the Signal Terrace		ه بخوندر د	of Lot 5 of the Fred Lovelady Estate.	126	11.2
1985 1785 1785 1 par 182		Subdivision.	103				d,
					,		

		e production of the second of the second of the second of the second of the second of the second of the second of the second of the second of the second of the second of the second of the second of the second of the second of the second of the second of the second of the second of the second of the second of the second of the second of the second of the second of the second of the second of the second of the second of the second of the second of the second of the second of the second of the second of the second of the second of the second of the second of the second of the second of the second of the second of the second of the second of the second of the second of the second of the second of the second of the second of the second of the second of the second of the second of the second of the second of the second of the second of the second of the second of the second of the second of the second of the second of the second of the second of the second of the second of the second of the second of the second of the second of the second of the second of the second of the second of the second of the second of the second of the second of the second of the second of the second of the second of the second of the second of the second of the second of the second of the second of the second of the second of the second of the second of the second of the second of the second of the second of the second of the second of the second of the second of the second of the second of the second of the second of the second of the second of the second of the second of the second of the second of the second of the second of the second of the second of the second of the second of the second of the second of the second of the second of the second of the second of the second of the second of the second of the second of the second of the second of the second of the second of the second of the second of the second of the second of the second of the second of the second of the second of the second of the second of the second of the second of					
		REZONING			REZONING		
		March 3, 1971 (Con't.)			June 2, 1971		
		REZONING:Resolution-Rezoning_from_Agri			REZONING:		
		cultural District to Urban Resi	-		cultural to Rural Residential		
		dential District a Tract of  Land Being in the Third Civil			District a Tract of Land Locat- ed at the NE Intersection of:		
		District.	127	,	Lovell Road & Daisy-Dallas Rd.	238	
		-REZONING;			Resolution-Rezoning from Agri-		-
4 ····································		cultural District to Rural			cultural District to Local Bus-		
		Residential District a Tract of Land Being a Part of the NW		·	iness-District-a-Tract-of-Land- Located at the Southwest Inter-		
	<del> </del>	l/4-of-Section-16, Township-1,			section of Bramlett Road & Ware	1	3 - Marie - Marie - Marie - Marie - Marie - Marie - Marie - Marie - Marie - Marie - Marie - Marie - Marie - Marie - Marie - Marie - Marie - Marie - Marie - Marie - Marie - Marie - Marie - Marie - Marie - Marie - Marie - Marie - Marie - Marie - Marie - Marie - Marie - Marie - Marie - Marie - Marie - Marie - Marie - Marie - Marie - Marie - Marie - Marie - Marie - Marie - Marie - Marie - Marie - Marie - Marie - Marie - Marie - Marie - Marie - Marie - Marie - Marie - Marie - Marie - Marie - Marie - Marie - Marie - Marie - Marie - Marie - Marie - Marie - Marie - Marie - Marie - Marie - Marie - Marie - Marie - Marie - Marie - Marie - Marie - Marie - Marie - Marie - Marie - Marie - Marie - Marie - Marie - Marie - Marie - Marie - Marie - Marie - Marie - Marie - Marie - Marie - Marie - Marie - Marie - Marie - Marie - Marie - Marie - Marie - Marie - Marie - Marie - Marie - Marie - Marie - Marie - Marie - Marie - Marie - Marie - Marie - Marie - Marie - Marie - Marie - Marie - Marie - Marie - Marie - Marie - Marie - Marie - Marie - Marie - Marie - Marie - Marie - Marie - Marie - Marie - Marie - Marie - Marie - Marie - Marie - Marie - Marie - Marie - Marie - Marie - Marie - Marie - Marie - Marie - Marie - Marie - Marie - Marie - Marie - Marie - Marie - Marie - Marie - Marie - Marie - Marie - Marie - Marie - Marie - Marie - Marie - Marie - Marie - Marie - Marie - Marie - Marie - Marie - Marie - Marie - Marie - Marie - Marie - Marie - Marie - Marie - Marie - Marie - Marie - Marie - Marie - Marie - Marie - Marie - Marie - Marie - Marie - Marie - Marie - Marie - Marie - Marie - Marie - Marie - Marie - Marie - Marie - Marie - Marie - Marie - Marie - Marie - Marie - Marie - Marie - Marie - Marie - Marie - Marie - Marie - Marie - Marie - Marie - Marie - Marie - Marie - Marie - Marie - Marie - Marie - Marie - Marie - Marie - Marie - Marie - Marie - Marie - Marie - Marie - Marie - Marie - Marie - Marie - Marie - Marie - Marie - Marie - Marie - Marie - Marie - Marie - Marie - Marie - Marie - Marie - Marie - Marie - Marie - Marie - Ma
		Range 2, W. of the Basis Line, Ocoee District.	128		Branch Rd., also known as Old Birchwood Road.	239	
		April 7, 1971			-REZONING:	205	***************************************
		REZONING:  Resolution-Rezoning from Agri-		÷ 0 <del>71.1</del>	Resolution-Rezoning from Rural Residential to Local Business		(a) (b) (c) (c) (c) (c) (c) (c) (c) (c) (c) (c
		cultural District to Urban			District_a_Tract_of_Land_Locat-		
		Residential District a Tract of Land Being the NW 91' of			ed in the 4900 Block of Highway 58, Being the E Side of Highway	i i	
		Lots 3, 4, 5, and All of Lots			58, 500 ft. N of Oakwood Dr.	_240	
	<del></del>	26 & 27 of Chattanooga Garden Farms.	_174		REZONING: Resolution=Rezoning-from-Agri-		
		REZONING:			cultural District to Industrial	·	-
		Resolution-Rezon9ng from Rural Residential and Agricultural			District a Tract of Land Locat- ed-on-both-sides-of-Gold-Point-		
		Districts to Local Business			Circle Rd. some 600' S of its		
		District the Following Tracts of Land Being a Part of the SE			Intersection of Fairview Road. June 16, 1971	241	
		Quarter of the SE Quarter of	_175		REZONING: Resolution-Rezoning from Agri-		1
		Section-ll-,-Township-2,-Range- 5, West of the Basis Line Ocoes			cultural District to RuralResidential_District_a_Tract		(automorphism)
		District.	**************************************		of Land Located in the 6300 Bl.		1
	<del></del> <del></del> !	REZONING:  Resolution-Rezoning from Agri-			of Dayton Pike or U.S. 27, Be- tween Dayton Pike & Highway 153		· · · · · · · · · · · · · · · · · · ·
		cultural District to Urban			Adjoining the Grace Nazarene	,	<del></del>
		Residential District A Tract of Land Being A Part of the SW				-245-	
		- Quarter-of-Section-19, Township	}		Resolution-Rezoning from Rural		
	·	5, North or 1 South, Range 2, West of the Basis Line in the		<u> </u>	Residential District_to_Local		
		Ocoee District. (DENIED) REZONING:	_176		Land-Located in the 4400 Bl. of		
		REZONING:  Resolution-Rezoning from Agri-			Oakwood Drive, being on the S. Side of Oakwood 97.8' East of		
		cultural to Rural Residential District A Tract of Land Being			Highway-58.	-246-	-
		the-East-12-of-the-SE-Quarter-		······································	REZONING:  Resolution-Rezoning from Agri-		
		of Section 3, Range 3, West, Fractional Township 5 North.	177		cultural_to_Rural_Residential		
		REZONING:		~ <del>~,,,,,,,,,,,,,,,,,,,,,,,,,,,,,,,,,,,</del>	District a Tract of Land Locat- ed-in-the-7800-Blkof-Standi		
		Resolution-Rezoning from Agri- 			fer Gap Rd., Across the Street		
		Residential District a Tract			from the Holly Hills SubREZONING:	247	
		of Land Being in the NW 4 of Settion 23, Township 6, North 2	≥C-		Resolution-Rezoning from Agri-		
		South, Range 3, West of the			cultural to Local Business Dis- trict a TRact of Land Located		
	. · · · · · · · · · · · · · · · · · · ·	Basis Line Ocoee District. REZONING:	<b>-178</b> -		in the 5600 Bl. of Highway 153,		
		Resolution-Rezoning from Agri-			Being-Between-Highway-153-&	248	
		cultural and Rural Residential Districts to Urban Residential			REZONING:		<del></del>
ga grandeman i i g		District A Tract of Land Being			Rezoning from Rural Residential District to Local Business Dis-		
		A-Part of Lot 6, Wendy Hills Subdivision and some Undevelop-			trict a Tract of Land Being a		
		ed Land South of Charwood Esta	1 2		Part of Lot 7 of the Jewell Tract.	248	
• PF (X 38+ )		May 5, 1971 REZONING:	( <del></del>		T-July-7,-197-l-REZONING:		Committee and Committee of the Committee of the Committee of the Committee of the Committee of the Committee of the Committee of the Committee of the Committee of the Committee of the Committee of the Committee of the Committee of the Committee of the Committee of the Committee of the Committee of the Committee of the Committee of the Committee of the Committee of the Committee of the Committee of the Committee of the Committee of the Committee of the Committee of the Committee of the Committee of the Committee of the Committee of the Committee of the Committee of the Committee of the Committee of the Committee of the Committee of the Committee of the Committee of the Committee of the Committee of the Committee of the Committee of the Committee of the Committee of the Committee of the Committee of the Committee of the Committee of the Committee of the Committee of the Committee of the Committee of the Committee of the Committee of the Committee of the Committee of the Committee of the Committee of the Committee of the Committee of the Committee of the Committee of the Committee of the Committee of the Committee of the Committee of the Committee of the Committee of the Committee of the Committee of the Committee of the Committee of the Committee of the Committee of the Committee of the Committee of the Committee of the Committee of the Committee of the Committee of the Committee of the Committee of the Committee of the Committee of the Committee of the Committee of the Committee of the Committee of the Committee of the Committee of the Committee of the Committee of the Committee of the Committee of the Committee of the Committee of the Committee of the Committee of the Committee of the Committee of the Committee of the Committee of the Committee of the Committee of the Committee of the Committee of the Committee of the Committee of the Committee of the Committee of the Committee of the Committee of the Committee of the Committee of the Committee of the Committee of the Committee of the Committee of the Committee
		Resolution-Rezoning-from-Agri-			Resolution-Rezoning from Rural		
		cultural District to Rural Residential District a Tract	·		Residential to Local Business District a Tract of Land Locat-		
		of Land Located on the North			ed in the 7700 Block of Hixson		
		side of Browntown Rd. West of the Intersection of Old Dayton			Pike, Being on the East Side of		
		Pike & Browntown Road.	208_		Hixson Pike Across the Street from Yardumain Hardware Store:	-274	
		REZONING: Rezoning_from_Agricultural_to_	·		REZONING:		Salva New Arthresis Promision in the Company of the Company of the Company of the Company of the Company of the Company of the Company of the Company of the Company of the Company of the Company of the Company of the Company of the Company of the Company of the Company of the Company of the Company of the Company of the Company of the Company of the Company of the Company of the Company of the Company of the Company of the Company of the Company of the Company of the Company of the Company of the Company of the Company of the Company of the Company of the Company of the Company of the Company of the Company of the Company of the Company of the Company of the Company of the Company of the Company of the Company of the Company of the Company of the Company of the Company of the Company of the Company of the Company of the Company of the Company of the Company of the Company of the Company of the Company of the Company of the Company of the Company of the Company of the Company of the Company of the Company of the Company of the Company of the Company of the Company of the Company of the Company of the Company of the Company of the Company of the Company of the Company of the Company of the Company of the Company of the Company of the Company of the Company of the Company of the Company of the Company of the Company of the Company of the Company of the Company of the Company of the Company of the Company of the Company of the Company of the Company of the Company of the Company of the Company of the Company of the Company of the Company of the Company of the Company of the Company of the Company of the Company of the Company of the Company of the Company of the Company of the Company of the Company of the Company of the Company of the Company of the Company of the Company of the Company of the Company of the Company of the Company of the Company of the Company of the Company of the Company of the Company of the Company of the Company of the Company of the Company of the Company of the Company of the Company of the
	,	Rural Residential District a Tract of Land Located on the			Resolution-Rezoning from RuralResidential & Agricultural Dis-		
		North Side of Fuller Road some			trict to Local Business Dis- trict a Tract of Land Located		
		2380' East of East Brainerd Rd - REZONING:			Between Daisy-Dallas Rd. &	,	of Managaria derings of Spaces School — intermediate states and semigraphs of participations.
,	- 19- <del>40-18-1-1</del> ( )	Resolution-Rezoning from Agri-		c ×	N. Prairie Cir. on N. Side of	275	
		cultural District to Wholesale - & Light Industrial District A			Hixson Pike, REZONING:	213	
		Tract of Land Located some			Resolution-Rezoning from Rural		
-		1265' East of Garfield Rd. on South Line of Hunter Road.	209		Residential District to Local Business District a Tract of	,	
·		AND AND AND AND AND AND AND AND AND AND	· 94 cas (,				43
*	. • .•		·		e de la composition de la composition de destructues de la composition de la composition de destructues de la composition de la composition de la composition de la composition de la composition de la composition de la composition de la composition de la composition de la composition de la composition de la composition de la composition de la composition de la composition de la composition de la composition de la composition de la composition de la composition de la composition de la composition de la composition de la composition de la composition de la composition de la composition de la composition de la composition de la composition de la composition de la composition de la composition de la composition de la composition de la composition de la composition de la composition de la composition de la composition de la composition de la composition de la composition de la composition de la composition de la composition de la composition de la composition de la composition de la composition de la composition de la composition de la composition de la composition de la composition de la composition de la composition de la composition de la composition de la composition de la composition de la composition de la composition de la composition de la composition de la composition de la composition de la composition de la composition de la composition de la composition de la composition de la composition de la composition de la composition de la composition de la composition de la composition de la composition de la composition de la composition de la composition de la composition de la composition de la composition de la composition de la composition de la composition de la composition de la composition de la composition de la composition de la composition della compositio		Camananan (A. 1964) - Sanasan Militaria (A. 1964) 

		REZONING			REZONING	
		July 7, 1971 (Continued)			September, 1991971 251 2	
		Land Located in the 6800 Block	of Si	- July 100	REZONING: Resolution Rezoning from Rural	
, a comment of the contract of the contract of the contract of the contract of the contract of the contract of the contract of the contract of the contract of the contract of the contract of the contract of the contract of the contract of the contract of the contract of the contract of the contract of the contract of the contract of the contract of the contract of the contract of the contract of the contract of the contract of the contract of the contract of the contract of the contract of the contract of the contract of the contract of the contract of the contract of the contract of the contract of the contract of the contract of the contract of the contract of the contract of the contract of the contract of the contract of the contract of the contract of the contract of the contract of the contract of the contract of the contract of the contract of the contract of the contract of the contract of the contract of the contract of the contract of the contract of the contract of the contract of the contract of the contract of the contract of the contract of the contract of the contract of the contract of the contract of the contract of the contract of the contract of the contract of the contract of the contract of the contract of the contract of the contract of the contract of the contract of the contract of the contract of the contract of the contract of the contract of the contract of the contract of the contract of the contract of the contract of the contract of the contract of the contract of the contract of the contract of the contract of the contract of the contract of the contract of the contract of the contract of the contract of the contract of the contract of the contract of the contract of the contract of the contract of the contract of the contract of the contract of the contract of the contract of the contract of the contract of the contract of the contract of the contract of the contract of the contract of the contract of the contract of the contract of the contract of the contract of the contract of	y y sign aparenaers	Intersection of Shallowford Rd.	,		Residential to Local Business	
ا سهاد ده سای و در درسد	comment restriction (comment)	& Hickory Valley Road.	276		District a Tract of Land Locat- ed at 1324 Gadd Road, Being on	
		REZONING:  Resolution-Rezoning from Agri-	-		the South Side of Gadd Road 154	• •
The second control of the second control of the second control of the second control of the second control of the second control of the second control of the second control of the second control of the second control of the second control of the second control of the second control of the second control of the second control of the second control of the second control of the second control of the second control of the second control of the second control of the second control of the second control of the second control of the second control of the second control of the second control of the second control of the second control of the second control of the second control of the second control of the second control of the second control of the second control of the second control of the second control of the second control of the second control of the second control of the second control of the second control of the second control of the second control of the second control of the second control of the second control of the second control of the second control of the second control of the second control of the second control of the second control of the second control of the second control of the second control of the second control of the second control of the second control of the second control of the second control of the second control of the second control of the second control of the second control of the second control of the second control of the second control of the second control of the second control of the second control of the second control of the second control of the second control of the second control of the second control of the second control of the second control of the second control of the second control of the second control of the second control of the second control of the second control of the second control of the second control of the second control of the second control of the second control of the second control of the second control of the second control of the second control of	la gaze e e e e	cultural District to Urban Residential District a Tract of Land			Gadd and School Roads.	320
and the second second second second second second second second second second second second second second second second second second second second second second second second second second second second second second second second second second second second second second second second second second second second second second second second second second second second second second second second second second second second second second second second second second second second second second second second second second second second second second second second second second second second second second second second second second second second second second second second second second second second second second second second second second second second second second second second second second second second second second second second second second second second second second second second second second second second second second second second second second second second second second second second second second second second second second second second second second second second second second second second second second second second second second second second second second second second second second second second second second second second second second second second second second second second second second second second second second second second second second second second second second second second second second second second second second second second second second second second second second second second second second second second second second second second second second second second second second second second second second second second second second second second second second second second second second second second second second second second second second second second second second second second second second second second second second second second second second second second second second second second second second second second second second second second second second second s	د مسود	Located in the 4600 & 4700 Blks			REZONING:	.
And the second second second second second second second second second second second second second second second second second second second second second second second second second second second second second second second second second second second second second second second second second second second second second second second second second second second second second second second second second second second second second second second second second second second second second second second second second second second second second second second second second second second second second second second second second second second second second second second second second second second second second second second second second second second second second second second second second second second second second second second second second second second second second second second second second second second second second second second second second second second second second second second second second second second second second second second second second second second second second second second second second second second second second second second second second second second second second second second second second second second second second second second second second second second second second second second second second second second second second second second second second second second second second second second second second second second second second second second second second second second second second second second second second second second second second second second second second second second second second second second second second second second second second second second second second second second second second second second second second second second second second second second second second second second second second second second second second second second second second second second second second second second second second second second second second second second s	المريوا مدولها المستهيم	of Donlyn-Lane	276	usiy simmoperiye	Resolution-Rezoning from Agri- cultural to Local Business Dis-	
er alle germanisment og det fræder til fill state at det en en er er er er er er er er er er er er er		Resolution-Rezoning from Agri-	Camering Commission Co.		trict-a Tract of Land-Located- at the NE Intersection of	
		cultural District to Wholesale & Light Industrial District a			Tallent Road and McDonald Road.	321
		Tract of Land Located on the  North Side of East Crabtree	-		-REZONING: - Resolution-Rezoning from Agri-	
The case of the case of the case of the case of the case of the case of the case of the case of the case of the case of the case of the case of the case of the case of the case of the case of the case of the case of the case of the case of the case of the case of the case of the case of the case of the case of the case of the case of the case of the case of the case of the case of the case of the case of the case of the case of the case of the case of the case of the case of the case of the case of the case of the case of the case of the case of the case of the case of the case of the case of the case of the case of the case of the case of the case of the case of the case of the case of the case of the case of the case of the case of the case of the case of the case of the case of the case of the case of the case of the case of the case of the case of the case of the case of the case of the case of the case of the case of the case of the case of the case of the case of the case of the case of the case of the case of the case of the case of the case of the case of the case of the case of the case of the case of the case of the case of the case of the case of the case of the case of the case of the case of the case of the case of the case of the case of the case of the case of the case of the case of the case of the case of the case of the case of the case of the case of the case of the case of the case of the case of the case of the case of the case of the case of the case of the case of the case of the case of the case of the case of the case of the case of the case of the case of the case of the case of the case of the case of the case of the case of the case of the case of the case of the case of the case of the case of the case of the case of the case of the case of the case of the case of the case of the case of the case of the case of the case of the case of the case of the case of the case of the case of the case of the case of the case of the case of the case of the case of the case of the case of the ca	e con <del>umenta por apple respo</del> r <del>alla place</del> e	Road, Across the Street from	077		cultural District to Rural Residential District a Tract of	=
Contraga de Co. C. de desentes que tien provide propieto.		Dallas Bay-Airport.	277_	ontary winds o otherwise days	Land Located at1519 Thrasher	PROGRAMMA IS
	, politic approvation (mail	Resolution-Rezoning from Agri- cultural & Rural Residential			Pike, Being on the N. Side of Thrasher Pike, W. of the Ganns-	
<u></u> :	g ander talgens (capitally) (	Districts to Tourist Court &	m		Middle Valley School.	377
a manager and amount of the second of the second of the second of the second of the second of the second of the second of the second of the second of the second of the second of the second of the second of the second of the second of the second of the second of the second of the second of the second of the second of the second of the second of the second of the second of the second of the second of the second of the second of the second of the second of the second of the second of the second of the second of the second of the second of the second of the second of the second of the second of the second of the second of the second of the second of the second of the second of the second of the second of the second of the second of the second of the second of the second of the second of the second of the second of the second of the second of the second of the second of the second of the second of the second of the second of the second of the second of the second of the second of the second of the second of the second of the second of the second of the second of the second of the second of the second of the second of the second of the second of the second of the second of the second of the second of the second of the second of the second of the second of the second of the second of the second of the second of the second of the second of the second of the second of the second of the second of the second of the second of the second of the second of the second of the second of the second of the second of the second of the second of the second of the second of the second of the second of the second of the second of the second of the second of the second of the second of the second of the second of the second of the second of the second of the second of the second of the second of the second of the second of the second of the second of the second of the second of the second of the second of the second of the second of the second of the second of the second of the second of the second of the second of the second of the se		Motel District a Tract of Land  Located at the Intersection of	278	THE BEST OF TATAL TO	REZONING:	
un in min magnetig e lapatante materiago e min da da da da da da da da da da da da da	دادون مستون والمدورة	I-75 & Hunter Road, Being on		a y s	e erennen eren eren er er er generaliset hande som er en eren eren eren bet er er er ette ette ette ett bet e	
The second of the second of the second of the second of the second of the second of the second of the second of the second of the second of the second of the second of the second of the second of the second of the second of the second of the second of the second of the second of the second of the second of the second of the second of the second of the second of the second of the second of the second of the second of the second of the second of the second of the second of the second of the second of the second of the second of the second of the second of the second of the second of the second of the second of the second of the second of the second of the second of the second of the second of the second of the second of the second of the second of the second of the second of the second of the second of the second of the second of the second of the second of the second of the second of the second of the second of the second of the second of the second of the second of the second of the second of the second of the second of the second of the second of the second of the second of the second of the second of the second of the second of the second of the second of the second of the second of the second of the second of the second of the second of the second of the second of the second of the second of the second of the second of the second of the second of the second of the second of the second of the second of the second of the second of the second of the second of the second of the second of the second of the second of the second of the second of the second of the second of the second of the second of the second of the second of the second of the second of the second of the second of the second of the second of the second of the second of the second of the second of the second of the second of the second of the second of the second of the second of the second of the second of the second of the second of the second of the second of the second of the second of the second of the second of the second of the second of th	. ,	the-West-Side of Wolftever Creel REZONING:	<b>€</b> :• :	,	entre superior superior superior desperie company (sector) in a sector of the contract of the contract of the contract of the contract of the contract of the contract of the contract of the contract of the contract of the contract of the contract of the contract of the contract of the contract of the contract of the contract of the contract of the contract of the contract of the contract of the contract of the contract of the contract of the contract of the contract of the contract of the contract of the contract of the contract of the contract of the contract of the contract of the contract of the contract of the contract of the contract of the contract of the contract of the contract of the contract of the contract of the contract of the contract of the contract of the contract of the contract of the contract of the contract of the contract of the contract of the contract of the contract of the contract of the contract of the contract of the contract of the contract of the contract of the contract of the contract of the contract of the contract of the contract of the contract of the contract of the contract of the contract of the contract of the contract of the contract of the contract of the contract of the contract of the contract of the contract of the contract of the contract of the contract of the contract of the contract of the contract of the contract of the contract of the contract of the contract of the contract of the contract of the contract of the contract of the contract of the contract of the contract of the contract of the contract of the contract of the contract of the contract of the contract of the contract of the contract of the contract of the contract of the contract of the contract of the contract of the contract of the contract of the contract of the contract of the contract of the contract of the contract of the contract of the contract of the contract of the contract of the contract of the contract of the contract of the contract of the contract of the contract of the contract of the	
ويست يستور ويستوري سوري		Resolution-Rezoning from Agri- cultural District to Local Bus-	۰ سد دسو،	Tagen Association of the Section 1989	en agentina appearance and the text of the text of the text of the text of the text of the text of the text of the text of the text of the text of the text of the text of the text of the text of the text of the text of the text of the text of the text of the text of the text of the text of the text of the text of the text of the text of the text of the text of the text of the text of the text of the text of the text of the text of the text of the text of the text of the text of the text of the text of the text of the text of the text of the text of the text of the text of the text of the text of the text of the text of the text of the text of the text of the text of the text of the text of the text of the text of the text of the text of the text of the text of the text of the text of the text of the text of the text of the text of the text of the text of the text of the text of the text of the text of the text of the text of the text of the text of the text of the text of the text of the text of the text of the text of the text of the text of the text of the text of the text of the text of the text of the text of the text of the text of the text of the text of the text of the text of the text of the text of the text of the text of the text of the text of the text of the text of the text of the text of the text of the text of the text of the text of the text of the text of the text of the text of the text of the text of the text of the text of the text of the text of the text of the text of the text of the text of the text of the text of the text of the text of the text of the text of the text of the text of the text of the text of the text of the text of the text of the text of the text of the text of the text of the text of the text of the text of the text of the text of the text of the text of the text of the text of the text of the text of the text of the text of the text of the text of the text of the text of the text of the text of the text of the text of the text of the text of the text of the text of the	
		iness District a Tract of Land	an week of the	2		
بالمراجع مستحدد مستحدد		Located in the 6300 Block of Highway 153, Being on the East	,	i and disconnection of the state of the state of the state of the state of the state of the state of the state of the state of the state of the state of the state of the state of the state of the state of the state of the state of the state of the state of the state of the state of the state of the state of the state of the state of the state of the state of the state of the state of the state of the state of the state of the state of the state of the state of the state of the state of the state of the state of the state of the state of the state of the state of the state of the state of the state of the state of the state of the state of the state of the state of the state of the state of the state of the state of the state of the state of the state of the state of the state of the state of the state of the state of the state of the state of the state of the state of the state of the state of the state of the state of the state of the state of the state of the state of the state of the state of the state of the state of the state of the state of the state of the state of the state of the state of the state of the state of the state of the state of the state of the state of the state of the state of the state of the state of the state of the state of the state of the state of the state of the state of the state of the state of the state of the state of the state of the state of the state of the state of the state of the state of the state of the state of the state of the state of the state of the state of the state of the state of the state of the state of the state of the state of the state of the state of the state of the state of the state of the state of the state of the state of the state of the state of the state of the state of the state of the state of the state of the state of the state of the state of the state of the state of the state of the state of the state of the state of the state of the state of the state of the state of the state of the state of the state of the state of the state of the stat	and the second section of the second section of the second section of the second section of the second section of the second section of the second section of the second section of the second section of the second section of the second section of the second section of the second section of the second section of the second section of the second section of the second section of the second section of the second section of the second section of the second section of the second section of the second section of the second section of the second section of the second section of the second section of the second section of the second section of the second section of the second section of the second section of the second section of the second section of the second section of the second section of the second section of the second section of the second section of the second section of the second section of the second section of the second section of the second section of the second section of the second section of the second section of the second section of the second section of the second section of the second section of the second section of the second section of the second section of the second section of the second section of the second section of the second section of the second section of the second section of the second section of the second section of the second section of the second section of the second section of the second section of the second section of the second section of the second section of the second section of the second section of the section of the section of the section of the section of the section of the section of the section of the section of the section of the section of the section of the section of the section of the section of the section of the section of the section of the section of the section of the section of the section of the section of the section of the section of the section of the section of the section of the section of the section of the section of the section of the section of	
المحدد ويوس ويحد الأراد والأراد		Side of Highway 153, North of		हर व्यक्तकाल कर कर ।	, means of the second of the second of the second of the second of the second of the second of the second of the second of the second of the second of the second of the second of the second of the second of the second of the second of the second of the second of the second of the second of the second of the second of the second of the second of the second of the second of the second of the second of the second of the second of the second of the second of the second of the second of the second of the second of the second of the second of the second of the second of the second of the second of the second of the second of the second of the second of the second of the second of the second of the second of the second of the second of the second of the second of the second of the second of the second of the second of the second of the second of the second of the second of the second of the second of the second of the second of the second of the second of the second of the second of the second of the second of the second of the second of the second of the second of the second of the second of the second of the second of the second of the second of the second of the second of the second of the second of the second of the second of the second of the second of the second of the second of the second of the second of the second of the second of the second of the second of the second of the second of the second of the second of the second of the second of the second of the second of the second of the second of the second of the second of the second of the second of the second of the second of the second of the second of the second of the second of the second of the second of the second of the second of the second of the second of the second of the second of the second of the second of the second of the second of the second of the second of the second of the second of the second of the second of the second of the second of the second of the second of the second of the second of the second of the second of the second of the s	.1
المستخف بالمالي ويواضيها يوبها		REZONING:	279	· · · · · · · · · · · · · · · · · · ·	per op priser in in war prin was plan teernal enderstand uitselve van vanhoelser in war den er kolleninen in d	
Carrier Commission of the Commission of the Commission of the Commission of the Commission of the Commission of the Commission of the Commission of the Commission of the Commission of the Commission of the Commission of the Commission of the Commission of the Commission of the Commission of the Commission of the Commission of the Commission of the Commission of the Commission of the Commission of the Commission of the Commission of the Commission of the Commission of the Commission of the Commission of the Commission of the Commission of the Commission of the Commission of the Commission of the Commission of the Commission of the Commission of the Commission of the Commission of the Commission of the Commission of the Commission of the Commission of the Commission of the Commission of the Commission of the Commission of the Commission of the Commission of the Commission of the Commission of the Commission of the Commission of the Commission of the Commission of the Commission of the Commission of the Commission of the Commission of the Commission of the Commission of the Commission of the Commission of the Commission of the Commission of the Commission of the Commission of the Commission of the Commission of the Commission of the Commission of the Commission of the Commission of the Commission of the Commission of the Commission of the Commission of the Commission of the Commission of the Commission of the Commission of the Commission of the Commission of the Commission of the Commission of the Commission of the Commission of the Commission of the Commission of the Commission of the Commission of the Commission of the Commission of the Commission of the Commission of the Commission of the Commission of the Commission of the Commission of the Commission of the Commission of the Commission of the Commission of the Commission of the Commission of the Commission of the Commission of the Commission of the Commission of the Commission of the Commission of the Commission of the Commission of the Commission of the Comm		Resolution-Rezoning from Agri-	e ••••	and the second section of the second second second second second second second second second second second second second second second second second second second second second second second second second second second second second second second second second second second second second second second second second second second second second second second second second second second second second second second second second second second second second second second second second second second second second second second second second second second second second second second second second second second second second second second second second second second second second second second second second second second second second second second second second second second second second second second second second second second second second second second second second second second second second second second second second second second second second second second second second second second second second second second second second second second second second second second second second second second second second second second second second second second second second second second second second second second second second second second second second second second second second second second second second second second second second second second second second second second second second second second second second second second second second second second second second second second second second second second second second second second second second second second second second second second second second second second second second second second second second second second second second second second second second second second second second second second second second second second second second second second second second second second second second second second second second second second second second second second second second second second second second second second second second second second second	g paga na nawa na paga gi namana ya a ili na nama na naka a sasa a haka na namana nama nama nama na nama na na Nama na nama nama na nama na na na na na na na na na n	, e
par department of the second department of		cultural District to Urban Resi- dential Dist4ict a Tract of Land		, per viden indi:	and the second second second second second second second second second second second second second second second second second second second second second second second second second second second second second second second second second second second second second second second second second second second second second second second second second second second second second second second second second second second second second second second second second second second second second second second second second second second second second second second second second second second second second second second second second second second second second second second second second second second second second second second second second second second second second second second second second second second second second second second second second second second second second second second second second second second second second second second second second second second second second second second second second second second second second second second second second second second second second second second second second second second second second second second second second second second second second second second second second second second second second second second second second second second second second second second second second second second second second second second second second second second second second second second second second second second second second second second second second second second second second second second second second second second second second second second second second second second second second second second second second second second second second second second second second second second second second second second second second second second second second second second second second second second second second second second second second second second second second second second second second second second second second second second second second second second s	
manggi pirini. 1921 dagindan — Ngay talahini Rob Arr (* 1688) daga dirini. 3		Gann Road, Being on the North		ga <del>kanas an</del> as :	and a company of the company of the company of the company of the company of the company of the company of the company of the company of the company of the company of the company of the company of the company of the company of the company of the company of the company of the company of the company of the company of the company of the company of the company of the company of the company of the company of the company of the company of the company of the company of the company of the company of the company of the company of the company of the company of the company of the company of the company of the company of the company of the company of the company of the company of the company of the company of the company of the company of the company of the company of the company of the company of the company of the company of the company of the company of the company of the company of the company of the company of the company of the company of the company of the company of the company of the company of the company of the company of the company of the company of the company of the company of the company of the company of the company of the company of the company of the company of the company of the company of the company of the company of the company of the company of the company of the company of the company of the company of the company of the company of the company of the company of the company of the company of the company of the company of the company of the company of the company of the company of the company of the company of the company of the company of the company of the company of the company of the company of the company of the company of the company of the company of the company of the company of the company of the company of the company of the company of the company of the company of the company of the company of the company of the company of the company of the company of the company of the company of the company of the company of the company of the company of the company of the company of the company of the	
and the second of the second of the second of the second of the second of the second of the second of the second of the second of the second of the second of the second of the second of the second of the second of the second of the second of the second of the second of the second of the second of the second of the second of the second of the second of the second of the second of the second of the second of the second of the second of the second of the second of the second of the second of the second of the second of the second of the second of the second of the second of the second of the second of the second of the second of the second of the second of the second of the second of the second of the second of the second of the second of the second of the second of the second of the second of the second of the second of the second of the second of the second of the second of the second of the second of the second of the second of the second of the second of the second of the second of the second of the second of the second of the second of the second of the second of the second of the second of the second of the second of the second of the second of the second of the second of the second of the second of the second of the second of the second of the second of the second of the second of the second of the second of the second of the second of the second of the second of the second of the second of the second of the second of the second of the second of the second of the second of the second of the second of the second of the second of the second of the second of the second of the second of the second of the second of the second of the second of the second of the second of the second of the second of the second of the second of the second of the second of the second of the second of the second of the second of the second of the second of the second of the second of the second of the second of the second of the second of the second of the second of the second of the second of the second of the second of the second o	r gyrkada sagar i sangsagar	Line of Gann Road, Adjoining	or the east	gar ar character is not	copie a significaçõe exemples per acesso como como considerando baselo. Es contento e e e e de Co	
	a city mas sympletic	Church on the East.	280	94 - 7 <b>4</b> 7	o, i nacionalis matematica da a, i rigido no pro riga e empandaciones da la regita. Menderal desde i	
		August 4, 1971 REZONING:	,		ger sachthagann sach mind dage han der se den se sach der sach den bestellt den de sach de section de section de section de section de section de section de section de section de section de section de section de section de section de section de section de section de section de section de section de section de section de section de section de section de section de section de section de section de section de section de section de section de section de section de section de section de section de section de section de section de section de section de section de section de section de section de section de section de section de section de section de section de section de section de section de section de section de section de section de section de section de section de section de section de section de section de section de section de section de section de section de section de section de section de section de section de section de section de section de section de section de section de section de section de section de section de section de section de section de section de section de section de section de section de section de section de section de section de section de section de section de section de section de section de section de section de section de section de section de section de section de section de section de section de section de section de section de section de section de section de section de section de section de section de section de section de section de section de section de section de section de section de section de section de section de section de section de section de section de section de section de section de section de section de section de section de section de section de section de section de section de section de section de section de section de section de section de section de section de section de section de section de section de section de section de section de section de section de section de section de section de section de section de section de section de section de section de section	e sees see
garangan dan dan pamban sebagai dan dan dan dan dan dan dan dan dan dan	, to the second	Resolution-Rezoning from Agri-			, transport and the first section of the contract of the contract of the contract of the contract of the contract of the contract of the contract of the contract of the contract of the contract of the contract of the contract of the contract of the contract of the contract of the contract of the contract of the contract of the contract of the contract of the contract of the contract of the contract of the contract of the contract of the contract of the contract of the contract of the contract of the contract of the contract of the contract of the contract of the contract of the contract of the contract of the contract of the contract of the contract of the contract of the contract of the contract of the contract of the contract of the contract of the contract of the contract of the contract of the contract of the contract of the contract of the contract of the contract of the contract of the contract of the contract of the contract of the contract of the contract of the contract of the contract of the contract of the contract of the contract of the contract of the contract of the contract of the contract of the contract of the contract of the contract of the contract of the contract of the contract of the contract of the contract of the contract of the contract of the contract of the contract of the contract of the contract of the contract of the contract of the contract of the contract of the contract of the contract of the contract of the contract of the contract of the contract of the contract of the contract of the contract of the contract of the contract of the contract of the contract of the contract of the contract of the contract of the contract of the contract of the contract of the contract of the contract of the contract of the contract of the contract of the contract of the contract of the contract of the contract of the contract of the contract of the contract of the contract of the contract of the contract of the contract of the contract of the contract of the contract of the contract of the contr	
and the second control of the second control of the second control of the second control of the second control of the second control of the second control of the second control of the second control of the second control of the second control of the second control of the second control of the second control of the second control of the second control of the second control of the second control of the second control of the second control of the second control of the second control of the second control of the second control of the second control of the second control of the second control of the second control of the second control of the second control of the second control of the second control of the second control of the second control of the second control of the second control of the second control of the second control of the second control of the second control of the second control of the second control of the second control of the second control of the second control of the second control of the second control of the second control of the second control of the second control of the second control of the second control of the second control of the second control of the second control of the second control of the second control of the second control of the second control of the second control of the second control of the second control of the second control of the second control of the second control of the second control of the second control of the second control of the second control of the second control of the second control of the second control of the second control of the second control of the second control of the second control of the second control of the second control of the second control of the second control of the second control of the second control of the second control of the second control of the second control of the second control of the second control of the second control of the second control of the second control of the second control of the second control of the second control	rac an ingan pr	cultural to Rural Residential District a Tract of Land Locat-		e Cooke — er i vivi v <del>olumba</del> s e <del>sala</del> r	e announcements and we will be a subsequence of seconds on the subsequence of the whole seconds are seconds and the seconds and the seconds are seconds as the second and the second and the second and the second and the second and the second and the second and the second and the second and the second and the second and the second and the second and the second and the second and the second and the second and the second and the second and the second and the second and the second and the second and the second and the second and the second and the second and the second and the second and the second and the second and the second and the second and the second and the second and the second and the second and the second and the second and the second and the second and the second and the second and the second and the second and the second and the second and the second and the second and the second and the second and the second and the second and the second and the second and the second and the second and the second and the second and the second and the second and the second and the second and the second and the second and the second and the second and the second and the second and the second and the second and the second and the second and the second and the second and the second and the second and the second and the second and the second and the second and the second and the second and the second and the second and the second and the second and the second and the second and the second and the second and the second and the second and the second and the second and the second and the second and the second and the second and the second and the second and the second and the second and the second and the second and the second and the second and the second and the second and the second and the second and the second and the second and the second and the second and the second and the second and the second and the second and the second and the second and the second and the second and the second and the second and the second and t	
o de la compania de la compania de la compania de la compania de la compania de la compania de la compania de la compania de la compania de la compania de la compania de la compania de la compania de la compania de la compania de la compania de la compania de la compania de la compania de la compania de la compania de la compania de la compania de la compania de la compania de la compania de la compania de la compania de la compania de la compania de la compania de la compania de la compania de la compania de la compania de la compania de la compania de la compania de la compania de la compania de la compania del la compania de la compania de la compania de la compania de la compania de la compania de la compania de la compania de la compania de la compania de la compania de la compania de la compania de la compania de la compania de la compania de la compania de la compania de la compania de la compania de la compania de la compania de la compania de la compania de la compania de la compania de la compania de la compania de la compania de la compania de la compania de la compania de la compania de la compania de la compania de la compania de la compania de la compania de la compania de la compania de la compania del la compania de la compania de la compania de la compania de la compania de la compania de la compania de la compania de la compania de la compania de la compania de la compania de la compania de la compania de la compania de la compania de la compania de la compania de la compania de la compania de la compania de la compania de la compania de la compania de la compania de la compania de la compania de la compania de la compania de la compania de la compania de la compania de la compania de la compania de la compania de la compania de la compania de la compania de la compania de la compania de la compania de la compania de la compania de la compania de la compania de la compania de la compania de la compania del compania de la compania del compania de la compania de la compania de la compania de la	Service of the service of the service of the service of the service of the service of the service of the service of the service of the service of the service of the service of the service of the service of the service of the service of the service of the service of the service of the service of the service of the service of the service of the service of the service of the service of the service of the service of the service of the service of the service of the service of the service of the service of the service of the service of the service of the service of the service of the service of the service of the service of the service of the service of the service of the service of the service of the service of the service of the service of the service of the service of the service of the service of the service of the service of the service of the service of the service of the service of the service of the service of the service of the service of the service of the service of the service of the service of the service of the service of the service of the service of the service of the service of the service of the service of the service of the service of the service of the service of the service of the service of the service of the service of the service of the service of the service of the service of the service of the service of the service of the service of the service of the service of the service of the service of the service of the service of the service of the service of the service of the service of the service of the service of the service of the service of the service of the service of the service of the service of the service of the service of the service of the service of the service of the service of the service of the service of the service of the service of the service of the service of the service of the service of the service of the service of the service of the service of the service of the service of the service of the service of the service of the service of the service of the service of the servic	ed in the 9300 Block of East	<del>ag</del> t v v z vakadio	in the season of beginning of	a communicación sego de de de que susamen o sela per o la compansa escrete a accepto de la compansa escrete de accepto de la compansa de la compansa de la compansa de la compansa de la compansa de la compansa de la compansa de la compansa de la compansa de la compansa de la compansa de la compansa de la compansa de la compansa de la compansa de la compansa de la compansa de la compansa de la compansa de la compansa de la compansa de la compansa de la compansa de la compansa de la compansa de la compansa de la compansa de la compansa de la compansa de la compansa de la compansa de la compansa de la compansa de la compansa de la compansa de la compansa de la compansa de la compansa de la compansa de la compansa de la compansa del compansa de la compansa de la compansa del compansa de la compansa de la compansa de la compansa de la compansa de la compansa de la compansa de la compansa de la compansa de la compansa de la compansa de la compansa de la compansa de la compansa de la compansa de la compansa de la compansa de la compansa de la compansa de la compansa de la compansa de la compansa de la compansa de la compansa de la compansa de la compansa de la compansa de la compansa de la compansa de la compansa de la compansa de la compansa de la compansa de la compansa de la compansa de la compansa de la compansa de la compansa de la compansa de la compansa de la compansa de la compansa de la compansa de la compansa de la compansa de la compansa de la compansa de la compansa de la compansa de la compansa de la compansa de la compansa del la compansa de la compansa de la compansa de la compansa de la compansa de la compansa de la compansa de la compansa de la compansa de la compansa de la compansa de la compansa de la compansa de la compansa de la compansa de la compansa de la compansa de la compansa de la compansa de la compansa de la compansa de la compansa de la compansa de la compansa de la compansa de la compansa de la compansa de la compansa de la compansa de la compansa de la compansa de la compansa de la comp	
عدي و معمود علي العداد العداد العداد العداد العداد العداد العداد العداد العداد العداد العداد العداد العداد الع العداد العداد	5 94 <b>6</b> .	Brainerd Road, Being on the N. Side of E.Brainerd East of Bank	ι	Company of the street of the street of the street of the street of the street of the street of the street of the street of the street of the street of the street of the street of the street of the street of the street of the street of the street of the street of the street of the street of the street of the street of the street of the street of the street of the street of the street of the street of the street of the street of the street of the street of the street of the street of the street of the street of the street of the street of the street of the street of the street of the street of the street of the street of the street of the street of the street of the street of the street of the street of the street of the street of the street of the street of the street of the street of the street of the street of the street of the street of the street of the street of the street of the street of the street of the street of the street of the street of the street of the street of the street of the street of the street of the street of the street of the street of the street of the street of the street of the street of the street of the street of the street of the street of the street of the street of the street of the street of the street of the street of the street of the street of the street of the street of the street of the street of the street of the street of the street of the street of the street of the street of the street of the street of the street of the street of the street of the street of the street of the street of the street of the street of the street of the street of the street of the street of the street of the street of the street of the street of the street of the street of the street of the street of the street of the street of the street of the street of the street of the street of the street of the street of the street of the street of the street of the street of the street of the street of the street of the street of the street of the street of the street of the street of the street of the s	And the second of the second of the second of the second of the second of the second of the second of the second of the second of the second of the second of the second of the second of the second of the second of the second of the second of the second of the second of the second of the second of the second of the second of the second of the second of the second of the second of the second of the second of the second of the second of the second of the second of the second of the second of the second of the second of the second of the second of the second of the second of the second of the second of the second of the second of the second of the second of the second of the second of the second of the second of the second of the second of the second of the second of the second of the second of the second of the second of the second of the second of the second of the second of the second of the second of the second of the second of the second of the second of the second of the second of the second of the second of the second of the second of the second of the second of the second of the second of the second of the second of the second of the second of the second of the second of the second of the second of the second of the second of the second of the second of the second of the second of the second of the second of the second of the second of the second of the second of the second of the second of the second of the second of the second of the second of the second of the second of the second of the second of the second of the second of the second of the second of the second of the second of the second of the second of the second of the second of the second of the second of the second of the second of the second of the second of the second of the second of the second of the second of the second of the second of the second of the second of the second of the second of the second of the second of the second of the second of the second of the second of the second of the second of the second of the second of the second o	
A LOS METERADO ANT BANGAS AND LIPE SPECIAL METERS OF	19 Marcon London Street Long	REZONING:	-289	i i sian ameriya en hadi	en en en en en en en en en en en en en e	
en en en en en en en en en en en en en e	249 ii 26 i 79 i	Resolution-Rezoning from Agri-			e Marcillande o prince commente de la manda de la manda de la manda de la manda de la manda de la manda de la manda de la manda de la manda de la manda de la manda de la manda de la manda de la manda de la manda de la manda de la manda de la manda de la manda de la manda de la manda de la manda de la manda de la manda de la manda de la manda de la manda de la manda de la manda de la manda de la manda de la manda de la manda de la manda de la manda de la manda de la manda de la manda de la manda de la manda de la manda de la manda de la manda de la manda de la manda de la manda de la manda de la manda de la manda de la manda de la manda de la manda de la manda de la manda de la manda de la manda de la manda de la manda de la manda de la manda de la manda de la manda de la manda de la manda de la manda de la manda de la manda de la manda de la manda de la manda de la manda de la manda de la manda de la manda de la manda de la manda de la manda de la manda de la manda de la manda de la manda de la manda de la manda de la manda de la manda de la manda de la manda de la manda de la manda de la manda de la manda de la manda de la manda de la manda de la manda de la manda de la manda de la manda de la manda de la manda de la manda de la manda de la manda de la manda de la manda de la manda de la manda de la manda de la manda de la manda de la manda de la manda de la manda de la manda de la manda de la manda de la manda de la manda de la manda de la manda de la manda de la manda de la manda de la manda de la manda de la manda de la manda de la manda de la manda de la manda de la manda de la manda de la manda de la manda de la manda de la manda de la manda de la manda de la manda de la manda de la manda de la manda de la manda de la manda de la manda de la manda de la manda de la manda de la manda de la manda de la manda de la manda de la manda de la manda de la manda de la manda de la manda de la manda de la manda de la manda de la manda de la manda de la manda de la manda de la manda de la manda de la manda de la mand	
φ ( <b>10.1 ±</b> 1.1 1.1 1.1 1.1 1.1 1.1 1.1 1.1 1.1 1.				are # ##ALM (Mean	, par agus - Er pelone y serpenque de la la mandra de el comprenenta de la mandra de mandra de mandra de mandra de mandra de mandra de mandra de mandra de mandra de mandra de mandra de mandra de mandra de mandra de mandra de mandra de mandra de mandra de mandra de mandra de mandra de mandra de mandra de mandra de mandra de mandra de mandra de mandra de mandra de mandra de mandra de mandra de mandra de mandra de mandra de mandra de mandra de mandra de mandra de mandra de mandra de mandra de mandra de mandra de mandra de mandra de mandra de mandra de mandra de mandra de mandra de mandra de mandra de mandra de mandra de mandra de mandra de mandra de mandra de mandra de mandra de mandra de mandra de mandra de mandra de mandra de mandra de mandra de mandra de mandra de mandra de mandra de mandra de mandra de mandra de mandra de mandra de mandra de mandra de mandra de mandra de mandra de mandra de mandra de mandra de mandra de mandra de mandra de mandra de mandra de mandra de mandra de mandra de mandra de mandra de mandra de mandra de mandra de mandra de mandra de mandra de mandra de mandra de mandra de mandra de mandra de mandra de mandra de mandra de mandra de mandra de mandra de mandra de mandra de mandra de mandra de mandra de mandra de mandra de mandra de mandra de mandra de mandra de mandra de mandra de mandra de mandra de mandra de mandra de mandra de mandra de mandra de mandra de mandra de mandra de mandra de mandra de mandra de mandra de mandra de mandra de mandra de mandra de mandra de mandra de mandra de mandra de mandra de mandra de mandra de mandra de mandra de mandra de mandra de mandra de mandra de mandra de mandra de mandra de mandra de mandra de mandra de mandra de mandra de mandra de mandra de mandra de mandra de mandra de mandra de mandra de mandra de mandra de mandra de mandra de mandra de mandra de mandra de mandra de mandra de mandra de mandra de mandra de mandra de mandra de mandra de mandra de mandra de mandra de mandra de mandra de mandra de mandra de mandra de mandra de mandra de mandra de m	
المنظم المستقدم والأخراري الم <del>ستقد</del>	I., van ang - tamp	at the SW Intersection of I-24 & Park Road.	290		Salas de ser de la companya de la companya de la companya de la companya de la companya de la companya de la companya de la companya de la companya de la companya de la companya de la companya de la companya de la companya de la companya de la companya de la companya de la companya de la companya de la companya de la companya de la companya de la companya de la companya de la companya de la companya de la companya de la companya de la companya de la companya de la companya de la companya de la companya de la companya de la companya de la companya de la companya de la companya de la companya de la companya de la companya del companya del companya de la companya de la companya de la companya de la companya de la companya de la companya de la companya de la companya de la companya de la companya de la companya de la companya de la companya de la companya de la companya de la companya de la companya de la companya de la companya de la companya de la companya de la companya de la companya de la companya de la companya de la companya de la companya de la companya de la companya de la companya de la companya de la companya de la companya de la companya de la companya de la companya de la companya de la companya de la companya de la companya de la companya de la companya de la companya de la companya de la companya de la companya de la companya de la companya de la companya de la companya de la companya de la companya de la companya de la companya de la companya de la companya de la companya de la companya de la companya de la companya de la companya de la companya de la companya de la companya de la companya de la companya de la companya de la companya de la companya de la companya de la companya de la companya de la companya de la companya de la companya de la companya de la companya de la companya de la companya de la companya de la companya de la companya de la companya de la companya de la companya de la companya de la companya de la companya de la companya de la companya de la companya de la companya de la compan	- 1
		REZONING:	_ ال		A contract contract to the first and the second contract of the second contract of the contract of the contract of the contract of the contract of the contract of the contract of the contract of the contract of the contract of the contract of the contract of the contract of the contract of the contract of the contract of the contract of the contract of the contract of the contract of the contract of the contract of the contract of the contract of the contract of the contract of the contract of the contract of the contract of the contract of the contract of the contract of the contract of the contract of the contract of the contract of the contract of the contract of the contract of the contract of the contract of the contract of the contract of the contract of the contract of the contract of the contract of the contract of the contract of the contract of the contract of the contract of the contract of the contract of the contract of the contract of the contract of the contract of the contract of the contract of the contract of the contract of the contract of the contract of the contract of the contract of the contract of the contract of the contract of the contract of the contract of the contract of the contract of the contract of the contract of the contract of the contract of the contract of the contract of the contract of the contract of the contract of the contract of the contract of the contract of the contract of the contract of the contract of the contract of the contract of the contract of the contract of the contract of the contract of the contract of the contract of the contract of the contract of the contract of the contract of the contract of the contract of the contract of the contract of the contract of the contract of the contract of the contract of the contract of the contract of the contract of the contract of the contract of the contract of the contract of the contract of the contract of the contract of the contract of the contract of the contract of the contract of the contract of the contrac	
na i mana mana e volumenta and a	er ellerer frage jelleræfe eller.	Resolution-Rezoning from Rural Residential Disteict to Local			Communication of the Communication of the Communication of the Communication of the Communication of the Communication of the Communication of the Communication of the Communication of the Communication of the Communication of the Communication of the Communication of the Communication of the Communication of the Communication of the Communication of the Communication of the Communication of the Communication of the Communication of the Communication of the Communication of the Communication of the Communication of the Communication of the Communication of the Communication of the Communication of the Communication of the Communication of the Communication of the Communication of the Communication of the Communication of the Communication of the Communication of the Communication of the Communication of the Communication of the Communication of the Communication of the Communication of the Communication of the Communication of the Communication of the Communication of the Communication of the Communication of the Communication of the Communication of the Communication of the Communication of the Communication of the Communication of the Communication of the Communication of the Communication of the Communication of the Communication of the Communication of the Communication of the Communication of the Communication of the Communication of the Communication of the Communication of the Communication of the Communication of the Communication of the Communication of the Communication of the Communication of the Communication of the Communication of the Communication of the Communication of the Communication of the Communication of the Communication of the Communication of the Communication of the Communication of the Communication of the Communication of the Communication of the Communication of the Communication of the Communication of the Communication of the Communication of the Communication of the Communication of the Communication of the Communication of the Communication of the Communication of the Communica	
The second control of the second control of the second control of the second control of the second control of the second control of the second control of the second control of the second control of the second control of the second control of the second control of the second control of the second control of the second control of the second control of the second control of the second control of the second control of the second control of the second control of the second control of the second control of the second control of the second control of the second control of the second control of the second control of the second control of the second control of the second control of the second control of the second control of the second control of the second control of the second control of the second control of the second control of the second control of the second control of the second control of the second control of the second control of the second control of the second control of the second control of the second control of the second control of the second control of the second control of the second control of the second control of the second control of the second control of the second control of the second control of the second control of the second control of the second control of the second control of the second control of the second control of the second control of the second control of the second control of the second control of the second control of the second control of the second control of the second control of the second control of the second control of the second control of the second control of the second control of the second control of the second control of the second control of the second control of the second control of the second control of the second control of the second control of the second control of the second control of the second control of the second control of the second control of the second control of the second control of the second control of the second control of the second control of	7.	Business District a Tract of	<b>a</b>	a a same a	The second section of the second section of the second section of the second section of the second section of the second section section section section section section section section section section section section section section section section section section section section section section section section section section section section section section section section section section section section section section section section section section section section section section section section section section section section section section section section section section section section section section section section section section section section section section section section section section section section section section section section section section section section section section section section section section section section section section section section section section section section section section section section section section section section section section section section section section section section section section section section section section section section section section section section section section section section section section section section section section section section section section section section section section section section section section section section section section section section section section section section section section section section section section section section section section section section section section section section section section section section section section section section section section section section section section section section section section section section section section section section section section section section section section section section section section section section section section section section section section section section section section section section section section section section section section section section section section section section section section section section secti	
		Land Located at 8182 E. Brainer Rd. Being on the South Side of	u.	,	The common common contract of the contract of the contract of the contract of the contract of the contract of the contract of the contract of the contract of the contract of the contract of the contract of the contract of the contract of the contract of the contract of the contract of the contract of the contract of the contract of the contract of the contract of the contract of the contract of the contract of the contract of the contract of the contract of the contract of the contract of the contract of the contract of the contract of the contract of the contract of the contract of the contract of the contract of the contract of the contract of the contract of the contract of the contract of the contract of the contract of the contract of the contract of the contract of the contract of the contract of the contract of the contract of the contract of the contract of the contract of the contract of the contract of the contract of the contract of the contract of the contract of the contract of the contract of the contract of the contract of the contract of the contract of the contract of the contract of the contract of the contract of the contract of the contract of the contract of the contract of the contract of the contract of the contract of the contract of the contract of the contract of the contract of the contract of the contract of the contract of the contract of the contract of the contract of the contract of the contract of the contract of the contract of the contract of the contract of the contract of the contract of the contract of the contract of the contract of the contract of the contract of the contract of the contract of the contract of the contract of the contract of the contract of the contract of the contract of the contract of the contract of the contract of the contract of the contract of the contract of the contract of the contract of the contract of the contract of the contract of the contract of the contract of the contract of the contract of the contract of the contract of the contract of	
	1 Printer - ming contain out to the distinct Mo.	E. Brainerd Rd., 100' West of Gray Road.	291	The second section of the second section of the second section of the second section of the second section of the second section of the second section of the second section of the second section of the second section of the second section of the second section of the second section of the second section of the second section of the second section of the second section of the second section of the second section of the second section of the second section of the second section of the second section of the second section of the second section of the second section of the second section of the second section of the second section of the second section of the second section of the second section of the second section of the second section of the second section of the second section of the second section of the second section of the second section of the second section of the second section of the second section of the second section of the second section of the second section of the second section of the second section of the second section of the second section of the section of the section of the section of the section of the section of the section of the section of the section of the section of the section of the section of the section of the section of the section of the section of the section of the section of the section of the section of the section of the section of the section of the section of the section of the section of the section of the section of the section of the section of the section of the section of the section of the section of the section of the section of the section of the section of the section of the section of the section of the section of the section of the section of the section of the section of the section of the section of the section of the section of the section of the section of the section of the section of the section of the section of the section of the section of the section of the section of the section of the section of the section of the section of the section of the sect	Company and the Company of the Company of the Company of the Company of the Company of the Company of the Company of the Company of the Company of the Company of the Company of the Company of the Company of the Company of the Company of the Company of the Company of the Company of the Company of the Company of the Company of the Company of the Company of the Company of the Company of the Company of the Company of the Company of the Company of the Company of the Company of the Company of the Company of the Company of the Company of the Company of the Company of the Company of the Company of the Company of the Company of the Company of the Company of the Company of the Company of the Company of the Company of the Company of the Company of the Company of the Company of the Company of the Company of the Company of the Company of the Company of the Company of the Company of the Company of the Company of the Company of the Company of the Company of the Company of the Company of the Company of the Company of the Company of the Company of the Company of the Company of the Company of the Company of the Company of the Company of the Company of the Company of the Company of the Company of the Company of the Company of the Company of the Company of the Company of the Company of the Company of the Company of the Company of the Company of the Company of the Company of the Company of the Company of the Company of the Company of the Company of the Company of the Company of the Company of the Company of the Company of the Company of the Company of the Company of the Company of the Company of the Company of the Company of the Company of the Company of the Company of the Company of the Company of the Company of the Company of the Company of the Company of the Company of the Company of the Company of the Company of the Company of the Company of the Company of the Company of the Company of the Company of the Company of the Company of the Company of the Company of the Company of the Company of the Company of the Company of the Compa	
• • •	-	REZONING:		4 mm 4 4 mm	processor of the contract of the contract of the contract of the contract of the contract of the contract of the contract of the contract of the contract of the contract of the contract of the contract of the contract of the contract of the contract of the contract of the contract of the contract of the contract of the contract of the contract of the contract of the contract of the contract of the contract of the contract of the contract of the contract of the contract of the contract of the contract of the contract of the contract of the contract of the contract of the contract of the contract of the contract of the contract of the contract of the contract of the contract of the contract of the contract of the contract of the contract of the contract of the contract of the contract of the contract of the contract of the contract of the contract of the contract of the contract of the contract of the contract of the contract of the contract of the contract of the contract of the contract of the contract of the contract of the contract of the contract of the contract of the contract of the contract of the contract of the contract of the contract of the contract of the contract of the contract of the contract of the contract of the contract of the contract of the contract of the contract of the contract of the contract of the contract of the contract of the contract of the contract of the contract of the contract of the contract of the contract of the contract of the contract of the contract of the contract of the contract of the contract of the contract of the contract of the contract of the contract of the contract of the contract of the contract of the contract of the contract of the contract of the contract of the contract of the contract of the contract of the contract of the contract of the contract of the contract of the contract of the contract of the contract of the contract of the contract of the contract of the contract of the contract of the contract of the contract of the contract of the contract of t	
Committee of the committee of the committee of the committee of the committee of the committee of the committee of the committee of the committee of the committee of the committee of the committee of the committee of the committee of the committee of the committee of the committee of the committee of the committee of the committee of the committee of the committee of the committee of the committee of the committee of the committee of the committee of the committee of the committee of the committee of the committee of the committee of the committee of the committee of the committee of the committee of the committee of the committee of the committee of the committee of the committee of the committee of the committee of the committee of the committee of the committee of the committee of the committee of the committee of the committee of the committee of the committee of the committee of the committee of the committee of the committee of the committee of the committee of the committee of the committee of the committee of the committee of the committee of the committee of the committee of the committee of the committee of the committee of the committee of the committee of the committee of the committee of the committee of the committee of the committee of the committee of the committee of the committee of the committee of the committee of the committee of the committee of the committee of the committee of the committee of the committee of the committee of the committee of the committee of the committee of the committee of the committee of the committee of the committee of the committee of the committee of the committee of the committee of the committee of the committee of the committee of the committee of the committee of the committee of the committee of the committee of the committee of the committee of the committee of the committee of the committee of the committee of the committee of the committee of the committee of the committee of the committee of the committee of the committee of the committee of the commit	S Andre Martin	Resolution-Rezoning from Agri- cultural District to Local		************************	уда, продентаря с с народна шенце. — суда је и серенова У средовануван просеста народна поста во односного вод -	
Market and the enterprise and a second of the second of the second of the second of the second of the second of the second of the second of the second of the second of the second of the second of the second of the second of the second of the second of the second of the second of the second of the second of the second of the second of the second of the second of the second of the second of the second of the second of the second of the second of the second of the second of the second of the second of the second of the second of the second of the second of the second of the second of the second of the second of the second of the second of the second of the second of the second of the second of the second of the second of the second of the second of the second of the second of the second of the second of the second of the second of the second of the second of the second of the second of the second of the second of the second of the second of the second of the second of the second of the second of the second of the second of the second of the second of the second of the second of the second of the second of the second of the second of the second of the second of the second of the second of the second of the second of the second of the second of the second of the second of the second of the second of the second of the second of the second of the second of the second of the second of the second of the second of the second of the second of the second of the second of the second of the second of the second of the second of the second of the second of the second of the second of the second of the second of the second of the second of the second of the second of the second of the second of the second of the second of the second of the second of the second of the second of the second of the second of the second of the second of the second of the second of the second of the second of the second of the second of the second of the second of the second of the second of the second of the second of the second of the second of th	)	Business District a Tract ofLand Located at the SW Inter-			The state of the state of the state of the state of the state of the state of the state of the state of the state of the state of the state of the state of the state of the state of the state of the state of the state of the state of the state of the state of the state of the state of the state of the state of the state of the state of the state of the state of the state of the state of the state of the state of the state of the state of the state of the state of the state of the state of the state of the state of the state of the state of the state of the state of the state of the state of the state of the state of the state of the state of the state of the state of the state of the state of the state of the state of the state of the state of the state of the state of the state of the state of the state of the state of the state of the state of the state of the state of the state of the state of the state of the state of the state of the state of the state of the state of the state of the state of the state of the state of the state of the state of the state of the state of the state of the state of the state of the state of the state of the state of the state of the state of the state of the state of the state of the state of the state of the state of the state of the state of the state of the state of the state of the state of the state of the state of the state of the state of the state of the state of the state of the state of the state of the state of the state of the state of the state of the state of the state of the state of the state of the state of the state of the state of the state of the state of the state of the state of the state of the state of the state of the state of the state of the state of the state of the state of the state of the state of the state of the state of the state of the state of the state of the state of the state of the state of the state of the state of the state of the state of the state of the state of the state of the state of the state of the state of the state of the s	
		section of Gadd Road & Highway				
		153, Being 175' West of Highway	291			
	-	August 18, 1971 REZONING:				
		Resolution-Rezoning from Agries	5.41		and the second second second second second second second second second second second second second second second second second second second second second second second second second second second second second second second second second second second second second second second second second second second second second second second second second second second second second second second second second second second second second second second second second second second second second second second second second second second second second second second second second second second second second second second second second second second second second second second second second second second second second second second second second second second second second second second second second second second second second second second second second second second second second second second second second second second second second second second second second second second second second second second second second second second second second second second second second second second second second second second second second second second second second second second second second second second second second second second second second second second second second second second second second second second second second second second second second second second second second second second second second second second second second second second second second second second second second second second second second second second second second second second second second second second second second second second second second second second second second second second second second second second second second second second second second second second second second second second second second second second second second second second second second second second second second second second second second second second second second second second second second second second second second second second second second second second s	
		cultural District to Local Bus- iness District a Tract of Land				
e y management i de personal de la company		Located at 5427 Hixson Pike,			• · · · · · · · · · · · · · · · · · · ·	
·	. 6,	Being on the North Side of Hix- son Pike & the West Line of			erena en en en en en en en en en en en en en	
		Skillern Drive. REZONING:	311		Name	
, <del>-</del>		Resolution-Rezoning from Agri-				
		cultural District to Tourist Court & Motel District a Tract				
		of Land Located on the South Line of Sue Dr., some .2 Miles	312			
		East of Green Shanty Rd.(DENIE	P)			

	October 7, 1970			October 18, 1970 (Con't.)		
	STANDARDS FOR POLICE & DEPUTY SHERI Resolution-Standards for Select	- B		SANDERS, CLYDE M CRIM. COURT CLK Report for October, 1970.	61	
	& Training of Police Officers &	<u></u>		December 2, 1970.	91	
	Deputy-Sheriffs-in-Accordance-			_STATEMENT_OF_JUDGE_FROST_RE:_JAIL:_		
	with Chapter 575, Public Acts			Motion-that the County Council		
	of 1970.	1		Adoptothe Statement by Judge		
	SHERIFF'S DEPARTMENT CARS:  Resolution-Accepting Bid of			Frost concerning a new County Jail.	63	
	Forrest Cate Ford, Inc. for			SUMMITT LANDFILL:	63	
	Seven (7) 1971 Model Automobile	s	•	Resolution-Accepting Option		
	for the Sheriff's Department			From Chattanooga Disposal, Inc.	,	
_	in_the_Amount_of_\$19,868.97	4_		and-Purchasing-Eleven-and-One-	1	C-m
	SNEED, DEWITT T. JR. & NANCY ELIZ.			half (ll½) Acres of Land Adjace		
	Resolution-Authority to Accept			to the City of Chattanooga Land	-	
an rate of the same of the same of the same of the same of the same of the same of the same of the same of the same of the same of the same of the same of the same of the same of the same of the same of the same of the same of the same of the same of the same of the same of the same of the same of the same of the same of the same of the same of the same of the same of the same of the same of the same of the same of the same of the same of the same of the same of the same of the same of the same of the same of the same of the same of the same of the same of the same of the same of the same of the same of the same of the same of the same of the same of the same of the same of the same of the same of the same of the same of the same of the same of the same of the same of the same of the same of the same of the same of the same of the same of the same of the same of the same of the same of the same of the same of the same of the same of the same of the same of the same of the same of the same of the same of the same of the same of the same of the same of the same of the same of the same of the same of the same of the same of the same of the same of the same of the same of the same of the same of the same of the same of the same of the same of the same of the same of the same of the same of the same of the same of the same of the same of the same of the same of the same of the same of the same of the same of the same of the same of the same of the same of the same of the same of the same of the same of the same of the same of the same of the same of the same of the same of the same of the same of the same of the same of the same of the same of the same of the same of the same of the same of the same of the same of the same of the same of the same of the same of the same of the same of the same of the same of the same of the same of the same of the same of the same of the same of the same of the same of the same of the same of the same of the same of the same of the same of the same of the same of the same of the sam	Offer of Dewitt T. Sneed, Jr. & wife, Nancy Elizabeth Sneed			fill_at_Summit,_in_Hamilton	65	
	to-Purchase-Lot-11, Ward-15,			County, TennesseeSTONEHENGE-DRIVE:	03	
	Engerts S. Idlewild, Reeves			Resolution-To Declare Stonehen	ge	
	Tax #107-8-2, as shown in Plat			Drive A District Road.	68	
	Bk. 9, P. 6, in the Register's			SHERIFF - H. Q. EVATT:		
	Office of Hamilton County,			Report for August, 1970.	73	
	Tenn. in the Amount of \$251.00. SMITH, RUBY:	5		December 16, 1970 SHOEMATE, S. R. & T. B.:		
	Resolution-Authority to Accept			Resolution-Rezoning from Agri-		
	Offer-of-Ruby-Smith-to-Purchase			cultural-District-to-Urban-	<u> </u>	
	Lot 7, S ¹ ₂ of 8 P. S. Griffiths			Residential District a Tract		
	Sherman Heights, Reeves Tax			of Land Being a Portion of the		
	#9-6-6, as shown in Plat Bk. 3, P. 46, in the Register's			SR&-T.BShoemate_Tract	79	
	1	14		SCHOOL FUND BUDGET (SUMMER CAMPING		<u>i) :                                   </u>
	Tenn. in the Amount of \$305.00.	H		Resolution-To Amend Resolution	1	
	SNEED, DEWITT T., JR. & NANCY			Dated_Aug5,_1970:Decrease_ Federal Programs-Summer Campin		
	ELIZABETH SNEED:			Program \$4,200.00 in School	<u> </u>	•
	Resolution-Authority to Accept			Fund.	80	
	Offer of Dewitt T. Sneed, Jr. & wife, Nancy Elizabeth to			SHERIFF'S DEPARTMENT RADIO EQUIPMEN		
	Purchase Lot 13 and the W25 of			Motion-To-accept-bid-of-R.C.A.		
	14, Ward-15, C. Engerts-to-South	ı		Corporation for equipment to be used by the Sheriff's Dept.		
	Idlewild Addition, Reeves Tax			be used by the Sheriff's Dept Said Motion died-for-lack-of-a		-
	#107-8-4, as shown in Plat Bk.			second.	85	
	Office of Hamilton County,	14		Motion-To authorize the County		
-	Tenn. in-the-Amount-of-\$111.00		-	Manager to readvertise for the		
	SUMMAR, ROBERT WCLK. & MASTER:			Radio Equipment for the Sherif	1	
	Report for April, 1970  Report for May, 1970	17-в 17-с		SHERIFF'S DEPARTMENT WALKIE-TALKIES	85	
	Report for June, 1970	17-D		Resolution-Accepting bid of	-	
	Report for July, 1970	17-E		RCA for two Walkie-Talkies		
	Report for August, 1970	17-F		for the Sheriff's Department		۵
	October 21, 1970			in the Amount of \$1,361.40.  SANDERS, CLYDE M CRIM. CT. CLK.	85	
_	SCHOOL FUND BUDGET AMENDED:  Resolution-ToAmend the School			Report for November 1970	91	
	Fund Budget by Adding the			January_6,_1971		
	Following:			SHERIFF'S DEPARTMENT ATTORNEY:		
	Instruction \$126,000.00	4		employ an additional County		
	Attendance-Service-1,000.00-			Attorney for Sheriff's Dept.	97	
	Capital Outlay 190,000.00			SHERIFF'S DEPT. ATTORNEY WALTER LU		
	\$317,000.00	20		Motion-That Mr. Walter Lusk,		,
	SHERIFF'S-DEPARTMENT CAR:			Attorney, be employed as an		
	Resolution-Accepting_Bid_of			Assistant County Attorney, at	İ	
	Austin Motors, Inc. for Three			a retainer of \$10,000.00 a		
11	(3) 1971 Model Automobiles for			year to defend the Sheriff & any deputies against law		
-	the_Sheriff's_Deptin_theAmount of \$7907.09.	21		suits filed in cases pertain-		
_	SANDERS, CLYDE M CRIM. CT. CLK'S			ing-to-the-performance_of		
	Report for September, 1970.	24		their duties, etc. in keeping	1 .	
	November 4, 1970			with Resolution set out above	<b>}</b> •	Carried the second second second second second second second second second second second second second second second second second second second second second second second second second second second second second second second second second second second second second second second second second second second second second second second second second second second second second second second second second second second second second second second second second second second second second second second second second second second second second second second second second second second second second second second second second second second second second second second second second second second second second second second second second second second second second second second second second second second second second second second second second second second second second second second second second second second second second second second second second second second second second second second second second second second second second second second second second second second second second second second second second second second second second second second second second second second second second second second second second second second second second second second second second second second second second second second second second second second second second second second second second second second second second second second second second second second second second second second second second second second second second second second second second second second second second second second second second second second second second second second second second second second second second second second second second second second second second second second second second second second second second second second second second second second second second second second second second second second second second second second second second second second second second second second second second second seco
	SHORT, MARY EILEEN:			SIGNAL HILLS SUBDIVISION:  Resolution-Authority to		
	Resolution-Authority to Accept Offer of Mary EileenShort to	<u> </u>		Accept-offer-of-WmFHat		
	Purchase W_33.2 of Lot 4, Bl.			field & wife, Aline R. to		_
	6, Kings Point Sub. as shown			Purchase Lots 8 & 9, Bl. 8,		
	in-Plat-Bk16,-P43-of-the			Signal_Hills_Subdivision_as_		
_	Register's Office of Hamilton			Recorded in Plat Bk. 8, P. 5		
	County, Tenn., in the Amount	37		in the Register's Office of Hamilton County, Tenn. in		
	of_\$220.00 SHERIFF- H. Q. EVATT:	/		the Amount of \$200.00.	100	Contributed to the contribution of the contribution of the contribution of the contribution of the contribution of the contribution of the contribution of the contribution of the contribution of the contribution of the contribution of the contribution of the contribution of the contribution of the contribution of the contribution of the contribution of the contribution of the contribution of the contribution of the contribution of the contribution of the contribution of the contribution of the contribution of the contribution of the contribution of the contribution of the contribution of the contribution of the contribution of the contribution of the contribution of the contribution of the contribution of the contribution of the contribution of the contribution of the contribution of the contribution of the contribution of the contribution of the contribution of the contribution of the contribution of the contribution of the contribution of the contribution of the contribution of the contribution of the contribution of the contribution of the contribution of the contribution of the contribution of the contribution of the contribution of the contribution of the contribution of the contribution of the contribution of the contribution of the contribution of the contribution of the contribution of the contribution of the contribution of the contribution of the contribution of the contribution of the contribution of the contribution of the contribution of the contribution of the contribution of the contribution of the contribution of the contribution of the contribution of the contribution of the contribution of the contribution of the contribution of the contribution of the contribution of the contribution of the contribution of the contribution of the contribution of the contribution of the contribution of the contribution of the contribution of the contribution of the contribution of the contribution of the contribution of the contribution of the contribution of the contribution of the contribution of the contrib
	Report-for-July,-1970.	<u>-41</u>		STULCE, HARDIE:		
	November 18, 1970			Motion-To discharge the		
	SHERIFF'S DEPARTMENT STATION WAGON	:		Hamilton County Park Supt.,		
	Resolution-Accepting-Bid-of			Mr. Hardie-Stulce.	-101-	
	One 1971 Model 10 Passenger				ļ ļ	
	Station Wagon for the Sheriff	s				
	Department in the Amount of					
	\$3,526.00:	50				
·						-مان
						7

·		, ' JANUARY 20,1971		.,	March 3, 1971 (Con't.)		
		SIGNAL TERRACE SUBDIVISION:		à	SHERIFF-H. Q. EVATT:		
		Resolution-Rezoning-from-Rural-		<del></del>	Report_for_September,_1970	_152_	
		Residential District to Local Business District A Tract Ad-			Report for October, 1970.  Report for November, 1970.	141 -135-	<del></del>
		joining_the_Signal_Terrace_Sub-			Report for December, 1970.  March 17, 1971	138	
		division.	103		March 1/, 19/1 SCOTT,(R. P.)CONSTRUCTION CO.:		
		SMITH, ELGIN:			Resolution-To Amend County	, , , , , , , , , , , , , , , , , , , ,	
		Resolution-Rezoning from Agri- cultural District to Urban			General-Fund-Budget-by-Adding- the Following: Miscellaneous	·	
		Residential District a Tract of	I 8		appropriation in the Amount of		
	,	Land Being a Part of the North- east quarter of section 19 & a			\$170.19,_Unclaimed_Check_Voided		
		Part-of-the-South-Half-of-Sec-			June 30, 1970 R. P. Scott Con- struction Company.	155	ļ
		tion 18, Township 1, Range 2,			SHERIFF'S DEPARTMENT ( CARS ):	133	
		West of the Basis Line Ocoee District.	104		Resolution-Accepting Bid of	,	
		SANITARY LANDFILL:			Parker-Warren-Chrysler-Plymout Inc. for 2 Police Cars for the	1 1	
		Resolution-Resolution-Authoriz-	1		Sheriff's Department in the		<u></u>
		ing the County Judge to Contract with the City of Chattanooga	<u>C</u>		Amount of \$5,685.18.  SANDERS, CLYDE MCRIM. CT. CLK.:	_160	
· • ·	·	for-the-Joint-Operation-of-a-Sa			Report for February, 1971.	-163	
	,	Landfill on a Temporary Basis.	106		SHERIFF-H. Q. EVATT:		<b></b>
		SANDERS, CLYDE MCRIM. CT. CLK.:	107-	<u></u>	Report for January, 1971.	169 <b>16</b> 5	
		February 3, 1971			Report-for-February, 1971. April 7, 1971	T03	
	· · · · · · · · · · · · · · · · ·	SHERIFF'S DEPARTMENT CAR:			SAMPLES, MR. & MRS. ALFRED J.?		
		Resolution-Accepting Bid of Forrest Cate Ford, Inc. for			Resolution=Rezoning_from Rural Residential & Agricul-		
	<u></u>	One-new-1971-Police-Car-for-			tural Districts to Local Busi-	<u> </u>	
·**		the Sheriff's Dept. in the	110		ness District the Following		
		Amount of \$3,170.34. —SHERIFF'S-DEPARTMENT-RADIO-UNITS (TWO-WAY)			Tracts of Land Being a Partof-the-SE-Quarter-of-the-SE		
		(TWO-WAY)  Resolution-Accepting Bid of			Quarter of Section 11, Town-		
		RCA for 19 Two-Way Radio Units			ship 2, Range 5, West of the Basis Line Ocoee District.	175_	
		for-the-Hamilton-County Sheriff's Department in the			SUTTON, JOHN JR.:		
	,	Amount of \$10,560.20.	1111		Resolution-Rezoning_from_Agri- cultural & Rural Residential		
**************************************		ST. LAWRENCE ROAD:  Resolution-To Declare Clipper			Districts to Urban Residentia		
		Drive, St. Lawrence Road,		· · · · · · · · · · · · · · · · · · ·	District a Tract of Land Being	F	<u> </u>
		Elbe Drive, Nile Road & Danube		:	A Part of Lot 6, Wendy Hills Subdivision & some Undeveloped	178	
		Drive District Roads. February_17,_1971	112		Land South of Charwood Estate		
		SWAN ROAD & HIGHWAY 58:			SALE OF OBSOLETE EQUIPMENT:		
		Resolution-Rezoning from Rural			Resolution-Accepting-the-Bid- of Ralph Miller & Bennie		
* <del>*</del>		Residential District to Local Business District a Tract of			Wicks for the Sale of Obsolet	e	
		Land-Being-a-Part-of-Section-	116	J <del> </del>	Equipment_Located_at_the		
		20, Township 5, Range 3, West of the Basis Line, Ocoee Distr			White Oak Shop in the Amount of \$834.00.	-179	
· ·		(DENIED)			SANDERS, CLYDE M CRIM. CT. CLK.	:	
		SHOP FOREMAN FOR WHITE OAK HIGHWAY	-		Report for March, 1971. April 21, 1971	181-0	
		DEPT.:  Motion-To employ Mr. Ernest			SUMMAR, ROBERT W CLK. & MASTER:	1	
		Barker as Ass't. Supt. to the	Ħ		Report for November 1970	189 - 190	
		White-Oak-Highway-Dept., and-			Report for November, 1970 Report for December, 1970	190	Commence of the
		Mr. Hoyt Branham was named as Shop Foreman.	118		Report-for-January, 1971	192_	
		SANDERS,_CLYDE_MCRIMCTCLK.	::3		Report for February, 1971 Report for March, 1971	193 194	
· <del></del>		Report for January, 1971.	122	:	SHERIFF-H. Q. EVATT:	174	
		March 3, 1971 SUTTON, JOHN H., JR.:			Report for March, 1971.  May-5, 1971	195	
		Resolution-Rezoning from Agri-			SUPERINTENDENT OF MAINTENANCE FOR		
		cultural-District-to-Urban- Residential District a Tract	<del></del>		HAMILTON COUNTY:	·	
		of Land Known as the late			Motion-That Mr. Robert Frank Sr. be employed as Supt of	<b>5</b> ,	
		Fred_Hixson_Tract.	126_		Maintenance for Hamilton		ļ
		SHRADER, HAROLD E.:  Resolution-Authority-to-Accep	<u> </u>		County, at a salary of	3.55	
		Offer of Harold E.Shrader to			\$10,000 per year. SANITARY LANDFILL NEAR HARRISON	207	
		Purchase Lot 8, Bl. 24, Ward  12, Sherman-Park, Reeves-Tax			BAY ROAD (ALLIE O. McDANIEL):		
		#8-18-3; as shown in Plat Bk.			Motion-To continue for an indefinite period of time,		
		4, P. 30, in the Register's	132		any action on Resolution		
	· · · · · · · · · · · · · · · · · · ·	Office-of-Hamilton-County, Tenn. in the Amount of \$200.0	1		#170-(Mr.—Allie O. McDaniel)		
	<b> </b>	SCHAERER, E. T.:	[ <u> </u>		to rezone a tract near  Harrison Bay Road from agri-		
		Resolution-Accepting Bid of			cultural-district-to industr		
		E. T. Schaerer to Furnish all of Labor & Material to Repair	1		district for a sanitary		
na salada a nagagas, salada an alaka nagagas salada an alaka nagaga an alaka a nagaga salada salada an anaga a		Plaster at the Ooltewah High	1 1		landfill, and that all particoncerned be notified 30 day	£ .	
		School in the amount of	122		prior to said Resolution		
		\$527.40.	_133		coming before the Council	200	
American de partir de la constanta de la compansión de la compansión de la compansión de la compansión de la c		and the same of the same and the same same same same same same and the same same same same same same same sam		oguirro upagra ugas, c	again for action.	208	
e o albania sance accessos en especiales establicas de la constitución de la constitución de la constitución de la constitución de la constitución de la constitución de la constitución de la constitución de la constitución de la constitución de la constitución de la constitución de la constitución de la constitución de la constitución de la constitución de la constitución de la constitución de la constitución de la constitución de la constitución de la constitución de la constitución de la constitución de la constitución de la constitución de la constitución de la constitución de la constitución de la constitución de la constitución de la constitución de la constitución de la constitución de la constitución de la constitución de la constitución de la constitución de la constitución de la constitución de la constitución de la constitución de la constitución de la constitución de la constitución de la constitución de la constitución de la constitución de la constitución de la constitución de la constitución de la constitución de la constitución de la constitución de la constitución de la constitución de la constitución de la constitución de la constitución de la constitución de la constitución de la constitución de la constitución de la constitución de la constitución de la constitución de la constitución de la constitución de la constitución de la constitución de la constitución de la constitución de la constitución de la constitución de la constitución de la constitución de la constitución de la constitución de la constitución de la constitución de la constitución de la constitución de la constitución de la constitución de la constitución de la constitución de la constitución de la constitución de la constitución de la constitución de la constitución de la constitución de la constitución de la constitución de la constitución de la constitución de la constitución de la constitución de la constitución de la constitución de la constitución de la constitución de la constitución de la constitución de la constitución						41.00	^
je .		Committee contribution in contribution in the contribution of the contribution of the contribution of the contribution of the contribution of the contribution of the contribution of the contribution of the contribution of the contribution of the contribution of the contribution of the contribution of the contribution of the contribution of the contribution of the contribution of the contribution of the contribution of the contribution of the contribution of the contribution of the contribution of the contribution of the contribution of the contribution of the contribution of the contribution of the contribution of the contribution of the contribution of the contribution of the contribution of the contribution of the contribution of the contribution of the contribution of the contribution of the contribution of the contribution of the contribution of the contribution of the contribution of the contribution of the contribution of the contribution of the contribution of the contribution of the contribution of the contribution of the contribution of the contribution of the contribution of the contribution of the contribution of the contribution of the contribution of the contribution of the contribution of the contribution of the contribution of the contribution of the contribution of the contribution of the contribution of the contribution of the contribution of the contribution of the contribution of the contribution of the contribution of the contribution of the contribution of the contribution of the contribution of the contribution of the contribution of the contribution of the contribution of the contribution of the contribution of the contribution of the contribution of the contribution of the contribution of the contribution of the contribution of the contribution of the contribution of the contribution of the contribution of the contribution of the contribution of the contribution of the contribution of the contribution of the contribution of the contribution of the contribution of the contribution of the		· · · · · · · · · · · · · · · · · · ·			4

		May 5, 1971 (Con't.) SCHOOL FUND BUDGET AMENDED:			August 4, 1971 (Con't.) SIGNAL, HIELS SUBDIVISION:		
-		Resolution=To_Amend_the_89.10			Resolution-Authority_to_Accept_		
		Fund Budget as Follows: Increase ESEA Title I			Offer of <u>Jennie Lee Gunter</u> to  Purchase Lots 10 & 11, Block 8,		
		. \$433,011.00			Signal Hills Subdivision as Re-		
		Increase ESEA Title II40,201.94-	<		corded in Plat Book 8, Page 5, ——in-the-Register's-Office-of——		
		\$473,212.94 SCHOOL FUND BUDGET AMENDED:	211		Hamilton County, Tenn., in the Amount of \$200.00. Reeves No.		
<del></del> -		Resolution-To Amend the School	erect Fr	<u> </u>	1920=2=6	_296	
	ļ	Fund Budget as Follows:  Increase-Head-Start	· <del></del>		SEQUOYAH TERRACE:		
		\$186,476.00			Drive, Sequoyah Terrace & Joseph	307	
		Increase Y.O.P. 4,832.00—			Terrace District RoadsSAFEGUARDS_FOR_PUBLIC=PERMITS_&_BO		
	 	\$191,308.00 SILVERDALE WORKHOUSE WASHER & DRYER	211	·	PRIOR TO EXCAVATIONS ON COUNTY ROAD		·
		Resolution-Accepting Bid of			Resolution-To Require Permits & Posting-of Bonds_Through_the	<b>&amp;</b>	
		James E. Cox Company, Inc. for one-Automated-45-lb. washer-&-			County Engineer's Office by Al	1	:
		One 50 lb. Gas Heated Dryer for	the state of the state of the state of the state of the state of the state of the state of the state of the state of the state of the state of the state of the state of the state of the state of the state of the state of the state of the state of the state of the state of the state of the state of the state of the state of the state of the state of the state of the state of the state of the state of the state of the state of the state of the state of the state of the state of the state of the state of the state of the state of the state of the state of the state of the state of the state of the state of the state of the state of the state of the state of the state of the state of the state of the state of the state of the state of the state of the state of the state of the state of the state of the state of the state of the state of the state of the state of the state of the state of the state of the state of the state of the state of the state of the state of the state of the state of the state of the state of the state of the state of the state of the state of the state of the state of the state of the state of the state of the state of the state of the state of the state of the state of the state of the state of the state of the state of the state of the state of the state of the state of the state of the state of the state of the state of the state of the state of the state of the state of the state of the state of the state of the state of the state of the state of the state of the state of the state of the state of the state of the state of the state of the state of the state of the state of the state of the state of the state of the state of the state of the state of the state of the state of the state of the state of the state of the state of the state of the state of the state of the state of the state of the state of the state of the state of the state of the state of the state of the state of the state of the state of the state of the state of the state of the state of the state of the state of the s		Persons, firms, or Corporation Prior to Any Excavations Being	l	
		the Silverdale Workhouse in the amount-of-\$2597.00.	_213		Made in A County Road: To Pro- vide-Specifications-&-Regula	·-	
		May 19, 1971			tions for Repairs: To Provide		
	3	SANDERS, CLYDE MCRIM. CT. CLK.:  Report for April, 1971.	223		for Forfeiture of Bond: And to  Provide-for-Proper-Safeguards-		
		SHERIFF-H. Q. EVATT:  Report for April, 1971.	-227-		for the Public.	308	
		June 2, 1971	221		SANDERS, CLYDE M CRIM. CT. CLK.:  Report-for-June, 1971.	309 <b>-</b> G	
		SWEENEY, J. P.: Resolution-Rezoning_from_Rural			SHERIFF-H. Q. EVATT:		
		Residential to Local Business			Report for June, 1971 August 18, 1971	309-1	
		District a Tract of Land Locat ed in the 4900 Block of Highwa			STROTHER, HERMAN:  Motion-To-refer-to-the-County-		
		58, Being the E Side of High- way-58, 500-Feet-N-of-Oakwood-			Engineer for his investigation		
		Drive.	240		the complaint of Mr. Herman Strother, property owner, on		
		June 16, 1971 -SCHOOL_FUND_BUDGET_AMENDED:		·	the overflow of Fallint Water		,
		Resolution-To Amend the School			Creek. The County Engineer will report back to the County		
A		Fund-Budget-by-Adding-the following:			Council. SEQUOYAH NUCLEAR PLANT:	311	
	•	Operation of Plant \$48,600.00 School-Lunch-Program	252_		Resolution-Adopting Agreement with Tenn. Valley Authority		
***************************************		50,000.00			Relating to Highway Adjustment	s	
1		Capital Outlay 49,000.00 Instruction 22,000.00			in, Around, and Near the Se- quoyah Nuclear Plant.	313	
``		\$169,600.00			BIDS FOR SURPLUS PROPERTY (EDUCATION		
		SNOW-HILL-LANE: Resolution-To Declare Proffitt			Manager to advertise for bids		
		Road and Snow Hill Lane Dis- trict Roads.	253	•	for the sale of surplus prop- erty of the Dept. of Education		COMPANIES CONTRACTOR CONTRACTOR CONTRACTOR CONTRACTOR CONTRACTOR CONTRACTOR CONTRACTOR CONTRACTOR CONTRACTOR CONTRACTOR CONTRACTOR CONTRACTOR CONTRACTOR CONTRACTOR CONTRACTOR CONTRACTOR CONTRACTOR CONTRACTOR CONTRACTOR CONTRACTOR CONTRACTOR CONTRACTOR CONTRACTOR CONTRACTOR CONTRACTOR CONTRACTOR CONTRACTOR CONTRACTOR CONTRACTOR CONTRACTOR CONTRACTOR CONTRACTOR CONTRACTOR CONTRACTOR CONTRACTOR CONTRACTOR CONTRACTOR CONTRACTOR CONTRACTOR CONTRACTOR CONTRACTOR CONTRACTOR CONTRACTOR CONTRACTOR CONTRACTOR CONTRACTOR CONTRACTOR CONTRACTOR CONTRACTOR CONTRACTOR CONTRACTOR CONTRACTOR CONTRACTOR CONTRACTOR CONTRACTOR CONTRACTOR CONTRACTOR CONTRACTOR CONTRACTOR CONTRACTOR CONTRACTOR CONTRACTOR CONTRACTOR CONTRACTOR CONTRACTOR CONTRACTOR CONTRACTOR CONTRACTOR CONTRACTOR CONTRACTOR CONTRACTOR CONTRACTOR CONTRACTOR CONTRACTOR CONTRACTOR CONTRACTOR CONTRACTOR CONTRACTOR CONTRACTOR CONTRACTOR CONTRACTOR CONTRACTOR CONTRACTOR CONTRACTOR CONTRACTOR CONTRACTOR CONTRACTOR CONTRACTOR CONTRACTOR CONTRACTOR CONTRACTOR CONTRACTOR CONTRACTOR CONTRACTOR CONTRACTOR CONTRACTOR CONTRACTOR CONTRACTOR CONTRACTOR CONTRACTOR CONTRACTOR CONTRACTOR CONTRACTOR CONTRACTOR CONTRACTOR CONTRACTOR CONTRACTOR CONTRACTOR CONTRACTOR CONTRACTOR CONTRACTOR CONTRACTOR CONTRACTOR CONTRACTOR CONTRACTOR CONTRACTOR CONTRACTOR CONTRACTOR CONTRACTOR CONTRACTOR CONTRACTOR CONTRACTOR CONTRACTOR CONTRACTOR CONTRACTOR CONTRACTOR CONTRACTOR CONTRACTOR CONTRACTOR CONTRACTOR CONTRACTOR CONTRACTOR CONTRACTOR CONTRACTOR CONTRACTOR CONTRACTOR CONTRACTOR CONTRACTOR CONTRACTOR CONTRACTOR CONTRACTOR CONTRACTOR CONTRACTOR CONTRACTOR CONTRACTOR CONTRACTOR CONTRACTOR CONTRACTOR CONTRACTOR CONTRACTOR CONTRACTOR CONTRACTOR CONTRACTOR CONTRACTOR CONTRACTOR CONTRACTOR CONTRACTOR CONTRACTOR CONTRACTOR CONTRACTOR CONTRACTOR CONTRACTOR CONTRACTOR CONTRACTOR CONTRACTOR CONTRACTOR CONTRACTOR CONTRACTOR CONTRACTOR CONTRACTOR CONTRACTOR CONTRACTOR CONTRACTOR CONTRACTOR CONTRACTOR CONTRACTOR CONTRACTOR CONTRACTOR CONTRACTOR CONTRACTOR CONTRACTOR CONTRACTOR CONTRACTOR CONTRACTOR CONTRACTOR C
		SANDERS, CLYDE M CRIM. CT. CLK.			located on Bonny Oaks Drive.	314	
	: <del>1-4 - 1-4-1-4-1-4-1</del> : ;	Report for May, 1971. SHERIFF-H. O. EVATT:	<b>255</b> -		SUIT-BY-COUNTY-BOARD-OF-EDUCATION- (RE: TO CHALLENGE VALIDITY OF		
		Report for May, 1971.	259		ANNEXATION PROGRAM.):		
	1 - 40 <del>1 - 1 - 1 - 1 - 1 - 1 - 1</del>	June-28, 1971 STATEMENT BY JUDGE FROST RE: 1971-7	2		Motion-To-grant-the-request-of Dr.Sam McConnell for the appro		
	***********	TAX RATE FOR HAMILTON COUNTY. July 7, 1971	272		al of the Council to notify		
(4-1		SUTTON, JOHN H., JR.:	2 <del>0-11   1   1   1   1   1   1   1   1   1 </del>		the Hamilton County Board of Education, that if it were de-	1 1	
		Resolution-Rezoning-from-Agri- cultural District to Urban			termined necessary suit might be brought in the name of	ेक ३	
1 <b>1</b> 1 3 <b></b> 1		Residential District a Tract Land Located in the 7600 Bloc			Hamilton County, to challenge		<del></del>
	· · · · · · · · · · · · · · · · · · ·	of Gann Road, Being on the	<b>\</b>		the-validity-of-a-Chattanooga- annexation proposal which		
		North Line of Gann Road, Ad- joining the Pleasant Grove	. /		would leave certain schools in the area under the county's		
		Baptist Church on the East.	280		jurisdiction.	314	
***************************************		SILVERDALE-WORKHOUSE-WARDEN:			SUBURBAN HOMES:		
E	31.	Grant from the position of			Motion-To pass & defer any		
		<pre>Warden at the Silverdale - Work house.</pre>	286				
		Motion-To employ Mr. Carl Locke as Warden of the Silver			for sixty (60) days. (No one being present to represent		
		dale Workhouse at a salary of			said Suburban Homes.)	322	
		\$700.00 per month, effective July 26, 1971.	287		Motion-To pass & defer any action on Resolution #110		
· vogazurger		August 4, 1971			(Suburban Homes) to rezone,		* The World succession de Company and a succession and a succession and a succession and a succession and a succession and a succession and a succession and a succession and a succession and a succession and a succession and a succession and a succession and a succession and a succession and a succession and a succession and a succession and a succession and a succession and a succession and a succession and a succession and a succession and a succession and a succession and a succession and a succession and a succession and a succession and a succession and a succession and a succession and a succession and a succession and a succession and a succession and a succession and a succession and a succession and a succession and a succession and a succession and a succession and a succession and a succession and a succession and a succession and a succession and a succession and a succession and a succession and a succession and a succession and a succession and a succession and a succession and a succession and a succession and a succession and a succession and a succession and a succession and a succession and a succession and a succession and a succession and a succession and a succession and a succession and a succession and a succession and a succession and a succession and a succession and a succession and a succession and a succession and a succession and a succession and a succession and a succession and a succession and a succession and a succession and a succession and a succession and a succession and a succession and a succession and a succession and a succession and a succession and a succession and a succession and a succession and a succession and a succession and a succession and a succession and a succession and a succession and a succession and a succession and a succession and a succession and a succession and a succession and a succession and a succession and a succession and a succession and a succession and a succession and a succession and a succession and a succession and a succession and a
	· · · · · · · · · · · · · · · · · · ·	SIGNAL-HILLS SUBDIVISION:  Resolution-Authority to Accep	t		one being present to repre-		-
		Offer of Roy Lee Gunter & wife, Jennie to Purchase Lots			sent said Suburban Homes).	322	
		20, 21,22, & 23, Signal Hills					Noticethindermanner viscular enginemannerman
		Subdivision as Recorded in Plat Bk. 8, P. 5, in the Reg-	295 -		i rinder in der 2000 de destale desemberates en 2000 militario de entre militario de desemberates de 2000 militario de 2000 militario de 2000 militario de 2000 militario de 2000 militario de 2000 militario de 2000 militario de 2000 militario de 2000 militario de 2000 militario de 2000 militario de 2000 militario de 2000 militario de 2000 militario de 2000 militario de 2000 militario de 2000 militario de 2000 militario de 2000 militario de 2000 militario de 2000 militario de 2000 militario de 2000 militario de 2000 militario de 2000 militario de 2000 militario de 2000 militario de 2000 militario de 2000 militario de 2000 militario de 2000 militario de 2000 militario de 2000 militario de 2000 militario de 2000 militario de 2000 militario de 2000 militario de 2000 militario de 2000 militario de 2000 militario de 2000 militario de 2000 militario de 2000 militario de 2000 militario de 2000 militario de 2000 militario de 2000 militario de 2000 militario de 2000 militario de 2000 militario de 2000 militario de 2000 militario de 2000 militario de 2000 militario de 2000 militario de 2000 militario de 2000 militario de 2000 militario de 2000 militario de 2000 militario de 2000 militario de 2000 militario de 2000 militario de 2000 militario de 2000 militario de 2000 militario de 2000 militario de 2000 militario de 2000 militario de 2000 militario de 2000 militario de 2000 militario de 2000 militario de 2000 militario de 2000 militario de 2000 militario de 2000 militario de 2000 militario de 2000 militario de 2000 militario de 2000 militario de 2000 militario de 2000 militario de 2000 militario de 2000 militario de 2000 militario de 2000 militario de 2000 militario de 2000 militario de 2000 militario de 2000 militario de 2000 militario de 2000 militario de 2000 militario de 2000 militario de 2000 militario de 2000 militario de 2000 militario de 2000 militario de 2000 militario de 2000 militario de 2000 militario de 2000 militario de 2000 militario de 2000 militario de 2000 militario de 2000 militario de 2000 militario de 2	·	Jack Chambergan demonstre (), in ganger or is surger or
	,	ister's Office of Hamilton Co Tenn., in the amount of \$400.	00.				PP
			i gayandayan iyo veri ki				Carriera de paris calendas (aprilias (Turbo de paris))

				·		
September	1, 1971					
SMITH, C. L.:	ing from Dural					
	zoning from Rural D Local Business		· · · · · · · · · · · · · · · · · · ·			
District-a-Tr	act-of-Land-Locat-		·			
	dd Rd., being on					
ll l	e of Gadd Rd. 154' ersection of Gadd					<u> </u>
& School Road	•	320				
	USE"TRUSTY'S SHACE	(":		And the second second second second second second second second second second second second second second second second second second second second second second second second second second second second second second second second second second second second second second second second second second second second second second second second second second second second second second second second second second second second second second second second second second second second second second second second second second second second second second second second second second second second second second second second second second second second second second second second second second second second second second second second second second second second second second second second second second second second second second second second second second second second second second second second second second second second second second second second second second second second second second second second second second second second second second second second second second second second second second second second second second second second second second second second second second second second second second second second second second second second second second second second second second second second second second second second second second second second second second second second second second second second second second second second second second second second second second second second second second second second second second second second second second second second second second second second second second second second second second second second second second second second second second second second second second second second second second second second second second second second second second second second second second second second second second second second second second second second second second second second second second second second second second second second second second second s		
	cepting Bid of tion Co. for Con-	<del></del>				
il i	"Trusty's-Shack"		·			
at the Silver	dale Workhouse in			t constant		
the Sum of \$1	4,400.00. LANDSCAPE_CO.,_INC.	322				
II P	thority to Accept	•	·			
li I	t-Schroeder Land-					
	y, Inc. to Purchase 11, Blachleys Sub-		· <del>· · · · · · · · · · · · · · · · · · </del>			
	Ridgedale,—Reeves—					
	, as shown; in Plat					-
	in the Register's nilton County,					
Tenn. in the	Amount of \$235.00.	326	· · · · · · · · · · · · · · · · · · ·			
SCHOOL-FUND-BUDG	ET AMENDED:					-
	o Amend the School by Adding the					
Following;			·:			
P.I.P. PRO	GRAM \$31,938.00	329				
SHERIDA LANE:	o Declare Sherida					
Lane a Distr	ict Road.	329				
	,-1971-(2:00-P.M.)-					
SHIPLEY, GAIL E.  Resolution-A	uthority to Accept		6			
Offer of Gai	l_E.Shipley_to_Pur-					
chase Lots 1	2, Pt. of 13, & 35,					
corded in Pl	ee Heights, as Re- at Bk. 10, P. 23, i	n		t and the second		
the Register	's Office of Hamilt	on	Marchine March			
	;-Reeves-Tax-#3246- -4-12 in the Amount					<b></b>
of \$450.00.	-4-12 in the Amount	381	c		_	
SCHOOL HEATING O						
Resolution-A	ccepting Bid of ervice-for-#2-Heat-					
ing Oil for	the School Term of		<b>)</b>			
	vered to Hamilton		(	Commission and the second of the second of the second of the second of the second of the second of the second of the second of the second of the second of the second of the second of the second of the second of the second of the second of the second of the second of the second of the second of the second of the second of the second of the second of the second of the second of the second of the second of the second of the second of the second of the second of the second of the second of the second of the second of the second of the second of the second of the second of the second of the second of the second of the second of the second of the second of the second of the second of the second of the second of the second of the second of the second of the second of the second of the second of the second of the second of the second of the second of the second of the second of the second of the second of the second of the second of the second of the second of the second of the second of the second of the second of the second of the second of the second of the second of the second of the second of the second of the second of the second of the second of the second of the second of the second of the second of the second of the second of the second of the second of the second of the second of the second of the second of the second of the second of the second of the second of the second of the second of the second of the second of the second of the second of the second of the second of the second of the second of the second of the second of the second of the second of the second of the second of the second of the second of the second of the second of the second of the second of the second of the second of the second of the second of the second of the second of the second of the second of the second of the second of the second of the second of the second of the second of the second of the second of the second of the second of the second of the second of the second of the second of the second of the second of the second of t	Annual Matter of States States	
	ls <u>and the Chamblis</u> Amount of \$1.1325	S				
per-Gallon.		-383-	·			<b> </b>
	-CRIM. CT. CLK.:					
Report for Ju	ıly, 1971.	391			_	
Report for A	igust, 1971.	394				
	· · ·					
			: <del></del>		-	
					magnin 3.	
			Orderlanderschaft der State verschaftet.			
			3 <b>4</b> //		_	
			· <del>***********************</del> :		_	<b></b> -
		1.00m ( 1.00m) - 1.00m	:		-	
			3			
				•		
	<del>                                      </del>					
	- ,		· ••••••••••••••••••••••••••••••••••••			
					_	1
						<b> </b>
	x ·					
				• • • • • • • • • • • • • • • • • • • •	_ [	
			, particular de la companya de la companya de la companya de la companya de la companya de la companya de la companya de la companya de la companya de la companya de la companya de la companya de la companya de la companya de la companya de la companya de la companya de la companya de la companya de la companya de la companya de la companya de la companya de la companya de la companya de la companya de la companya de la companya de la companya de la companya de la companya de la companya de la companya de la companya de la companya de la companya de la companya de la companya de la companya de la companya de la companya de la companya de la companya de la companya de la companya de la companya de la companya de la companya de la companya de la companya de la companya de la companya de la companya de la companya de la companya de la companya de la companya de la companya de la companya de la companya de la companya de la companya de la companya de la companya de la companya de la companya de la companya de la companya de la companya de la companya de la companya de la companya de la companya de la companya de la companya de la companya de la companya de la companya de la companya de la companya de la companya de la companya de la companya de la companya de la companya de la companya de la companya de la companya de la companya de la companya de la companya de la companya de la companya de la companya de la companya de la companya de la companya de la companya de la companya de la companya de la companya de la companya de la companya de la companya de la companya de la companya de la companya de la companya de la companya de la companya de la companya de la companya de la companya de la companya de la companya de la companya de la companya de la companya de la companya de la companya de la companya de la companya de la companya de la companya de la companya de la companya de la companya de la companya de la companya de la companya de la companya de la companya de la companya de la companya de la companya de la co			
	,		. <del></del>		_	<b> </b>
					_	
						Po
24 · · · ·					;	
				The second of the second of the second of the second of the second of the second of the second of the second of the second of the second of the second of the second of the second of the second of the second of the second of the second of the second of the second of the second of the second of the second of the second of the second of the second of the second of the second of the second of the second of the second of the second of the second of the second of the second of the second of the second of the second of the second of the second of the second of the second of the second of the second of the second of the second of the second of the second of the second of the second of the second of the second of the second of the second of the second of the second of the second of the second of the second of the second of the second of the second of the second of the second of the second of the second of the second of the second of the second of the second of the second of the second of the second of the second of the second of the second of the second of the second of the second of the second of the second of the second of the second of the second of the second of the second of the second of the second of the second of the second of the second of the second of the second of the second of the second of the second of the second of the second of the second of the second of the second of the second of the second of the second of the second of the second of the second of the second of the second of the second of the second of the second of the second of the second of the second of the second of the second of the second of the second of the second of the second of the second of the second of the second of the second of the second of the second of the second of the second of the second of the second of the second of the second of the second of the second of the second of the second of the second of the second of the second of the second of the second of the second of the second of the second of the second of the second of th		

	·	Ontoham 7 1070			D		
		October 7, 1970 TENNESSEE-GEORGIA STATE LINE:			December 16, 1970 (Con't.) TAX EXEMPTION (C. A. WINDSOR):		
		Resolution-Authority to Accept			Resolution-Authority to Grant		
		Offer of William H. Lewis, Sr.,			Twenty-five Thousand Dollars		
		to-Purchase-Reeves-Tax-#184-1-3 Being 4 Acres More or Less &	,		from Taxes on the Property of		
		Bordering on the Tennessee-			C. A. Windsor in Accordance		
		Georgia_State_Line_in_StElmo,			with TennCode_Annotated_67		
		as shown in Plat Bk. J 19, P.  31, in the Register's Office of			509 with Amendments Adding Ex-	05	
		Hamilton County, Tenn. in the			emptions to Disabled Veterans.  January 20, 1971	85	
		Amount of \$304.00.	8		TOWN & COUNTRY DEVELOPERS, INC.:		
		_TIGNER,_WILBUR_&_WIFE,_MARY_I.: Resolution-Authority to Accept			Resolution-Rezoning-from-Agri		·
	·	Offer of Wilbur Tigner & wife,	·		cultural District to Urban Resi- dential District a Tract of Land		
		Mary I.Tigner to Purchase Lot	200		Being A Part of the Northeast		Committee and Committee and the consequence of the committee of the committee of the committee of the committee of the committee of the committee of the committee of the committee of the committee of the committee of the committee of the committee of the committee of the committee of the committee of the committee of the committee of the committee of the committee of the committee of the committee of the committee of the committee of the committee of the committee of the committee of the committee of the committee of the committee of the committee of the committee of the committee of the committee of the committee of the committee of the committee of the committee of the committee of the committee of the committee of the committee of the committee of the committee of the committee of the committee of the committee of the committee of the committee of the committee of the committee of the committee of the committee of the committee of the committee of the committee of the committee of the committee of the committee of the committee of the committee of the committee of the committee of the committee of the committee of the committee of the committee of the committee of the committee of the committee of the committee of the committee of the committee of the committee of the committee of the committee of the committee of the committee of the committee of the committee of the committee of the committee of the committee of the committee of the committee of the committee of the committee of the committee of the committee of the committee of the committee of the committee of the committee of the committee of the committee of the committee of the committee of the committee of the committee of the committee of the committee of the committee of the committee of the committee of the committee of the committee of the committee of the committee of the committee of the committee of the committee of the committee of the committee of the committee of the committee of the committee of the committee of the committee of the commit
		10, Ward 12, McGills Subdivision Reeves Tax-#36-6-12, as-shown	n,		Quarter of Section 19 & a Part		
		in Plat Bk. 2, P. 20, in the			of the South Half of Section 18, Township 1, Range 2, West of the		A Company of the Company of the Company of the Company of the Company of the Company of the Company of the Company of the Company of the Company of the Company of the Company of the Company of the Company of the Company of the Company of the Company of the Company of the Company of the Company of the Company of the Company of the Company of the Company of the Company of the Company of the Company of the Company of the Company of the Company of the Company of the Company of the Company of the Company of the Company of the Company of the Company of the Company of the Company of the Company of the Company of the Company of the Company of the Company of the Company of the Company of the Company of the Company of the Company of the Company of the Company of the Company of the Company of the Company of the Company of the Company of the Company of the Company of the Company of the Company of the Company of the Company of the Company of the Company of the Company of the Company of the Company of the Company of the Company of the Company of the Company of the Company of the Company of the Company of the Company of the Company of the Company of the Company of the Company of the Company of the Company of the Company of the Company of the Company of the Company of the Company of the Company of the Company of the Company of the Company of the Company of the Company of the Company of the Company of the Company of the Company of the Company of the Company of the Company of the Company of the Company of the Company of the Company of the Company of the Company of the Company of the Company of the Company of the Company of the Company of the Company of the Company of the Company of the Company of the Company of the Company of the Company of the Company of the Company of the Company of the Company of the Company of the Company of the Company of the Company of the Company of the Company of the Company of the Company of the Company of the Company of the Company of the Company of the Company of the Company of the Company of the Comp
		Register's Office of Hamilton			Basis Line Ocoee District.	104	
		County,_Tennin_the_Amount_of_			TENNESSEE-LAW-ENFORCEMENT-PLANNING-		Company Company Company
		\$520.00. THOMPSON, CLYDE W. & PEARL:	13		COMMISSION & LAW ENFORCEMENT ASSISTATION:	NCE	
		Resolution-Authority to Accept			Resolution-A Resolution Author-		
		Offer of Clyde W.Thompson &			izing the County Judge of Hamil-		
		wife, Pearl Thompson to Pur- chase Lot 2, Bl. 2, Olmsteds			ton County to Make Application for Funds for Planning and the	,	*
	· · · · · · · · · · · · · · · · · · ·	Sub. of Mindel Park, Reeves			Construction of a County Jail to		
		Tax #117-9-3, as shown in Plat			the_Tennessee_Law_Enforcement		
		Bk. 6, P. 7, in the Register's Office of Hamilton County,	<u> </u>		Planning Commission, & the Law		. 4:
		Tenn. in the Amount of \$358.00	15		Enforcement Assistance Adminis- tration, Under the Omnibus Crime		
		October 21, 1970			Control & Safe Streets Act of	22	
	,	-TRUSTEE-WR. NOBLES: 1070	25		1968, as Amended.	105-	THE PARTY OF THE PARTY OF THE PARTY OF THE PARTY OF THE PARTY OF THE PARTY OF THE PARTY OF THE PARTY OF THE PARTY OF THE PARTY OF THE PARTY OF THE PARTY OF THE PARTY OF THE PARTY OF THE PARTY OF THE PARTY OF THE PARTY OF THE PARTY OF THE PARTY OF THE PARTY OF THE PARTY OF THE PARTY OF THE PARTY OF THE PARTY OF THE PARTY OF THE PARTY OF THE PARTY OF THE PARTY OF THE PARTY OF THE PARTY OF THE PARTY OF THE PARTY OF THE PARTY OF THE PARTY OF THE PARTY OF THE PARTY OF THE PARTY OF THE PARTY OF THE PARTY OF THE PARTY OF THE PARTY OF THE PARTY OF THE PARTY OF THE PARTY OF THE PARTY OF THE PARTY OF THE PARTY OF THE PARTY OF THE PARTY OF THE PARTY OF THE PARTY OF THE PARTY OF THE PARTY OF THE PARTY OF THE PARTY OF THE PARTY OF THE PARTY OF THE PARTY OF THE PARTY OF THE PARTY OF THE PARTY OF THE PARTY OF THE PARTY OF THE PARTY OF THE PARTY OF THE PARTY OF THE PARTY OF THE PARTY OF THE PARTY OF THE PARTY OF THE PARTY OF THE PARTY OF THE PARTY OF THE PARTY OF THE PARTY OF THE PARTY OF THE PARTY OF THE PARTY OF THE PARTY OF THE PARTY OF THE PARTY OF THE PARTY OF THE PARTY OF THE PARTY OF THE PARTY OF THE PARTY OF THE PARTY OF THE PARTY OF THE PARTY OF THE PARTY OF THE PARTY OF THE PARTY OF THE PARTY OF THE PARTY OF THE PARTY OF THE PARTY OF THE PARTY OF THE PARTY OF THE PARTY OF THE PARTY OF THE PARTY OF THE PARTY OF THE PARTY OF THE PARTY OF THE PARTY OF THE PARTY OF THE PARTY OF THE PARTY OF THE PARTY OF THE PARTY OF THE PARTY OF THE PARTY OF THE PARTY OF THE PARTY OF THE PARTY OF THE PARTY OF THE PARTY OF THE PARTY OF THE PARTY OF THE PARTY OF THE PARTY OF THE PARTY OF THE PARTY OF THE PARTY OF THE PARTY OF THE PARTY OF THE PARTY OF THE PARTY OF THE PARTY OF THE PARTY OF THE PARTY OF THE PARTY OF THE PARTY OF THE PARTY OF THE PARTY OF THE PARTY OF THE PARTY OF THE PARTY OF THE PARTY OF THE PARTY OF THE PARTY OF THE PARTY OF THE PARTY OF THE PARTY OF THE PARTY OF THE PARTY OF THE PARTY OF THE PARTY OF THE PARTY OF THE PARTY OF THE PARTY OF THE PARTY OF THE PARTY OF THE PARTY OF THE PARTY OF THE PARTY OF THE PARTY OF THE P
		Report for September, 1970.  November 4, 1970	25		TRUSTEE-W. R. NOBLES:  Report for December, 1970.	107-c	
		TROTTER, JAMES W.:			-TERMS-OF-SERVICE-FOR-BEER-BOARD:	107-0	
		Resolution-Rezoning from Rural			Resolution-Setting the Terms of		
			•		Service for Members of the Ham-		
<b>4.4</b>	, SAMERICA, SQUARE BLANGER IN	Addition To East Brainerd.	30		ilton County Beer Board & Pro- viding for the Appointment of		the second second second second second second second second second second second second second second second second second second second second second second second second second second second second second second second second second second second second second second second second second second second second second second second second second second second second second second second second second second second second second second second second second second second second second second second second second second second second second second second second second second second second second second second second second second second second second second second second second second second second second second second second second second second second second second second second second second second second second second second second second second second second second second second second second second second second second second second second second second second second second second second second second second second second second second second second second second second second second second second second second second second second second second second second second second second second second second second second second second second second second second second second second second second second second second second second second second second second second second second second second second second second second second second second second second second second second second second second second second second second second second second second second second second second second second second second second second second second second second second second second second second second second second second second second second second second second second second second second second second second second second second second second second second second second second second second second second second second second second second second second second second second second second second second second second second secon
		November 18, 1970 THOMAS, WILLIAM L.:			its Chairman. February 3, 1971	_107	
		Resolution-Authority to Accep	<u> </u>		THRASHER_PIKE_AT_MIDDLE_VALLEY_PIKE	}:	
		Offer of William L. Thomas to			Resolution-Rezoning from Rural		
		Purchase Lot South 25 feet of 15, Block 5, Boyce Town, as			Residential & Agricultural Dis- tricts to Local Business Dis-		
		shown in Plat Bk. , P.			trict a Tract of Land Being A		
		in the Register's Office of			Part-of Lot 1-&-Lot-2-of-the		**************************************
		Hamilton County, Tenn. in the Amount of \$200.00.	54		February 17, 1971	108	
		December 2, 1970			TRUSTEE-W. R. NOBLES:		
		TOURIST COURT REZONING (TIFTONIA):			Report for January, 1971.  March-3,-1971	120	-
		Motion-To refer RESOLUTION TO REZONE (#120-Petition of Mr.			TATE, F. MORGAN:		
		Mrs. Woodrow Long to rezone f	rom		Resolution-Rezoning from Agri-	:	
		Agricultural, Urban-Residenti	a1		cultural_District_to_Local_Bus- iness_District_a_Tract_of_Land		
	W * 200	& Local Business Districts to Tourist Court & Motel Distric			Being a Part of the Rebecca		
		(trailer_park)_a_forty_acre	<u> </u>		Hamill Wilson Tract.	125	
		tract in Tiftonia South of			March 17, 1971 TAYLOR, ALLIE:		
		Cummings Highway near Moss			Resolution-Authority to Accept		
		Avenue) back to the Zoning & Planning Commission for their			Offer-of-Allie Taylor-to-Pur-		o tra - desendante rendamentationale - consensale - conse
		action.	65		chase South 25' of Lot 3, Lot 6 & Lot 7, Block 0, Del Ray		Several Communication of the Communication of the Communication of the Communication of the Communication of the Communication of the Communication of the Communication of the Communication of the Communication of the Communication of the Communication of the Communication of the Communication of the Communication of the Communication of the Communication of the Communication of the Communication of the Communication of the Communication of the Communication of the Communication of the Communication of the Communication of the Communication of the Communication of the Communication of the Communication of the Communication of the Communication of the Communication of the Communication of the Communication of the Communication of the Communication of the Communication of the Communication of the Communication of the Communication of the Communication of the Communication of the Communication of the Communication of the Communication of the Communication of the Communication of the Communication of the Communication of the Communication of the Communication of the Communication of the Communication of the Communication of the Communication of the Communication of the Communication of the Communication of the Communication of the Communication of the Communication of the Communication of the Communication of the Communication of the Communication of the Communication of the Communication of the Communication of the Communication of the Communication of the Communication of the Communication of the Communication of the Communication of the Communication of the Communication of the Communication of the Communication of the Communication of the Communication of the Communication of the Communication of the Communication of the Communication of the Communication of the Communication of the Communication of the Communication of the Communication of the Communication of the Communication of the Communication of the Communication of the Communication of the Communication of the Communication of the Communication of the C
		December 16, 1970			Park,-as-shown-in-Plat-Bk11,		
		TENNALA LAND COMPANY, INC.  Resolution-Rezoning-from-Agri			P. 15 in the Register's Office		3
		cultural District to Urban	Ī		of Hamilton County, Tennessee in the Amount of \$278.63.	159	
		Residential District a Tract			TAX REFUND (COUNTY GENERAL FUND		
		of Land-Being-the-Len-G.		-	BUDGET AMENDED):		to the second second second second second second second second second second second second second second second second second second second second second second second second second second second second second second second second second second second second second second second second second second second second second second second second second second second second second second second second second second second second second second second second second second second second second second second second second second second second second second second second second second second second second second second second second second second second second second second second second second second second second second second second second second second second second second second second second second second second second second second second second second second second second second second second second second second second second second second second second second second second second second second second second second second second second second second second second second second second second second second second second second second second second second second second second second second second second second second second second second second second second second second second second second second second second second second second second second second second second second second second second second second second second second second second second second second second second second second second second second second second second second second second second second second second second second second second second second second second second second second second second second second second second second second second second second second second second second second second second second second second second second second second second second second second second second second second second second second second second second second second second second second second second second second second second second second se
		Robinson Tract & a Part of the Perry Robinson Tract.	78	<b></b>	Resolution-To Amend the County General Fund Budget by Adding		
		TENNESSEE-TITLE-CO.:			the-Following:-Miscellaneous-	10 1 1 1 1 1 1 1 1 1 1 1 1 1 1 1 1 1 1	
		Resolution-Rezoning from Agri	<u> </u>		Appropriation in the Amount of	l li	
	- Anna marketana - arresta	cultural District to Urban			\$124.00, Tax Refund. April 21, 1971	161	And the state of the state of the state of the state of the state of the state of the state of the state of the state of the state of the state of the state of the state of the state of the state of the state of the state of the state of the state of the state of the state of the state of the state of the state of the state of the state of the state of the state of the state of the state of the state of the state of the state of the state of the state of the state of the state of the state of the state of the state of the state of the state of the state of the state of the state of the state of the state of the state of the state of the state of the state of the state of the state of the state of the state of the state of the state of the state of the state of the state of the state of the state of the state of the state of the state of the state of the state of the state of the state of the state of the state of the state of the state of the state of the state of the state of the state of the state of the state of the state of the state of the state of the state of the state of the state of the state of the state of the state of the state of the state of the state of the state of the state of the state of the state of the state of the state of the state of the state of the state of the state of the state of the state of the state of the state of the state of the state of the state of the state of the state of the state of the state of the state of the state of the state of the state of the state of the state of the state of the state of the state of the state of the state of the state of the state of the state of the state of the state of the state of the state of the state of the state of the state of the state of the state of the state of the state of the state of the state of the state of the state of the state of the state of the state of the state of the state of the state of the state of the state of the state of the state of the state of the state of the state of the state of the state of the state of t
		Land Being a Portion of the	<b>ΡΙ</b>		TRUSTEE-W. R. NOBLES:		
		S.R. & T. B. Shoemate Tract.	79-		Report for March, 1971.	-201	C Marie Amarika (Marie and Amarika Marie Marie Andrea Andrea Andrea Andrea Andrea Andrea Andrea Andrea Andrea
		TAX_EXEMPTION_(WILLIS_ALLEN):			May 5, 1971 TRANSFER OF UNENCUMBERED BALANCES:		
	·	Resolution-Authority to Grant Twenty-five Thousand Dollars	1	<b></b>	Resolution-Authorize Transfer		(1887) - 1887) AND SECTION OF THE SECTION OF THE SECTION OF THE SECTION OF THE SECTION OF THE SECTION OF THE SECTION OF THE SECTION OF THE SECTION OF THE SECTION OF THE SECTION OF THE SECTION OF THE SECTION OF THE SECTION OF THE SECTION OF THE SECTION OF THE SECTION OF THE SECTION OF THE SECTION OF THE SECTION OF THE SECTION OF THE SECTION OF THE SECTION OF THE SECTION OF THE SECTION OF THE SECTION OF THE SECTION OF THE SECTION OF THE SECTION OF THE SECTION OF THE SECTION OF THE SECTION OF THE SECTION OF THE SECTION OF THE SECTION OF THE SECTION OF THE SECTION OF THE SECTION OF THE SECTION OF THE SECTION OF THE SECTION OF THE SECTION OF THE SECTION OF THE SECTION OF THE SECTION OF THE SECTION OF THE SECTION OF THE SECTION OF THE SECTION OF THE SECTION OF THE SECTION OF THE SECTION OF THE SECTION OF THE SECTION OF THE SECTION OF THE SECTION OF THE SECTION OF THE SECTION OF THE SECTION OF THE SECTION OF THE SECTION OF THE SECTION OF THE SECTION OF THE SECTION OF THE SECTION OF THE SECTION OF THE SECTION OF THE SECTION OF THE SECTION OF THE SECTION OF THE SECTION OF THE SECTION OF THE SECTION OF THE SECTION OF THE SECTION OF THE SECTION OF THE SECTION OF THE SECTION OF THE SECTION OF THE SECTION OF THE SECTION OF THE SECTION OF THE SECTION OF THE SECTION OF THE SECTION OF THE SECTION OF THE SECTION OF THE SECTION OF THE SECTION OF THE SECTION OF THE SECTION OF THE SECTION OF THE SECTION OF THE SECTION OF THE SECTION OF THE SECTION OF THE SECTION OF THE SECTION OF THE SECTION OF THE SECTION OF THE SECTION OF THE SECTION OF THE SECTION OF THE SECTION OF THE SECTION OF THE SECTION OF THE SECTION OF THE SECTION OF THE SECTION OF THE SECTION OF THE SECTION OF THE SECTION OF THE SECTION OF THE SECTION OF THE SECTION OF THE SECTION OF THE SECTION OF THE SECTION OF THE SECTION OF THE SECTION OF THE SECTION OF THE SECTION OF THE SECTION OF THE SECTION OF THE SECTION OF THE SECTION OF THE SECTION OF THE SECTION OF THE SECTION OF THE SECTION OF THE SECTION OF THE SECTION OF THE SECTION OF THE SECTION OF THE SECTION OF THE SE
		(\$25,000.00) Maximum Exemptio			of Unencumbered Balances.	213	
		From Taxes on the Property			TRUSTEE-W. R. NOBLES:		College of the rest of the college of the college of the college of the college of the college of the college of the college of the college of the college of the college of the college of the college of the college of the college of the college of the college of the college of the college of the college of the college of the college of the college of the college of the college of the college of the college of the college of the college of the college of the college of the college of the college of the college of the college of the college of the college of the college of the college of the college of the college of the college of the college of the college of the college of the college of the college of the college of the college of the college of the college of the college of the college of the college of the college of the college of the college of the college of the college of the college of the college of the college of the college of the college of the college of the college of the college of the college of the college of the college of the college of the college of the college of the college of the college of the college of the college of the college of the college of the college of the college of the college of the college of the college of the college of the college of the college of the college of the college of the college of the college of the college of the college of the college of the college of the college of the college of the college of the college of the college of the college of the college of the college of the college of the college of the college of the college of the college of the college of the college of the college of the college of the college of the college of the college of the college of the college of the college of the college of the college of the college of the college of the college of the college of the college of the college of the college of the college of the college of the college of the college of the college of the college of the college of the college of the college o
	·	of-Willis-Allen-in-Accordance	1	,	Report for April, 1971.	225	
		with Tenn. Code Annotated 67- 509 with Amendments Adding		<u> </u>			CARLOTTERING. MEATURE AND ADMINISTRATION OF THE PARTY OF THE PARTY OF THE PARTY OF THE PARTY OF THE PARTY OF THE PARTY OF THE PARTY OF THE PARTY OF THE PARTY OF THE PARTY OF THE PARTY OF THE PARTY OF THE PARTY OF THE PARTY OF THE PARTY OF THE PARTY OF THE PARTY OF THE PARTY OF THE PARTY OF THE PARTY OF THE PARTY OF THE PARTY OF THE PARTY OF THE PARTY OF THE PARTY OF THE PARTY OF THE PARTY OF THE PARTY OF THE PARTY OF THE PARTY OF THE PARTY OF THE PARTY OF THE PARTY OF THE PARTY OF THE PARTY OF THE PARTY OF THE PARTY OF THE PARTY OF THE PARTY OF THE PARTY OF THE PARTY OF THE PARTY OF THE PARTY OF THE PARTY OF THE PARTY OF THE PARTY OF THE PARTY OF THE PARTY OF THE PARTY OF THE PARTY OF THE PARTY OF THE PARTY OF THE PARTY OF THE PARTY OF THE PARTY OF THE PARTY OF THE PARTY OF THE PARTY OF THE PARTY OF THE PARTY OF THE PARTY OF THE PARTY OF THE PARTY OF THE PARTY OF THE PARTY OF THE PARTY OF THE PARTY OF THE PARTY OF THE PARTY OF THE PARTY OF THE PARTY OF THE PARTY OF THE PARTY OF THE PARTY OF THE PARTY OF THE PARTY OF THE PARTY OF THE PARTY OF THE PARTY OF THE PARTY OF THE PARTY OF THE PARTY OF THE PARTY OF THE PARTY OF THE PARTY OF THE PARTY OF THE PARTY OF THE PARTY OF THE PARTY OF THE PARTY OF THE PARTY OF THE PARTY OF THE PARTY OF THE PARTY OF THE PARTY OF THE PARTY OF THE PARTY OF THE PARTY OF THE PARTY OF THE PARTY OF THE PARTY OF THE PARTY OF THE PARTY OF THE PARTY OF THE PARTY OF THE PARTY OF THE PARTY OF THE PARTY OF THE PARTY OF THE PARTY OF THE PARTY OF THE PARTY OF THE PARTY OF THE PARTY OF THE PARTY OF THE PARTY OF THE PARTY OF THE PARTY OF THE PARTY OF THE PARTY OF THE PARTY OF THE PARTY OF THE PARTY OF THE PARTY OF THE PARTY OF THE PARTY OF THE PARTY OF THE PARTY OF THE PARTY OF THE PARTY OF THE PARTY OF THE PARTY OF THE PARTY OF THE PARTY OF THE PARTY OF THE PARTY OF THE PARTY OF THE PARTY OF THE PARTY OF THE PARTY OF THE PARTY OF THE PARTY OF THE PARTY OF THE PARTY OF THE PARTY OF THE PARTY OF THE PARTY OF THE PARTY OF THE PARTY OF THE PARTY OF THE PARTY OF THE PARTY OF THE PARTY OF THE PARTY OF
		509 with Amendments Adding Exemptions to Disabled	84				0
		Veterans.					V

				·	·		
		May 19, 1971			August 4, 1971 (Con't.)		
	···-	NOBLES, W. R TRUSTEE:		 	THURMANS SUBDIVISION:		
	<u> </u>	Report-for-April,-1971.	-225		Resolution-Authority_to_Accept_		
		June 2, 1971 TRUSTEE FOR BORK MEMORIAL HOSPITAL:			Offer of Charles W. Brandon to Purchase Lots 10 & 11, Thurmans		
·		Motion-that Mr. Harry White be			Subdivision, Ward 18, Reeves		<b>  </b>
		appointed to the Board of Truste of Bork Memorial Hospital for a	es 🤄		Tax #182-4-5 & #182-4-6, as  Shown-in-Plat-Bk3,-P29,		
		term of four (4) years.	238		in the Register's Office of		
		June 16, 1971 -TAX-ON-BUSINESS-ACTIVITIES:			Hamilton County, Tenn., in the Amount of \$110.00.	_304_	
		Resolution-Resolution for Levy-			TRUSTEE-W. R. NOBLES:	309-A	
		ing of Local Business Activities	_249		Report for June, 1971  Report for November, 1970	309-A	11
		TRUSTEE-W. R. NOBLES:			Report for February, 1971 August 30,1971	309-E	4
AND THE PROPERTY OF THE PARTY O	:	Report for May, 1971.	257		TENNESSEE VALLEY AUTHORITY:		
		TAX RATE FOR 1971-72-STATEMENT FROM			Resolution-Adopting Agreement with Tenn. Valley Authority Re-		
		JUDGE FROST:			lating to Highway Adjustments		1
		Statement by Chester L. Frost, County Judge, with Reference to			In, Around, and Near-the-Sequoy Nuclear Plant.	ah 313	
	······································	the 1971-72 Tax Rate for			Sept. 15, 1971 (2:00 P.M.)	313	
		Hamilton County.  July 7, 1971	272		TAX_LOT_TRANSFERRED_TO_CITY_OFCHATTANOOGA:		
		TITLE-GUARANTY-&-TRUST-COMPANY:			Resolution-Authorizing the Co.		-
Securitive of Aprilia car democrate official contractions		Resolution-Rezoning from Rural Residential District to Local E	us-		Judge to Execute Quit Claim  Deed to the City of Chattanooga		
		iness District a Tract of Land			Transferring-the-County's-In-		
	· <del></del>	Located in the k6800 Block of Shallowford-Road, Being-the NE	, 5 <del></del> 2-		terest in a Tax Lot Located at Dodson Avenue & Wilson Street.	378	
		Intersection of Shallowford	276		TEAM EVALUATION CENTER:	3,0	<b>.</b>
		Road & Wickory Valley Road. TINDELL, CHARLES E. & MILTON V.: Resolution - Rezoning from Agri-	276		Resolution-Authorizing Payment of the Appropriation Heretofore	ŀ	
		cultural District to Urban		: * * * * * * * * * * * * * * * * * * *	Made to the Team Evaluation	Ĭ	
		Residential District a Tractof-Land-Located-in-the-4600-&-			Center, Inc., for the Fiscal Year-1971-72, to the Department		ļ
		4700 Blocks of Donlyn Lane.	276		of Public Welfare, State of		
		THE STONE MAN:  Resolution-Accepting Bids of			Tennessee, in Order to Match		
Dec cases asserting and control of the control of the control of the control of the control of the control of the control of the control of the control of the control of the control of the control of the control of the control of the control of the control of the control of the control of the control of the control of the control of the control of the control of the control of the control of the control of the control of the control of the control of the control of the control of the control of the control of the control of the control of the control of the control of the control of the control of the control of the control of the control of the control of the control of the control of the control of the control of the control of the control of the control of the control of the control of the control of the control of the control of the control of the control of the control of the control of the control of the control of the control of the control of the control of the control of the control of the control of the control of the control of the control of the control of the control of the control of the control of the control of the control of the control of the control of the control of the control of the control of the control of the control of the control of the control of the control of the control of the control of the control of the control of the control of the control of the control of the control of the control of the control of the control of the control of the control of the control of the control of the control of the control of the control of the control of the control of the control of the control of the control of the control of the control of the control of the control of the control of the control of the control of the control of the control of the control of the control of the control of the control of the control of the control of the control of the control of the control of the control of the control of the control of the control of the control of the control of the control of the control of t		Vulcan Materials Company, Mid-			for Evaluation and Diagnostic	<b>-</b>	
	· <del></del>	State Materials Col, Inc. & The Stone Man, Inc. for a Six			Services.	380	
		Months Supply of Road Material	s		TAYLOR, LOUISE_D. & JAMES_R.DENHAM & RAYMOND DENHAM:		-
	Calmana and an area and an area and an area and an area and an area and an area and an area and an area and an	For-the Hamilton County-Highway Department.	y 280		Resolution-Authority to Accept		
		July 21, 1971			Offer of Louise D. Taylor & James R. Denham & Charles Ray-		
		TUNNEL BLVD. & GARNER ROAD DRAINAG	E		mond Denham to Purchase 92-x Irregular Lot, Evans, Tract 11	383	
:		Referred-to-the-County-Manager		·- <del></del>	Harrison Pike, Reeves Tax #322	<b>3</b>	-
		& County Engineer for study, and to report nack to the Council			11-21 in the Amount of \$1,250.0 TRUSTEE-W. R. NOBLES:	30.	
	·	regarding same.	283		Report-for-July, 1971.	_387. 389	II .
		TRUAN DRIVE:	2 2		Report for August, 1971	369	
	·	Resolution-To Declare Grubb Rd. Lori-Lane, & Truan-Drive-Dis-	•				
	: <del>::::::::::::::::::::::::::::::::::::</del>	trict Roads.	284	-		3	
	· ••••••	TIMES & DATES OF COUNCIL MEETINGS:  Resolution-Establishing-Regular	r				
		Meeting Dates & Times of County	1			. ×	
Name to the second of the second of the second of the second of the second of the second of the second of the second of the second of the second of the second of the second of the second of the second of the second of the second of the second of the second of the second of the second of the second of the second of the second of the second of the second of the second of the second of the second of the second of the second of the second of the second of the second of the second of the second of the second of the second of the second of the second of the second of the second of the second of the second of the second of the second of the second of the second of the second of the second of the second of the second of the second of the second of the second of the second of the second of the second of the second of the second of the second of the second of the second of the second of the second of the second of the second of the second of the second of the second of the second of the second of the second of the second of the second of the second of the second of the second of the second of the second of the second of the second of the second of the second of the second of the second of the second of the second of the second of the second of the second of the second of the second of the second of the second of the second of the second of the second of the second of the second of the second of the second of the second of the second of the second of the second of the second of the second of the second of the second of the second of the second of the second of the second of the second of the second of the second of the second of the second of the second of the second of the second of the second of the second of the second of the second of the second of the second of the second of the second of the second of the second of the second of the second of the second of the second of the second of the second of the second of the second of the second of the second of the second of the second of the second of the second of the seco	To a many specific and in the specific and in the specific and in the specific and in the specific and in the specific and in the specific and in the specific and in the specific and in the specific and in the specific and in the specific and in the specific and in the specific and in the specific and in the specific and in the specific and in the specific and in the specific and in the specific and in the specific and in the specific and in the specific and in the specific and in the specific and in the specific and in the specific and in the specific and in the specific and in the specific and in the specific and in the specific and in the specific and in the specific and in the specific and in the specific and in the specific and in the specific and in the specific and in the specific and in the specific and in the specific and in the specific and in the specific and in the specific and in the specific and in the specific and in the specific and in the specific and in the specific and in the specific and in the specific and in the specific and in the specific and in the specific and in the specific and in the specific and in the specific and in the specific and in the specific and in the specific and in the specific and in the specific and in the specific and in the specific and in the specific and in the specific and in the specific and in the specific and in the specific and in the specific and in the specific and in the specific and in the specific and in the specific and in the specific and in the specific and in the specific and in the specific and in the specific and in the specific and in the specific and in the specific and in the specific and in the specific and in the specific and in the specific and in the specific and in the specific and in the specific and in the specific and in the specific and in the specific and in the specific and in the specific and in the specific and in the specific and in the specific and in the specific and in the specific and in the specific and in the specific and in	Council, & Meeting Dates & Times of Executive Sessions of	and the second second second second second second second second second second second second second second second second second second second second second second second second second second second second second second second second second second second second second second second second second second second second second second second second second second second second second second second second second second second second second second second second second second second second second second second second second second second second second second second second second second second second second second second second second second second second second second second second second second second second second second second second second second second second second second second second second second second second second second second second second second second second second second second second second second second second second second second second second second second second second second second second second second second second second second second second second second second second second second second second second second second second second second second second second second second second second second second second second second second second second second second second second second second second second second second second second second second second second second second second second second second second second second second second second second second second second second second second second second second second second second second second second second second second second second second second second second second second second second second second second second second second second second second second second second second second second second second second second second second second second second second second second second second second second second second second second second second second second second second second second second second second second second second second second second second s	, tangs - ng-sampatan - Assampan			
		Counneil, and Recognizing				1047	
		County Manager's Duty to Re- quire Presence of County				74: 31	
		Employees at Executive Sessions of County Council.	I.				
		August 4, 1971	-287				
		THOMPSON, CLYDE W. & PEARL:					
	-	Resolution-Authority-to-Accept Offer of Clyde W. Thompson &	i	Statement pattern growings, i			
~		wife, Pearl Thompson to Purchas Lots 32, 33, 34, Olmsteads Sub.	е	:		3	
·		of Mindel Park, Ward 11, B1, 2,					-
		Reeves Tax-#117-9-20, 21-19, as shown in Plat Bk. 6, P. 7, in					
		the Register's Office of Hamil-	<u> </u>				-
	<del> </del>	ton_County,_Tennin the-amount of \$812.85.				<u> </u>	-
		-TAYLOR, NATHAN E. & CAROLYN DIANE:	297				-
		Resolution-Authority to Accept Offer of Nathan E. Taylor &				·	
		wife, Carolyn-Diane Taylor to-				<del> </del>	•======================================
	<u> </u>	Purchase Lot 180, Ward 13, Ceda Hills Montague Subdivision,	<u> </u>		· · · · · · · · · · · · · · · · · · ·	<b></b>	
.4.							
		Register's Office of Hamilton County, Tenn. in the amount of					0/
-		\$351.00.	298_				1.
			1 .	II		1	

				#	· ,		
							J
							·
		' May 5, 1971					
···		UNENCUMBERED BALANCES TRANSFERRED: Resolution-Authorize Transfer					·
		of Unencumbered Balances.	213				
		<u> </u>			: 	: <del></del>	
***							
неф. спаниции	· , ———————————————————————————————————				: A	-1	
	Parties at annual publication.					/ <del></del> /	
	•	,	· <del></del>		\$ 100 mark	-	
*******			··········		•	·	
•						4	
			***************************************				
			<del></del>				
			· · · · · · · · · · · · · · · · · · ·				
					•		
						-	
		·			· · · · · · · · · · · · · · · · · · ·		
			*: ==== >:=:=			-	
nderdande mes							
			<del> </del>				
A -driprophyrote							
					·	,	
				 	,		
	-		·				
<del>21 44 1</del> -				`	<del></del>		
			<del></del>				
	.3. 3						
	72-01						
		**************************************					
	7-				, and the same of the same of the same of the same of the same of the same of the same of the same of the same of the same of the same of the same of the same of the same of the same of the same of the same of the same of the same of the same of the same of the same of the same of the same of the same of the same of the same of the same of the same of the same of the same of the same of the same of the same of the same of the same of the same of the same of the same of the same of the same of the same of the same of the same of the same of the same of the same of the same of the same of the same of the same of the same of the same of the same of the same of the same of the same of the same of the same of the same of the same of the same of the same of the same of the same of the same of the same of the same of the same of the same of the same of the same of the same of the same of the same of the same of the same of the same of the same of the same of the same of the same of the same of the same of the same of the same of the same of the same of the same of the same of the same of the same of the same of the same of the same of the same of the same of the same of the same of the same of the same of the same of the same of the same of the same of the same of the same of the same of the same of the same of the same of the same of the same of the same of the same of the same of the same of the same of the same of the same of the same of the same of the same of the same of the same of the same of the same of the same of the same of the same of the same of the same of the same of the same of the same of the same of the same of the same of the same of the same of the same of the same of the same of the same of the same of the same of the same of the same of the same of the same of the same of the same of the same of the same of the same of the same of the same of the same of the same of the same of the same of the same of the same of the same of the same of the same of the same of the same of the same of the same of		
					· · ·		
			• •				
<b>7</b>		***************************************					
, <b>na</b>					· · ·		
				, 	• .		
:							
· ** *******							-
**************************************	ا — — ادا						
					* t		^?r
, , , , ,							

	October 7, 1970	,	May 5, 1971		
	VETERANS TAX EXEMPTION:		VOTING PRECINCT CHANGES (CHATTANOOGA	):	
	Resolution-Authority to Grant Ten Thousand Dollars (\$10,000.00)		Resolution-To Change the Exist- ing Boundaries of the Fourteenth		
	Maximum-Exemption-from-Taxes		Ward-within-the-City-of-Chatta		
	on the Property of James M.  Moore in Accordance with Tenn.		nooga: to authorize the Hamilton County Election Commission to		
	Code_Annotated 67=509_with	·	make_said_Changes_upon_the	,	·
	Amendments Adding Exemptions		Official Map Heretofore Adopted		
	to Disabled Veterans, and to Void Resolution Dated April 2,		and to Designate the said Bounda Changes by Map & to Record said	гу	
	1969.		Map with the County Court Clerk.	215	
	VAN DEMANS SUBDIVISION:		VOTING-PRECINCT-CHANGES-(EAST-RIDGE) Resolution-To Change the Existin	•	E-1444
	Resolution-Authority to Accept		Boundaries of the Voting Precinc	-	
	Offer_of_H. Dean Gross, Charles		within_the City_of_East_Ridge & _		
	A. Lee, Charles L. Alsobrook and Danny J. Rowland to Purchase		to Increase the Number of Voting  Precincts from Three (3) to Five	1	
)	Lot 12, Block 40, Ward 12, Van		(5); to Authorize the Hamilton		
	Demans Subdivision, Reeves Tax #9-1-30, as-shown-in-Plat-Book		County Election Commission to make-said-Changes-upon-the-Offic	i1	
	2, Page 18, in the Register's		Map Heretofore Adopted & to Desi		
	Office of Hamilton County,		nate the Said Boundary Changes		
	Tennessee in the Amount of 70		by Map & to Record Said Map with the County Court Clerk.	215	
	December 16, 1970		VARNER, ROBERT & ELIZABETH H.:		
	VULCAN MATERIALS COMPANY & MID-STATE MATERIALS COMPANY, INC.:		Resolution-Rezoning from Agri-		
	Resolution-Accepting-Bids-of		cultural District to Rural	<b></b>	
	Vulcan Materials Company & Mid- State Materials Company, Inc.		Residential District a Tractof-Land-Located-in-the-6300-Bl.	<b></b>	
Production of the Production of the Production of the Production of the Production of the Production of the Production of the Production of the Production of the Production of the Production of the Production of the Production of the Production of the Production of the Production of the Production of the Production of the Production of the Production of the Production of the Production of the Production of the Production of the Production of the Production of the Production of the Production of the Production of the Production of the Production of the Production of the Production of the Production of the Production of the Production of the Production of the Production of the Production of the Production of the Production of the Production of the Production of the Production of the Production of the Production of the Production of the Production of the Production of the Production of the Production of the Production of the Production of the Production of the Production of the Production of the Production of the Production of the Production of the Production of the Production of the Production of the Production of the Production of the Production of the Production of the Production of the Production of the Production of the Production of the Production of the Production of the Production of the Production of the Production of the Production of the Production of the Production of the Production of the Production of the Production of the Production of the Production of the Production of the Production of the Production of the Production of the Production of the Production of the Production of the Production of the Production of the Production of the Production of the Production of the Production of the Production of the Production of the Production of the Production of the Production of the Production of the Production of the Production of the Production of the Production of the Production of the Production of the Production of the Production of the Production of the Production of the Production of the Production o	for a Six Months Supply of		of Dayton Pike or U.S. 27, Be-		
	Road Materials for the Hamilton		tween Dayton Pike & Highway 153 Adjoining the Grace Nazarene		
	VENTRESS, WILLIAM L. & DOROTHY Y.:	***	Church.	245	A STATE OF THE STATE OF THE STATE OF THE STATE OF THE STATE OF THE STATE OF THE STATE OF THE STATE OF THE STATE OF THE STATE OF THE STATE OF THE STATE OF THE STATE OF THE STATE OF THE STATE OF THE STATE OF THE STATE OF T
	Resolution-Authority to Accept		-VANN, NEIL-and/or-JIMcGhee: Motion-To delay any action on	<u></u>	
	Offer of-William-LVentress &		Petition #60 (Neil Vann and/or		
	Dorothy Y. Ventress, Widow, to Purchase Lot 2, T. P. Davis		JIMcGhee)_until_the_mext		
	Subdivision, Reeves Tax. #181-13-9,		meeting, which will be July 7,	247	
	Ward 18, as shown in Plat Bk. 5, P. 56, in the Register's Office	<del></del>	July 7, 1971		
	of Hamilton County, Tennessee in		VANN, NEAL:		,
	the Amount of \$150.00. 86		residential to Local Business		
	- VAN-DEMAN'S-SUBDIVISION:		District a Tract of Land Locat-	1	
	Offer of George Stanley Woods &		Pike, Being on the East Side of Hixson Pike, Being on the East Side of Hixson Pike Across the Street from Yardumain-Hardware Store.	 F	
	Lot 17, Bl. 40, Ward 12, Van		rom Yardumain Hardware Store.	274	
	Demans-Subdivision-Reeves-Tax-		VULCAN MATERIALS COMPANY:		
	#9-1-25, as shown in Plat Bk.		Resolution-Accepting Bids of Vulcan-Materials Company, Mid-		
	2, P. 18, in the Register's Office of Hamilton County, 86		State Materials Co., Inc. & The		
	Tenn. in the Amount of \$100.00.  VAN DEMAN'S SUBDIVISION:		Stone Man, Inc. for a Six MonthsSupply-of-Road-Materials-for-the		
	Resolution-Authority to Accept		Hamilton County Highway Dept	280	
	Norma J. Woods to Purchase Lot		-VOTING-MACHINES-USE-BY-KNOX-COUNTY:		
4.4.1	18, B1. 40, Ward 12, Van Demans	<b></b> ,	Statement by Judge Frost Re: Use of 50 Voting Machines by		
	Subdivision, Reeves Tax #9-1-24,		Knox_County_for_their_City	<u> </u>	
	as shown in Plat Bk. 2, P. 18, in the Register's Office of		Elections on Nov. 4 & 18, 1971.  August 4, 1971	282	
	Hamilton County, Tenn. in the	3 <b></b>	VAUGHN, JUANITA Z.:		
	Amount of \$100.00. 87		Resolution-Authority to Accept		
	Resolution-To Declare Echo		Purchase Lots 4 & 5, Bl. 5,		
	Glen Drive, Juliana Lane &	***************************************	Lookout Mountain Land Co. Addi-		
	Valerie-Lane-District Roads156 - VETERANS' TAX EXEMPTION (MARION C. YOUNG)		tion #2, as shown in Plat Bk. 3, Page 32 in the Register's Office		
	Resolution-Authority to Grant	•	of Hamilton Co., Tenn. Reeves		
	Twenty-fave Thousand Dollars		No. 504-27-14 & 15 in the Amount of \$150.00.	297	
	(\$25,000.00) Maximum Exemption from Taxes on the Property of		September 1, 1971		
11	Marion C. Young in Accordance		VICE-CHAIRMAN OF COUNCIL-NEWELL:	ļ	
	with Tennessee Code Annotated 180		Motion-That Councilman Newell  be-elected-to-serve-as-Vice-		
7	Exemptions to Disabled Veterans.		Chairman of the County Council		
	April 21, 1971		for the term of one (1) year, effective_September 1, 1971	_330	
	VARNER, ROBERT:  Resolution-Closure & Abandon-		· · · · · · · · · · · · · · · · · · ·		
	ment of the following unopened				
·	and-unnamed-streets-being-in-			· · · · · · · · · · · · · · · · · · ·	
	the Grubb Subdivision: 182				
				0	
		-			.\
: 6			2		~~~~
`. <del></del> -					Acceptable of the designation of the second of the second of the second of the second of the second of the second of the second of the second of the second of the second of the second of the second of the second of the second of the second of the second of the second of the second of the second of the second of the second of the second of the second of the second of the second of the second of the second of the second of the second of the second of the second of the second of the second of the second of the second of the second of the second of the second of the second of the second of the second of the second of the second of the second of the second of the second of the second of the second of the second of the second of the second of the second of the second of the second of the second of the second of the second of the second of the second of the second of the second of the second of the second of the second of the second of the second of the second of the second of the second of the second of the second of the second of the second of the second of the second of the second of the second of the second of the second of the second of the second of the second of the second of the second of the second of the second of the second of the second of the second of the second of the second of the second of the second of the second of the second of the second of the second of the second of the second of the second of the second of the second of the second of the second of the second of the second of the second of the second of the second of the second of the second of the second of the second of the second of the second of the second of the second of the second of the second of the second of the second of the second of the second of the second of the second of the second of the second of the second of the second of the second of the second of the second of the second of the second of the second of the second of the second of the second of the second of the second of the second of the second of the second of the second

			,				) iv
					,		4
		October 7, 1970			January 20, 1971		
	`	WHITMAN, LLOYD E. & CLARA EDITH:			WILLINGHAM, W. B. & OTHERS:		
		Resolution-Authority to Accept Offer of Lloyd E. Whitman &	· · · · · · · · · · · · · · · · · · ·		Resolution-Rezoning from Rural Residential District to Local		
		wife, Clara-Edith-Whitman-to-Purchase Lot 739, Bl. 52,			Business-District-a-Tract-Ad-	т	
		Ward 13, M. R. Land Co., E.			joining the Signal Terrace Sub- division.	103	
	or fellocope America	Lake, Reeves Tax #152 = 8 = 20, as shown in Plat Bk. 2, P. 25,			February 3, 1971 WHALEN, RAYMOND K., JR. & DR. SAMUEI	GTLL	
		in the Reigster's Office of	*(		Resolution-Rezoning from Agri-		
	·	Hamilton County, Tenn. in the Amount of \$400.00.	15		cultural District to Rural Resi- dential District the Following		
		WATER HEATING SYSTEM FOR E. RIDGE	*C ***********************************		Tracts-pf-land-being-A-Paet-of- the Former Same E. Keese Tract		Section of the Company of the Company of the Company of the Company of the Company of the Company of the Company of the Company of the Company of the Company of the Company of the Company of the Company of the Company of the Company of the Company of the Company of the Company of the Company of the Company of the Company of the Company of the Company of the Company of the Company of the Company of the Company of the Company of the Company of the Company of the Company of the Company of the Company of the Company of the Company of the Company of the Company of the Company of the Company of the Company of the Company of the Company of the Company of the Company of the Company of the Company of the Company of the Company of the Company of the Company of the Company of the Company of the Company of the Company of the Company of the Company of the Company of the Company of the Company of the Company of the Company of the Company of the Company of the Company of the Company of the Company of the Company of the Company of the Company of the Company of the Company of the Company of the Company of the Company of the Company of the Company of the Company of the Company of the Company of the Company of the Company of the Company of the Company of the Company of the Company of the Company of the Company of the Company of the Company of the Company of the Company of the Company of the Company of the Company of the Company of the Company of the Company of the Company of the Company of the Company of the Company of the Company of the Company of the Company of the Company of the Company of the Company of the Company of the Company of the Company of the Company of the Company of the Company of the Company of the Company of the Company of the Company of the Company of the Company of the Company of the Company of the Company of the Company of the Company of the Company of the Company of the Company of the Company of the Company of the Company of the Company of the Company of the Company of the Company of the Company of the Compan
		SCHOOL:	κ		& Located at the Intersection	·	CATALOGUE AND AND AND AND AND AND AND AND AND AND
	X	Resolution-Accepting Bid of Hajoca Corporation for One (1)		·	of Dallas Hollow Road & Smith Morgan Road.	109	
		Mo. CF-470-ThLochinvar, For	<del>-</del>	<del>**********</del> *	WINGATE LANE:		
		the E. Ridge Elementary School			Resolution-To Declare Highcrest		
		in the Amount of \$1567.00. November 4, 1970	<del>29</del>		Drive, Highcrest_Court_and_Win- gate_Lane_District_Roads.	117	-
		WHITNER, EMMA GARNER:			WHITE OAK HIGHWAY DEPT.:		
		Resolution-To-Amend-the-General County Fund Budget by Adding:			Motion-To employ Mr. Ernest  Barker as Assistant Supt. of		
		Miscellaneous Appropriation \$80.75	34_		the White Oak Highway Dept, and		
-		WILSON, RALPH D. & ELLA:			that Mr. <u>Hoyt Branham</u> be made Shop Foreman.	118	
					March 3, 1971 WILSON, REBECCA HAMILL (TRACT):		·
		Ella Wilson to Purchase Lot  151, 152, White City, Ward 13,	·		Resolution-Rezoning from agri- cultural-District-to Local-Bus-		A THE STATE OF THE STATE OF THE STATE OF THE STATE OF THE STATE OF THE STATE OF THE STATE OF THE STATE OF THE STATE OF THE STATE OF THE STATE OF THE STATE OF THE STATE OF THE STATE OF THE STATE OF THE STATE OF THE STATE OF THE STATE OF THE STATE OF THE STATE OF THE STATE OF THE STATE OF THE STATE OF THE STATE OF THE STATE OF THE STATE OF THE STATE OF THE STATE OF THE STATE OF THE STATE OF THE STATE OF THE STATE OF THE STATE OF THE STATE OF THE STATE OF THE STATE OF THE STATE OF THE STATE OF THE STATE OF THE STATE OF THE STATE OF THE STATE OF THE STATE OF THE STATE OF THE STATE OF THE STATE OF THE STATE OF THE STATE OF THE STATE OF THE STATE OF THE STATE OF THE STATE OF THE STATE OF THE STATE OF THE STATE OF THE STATE OF THE STATE OF THE STATE OF THE STATE OF THE STATE OF THE STATE OF THE STATE OF THE STATE OF THE STATE OF THE STATE OF THE STATE OF THE STATE OF THE STATE OF THE STATE OF THE STATE OF THE STATE OF THE STATE OF THE STATE OF THE STATE OF THE STATE OF THE STATE OF THE STATE OF THE STATE OF THE STATE OF THE STATE OF THE STATE OF THE STATE OF THE STATE OF THE STATE OF THE STATE OF THE STATE OF THE STATE OF THE STATE OF THE STATE OF THE STATE OF THE STATE OF THE STATE OF THE STATE OF THE STATE OF THE STATE OF THE STATE OF THE STATE OF THE STATE OF THE STATE OF THE STATE OF THE STATE OF THE STATE OF THE STATE OF THE STATE OF THE STATE OF THE STATE OF THE STATE OF THE STATE OF THE STATE OF THE STATE OF THE STATE OF THE STATE OF THE STATE OF THE STATE OF THE STATE OF THE STATE OF THE STATE OF THE STATE OF THE STATE OF THE STATE OF THE STATE OF THE STATE OF THE STATE OF THE STATE OF THE STATE OF THE STATE OF THE STATE OF THE STATE OF THE STATE OF THE STATE OF THE STATE OF THE STATE OF THE STATE OF THE STATE OF THE STATE OF THE STATE OF THE STATE OF THE STATE OF THE STATE OF THE STATE OF THE STATE OF THE STATE OF THE STATE OF THE STATE OF THE STATE OF THE STATE OF THE STATE OF THE STATE OF THE STATE OF THE STATE OF THE STATE OF THE STATE OF THE STATE OF THE STATE OF THE STATE OF THE STATE OF THE STATE OF THE
	-	as Shown in Plat Bk. 6, P. 56,	Paraman Adaman - <del>Managarana</del> an (		iness District a Tract of Land	· ••• ••• •• •• •• •• •• •• •• •• •• ••	
		in the Register's Office of Hamilton County, Tenn. in the	· ••••••••••••••••••••••••••••••••••••		Being a Part of the Rebecca  Hamill Wilson Tract. This Trac	+	
		Amount of \$200.00.  November-18, 1970	36		is located at the NE Intersecti	on	
		WAYNE'S SUBDIVISION:			of Highway 153 & Winding Lane. WILLIAMS, JAS. B. & ALICE R.:	-125-	
		Resolution-Authority to Accept Offer of Willie A. Mitchell &			Resolution-Authroity to AcceptOffer of Jas. B. Williams &		
		wife, Sheraline Mitchell to Purchase Lots 9, 10, 11, 12 &			wife, Alice R. Williams, & Jas.		
		13, Wayne's Sub. of Hamilton's			H. Dill, Sr., & wife, Betty M. Dill, to Purchase Lot 28,		
		Sub (Griffiths) of Glass Farm, as-shown-in-Plat-Bk3,-P9,-	. Nete estabalistificação de la coloque acompaño e se		Spears Addition, Ward 17, Reeve Tax-#22-3-6, as-shown-in-Plat-	s	
		in the Register's Office of	-		Bk. 1, P. 27, in the Register's		
		Hamilton County, Tenn. in the Amount of \$327.49.	_53		Office of Hamilton County, Tenn. in the Amount of \$150.00.	129	
		WHITLEY, CHARLES & REITA M.:	14 <del>-11-11-11-11-11-1</del> -1-11-11-11-11-11-11-1		March 17, 1971 WALL, MRS. AGNES:	g	
		Offer of Charles Whitley &			Resolution-To Amend the County		
		wife, Reita M. Whitley to Pur- chase Lot 170, White City, as	L		General Fund Budget by Addingthe-Following: Miscellaneous-		
		shown in Plat Bk. 6, P. 39 or 56, in the Register's Office			Appropriation in the Amount of \$124.00, Tax Rufund.	161	
		of Hamilton County, Tenn. in	<u> </u>		April 7, 1971	161	
		the Amount of \$225.50.  December 16, 1970	53		WALL, TERRY & MARTIN McNABB:  Resolution-Rezoning from Agri-		
		WOODS, W. O., JR.:			cultural to Rural Residential		
		cultural District to Urban Residential District a Tract			District a Tract of Land Being the-East-1/2-of-the-SE Quarter-		
		of Land Being a Portion-of-the			of Section 3, Range 3, West Fractional Township 5 North.	177	
		S.R. & T. B. Shoemate Tract. WALKIE-TALKIES FOR SHERIFF'S DEPT.	<b>7</b> 9		WENDY HILLS SUBDIVISION:	± 1 · 1·	
		Resolution-Accepting_Bid_of	T-1-1-1-1-1-1-1-1-1-1-1-1-1-1-1-1-1-1-1		Resolution-Rezoning from Agri- cultural District to Urban		
		RCA for two Walkie-Talkies for the Sheriff's Dept. in the			Residential District a Tract of Land Being in the NW ¼ of		
	-	Amount_of_\$1,361.40. WOODS, GEORGE STANLEY & HANNAH:	85		Section 23, Township 6, North		
	, <b></b>	Resolution-Authority to Accept offer of George Stanley Woods &			2 South, Range 3, West of the Basis Line Ocoee District.	178	
		wife, Hannah Woods to Purchase			WICKS, BENNIE-&-RALPH-MILLER:		
		Lot 17, Block 40, Ward 12, Van Demans Subdivision Reeves Tax			Resolution-Accepting the Bid of Ralph Miller & Bennie Wicks		-
		#9-1-25, as-shown-in-Plat-Bk			<u>for the Sale of Obsolete Equip</u> Located at the White Oak Shop	ment	
		2, P. 18, in the Register's Office of Hamilton County,			in the Amount of \$834.00.	179-	
:		Tenn. in the Amount of \$100.00 WOODS, TOM & NORMA J.:	86		WILSON, MRS. MATIE W.:		
		Resolution-Authority-to-Accept	. <del></del> .		WILSON, R. L. & WIFE:  Resolution-Authorizing County		
		Offer of Tom Woods & wife, Norma J. Woods to Purchase Lot			Judge to Exercise Certain Options for Right-of-way on		
		18,-B140,-Ward 12,-Van-Deman Subdivision, Reeves Tax #9-1-2	s 4 ,	,	East Brainerd Road.	186	Campanana, and the campanana and a
		as shown in Plat Bk. 2, P. 18,					
		in the Register's Office of Hamilton Co. Tenn. in the Amount of \$100.00.	87				_\
		Witten of Aron.oo.					W.

	May 5, 1971			August 4, 1971		
	WILLIAMS, GEORGE W.:			Ward 18, Ward-Bates-Bradford		
	Resolution-Rezoning from Agri- cultural District to Rural Resi-			Subdivision, Reeves Tax #181-6= 18, Ward-Bates-Bradford Sub-		<u> </u>
	dential-District to Rural Resi-	1		division,—Reeves—Tax—#181-6-18,	·	
	Located on the North side of			as shown in Plat Bk. 8, P. 51,		
	Browntown Road West of the inter section of Old Dayton Pike and	<b></b>		in the Register's Office of  Hamilton_County,_Tennin_the		
	Browntown Road.	208		Amount of \$100.00.	300	
	WORKHOUSE WASHER & DRYER (SILVERDALE Resolution-Accepting Bid of Jas.			WHITE, W. C. & LINDA F.:		
	E. Cox Company, Inc. for One		·	JOHNSON, ALGIE M. & CAROLYN L.:  Resolution-Authority to Accept		
	Automated 45-lb.—washer & One—	<del></del>		Offer-of-Algie-M. Johnson-&		
	50 lb. Gas Heated Dryer for the Silverdale Workhouse in the			wife, Carolyn L. Johnson, & W.C.White & wife, Linda F.		
	Amount_of \$2597.00	_213			,	<b></b>
	May 19, 1971 -WILLIAMS,-CHARLES-I.:			S15 of 57: N35 W106 of 58, Ward 18, Ward-Bates-Bradford		
	ResolutionTo Amend County Gene	ral		Subdivision, Reeves Tax #181-6-	18,	
	Fund by Adding the Following: Misceallaneous Appropriations			as shown in Plat Bk. 8, P. 51,		
	in the Amount of \$705.30 Repre-			in-the-Register's-Office-of- Hamilton County, Tenn. in the		
	senting-Legacy-for-Charles-I. Williams.	219		Amount of \$100.00.	300	
	June 2, 1971	219		-WILLIAMS, JAMES_B. & ALICE_R.:  Resolution-Authority to Accept	S	
	WHITE, HARRY:		.c	Offer of James B. Williams &		<b></b>
	Motion-that Mr. Harry White be appointed to the Board of Truste	es		wife, Alice R. Williams, &		<b> </b>
	of Bork Memorial Hospital for a			James H. Dill, Sr., & wife,  Betty-M. Dill-to-Purchase-Lots-		<u></u>
	term of four (4) yearsWARE-BRANCH-ROAD-&-BRAMLETT-ROAD:	238		6 & 26, Bl. B, Ridgeland Ter-		
	Resolution-Rezoning from Agri-	·		race, Ward 13 as shown in Plat  Bk. 12, P. 17, in the Register'	_	
	cultural-District-to-Local-Bus- iness District a Tract of Land		·	Office of Hamilton County, Tenn		
	Located at the SW Intersection			in the Amount of \$150.00. WARD-BATES-BRADFORD SUBDIVISION:	-301-	
	of Bramlett Road & Ware Branch Road, also known as Old Birch-		·	Resolution-Authority to Accept		
	wood Road. (DENIED)	239-		Offer_of_Bob_George,_Incto		<b> </b>
	June 16, 1971 WATER RATE INCREASE:			Purchase Lot West Part of 50, Ward 18, Ward-Bates-Bradford		
- volumentario de la companio de la companio de la companio de la companio de la companio de la companio de la companio de la companio de la companio de la companio de la companio de la companio de la companio de la companio de la companio de la companio de la companio de la companio de la companio de la companio de la companio de la companio de la companio de la companio de la companio de la companio de la companio de la companio de la companio de la companio de la companio de la companio de la companio de la companio de la companio de la companio de la companio de la companio de la companio de la companio della companio della companio della companio della companio della companio della companio della companio della companio della companio della companio della companio della companio della companio della companio della companio della companio della companio della companio della companio della companio della companio della companio della companio della companio della companio della companio della companio della companio della companio della companio della companio della companio della companio della companio della companio della companio della companio della companio della companio della companio della companio della companio della companio della companio della companio della companio della companio della companio della companio della companio della companio della companio della companio della companio della companio della companio della companio della companio della companio della companio della companio della companio della companio della companio della companio della companio della companio della companio della companio della companio della companio della companio della companio della companio della companio della companio della companio della companio della companio della companio della companio della companio della companio della companio della companio della companio della companio della companio della companio della companio della companio della companio della companio della companio della companio della	Judge_Frost_announced_that_the_			Subdivision, Reeves Tax No.		inge some
	Council had authorized the Co.			181-6-17, as shown in PlatBk8,-P51,-in-the-Register's		
	Legal Dept. to join with the various municipalities in Ham.			Office of Hamilton County,		
	Co. to contest the rate increas			Tenn. in the Amount of \$60.50.	306	
	requested by the City Water Co. before the Public Service			WEST_FREEDOM_CIRCLE:  Resolution-To Declare West		
	Commission.	252		Freedom Circle, Middle Road,		
	July 7, 1971 WOLFTEVER CREEK:			East Freedom Circle, and Friendly Court District Roads.	307	
	Resolution-Rezoning-from-Agri-			August_18, 1971		ļ
	cultural & Rural Residential Districts to Tourist Court &			WILLOWPOINT LANE:  Resolution-To Declare Dogwood		
	Motel_District_a_Tract_of_Land-			Drive & Willowpoint Lane Dis-		
	Located at the Intersection of	278		trict Roads. WILHOIT, BRUCE C.:	318	
	I-75 & Hunter Road, Being on the West side of Wolftever Cree	k		WILHOIT, BRUCE C.:  Resolution-To Abandon A		
	WHITENER, H. L. & NANCY L.:			Drainage Easement Between Two		
	Resolution-Rezoning-from-Agri- cultural District to Local Bus	1	· · · · · · · · · · · · · · · · · · ·	Lots. September 1, 1971	-319-	
	iness District a Tract of Land	ľ		WORKHOUSE "TRUSTY'S SHACK":		
	Located_in_the_6300_Block_of Highway 153, Being on the East			Resolution-Accepting Bid of AFCO Construction Company for		
	side of Highway 153, North of			Construction of Trusty's	_433	<b> </b>
	Grubb Road.	279		Shack" at the Silverdale Work- house in the Sum of \$14,400.00	t	<u> </u>
	July 21, 1971		***************************************	WOOLSON's-#1:	•	
	Motion-To remove Mr. Herbert			Resolution-Authority to Accept		
	Grant from the position of Warden at the Silverdale Work-			Offer of Dr. J. P. Hoover to Purchase Lot 12, Ward 12,		
	house.	286		Woolson's #1, Reeves Tax #20-	324	
	Motion-To employ-MrCarl-Locked as Warden of the Silverdale	<b>-</b>	·	P. 20, in the Register's		
	Workhouse at a salary of \$700.	00		Office of Hamilton County,		
	per_mo.,_effective_July_26,			Tennin-the-amount-of-\$101.00	4	
	1971. August 4, 1971	287		Sept. 15, 1971 (2:00 P.M.) WELFARE DEPT. OF STATE (TEAM	e lad	
	WELCH, SEBA S.:			EVALUATION):	. *)	
	Resolution-Authority to Accept Offer-of-Seba-SWelch-to-Pur-	ľ		Resolution-Authorizing Payment		
	chase 1.9 Acres More or Less			of the Appropriation Heretofor Made to the Team Evaluation	e \	
	on Grasshopper Road, Reeves			Center, Inc., for the Fiscal		
	No3037-1-3-in-the-Amount-of- \$250.00.	295		Year-1971-72, to-the-Dept. of- Public Welfare, State of Tenn.		<del></del>
	WARD-BATES-BRADFORD SUBDIVISION:			in Order to Match Certain Fed-		
	Resolution-Authority to Accept Offer of Algie M. Johnson and			eral_Funds_Available_for_Eval-		<u></u>
	wife, Carolyn L. Johnson and W. C. White & wife, Linda F.	<u> </u>		uation & Diagnostic Services.	380	<u></u>
					······································	0/2
K-7'	57, S15 of 57: N35 W106 of 58,					ļ

	1	1		li			;
		April 7, 1971		·			
		YOUNG, MARION C. (TAX EXEMPTION):					·
7		Resolution-Authority-to-Grant-					
		Twenty-five Thousand Dollars (\$25,000.00) Maximum Exemption	·				
	· <b></b>	from Taxes on the Property of		<b></b>		·	
		Marion C. Young in Accordance with Tennessee Code Annotated	180 <i>-</i> -				
;=		67-509 with Amendments Adding					
		Exemptions to Disabled Veteran	s.				
·		Y.O.P. BUDGET AMENDED:	· · · · · · · · · · · · · · · · · · ·				
		Resolution-To Amend the School				onu	
., ************************************		Fund Budget as Follows: Increase Head Start		<b>  </b>			
		\$186,476.00					Annual description of the second of the second of the second of the second of the second of the second of the second of the second of the second of the second of the second of the second of the second of the second of the second of the second of the second of the second of the second of the second of the second of the second of the second of the second of the second of the second of the second of the second of the second of the second of the second of the second of the second of the second of the second of the second of the second of the second of the second of the second of the second of the second of the second of the second of the second of the second of the second of the second of the second of the second of the second of the second of the second of the second of the second of the second of the second of the second of the second of the second of the second of the second of the second of the second of the second of the second of the second of the second of the second of the second of the second of the second of the second of the second of the second of the second of the second of the second of the second of the second of the second of the second of the second of the second of the second of the second of the second of the second of the second of the second of the second of the second of the second of the second of the second of the second of the second of the second of the second of the second of the second of the second of the second of the second of the second of the second of the second of the second of the second of the second of the second of the second of the second of the second of the second of the second of the second of the second of the second of the second of the second of the second of the second of the second of the second of the second of the second of the second of the second of the second of the second of the second of the second of the second of the second of the second of the second of the second of the second of the second of the second of the second of the second of the second of the seco
		Increase Y.O.P. 4,832.00					
			211-	<u> </u>			
-	4	June 16, 1971	r				
		YARBROUGH, E. PORTER, JR.:  Resolution=Rezoning_from_Agri-					
		cultural to Rural Residential		<b> </b>			
		District a Tract of Land Locat ed in the 7800 Blk. of Standi-					
		fer Gap Rd.,Being on the N					_
		Side of-Standifer Gap-Rd.,					
<u>'</u>		Hills Sub. July 7, 1971	247				
		YARDUMAIN HARDWARE STORE:					
		Resolution-Rezoning-from-Rural					*
	c: <del></del>	Residential to Local Business District a Tract of Land Locat					
		ed in the 7700 Block of Hixson					
		Pike, Being on the East Sideof-Hixson-Pike-Across-the-St-					
		from Yardumain Hardware Store.					
		August 4, 1971			·		
et .		YOUNG, RALPH E.:  Resolution-Rezoning from Rural					
F. 444 1		Residential District to Local					
		Business District a Tract of		∥			
	i i	Land Located at 8182 E. Braine	erd		·		
		Land Located at 8182 E. Braine Rd. Being-on-the South-Side-on-	E-E				` .
			-Е.—- ЭУ				
			E-E				
			-Е.—- ЭУ				
			-Е.—- ЭУ				
			-Е.—- ЭУ				
			-Е.—- ЭУ				
			-Е.—- ЭУ				
			-Е.—- ЭУ				
			-Е.—- ЭУ				
			-Е.—- ЭУ				
			-Е.—- ЭУ				
			-Е.—- ЭУ				
			-Е.—- ЭУ				
			-Е.—- ЭУ				
			-Е.—- ЭУ				
			-Е.—- ЭУ				
			-Е.—- ЭУ				
			-Е.—- ЭУ				
			-Е.—- ЭУ				
			-Е.—- ЭУ				
			-Е.—- ЭУ				
			-Е.—- ЭУ				
			-Е.—- ЭУ				
			-Е.—- ЭУ				
			-Е.—- ЭУ				
			-Е.—- ЭУ				
			-Е.—- ЭУ				
			-Е.—- ЭУ				
			-Е.—- ЭУ				
fu.			-Е.—- ЭУ				

		1	•	li .	l ,	1 4	1
Н							
		October 21, 1970			'i		
		ZONING REGULATIONS AMENDED FOR DAY CARE_CENTERS_&_HOMES:					
		Resolution-A Resolution Amend*	1				
		ing the Hamilton County Zoning	1				
		Regulations to Permit Day Care Centers & Day Care Homes Under	* <del></del>				
		Certain Conditions in Resi-	« <del></del> »				
		dential Zones.	18				
		ZONING COMMISSION FOR RE-CONSIDERAT					
		Motion=That-by-agreement-of-all parties concerned Resolution to					
		Rezone #85 (L.W. Rhodes) be					
		sent_back_to_the_Zoning_and Planning Commission for their	* <del></del>				
<u></u>  -	COMP COMPRESSOR AS	action.	<u> </u>				Carried to the second of the second of the second of the second of the second of the second of the second of the second of the second of the second of the second of the second of the second of the second of the second of the second of the second of the second of the second of the second of the second of the second of the second of the second of the second of the second of the second of the second of the second of the second of the second of the second of the second of the second of the second of the second of the second of the second of the second of the second of the second of the second of the second of the second of the second of the second of the second of the second of the second of the second of the second of the second of the second of the second of the second of the second of the second of the second of the second of the second of the second of the second of the second of the second of the second of the second of the second of the second of the second of the second of the second of the second of the second of the second of the second of the second of the second of the second of the second of the second of the second of the second of the second of the second of the second of the second of the second of the second of the second of the second of the second of the second of the second of the second of the second of the second of the second of the second of the second of the second of the second of the second of the second of the second of the second of the second of the second of the second of the second of the second of the second of the second of the second of the second of the second of the second of the second of the second of the second of the second of the second of the second of the second of the second of the second of the second of the second of the second of the second of the second of the second of the second of the second of the second of the second of the second of the second of the second of the second of the second of the second of the second of the second of the second of the second of the s
		May 5, 1971	4.				
		ZINDERSTEIN, ELIZABETH CORRY:					
		eral Fund Budget by Adding the					
		Following: Miscellaneous Appropriation					
		in the Amount of \$705.84					
		Unclaimed Funds of Elizabeth					
		Corry Zinderstein 352.92 Unclaimed Funds of Margaret	( <del></del>				
	- · <del></del>	Corry Farron 352.92	-212	<b></b>			
		August 4, 1971 ZONING REGULATION AMENDMENTS:	·				
	<del>,</del> ;	Motion-Authorizing_the_County_	~ <del>~~</del>	<b></b>			
	enemen i makani i i in	Manager to have the proper ad- vertisement made giving notice	·				
		of proposed amendments, as is					
		required by lawSeptember_15, 1971_(10:00-	310				
****	mater minimum remarks	Meetin					
		ZONING REGULATION AMENDMENTS:  Motion-Adopting 10 Zoning Reg-	**************************************				
		ulation Amendments.	332				
F45 - 54		ZONING REGULATION #3 Amendment REFE BACK TO PLANNING COMMISSION:	RRED				
	······································	Motion=That Amendment #3 Liste	d —	<u> </u>			
		Above be referred back to the	332	 			
. *************************************	war at a succession	Planning Commission.	332	 			
					•	•	
	uning productive spaces and the						
li li							
				<u> </u>			

Be it Resolved by the County Council of Hamilton County,

Tennessee, That the Regulation above captioned be, and hereby is, amended
as follows:

SECTION 1. That the caption of the Regulation be, and hereby is, amended by striking the period (.) at the end of the caption and substituting in lieu thereof the following:

"; AND PROVIDING FOR THE ISSUANCE, SUSPENSION AND REVOCATION OF INSTALLATION PERMITS, TEMPORARY OPERATING PERMITS AND CERTIFICATES OF OPERATION; AND AUTHORIZING THE IMPOSITION AND COLLECTION OF PENALTIES AND FORFEITURES.

SECTION 2. That the Regulation be, and hereby is, further amended by adding at the conclusion of Paragraph 1 of Section 2-A the following:

"The Director of the Chattanooga-Hamilton County Health Department or his dosi rated representative shall be an ex-officio however, that if the Director of the voting me. Der any Health Dopurtment desires to Chattanco, a dame Colganie a representation such designation . . be made on matual alisancia, thig prior to . each year sentative si ೂ ex-officio ignate. 🗽 a-Hamilton Jeria le placic : Director ne has been any Headh Dept. to caring the designated by the Director of the Chanance County Median Department. Provided further, die ... de designated represent se resign or otherwise termine e'ms employment with the Calitanooga-Hamilton County Mealth Department such shall terminate his appointment to, and service upon, the Buneact. 11

SECTION 3. That the Regulation be, and hereby is, further amended by striking from Paragraph 2 of Section 2-A the language: "Industry may have no more than four members active or retired, of whom no more than two shall be from major two-digit grouping as defined by the Standard Industrial Classification Manual of the United States Department of Commerce" and substituting in lieu thereof the following:

"Industry may have no more than three (3) members active or retired, of whom no more than one shall be from any major two-digit grouping as defined by the Standard Industrial Classification Manual of the United States Department of Commerce. The Chairman of the Board shall have the right to vote on all matters."

SECTION 4. That the Regulation be, and hereby is, further amended by changing the first sentence of Paragraph 5 of Section 2-A to read as follows:

"The Board may employ and discharge such employees and consultants as may be necessary for the administration of this Regulation with the approval of the Mayor, County Judge and Chairman of the Board or with the approval of any two of said officials."

SECTION 5. That the Regulation be, and hereby is, further amended by striking from the first sentence of Section 2-B the language:
"subject to confirmation by the County Council and Chattanooga Board of Commissioners" and substituting in lieu thereof the following:

"subject to the approval of the Mayor, County Judge and Chairman of the Board or with the approval of any two of said officials."

and by changing the punctuation immediately preceding the stricken language from a comma (,) to a period (.).

SECTION 6. That the Regulation be, and hereby is, further amended by adding to and including in Section 2 thereof the following:

"Section 2-C. Persons responsible for compliance with this Regulation and who are liable for violation of this Regulation shall include, but not necessarily be limited to, all persons owning, occupying, operating, in charge of or in control of any premises, equipment, installations or operations from which or as a result of which any violation of this Regulation shall occur whether such persons be proprietor, owner, lessee, tenant, manager, operator or in charge of such premises, equipment, installations or operations, and further any of the foregoing who having a reasonable opportunity to do so should fail to take all reasonable and necessary steps to terminate or abate any condition or operation which causes or from which arises a violation of this Regulation shall be deemed to be in violation of this Regulation. Any one or more of the foregoing persons shall be held individually and jointly responsible for compliance herewith and shall be jointly and severally liable for violation hereof."

SECTION 7. That the Regulation be, and hereby is, further amended by striking Paragraph 4 of Section 3-A in its entirety and substituting in lieu thereof the following:

"4. Retain, employ, provide for, and compensate, within appropriations available therefor, such consultants, assistants, deputies, clerks and other employees including legal counsel, on a full or part-time basis as may be necessary to carry out the provisions of this Regulation and prescribe the times at which they shall be appointed and their powers and duties consistent with Section 2-A of this Regulation as amended."

SECTION 8. That the Regulation be, and hereby is, further amended by striking Paragraph 8 of Section 3-A in its entirety and substituting in lieu thereof the following:

"8. Institute in the name of the County in the Circuit Court or the Chancery Court of Hamilton County, Tennessee, legal proceedings to compel compliance with any final order or determination entered by the Board or the Director."

SECTION 9. That the Regulation be, and hereby is, further amended by adding to Section 3-A as Paragraph 11 of Section 3-A the following:

"11. Issue, suspend and revoke installation permits, temporary operating permits and certificates of operation."

SECTION 10. That the Regulation be, and hereby is, further amended by adding to Section 3-A as Paragraph 12 of Section 3-A the following:

"12. To provide for forfeitures and penalties for any breach of this Regulation, such forfeitures and penalties to be imposed upon a violator only after hearing, or opportunity for hearing, before the Board and to provide for forfeitures and penalties upon failure of a violator of this Regulation to comply with any order of the Board, and to bring legal actions in the name of the County in the appropriate court for the collection of such penalty or forfeiture."

SECTION 11. That the Regulation be, and hereby is, further amended by striking the third sentence of Paragraph 6 of Section 3-B and substituting in lieu thereof the following:

"The Board is authorized to promulgate such rules for the conduct of its business and as it may deem necessary for carrying out the provisions of this Regulation."

SECTION 12. That the Regulation be, and hereby is, further amended by striking from the first sentence of Section 4-A the language:

"Board of Directors" and substituting in lieu thereof the following:

"Board or Director"

SECTION 13. That the Regulation be, and hereby is, further amended by striking from the second sentence of Section 4-A the language:

"the facts alleged to constitute a violation thereof" and substituting in lieu thereof the following:

"the date, time, place, and general nature of the alleged violation or violations thereof."

SECTION 14. That the Regulation be, and hereby is, further amended by adding immediately after the second sentence of Section 4-A thereof the following:

"The notice herein provided for may be served by the Sheriff or a Deputy Sheriff of Hamilton County, Tennessee; or by a special deputy sheriff; or may be served in any other manner prescribed for the service of a writ of summons by the statutes of the State of Tennessee."

SECTION 15. That the Regulation be, and hereby is, further amended by striking from the last sentence of Section 4-A the language: "or the Board may initiate action pursuant to Sections 18 and 19 of this Regulation" and substituting in lieu thereof the following:

"or the Board may initiate action pursuant to Section 18 or Section 19 of this Regulation, or the Board may initiate action pursuant to any applicable provisions of the statutes of the State of Tennessee, or the Acts of Congress of the United States, or the Board may initiate action pursuant to any provisions or doctrines of the law of Tennessee."

SECTION 16. That the Regulation be, and hereby is, further amended by striking from the last sentence of Section 4-B thereof the word:

"four" and substituting in lieu thereof the word:

"six".

SECTION 17. That the Regulation be, and hereby is, further amended by adding as a part of Section 4-C after the last sentence of Section 4-C the following:

"Nothing in this Regulation, or in this Section of this Regulation, shall be construed as requiring a hearing pursuant to this Section of this Regulation prior to or as prerequisite to the institution of action pursuant to any other Section of this Regulation or pursuant to the statutes of the State of Tennessee, the Acts of Congress of the United States, or any applicable doctrine of the law of the State of Tennessee; and nothing in this Regulation or this Section of this Regulation shall prevent the Board or Director from suspending or revoking an installation permit or a temporary operating permit, but notice shall be served pursuant to this Section of this Regulation prior to revocation of a valid and outstanding certificate of operation."

SECTION 18. That the Regulation be, and hereby is, further amended by adding as a part of Section 5 at the conclusion of Section 5 the following:

"Section 5-G. Any hearing held under the provisions of this Section shall conform with the relevant requirements set out in Section 7 of this Regulation."

SECTION 19. That the Regulation be, and hereby is, further amended by striking from Section 3-A Section 3-A.1. and substituting in lieu thereof the following:

"3-A.1. Recommend from time to time to the County Council that it adopt, promulate, amend, and repeal standards, rules and regulations consistent with the general intent and purposes of this Regulation to prevent, abate, and control air pollution; provided, however, that prior to making such recommendations a public hearing shall be held on such proposed changes with adequate advance public notice of such hearing."

SECTION 20. That the Regulation be, and hereby is, further amended by striking Section 7 in its entirety and substituting in lieu thereof the following:

#### "SECTION 7. HEARINGS AND JUDICIAL REVIEW

Section 7-A. At any public hearing all testimony taken before the Board shall be under oath and recorded stenographically, but the record shall not be transcribed unless any party desires to appeal from any order or determination of the Board, and in such event the appealing party shall pay for the transcription and reimburse the Board its stenographic expense incident to the hearing.

Section 7-B. The Chairman, Vice-Chairman of the Board or the Director may issue notice for the hearing and may issue subpoenas requiring attendance and testimony of witnesses and/or the production of evidence relevant to any matter involved in such hearing. Said subpoena shall be served in the same manner as is provided for service of notice in Section 4. The Director shall issue subpoenas requested by a person upon whom notice has been served to appear for a hearing or who otherwise has a real and substantial interest in the hearing. The Chairman, Vice-Chairman or Director is authorized to administer oaths and to examine witnesses. The County Attorney or attorney representing the Board may likewise examine witnesses. In case of a refusal to obey a subpoena under this Regulation, upon approval of a majority of the members of the Board conducting the hearing, application may be made to any State court of record for such necessary orders or other proceedings to compel the attendance and testimony of said witness or witnesses and/or to compel the production of such evidence. Upon application to a State court of record the Court may issue such order and failure to appear before the Board or produce evidence will be deemed to be contempt of the court from which such order has issued. Failure to obey the order shall be punishable as provided by ordinances, state statutes or the common law for failure to obey a subpoena issued for appearance of a witness before such court.

Section 7-C. All hearings shall be held before not less than a majority of the Board.

Section 7-D. Nothing in this Section shall be construed to require a hearing prior to the issuance of an emergency order pursuant to Section 6 of this Regulation or prior to the institution of action pursuant to any other Section or provision of this Regulation or the statutes of the State of Tennessee, the Acts of Congress of the United States, or any applicable doctrine of the law of the State of Tennessee.

Section 7-E. Any person aggrieved by any final order or determination of the Director may appeal said order or determination to the Board and may request a public hearing before the Board pursuant to the provisions of this Section 7. Notice of appeal and a bond in the amount of \$250.00 to secure costs of the hearing shall be filed in the Bureau within 30 days after the date of the final order or determination from which appeal is sought. The filing of the notice of appeal and bond herein provided for within the time herein prescribed shall perfect the appeal to the Board. Upon receipt of said notice of appeal and bond the Director shall immediately notify the Chairman or Vice-Chairman of the Board of the appeal. The hearing on appeal to the Board may be had at a special meeting of the Board called by the Chairman or at a regular Board meeting. The perfecting of the appeal as herein provided shall suspend the operation of the order or determination appealed from until such time as the Board has acted upon the appeal. Any person aggrieved by any final order or determination of the Board hereunder shall have judicial review thereof by common law writ of certiorari. No judicial review shall be available until and after all administrative remedies have been exhausted."

SECTION 21. That the Regulation be, and hereby is, further amended by striking from Rule 1 of Section 9 the language: "Hamilton County Air Pollution Control Regulations" and substituting in lieu thereof the following:

"Chattanooga-Hamilton County Air Pollution Control Regulations."

SECTION 22. That the Regulation be, and hereby is, further amended by striking Paragraph (3) of Rule 2 of Section 9 and substituting in lieu thereof the following:

"(3) Board - The Chattanooga-Hamilton County Air Pollution Control Board as recognized and/or created by this Regulation."

SECTION 23. That the Regulation be, and hereby is, further amended by striking Paragraph (4) of Rule 2 of Section 9 and substituting in lieu thereof the following:

"(4) Bureau - The Eureau of Air Pollution Control as recognized and/or established by this Regulation.

----

SECTION 24. That the Regulation be, and hereby is, further amended by striking Paragraph (5) of Rule 2 of Section 9 and substituting in lieu thereof the following:

"(5) Director - The Director of the Bureau".

SECTION 25. That the Regulation be, and hereby is, further amended by striking from the second sentence of Paragraph (11) of Rule 2 of Section 9 the language: "Such equipment typically includes" and substituting in lieu thereof the following:

"Such equipment includes, but is not limited to;"

SECTION 26. That the Regulation be, and hereby is, further amended by striking Paragraph (13) of Rule 2 of Section 9 and substituting in lieu thereof the following:

"(13) Incinerator - Refuse burning equipment as is hereinafter defined."

SECTION 27. That the Regulation be, and hereby is, further amended by striking from Paragraph (20) of Rule 2 of Section 9 the following language: "these regulations" and substituting in lieu thereof the following:

"this Regulation".

SECTION 28. That the Regulation be, and hereby is, further amended by striking Paragraph (24) of Rule 2 of Section 9 and substituting in lieu thereof the following:

"24) Salvage Operation - Any operation conducted in whole or in part for the salvage or reclaiming of any product or material."

SECTION 29. That the Regulation be, and hereby is, further amended by striking Paragraph (26) of Rule 2 of Section 9 and substituting in lieu thereof the following:

"(26) Standard Conditions - are 14.7 psia and a temperature of 60° F."

SECTION 30. That the Regulation be, and hereby is, further

amended by adding to Rule 2 of Section 9 as parts thereof the following:

- "(31) Opacity Is that property of a substance tending to obscure vision and is measured in terms of per cent obscuration. As used in this Regulation it does not include obscuration of vision due to uncombined water droplets. The percentage opacity of a plume is numerically equal to twenty (20) times the Ringelmann number for a plume of black smoke having equivalent capacity of obscuration.
- (32) Particulate Matter Is any material, except uncombined water, that exists in a finely divided form as a liquid or a solid.
- (33) Suspended Particulates Is particulate matter which will remain suspended in air for an appreciable period of time.
  - (34) Emission Point That place where emission occurs:
- (35) Source Any equipment, process or operation which causes or contributes to cause emission at an emission point or any combination of items of equipment, processes or operations which when combined cause emission at an emission point.
- (36) Process Weight Is the total weight of all materials introduced into any specific process which process may cause any discharge of air contaminant. Solid fuels charged will be considered as part of process weight, but liquid and gaseous fuels and combustion air will not. For a cyclical or batch operation, the process weight per hour will be derived by dividing the total process weight by the number of hours in one complete operation from the beginning of any given process to the completion thereof, excluding any time during which the equipment is like. For a continuous operation, the process weight per hour will be derived by dividing the process weight for a 24-hour period by 24.
- (37) Process Emission Is any emission of an air contaminant to the ambient air other than that from fuel burning equipment, incinerator or open burning.
- (38) Fossil Fuel Coal, coke and liquid petroleum fuels other than gasoline, diesel fuels and kerosene."

SECTION 31. That the Regulation be, and hereby is, further amended by striking Rule 3 of Section 9 and substituting in lieu thereof the following:

"Rule 3 - Visible Emission Regulations

Rule 3.1. No person shall cause, suffer, allow or permit discharge of a visible emission from any new air contaminant source with a density greater than number one (1) of the Ringelmann Chart or an opacity in excess of twenty (20), per cent for an aggregate of more than live (5) minutes in any one (1) hour or more than twenty (20, minutes in any twenty-four (24, hour period.

Rule 3.2. No person shall cause, suffer, allow or permit discharge of a visible emission from any existing air contaminant source with a density equal to or greater than number two (2) of the Ringelmann Chart or an opacity equal to or in excess of forty (40) per cent for more than five (5) minutes in any one (1) hour or an aggregate of more than twenty (20) minutes in any twenty-four (24) hour period.

Rule 3.3. On and after the 1st day of July, 1974, the provisions of Rule 3.2 above stated shall no longer be applicable and all air contaminant sources shall be construed as new sources for the purpose of Rule 3 of this Regulation and shall be required to meet those standards set forth in Rule 3.1 above stated.

Rule 3.4. Due allowance shall be made for visible emissions in excess of that permitted in Rule 3.1 and Rule 3.2 of this Regulation which are necessary or unavoidable due to start-up, breakdown or upset conditions provided the owner or operator shall maintain a running, current log of such start-up, breakdown or upset condition showing the time at which such condition began and ended and that such record shall be available to the Director or his representative upon request. For those operations subject to a permit it shall be permissible to omit the record of start-up conditions not in compliance with Rule 3.1 and Rule 3.2 when such start-up condition has previously been made a part of the permit.

Rule 3.5. It is expressly intended that in testing compliance with Rule 3.1 and Rule 3.2 that visible emissions tending to produce a black plume will be evaluated in terms of the Ringelmann scale and that visible emissions tending to produce a non-black plume will be evaluated in terms of equivalent opacity and expressed as percent opacity.

Rule 3.6. Visible emissions from fuel-burning equipment used exclusively to provide space heating in a building containing not more than two (2) dwelling units shall not be subject to the provisions of this Rule 3 of this Regulation.

SECTION 32. That the Regulation be, and hereby is, further amended by striking from the second sentence of Rule 4.1 of Section 9 the language: "approved by the Director" and substituting in lieu thereof the following:

"approved in writing by the Director".

SECTION 33. That the Regulation be, and hereby is, further amended by adding at the conclusion of Rule 4.1 of Section 9 as a part of Rule 4.1 the following:

"Any person who desires to sell, offer for sale, expose for sale, exchange, deliver, or transport for use and consumption any fuel with sulphur content greater than allowed as hereinabove set forth upon the basis that the user utilizes methods or processes approved in writing by the Director as hereinabove set forth must have in his possession at the time of sale, offer for sale, exposure for sale, exchange, delivery or transport an exact reproduced copy of the approval by the Director as hereinabove provided for, which approval must at that time be valid, effective and unrevoked. Sale, offer for sale, exposure for sale, exchange, delivery or transport for use and consumption in the absence of such copy of such valid, effective and unrevoked written approval shall be prima facie a violation of this rule and the burden shall be upon the person charged to establish that written and effective approval had been extended by the Director as hereinabove provided."

SECTION 34. That the Regulation be, and hereby is, further amended by amending the first sentence of Rule 4.2 of Section 9 to read as follows: '.

"To determine compliance with Rule 4.1 above, the Board is authorized under this Regulation to make, or obtain, tests of fuel it deems necessary to determine compliance."

SECTION 35. That the Regulation be, and hereby is, further amended by striking from subparagraph (a) of Rule 4.2 of Section 9 the following:

"to establish its value as solid fuel".

SECTION 36. That the Regulation be, and hereby is, further amended by striking subparagraph (c) of Rule 4.2 of Section 9 and substituting in lieu thereof the following:

"Tests certified by a competent person approved by the Director may be accepted by the Director as the tests required by this Rule."

SECTION 37. That the Regulation be, and hereby is, further amended by striking Rule 4.3 of Section 9 and substituting in lieu thereof the following:

"The provisions of Rule 4 of this Regulation shall become effective on and after the 14th day of October, 1970."

SECTION 38. That the Regulation be, and hereby is, further amended by striking the last three words of Rule 5.3 of Section 9 and substituting in lieu thereof the following:

"by such a person".

SECTION 39. That the Regulation be, and hereby is, further amended by striking from Fule 6.1 of Section 9 the language: "of refuse" and by adding at the conclusion of Rule 6.1 as a part of Rule 6.1 the following:

"No person shall fail or refuse to take all reasonable and necessary steps and precautions to prevent open burning upon any premises owned, occupied or under the control of such person. No person shall fail or refuse to take all reasonable and necessary steps and precautions to extinguish or otherwise terminate and abate any open burning which has originated through any cause whatsoever upon any premises owned, occupied or under the control of such person or upon premises upon which such person is carrying out any operation or activity."

SECTION 40. That the Regulation be, and hereby is, further amended by adding at the conclusion of Rule 6 of Section 9 and as a part of Rule 6 the following:

- "Rule 6.4. Open burning may be permitted without compliance with Rule 6.3 above stated only in the following specifically listed instances:
- (a) Fires used for cooking of food or for ceremonial or recreational purposes including barbecues and outdoor fireplaces. Only clean fuel not containing garbage, rubber, plastics or other refuse is permitted.
- (b) Fires set by or at the direction of responsible fire control agencies for the prevention, elimination or reduction of a fire hazard.
- Rule 6.5. Open burning may be permitted in the following instances without compliance with Rule 6.3 (b) or 6.3 (c) provided there is full compliance with Rule 6.3 (a) and Rule 6.3 (d):
- (a) Smokeless flares or safety flares for the combustion of waste gases provided other, remaining applicable conditions of this Regulation are met.
- (b) Such other open burning as may be approved by the Director where there is no other practical, safe and lawful method of disposal.
- (c) Fires set for the training and instruction of public or private firefighting personnel including those in Civil Defense.

SECTION 41. That the Regulation be, and hereby is, further amended by striking Rule 7.1 of Section 9 and substituting in lieu thereof the following:

"Rule 7.1. All existing installations from which any air contaminant is emitted or escapes into open air as a result of the operation of any incinerator shall comply with the provisions of Rules 7.3 and 7.4 on and after the 14th day of October, 1972. Provided, however, that on or before the 14th day of October, 1971, the person in responsible charge of such installation shall file with the Director plans and a compliance schedule."

SECTION 42. That the Regulation be, and hereby is, further amended by striking from Rule 7.2 of Section 9 the language: "refuse burning and salvage", and by striking the comma (,) immediately preceding said language.

SECTION 43. That the Regulation be, and hereby is, further amended by striking from the first sentence of Rule 7.3 of Section 9 the words: "refuse burning equipment or from any salvage operation," and by striking the comma (,) immediately preceding said language, and by striking from the title of the first table contained in said Rule the word: "refuse".

SECTION 44. That the Regulation be, and hereby is, further amended by striking from Rule 7.3 of Section 9 the language: "(2) for a temperature of 60°F and (3) at a gas pressure of 14.7 lbs. per square inch absolute." and substituting in lieu thereof the following:

"(2) to standard conditions".

SECTION 45. That the Regulation be, and hereby is, further amended by striking from the second from last and third from last sentences of Rule 7.3 of Section 9 the language: "refuse burning equipment or salvage operation", and by striking from the last sentence of Rule 7.3 of Section 9 the phrase: "Rule 7.5" and substituting in lieu thereof the following:

"Sections 10 and 14".

SECTION 46. That the Regulation be, and hereby is, further amended by striking in its entirety Rule 7.5 of Section 9 and substituting in lieu thereof the following:

"Rule 7.5. All incinerators must be supplied with an effective spark arrester."

SECTION 47. That the Regulation be, and hereby is, further amended by striking from Rule 8.1 of Section 9 the language: "on or before the third anniversary of said effective date" and by substituting in lieu thereof the following:

"on and after the 14th day of October, 1972".

SECTION 48. That the Regulation be, and hereby is, further amended by striking from Rule 8.1 of Section 9 the language: "the first anniversary of the effective date of this Regulation" and by substituting in lieu thereof the following:

"the 1st day of January, 1971".

SECTION 49. That the Regulation be, and hereby is, further amended by striking from Rule 8.3 of Section 9 the language: "Rule 7.5" and substituting in lieu thereof the following:

"Sections 10 and 14".

SECTION 50. That the Regulation be, and hereby is, further amended by adding to Rule 8 of Section 9 as Rule 8.4 the following:

"Rule 8.4. Fuel burning equipment located in dwellings designed for not more than two families are exempt from the operation of Rule 8."

SECTION 51. That the Regulation be, and hereby is, further amended by striking from Table 1 of Rule 8 of Section 9 the language:

"Allowable Emission" and substituting in lieu thereof the following:

"Allowable Particulate Emission".

SECTION 52. That the Regulation be, and hereby is, further amended by striking from Rule 9.1 of Section 9 the language: "The control and inspection of Air Pollution emitting from the internal combustion

engine shall conform to such criteria as may be established by the U. S. Government when such criteria are established" and substituting in lieu thereof the following:

"The owner, the registered owner, and the operator of an internal combustion engine or of an engine of a motor vehicle subject to this Rule 9.1 are each individually responsible for compliance with this rule. A violation of this rule shall be deemed to be a violation of this Regulation by each of the above mentioned and any one or more of the above-mentioned owner, registered owner or operator may be prosecuted severally or jointly and each shall be severally subject to the fines and other provisions prescribed by this Regulation."

SECTION 53. That the Regulation be, and hereby is, further amended by adding to Rule 9 of Section 9 as Rule 9.3 the following:

"Rule 9.3. No motor vehicle, which is equipped with a motor vehicle pollution control device, shall be modified or altered in any manner which will decrease its efficiency or effectiveness in the control of air pollution."

SECTION 54. That the Regulation be, and hereby is, further amended by striking Rule 10 of Section 9 but retaining Table 2 as hereinafter amended and substituting in lieu of Rule 10 the following:

1 P

## "Rule 10 - Process Emission Regulations.

Except as provided by, and to the extent permitted under Rule 5 and Rule 7 of Section 9 of this Regulation, all installations or operations from which any air contaminant is, or may be, emitted or permitted to escape into the open air shall comply with the provisions of this rule.

Rule 10.1. On or before the 1st day of January, 1971, the owner, operator of, or other person responsible for an existing installation or operation shall file with the Director, for each source of emission, complete plans and a schedule for compliance with the provisions of this Regulation.

Rule 10.2. No person shall cause, suffer, allow or permit emission from any new air contaminant source in excess of that provided in Schedule 1 of Table 2 of Rule 10.

Rule 10.3. No person shall cause, suffer, allow or permit emission from any existing air contaminant source in excess of that provided in Schedule 2 of Table 2 of Rule 10 on or after the 14th day of October, 1972.

Rule 10.4. One and after the 1st day of July, 1974, the provisions of Rule 10.3 shall no longer be applicable and all air contaminant sources shall be construed as new sources for the purpose of Rule 10 of this Regulation and shall be required to meet those standards set forth in Rule 10.2 stated above.

Rule 10.5. Tests to determine compliance shall be conducted as provided in Sections 10 and 14 of this Regulation, provided, however, that compliance with this rule does not exempt such persons from the compliance with any other rule or section of this Regulation applicable to emissions."

SECTION 55. That the Regulation be, and hereby is, further amended by striking from Table 2 adopted in Rule 10 of Section 9 the word "existing" wherever it appears and substituting in lieu thereof the language:

"Schedule 2."

SECTION 56. That the Regulation be, and hereby is, further amended by striking from Table 2 of Rule 10 the word "new" wherever it appears and substituting in lieu thereof the language:

"Schedule 1."

SECTION 57. That the Regulation be, and hereby is, further amended by striking from Rule 11 of Section 9 the word: "particular" and substituting in lieu thereof the word:

"particulate".

SECTION 58. That the Regulation be, and hereby is, further amended by striking Rule 12 of Section 9 and substituting in lieu thereof the following:

### "Rule 12. - Regulation of Odors in the Ambient Air

Rule 12.1. An odor will be deemed 'objectionable' when 15 percent or more of the people exposed to it believe it to be objectionable in usual places of occupancy based on a sample size of at least 20 people or if fewer than 20 people are exposed, when a minimum of three people exposed to it believe it to be objectionable.

Rule 12.2. No person shall cause, suffer, allow or permit emission such as to cause an 'objectionable' odor on or adjacent to residential, recreational, institutional, retail sales, hotel or educational premises.

Rule 12.3. No person shall cause, suffer, allow or permit emission such as to cause an 'objectionable' odor on or adjacent to premises other than those listed in Rule 12.2 unless air containing such odorous matter is diluted with four or more volumes of odor-free air."

SECTION 59. That the Regulation be, and hereby is, further amended by striking Rule 13 of Section 9 and substituting in lieu thereof the following:

## "Rule 13. Regulation of Sulfur Oxides.

Rule 13.1. No person shall cause, suffer, allow or permit any emission of sulfur dioxide which results in ground level concentrations of sulfur oxides at any given point in excess of 0.3 ppm (volume) in any one-hour period.

Rule 13.2. No person shall cause, suffer, allow or permit any emission of sulfur dioxide which results in average exposure of sulfur oxides in excess of 0.1 ppm (volume) in any 24-hour period.

Rule 13.3. The limitations of Rules 13.1 and 13.2 shall not apply to ground level concentrations occurring on the property from which such emissions occur, provided such property from the emission point to the point of any such concentration is controlled by the person responsible for such emission.

Rule 13.4. No person shall cause, suffer, allow or permit the emission of gas containing sulfur dioxide from any new source in excess of 500 ppm (volume).

Rule 13.5. No person shall cause, suffer, allow or permit the emission of gas containing sulfur dioxide from any existing source in excess of 2000 ppm (volume).

Rule 13.6. On and after the 1st day of July, 1974, the provisions of Rule 13.5 above stated shall no longer be applicable and all air contaminant sources shall be construed as new sources for the purpose of Rule 13 of this Regulation and shall be required to meet those standards set forth in Rule 13.4 above stated.

Rule 13.7. All sampling of exhaust gases shall be conducted as specified by techniques approved by the Director. For the purposes of this rule all sulfur present in gaseous compounds and containing oxygen shall be deemed to be present as sulfur dioxide and all analyses of samples to determine the amount of sulfur dioxide in exhaust gases shall be made as specified by techniques approved by the Director. "

SECTION 60. That the Regulation be, and hereby is, further amended by adding at the conclusion of Rule 13 of Section 9 as a part of Rule 13 the following:

"Rule 13.3. Compliance with Rule 13 shall not relieve a person from the requirements of Rule 12 or from the requirements of any other rules or provisions of this Regulation."

SECTION 61. That the Regulation be, and hereby is, further amended by striking Rule 14 of Section 9 and substituting in lieu thereof the following:

#### "Rule 14 - Nuisances.

Rule 14.1. No person shall cause, suffer, allow or permit or fail to take reasonable steps to abate or terminate the discharge from any source whatsoever of air contaminants or other material which shall cause injury, detriment, nuisance; or annoyance of the public or which endanger the comfort, repose, health or safety of the public or which cause or have a tendency to cause injury or damage to business or property.

Rule 14.2. No person shall cause, suffer, allow or permit or fail to take reasonable steps to abate or terminate the discharge from any source whatsoever air contaminants or water or steam or a combination of such which cause, or combine with natural elements to cause, the reduction of visibility across any road or thoroughfare to such an extent as to cause a hazard.

Rule 14.3. Nothing in any other section of this Regulation relating to regulation of emission or pollutants shall in any manner be construed as authorizing or legalizing the creation or maintenance of a nuisance as described in this Rule 14 of this Regulation or as may otherwise be deemed by law to be a nuisance."

SECTION 62. That the Regulation be, and hereby is, further amended by striking therefrom Section 10 and substituting in lieu thereof the following:

# SECTION 10. INSTALLATION PERMIT, TEMPORARY OPERATING PERMIT, CERTIFICATE OF OPERATION AND SOLID FUEL PERMIT.

#### A. Installation Permit

- 1. No person shall construct, install, reconstruct or alter any fuel-burning, refuse burning or process or control equipment pertaining thereto until an application, together with plans and specifications applicable to the work on the process or control equipment and structures or buildings used in connection therewith, has been filed by the person or his agent in the office of, and has been approved by, the Director and an Installation Permit issued by him for such construction, installation or alteration.
- 2. The plans and specifications, submitted pursuant to Paragraph A-1 of this section, shall show the form and dimensions of the process, fuel burning, refuse burning, or control equipment, together with the description and dimensions of the building or part thereof in which such process, fuel burning, refuse burning, or control equipment is to be located, including the means provided for admitting the air for combustion processes; the character of the fuel to be used; the maximum quantity of such fuel to be burned per hour; the kind and amount of basic materials processed; the expected air contaminant emission rate; the operating requirements; the use to be made of such process, fuel burning, refuse burning or control equipment; contaminant concentration; gas volume, and gas temperature at the emission point; physical characteristics of particulate emitted, the location and elevation of the emission point relative to nearby structures, window openings etc; a flow diagram showing the equipment under consideration and its relationship to other processes, if any, and a general description of these processes; any other reasonable and pertinent information that may be required by the Director. The plans and specifications shall show that the room or premises in which fuel, refuse burning or process equipment is to be located is provided with adequate ventilation to provide sufficient air for the process and for the safety of people.
  - 3. Maintenance or repair which does not change the capacity of such process or control equipment and which does not involve any change in the method of processing or affect the emission of air pollutants therefrom, may be made without an Installation Permit.
- 4. The requirement for filing plans and specifications involving the installation, erection, construction, reconstruction, alteration, or repair of, or addition to, any fuel or refuse burning equipment or process equipment or the building of pilot plants or process, to be used or to become part of a secret process is hereby suspended upon the filing with the Bureau, in lieu of the filing of plans and specifications, of an affidavit of a responsible person to the effect that such equipment or process is to be so used. Such person shall be required to furnish bond in favor of the County and in an amount to be set by the Board. Said bond to be conditioned upon compliance with this Regulation and to provide for forfeiture upon proof of a violation of any provision of this Regulation. Provided, however, the type and emission rate of each contaminant shall in no event be deemed to be secret information subject to the protection of the provisions of this paragraph; and provided further that person claiming the protection of this paragraph shall institute and conduct a self-monitoring system and shall report the results thereof when and as

required by the Director. The suspension of the filing of such plans and specifications shall in no way relieve the person or persons responsible for the secret process from complying with all other provisions of this Regulation.

- 5. No construction, installation, reconstruction, or alteration shall be made which is not in accordance with the plans, specifications, and other pertinent information upon which the Installation Permit was issued without the written approval of the Director.
- 6. Violation of the Installation Permit shall be sufficient cause for the Director to stop all work, and he is hereby authorized to seal the installation. No further work shall be done until the Director is assured that the condition in question will be corrected and that the work will proceed in accordance with the Installation Permit.
- 7. If work is begun in violation of Installation Permit requirements, the Director may grant such permit, conditional upon removal of all faulty work. The Installation Permit fee shall be doubled in such cases. Provided, however, that this provision shall not be construed as authorizing such violation.
- 8. If the work authorized under the Installation Permit is not started within one year of the date of the Installation Permit, the permit shall become void and all fees shall be forfeited, unless an extension of time is warranted and granted by the Director.
- 9. An emergency repair other than as specified in sub-section A-3 of this Section may be made prior to the application for an Installation Permit if serious consequences may result if the repair were deferred. When such repair is made, the person concerned shall notify the Director on the first business day after the emergency occurred and file an application for an Installation Permit if directed to do so by the Director.
- 10. Upon review of the required plans and specifications, an application shall be approved or rejected within a reasonable time after it is filed in the office of the Director. Upon the approval of the application and upon the payment of the prescribed fees, the Director shall issue an Installation Permit. Issuance of an Installation Permit will not be construed to indicate compliance with the requirements of the Building Code of Hamilton County or any other regulations of Hamilton County.
- 10 (a) The permits contemplated by this Section 10 shall be for the control of pollution. This Section 10 shall apply to fuel burning equipment, refuse burning equipment, process equipment which causes emission, or any other equipment that tends to pollute the air, and to pollution control equipment, but nothing contained herein shall require application for, or issuance of, a permit for any overall manufacturing process provided permits are applied for, and obtained, for the foregoing items of equipment in the overall process.
- 11. Any person, upon receiving a rejection of an application for an Installation Permit, may modify his plans and specifications to meet the requirements of this Regulation and resubmit them to the Bureau. This procedure must be followed until approval of the application is granted.
- 12. The Director may reject any application for an Installation Permit and require further tests or information if:

- (b) The proposed emission control equipment is of a type reasonably anticipated by the Director, not to be adequate for its intended usage.
- 13. No building permit shall be issued to any person by the Building Inspector for the erection, construction, reconstruction, alteration, addition or major repair of any structure when the plans or specifications for such structure include any fuel or refuse burning equipment or process equipment until such plans and specifications have been submitted to the Director and an Installation Permit issued.
- 14. The Bureau shall have the right to enter the premises and inspect the installation in progress at any reasonable time.

#### 15. Fées (Installation Permit)

The following fee schedule shall apply to the issuance of all Installation Permits. Said fees shall be collected by the Bureau and remitted to the Fiscal Agent of the Board.

#### SCHEDULE 10 - A - I. FUEL BURNING EQUIPMENT

Fees shall be assessed based upon the design fuel consumption per unit as expressed in thousands of British Thermal Units (BTU) per hour, using gross heating values of the fuel.

1000 BTU PER HOUR	FEE
Up to 150	\$10.00
150 to 399	\$15.00
400 to 649	\$25.00
650 to 1499	\$35.00
1500 to 2499	\$45.00
2500 to 4999	\$55.00
5000 to 14999 ·	\$65.00
15000 or greater	\$75.00 + \$10.00

for each additional 1000

(NOTE: One boiler horsepower is equivalent to 33,472 BTU per hour)

### SCHEDULE 10 - A - II - INCINERATORS

Fees shall be assessed based upon the manufacturer's rated input as expressed in pounds per hour.

INPUT - POUNDS PER HOUR	_ FEE
•	
<u> </u>	\$ 10.00
200 το 599 ΄	20.00
. 600 to 999	30.00
1000 to 1999	40.00
2000 to 4999	50.00
5000 to 9999	60.00
10000 and greater	70.00 + \$10.00 for each
	additional 50 T/24 hr.

## SCHEDULE 10 - A - III - PROCESS EQUIPMENT

Fees shall be assessed based upon the process weight per hour as expressed in pounds per hour.

	INPUT PROCESS WEIGHT	_		FEE	
	POUNDS PER HOUR				
•	Up to 999 .		Ş	20.00	
	1000 to 9999 .			35.00	,
	10,000 to 49,999			50.00	
	50,000 to 149,999			65.00	
	150,000 to 499,999			80.00	
	500,000 to 999,999			95.00	
	1,000,000 and greater		1	00.00	

(NOTE: Examples of this type of equipment include: chemical processing equipment, crushing, grinding or milling equipment, metal forming equipment.)

### SCHEDULE 10 - A - IV - ODOR PRODUCING EQUIPMENT

A fee of \$40.00 per unit shall be assessed.

(NOTE: Examples of this type include: tar and asphalt kettles; road material treating plants, varnish and paint heating kettles, rendering kettles.)

#### SCHEDULE 10 - A - V - MISCELLANEOUS

Any article, machine, equipment or other contrivance which is not included in the preceding schedules shall be assessed a fee of \$40.00 per unit.

#### B. Temporary Operating Permit

1. No person shall operate or cause to be operated any new or altered fuel burning, refuse burning or process or control equipment or any equipment pertaining thereto for which an Installation Permit was required or was issued until a Temporary Operating Permit is issued by the Director. The person responsible for the installation, construction or alteration of any fuel-burning, refuse-burning or process or control equipment for which Installation Permit is required, shall give notification to the Director when the work is completed and ready for final inspection. The Director is hereby authorized to seal the equipment in operation for which Temporary Operating Permit was not obtained as required in this Regulation.

This notification to the Director shall include:

- (a) The equipment or control apparatus in consideration.
- (b) Any control equipment connected or attached to, or serving, or served by the unit unless up to date information is on file with the Bureau.
- (c) Any reasonable additional information, evidence or documentation to show that the completed work is in accord with the original plans as stipulated in Section 10-A.
- 2. Failure to operate successfully under test within the limitations and requirements of the Regulation under a Temporary Operating Permit shall constitute sufficient grounds for ordering changes in the installation before a Certificate of Operation can be granted. Responsibility for proof, and all expenses incurred in running the tests under the temporary Operating Permit shall be borne by the person owning, operating or in charge of control of such equipment, or their agents. The Director may, if in his opinion the nature of the installation in consideration of the use to which it is to be put so justified, waive the demonstration or test operation under the Temporary Operating Permit, but such waiver shall in no manner provide immunity from prosecution for violations of the requirements of the Regulation.
- 3. The Bureau shall have the right to enter the owner's premises to inspect the installation and observe any test or operation of the equipment for which a Temporary Operating Permit was issued.
- 4. A Temporary Operating Permit shall be valid for not in excess of six (6) months after the date of issue and upon the expiration of said six (6) months application for a Certificate of Operation must be made as is herein provided.

#### 5. Fees

The following fee schedules shall apply to the issuance of all Temporary Operating Permits. Said fees shall be collected by the Bureau and remitted to the Fiscal Agent of the Board. Fees shall be assessed on categories identical to those in the Installation Permit Section.

## SCHEDULE 10 - B - I - FUEL BURNING EQUIPMENT

130	0 BTU PE	R HOUR	FEE
			-
(a)	Up to	150	\$10.00
. (p)	150 to	399	15.00
(c)	400 to	649	20.00
(6)	650 to	1499	25.00
(e)	1500 to	2 499	30.00
( <del></del> )	2500 to	4999	35.00
(g)	5000 to	14999	40.00
(h)	15000 or	greater	45.00 + \$5.00
	•		For each additional 1000

### SCHEDULE 10 - B - II - INCINERATORS

INE	UT - POU	NDS PE	R HOUR	FEE	
· (a)	Up to	200		\$ 5.00	
(b)	200 to	599		10.00	
(c)	600 to	999	•	15.00	
(d)	1000 to	1999		20.00	
(e)	2000 to	4999		25.00	
(f)	5000 to	9999		30.00	
(g)	10000 and	greater		35.00 ÷ \$5.00	
				For each additiona	1 100

## SCHEDULE 10 - B - III - PROCESS EQUIPMENT

į	PUT PRO UNDS P		ESS WEIGHT HOUR	FEE .
(a)	100	to	999	\$25.00
(ਠ)	1000	to	9999	35.00
(c)	10000	to	49,999	45.00
(d)	50000	to	149,999	55.00
(e)	15.0000	to	499,999	65.00
(£)	500000	to	999,999	75.00
(g)	1,000,	000	and up	85.00 + \$15.00 for each
				additional 1,000,000

### SCHEDULE 10 - B - IV - ODOR PRODUCING EQUIPMENT

Each unit shall be assessed a fee of \$15.00.

1 Z

#### SCHEDULE 10 - B - V. - MISCELLANEOUS

Each unit shall be assessed a fee of \$15.00.

#### C. Certificate of Operation

(1) After the Temporary Operating Permit has been issued and it is demonstrated to the satisfaction of the Director that the fuel-burning, refuse-burning or process or control equipment can be operated in compliance with this Regulation, a Certificate of Operation shall be issued by the Director. Said Certificate of Operation shall be kept posted on or near the installation for which it was issued. The Certificate of Operation shall properly identify the equipment to which it pertains and shall specify the class of fuel, type of raw material used; if any, for which the equipment and appurtenances have been designed or which has been successfully used in the operating test. The owner or his agent shall be responsible for notifying the Director that equipment for which a Temporary Operating Permit has been issued has been tested and is ready for permanent operation. With such notification the owner shall submit to the Director test and operation data as required by the Director obtained during the temporary operating period for use as evidence that the equipment will operate in compliance with all provisions of the Regulation.

The Certificate of Operation shall be issued for a one (1) year period and shall be renewable annually. Application for renewal of the Certificate of Operation shall be made in writing upon forms furnished by the Bureau and shall be made not less than sixty (60) days prior to expiration of the Certificate for which renewal is sought. Disclosures of information, tests and other prerequisites to the issue of an Installation Permit, Temporary Operating Permit or Original Certificate of Operation may be required by the Director prior to issue of a renewal Certificate of Operation.

## (2) Sampling and Testing

a. Authorization. The Director is authorized to conduct or cause to be conducted by the owner any test or tests of any new or installed equipment, the operation of which, in his opinion, can be expected to result in emissions in excess of the limitations in this ordinance, or when, in his judgment, there is evidence that any such equipment is exceeding any emission limitation prescribed in said Regulation.

The Director may, at his discretion, accept certification tests submitted by the owner if, in his judgment, these tests are sufficient to determine that the limitations of this Regulation will not be exceeded.

The Director and/or a representative of the Director shall be permitted to witness any testing.

- b. Test Openings, Scaffolding and Facilities. When test(s) of existing equipment are deemed necessary by the Director and the Director elects to conduct such test himself or have his representative conduct such test, the owner shall, at his expense, provide test openings, access scaffolding and other pertinent facilities as requested by the Director. Such facilities may be either permanent or temporary, at the discretion of the owner for their provisions; and shall be suitable for determination consistent with the emission limits established in this Regulation; and shall comply with all laws and regulations concerning safe construction of, and safe practice in connection with such facilities; provided, however, that if the owner elects to provide temporary facilities then in the event future tests are desired by the Director the owner shall at his expense provide further facilities when requested by the Director.
- c. Departmental Test. Nothing in these rules and regulations concerning tests conducted by and paid for by any person or his authorized agent shall be deemed to abridge the rights of the Director or his representative to conduct separate or additional tests if he so desires on behalf of the Bureau of Air Pollution Control and at the department's expense, except as in the section of this regulation covering test openings, scaffolding and facilities.
- d. Cost of Test. The owner is liable for the cost of initial tests of any equipment and/or tests resulting from any change in equipment, methods or conditions of operation. Initial tests will include all testing performed for the purpose of demonstrating compliance with the Regulation for permits to install and/or operate. If the results of further tests performed by the Bureau show the owner to be a violator, the owner is responsible for paying all attendant cost for conducting such test. If said test(s) does not substantiate a violation of this Regulation, then the Bureau shall be responsible for paying all attendant costs for conducting said test(s) except those costs occurring for test openings, scaffolding and facilities. If the owner so elects to conduct his own test after any change in equipment, method or condition of operation, the owner, so electing, shall pay for the test(s) irrespective of their outcome. The data obtained during any such testing shall be made available to the Director and the owner.
- e. Methods and Procedures. Sampling and analytical determinations to ascertain compliance with these rules shall be made in accordance with methods and procedures acceptable to the Director of the Air Pollution Control Bureau.

(3) When a Certificate of Operation is refused, suspended or revoked, the Director is authorized to seal the process or control equipment until the owner shall have complied with the provisions of this Regulation.

#### (4) Fees

The following fee schedule shall apply to the issuance of Certificates of Operation. Said fees shall be collected by the Bureau and remitted to the Fiscal Agent of the Board. Fees shall be assessed on categories identical to those in the Installation Permit Section of this Regulation.

## SCHEDULE 10-C - I - FUEL BURNING EQUIPMENT

1000 B	TU I	PER HOUF	<u>ک</u>			FEE
Up 150 400 650 1500 2500	to to to to to	150 399 649 1499 2499	<u>.</u>			\$ 25.00 35.00 45.00 55.00 65.00 75.00 85.00
5000 15,000		14,999 greater				100.00

# SCHEDULE 10 - C - II - INCINERATORS AND CREMATORIES

INPUT - POUNDS PER HOUR	FEE
Up to 200 200 to 599 600 to 999 1000 to 1999 2000 to 4999	\$ 35.00 40.00 45.00 50.00 55.00
5000 to 9999 10,000 and greater	60.00 65.00 + \$5.00 for each additional 100

## SCHEDULE 10 - C - III - PROCESS EQUIPMENT

	OCESS WEIGHT - PER HOUR	FEE
Up to	999	\$ 45.00
1000 to	9999	60.00
10,000 to	49,999	75.00
50,000 to		90.00
150,000 an		100.00

# SCHEDULE 10 - C - IV. ODOR PRODUCING EQUIPMENT.

Each unit shall be assessed a fee of \$65.00.

# SCHEDULE 10 - C - V. MISCELLANEOUS

Each unit shall be assessed a fee of \$65.00

# FEES FOR RENEWAL OF OPERATING CERTIFICATE

# SCHEDULE 10 - C - VI. FUEL BURNING EQUIPMENT.

1000 BTU PER HOUR	FEE
up to 150°.	\$10.00
150 to 399	\$15.00
-100 to 649	\$20.00
650 to · 1,499	\$25.00
1,500 to '2,499	\$30.00
2,500 to 4,999	\$35.00
5,000 to 14,999	\$40.00
15,000 and greater	. \$45.00

## SCHEDULE 10 - C - VII. INCINERATORS

INPUT-PO	UNDS PER HOUR	FEE
, up to	200	\$ ·5.00 ′
200 to	599	\$10.00
. 600 to	999	\$15.00
1,000 to	1,999	\$20.00
2,000 to	4,999	\$25.00
5,000 to	9,999	\$30.00
10,000 and	greater	\$35.00

## SCHEDULE 10 - C - VIII. PROCESS EQUIPMENT

INPUT PROCESS WEIGHT -	FEE
POUNDS PER HOUR	
up to 999	\$25.00
1,000 to 9,999	\$35 <b>.</b> 00
10,000 to 49,999	\$45.00
50,000 to 149,999	\$55.00
150,000 to 499,999	\$65.00
500,000 to 999,999	\$75.00
1,000.000 and greater	\$85.00

# SCHEDULE 10 - C - IX. ODOR PRODUCING EQUIPMENT

Each unit shall be assessed a fee of \$25.00.

## SCHEDULE 10 - C - X. MISCELLANEOUS

Each unit shall be assessed a fee of \$25.00.

#### D. Fossil Fuel Permits

This section shall apply to all persons who sell, deliver, or distribute fossil fuel as defined in this Regulation for use in Hamilton County.

- (1) No person shall sell, deliver, or distribute fossil fuel until he shall have obtained a Fossil Fuel Dealer's License. Application for the license required hereunder shall be made on a form prescribed by the Director. The Director shall act upon the application within ten (10) days after it has been filed, and after the proper fee, provided below, has been paid. Upon approval by the Director the license shall be issued forthwith. The person holding said license shall be responsible for any fuel transported in any of his vehicles in violation of this Regulation.
- (2) All fossil fuels sold, delivered or distributed for use in Hamilton County shall be in conformity with the provisions of this Regulation.
- (3) The person holding a Fossil Fuel Dealer's License shall display the license number in a prominent manner upon his vehicle or vehicles used in the transportation, delivery, or distribution of fossil fuels.
- (4) The Director or his representative upon proper identification may detain and inspect any vehicle used on a public highway for the sale, delivery, or distribution of fossil fuel, which vehicle is at a stop, and may examine the fuel and ascertain its destination and other pertinent information by examination of the weigh slips or otherwise:
- (5) The Director or his representative may examine the weigh bills for all fuels delivered to all fossil fuel dealers by any means of transportation.
- (6) Fees. The Bureau shall collect a fee of \$15.00 pursuant to the issuance of a Fossil Fuel Dealer's License, which license shall be for a period of one (1) year and shall be renewable annually.

#### E. General Requirements

- (1) On and after the 14th day of October, 1972, no person shall operate or cause to be operated any existing fuel-burning, refuse-burning or process or control equipment or any equipment pertaining thereto which is subject to the provisions of this Regulation unless and until a Certificate of Operation or an annual renewal thereof is issued to and validly outstanding for said equipment. Said Certificate of Operation shall be kept posted at or near the installation for which it was issued. Application for a Certificate of Operation to be issued to existing equipment shall be made not later than the 1st day of July, 1972, and there shall be filed with and in support of said application all documents, information, reports, and records and other prerequisites which are required by this section to be filed with and in support of an application for Installation Permits, Temporary Operating Permits and Certificates of Operation as hereinabove set forth.
- (2) The issuance by the Director of any Installation Permit, Operating Permit, Certificate of Operation, or renewal thereof, shall not be held to exempt the person to whom the permit or certificate was issued or the person who is in possession of the same, or any other person subject to this Regulation from prosecution for any violation of any provisions of this Regulation, or from action under any other provisions of this Regulation.

- (3) No person shall cause, suffer, allow or permit the operation of any equipment or installation subject to the provisions of this Regulation in violation of an authorized seal of said equipment or installation.
- (4) The provisions of this Section 10 shall not apply to fuel burning equipment used exclusively for heating the dwellings of less than three families, nor to equipment for burning gas, or number 1 or number 2 fuel oil, nor to internal combustion engines.
- (5) Duplicate permits may be issued by the Director if notification is made by the person responsible within ten (10) days after the loss or destruction of the original certificate. A fee of \$3.00 shall be charged for issuing a duplicate permit.
- (6) The schedules of fees for permits for Fuel Burning Equipment, Incinerators and Crematories, and Process Equipment are to be based upon rated design input of said equipment or the maximum operational input, whichever is larger.
- (7) In no event shall any fee for Installation Permit, Temporary Operating Permit, or Certificate of Operation exceed the amount of One Hundred (\$100.00) Dollars.

SECTION 63. That the Regulation be, and hereby is, further amended by striking therefrom Section 11 and substituting in lieu thereof the following:

FF

"Section 11. Charges for Technical Reports, Information, circulars, reports of technical work, and other reports prepared by the Air Pollution Control Bureau when supplied to other governmental agencies or individuals or groups requesting copies of the same may be charged for by the Bureau in a sum not to exceed the costs of preparation and distribution of such documents."

SECTION 64. That the Regulation be, and hereby is, further amended by striking therefrom Section 12 and substituting in lieu thereof the following:

#### "SECTION 12. RECORDS.

Section 12-A. The Director shall keep in the office of the Bureau all applications required under the Regulation, and a complete record thereof, including a record of all permits and certificates issued. The Director shall keep a record on all official business of the Bureau and complaints and generally of the work done by the Bureau. All such records shall be open for inspection by the public at all reasonable times; provided, however, that such records or other information of a confidential nature voluntarily furnished pursuant to Section 8 shall receive the protection provided by Section 8.

Section 12-B. The Director may at any time require the person responsible for a source of emission subject to the provisions of this Regulation to record, maintain and keep records relative to the operation of the source and the emissions from the source, and may further request from such person such information, analyses or specifications as will disclose the nature, extent, quantity and debris of air contaminants as may be emitted by such source."

SECTION 65. That the Regulation be, and hereby is, further amended by striking therefrom Section 13 and substituting in lieu thereof the following:

#### "SECTION 13. ENTRY AND SEARCH WARRANTS

In the performance of their duties, the Director and other employees of the Bureau are hereby authorized to enter upon and into premises or buildings with permission of the owner or occupant thereof to make inspection of the premises or building, to collect and preserve evidence of all facts of violation of these regulations, or to perform any duty imposed upon them by this Regulation.

Alternatively, the Director or other employees of the Bureau or any other law enforcement officer may obtain a search warrant from the State Court of Hamilton County, Tennessee, as other search warrants are issued upon a showing of probable cause to believe that the provisions of this Regulation or the rules and regulations thereof have been or are being violated, and may thereafter enter upon or into the premises or buildings and obtain, collect and preserve evidence or perform any duty imposed upon them by this Regulation."

SECTION 66. That the Regulation be, and hereby is, further amended by striking Section 14 and substituting in lieu thereof the following:

#### "SECTION 14. GENERAL PROVISIONS

Section 14-A. Any owner, operator or other person responsible for any permanently discontinued or dismantled equipment coming under the jurisdiction of this Regulation shall report to the Bureau within thirty (30) days the permanent discontinuance or dismantlement of such equipment, and to surrender any outstanding permit or the certificate of operation thereon.

Section 14-B. Upset conditions, breakdowns or scheduled maintenance. Emissions exceeding any of the limits established in this Regulation as a direct result of upset conditions in or breakdown of any air pollution control equipment or related operating equipment, as a direct result of the shutdown of such equipment for scheduled maintenance, shall not be deemed to be in violation of the rules establishing such limits, providing all the requirements of this Section 14 are met.

Section 14-C. For scheduled maintenance, a report shall be submitted at least 24 hours prior to shutdown, and for upset conditions or breakdown, a report shall in any case be made to the Bureau not later than the first business day after the occurrence.

Section 14-D. The owner, operator, or other person responsible for emission caused by upset conditions or breakdowns shall, with all practicable speed, initiate and complete appropriate reasonable action to correct the conditions causing such emissions to exceed such limits; to reduce the frequency of occurrence of such conditions; to minimize the amount by which said limits are exceeded; and to minimize the length of time for which said limits are exceeded; and shall, upon request of the Director, submit to him a full report of such scheduling and nature of the actions to be taken pursuant to this section.

Section 14-E. Separation of Emission's. If air contaminants from a single source are emitted through two or more emission points, the total emitted quantity of any contaminant, limited in this Regulation, cannot exceed the quantity which would be the allowable emission through a single emission point, and the

total emitted quantity of any such air contaminant shall be taken as the product of the highest concentration measured in any of the emission points and the exhaust gas volume through all emission points, unless the person responsible for the source proves the correct total emitted quantity to be within the limits established by this Regulation.

Section 14-F. Combination of contaminants prior to emission. If air contaminants from two or more sources are combined prior to emission and there are adequate and reliable means reasonably susceptible to confirmation and use by the Director for establishing a separation of the components of the combined emission to indicate the nature, extent, quantity and degree of emission arising from each such source, this Regulation shall apply to each source separately.

Section 14-G. Inseparable combination of contaminants prior to emission. If air contaminants from two or more sources are combined prior to emission and combined emissions cannot be separated according to the requirements of Section 14-F, this Regulation shall be applied to the combined emission as if it originated in a single source subject to the most stringent limitations and requirements placed by this Regulation on any of the sources whose air contaminants are so combined."

SECTION 67. That the Regulation be, and hereby is, further amended by striking Section 16 and substituting in lieu thereof the following:

#### "SECTION 16. TRANSFER OF INSTALLED EQUIPMENT

The physical transfer of any installed equipment to a different or another location requiring new installation shall cause said equipment to be reclassified as 'new equipment'."

SECTION 68. That the Regulation be, and hereby is, further amended by striking Section 18 and substituting in lieu thereof the following:

#### "SECTION 18. RIGHT TO FILE ABATEMENT SUITS

Nothing in this Regulation shall be construed to impair the right of the County Council or the County Attorney to file appropriate suits to abate a nuisance involving air pollution or to prosecute anyone for creating a nuisance or allowing a nuisance to continue or permitting a nuisance to exist. The Board, with the approval of the County Attorney, may in the name of the County institute action to abate a nuisance."

SECTION 69. That the Regulation be, and hereby is, further amended by striking from Section 19 the language: "Each hour of violation shall constitute a separate offense" and substituting in lieu thereof the following:

"Each separate violation shall constitute a separate offense and upon a continuing violation each hour of violation shall constitute a separate offense."

SECTION 70. That the Regulation be, and hereby is, further amended by striking from Paragraph A of Section 20 the word: "effect" and substituting in lieu thereof the word:

"affect"

SECTION 71. That the Regulation be, and hereby is, further amended by striking from Paragraph B of Section 20 the word: "work" and substituting in lieu thereof the word:

"works"

SECTION 72. That the Regulation, as previously adopted and as is here amended, be construed to be cumulative in its effect, and it is here declared to be the legislative intent that compliance with any one or more provisions of the Regulation or rules thereof shall not be construed as a defense for non-compliance with any other applicable provisions of the Regulation or rules thereof.

SECTION 73. That the Regulation as is here amended shall take effect two weeks from and after its passage, the public welfare requiring it. Except as specifically provided for the postponement of certain deadlines to the 1st day of January, 1971, the passage of this Regulation shall in no way postpone or delay those actions required of persons subject to the Regulation, nor shall the passage of this amending Regulation operate as a postponement of the effective date of the Regulation which is here amended.

SECTION 74. If any section; subsection, sentence, or clause of this regulation should become adjudged invalid, such adjudication shall not affect the validity of the regulation as a whole or of any section, subsection, sentence, or clause hereof not adjudged invalid.

Member of the County Council

Action taken

#### <u>OCTOBER TERM 1970</u>

STATE OF TENNESSEE )

COUNTY OF HAMILTON )

A Committee of the State of

WEDNESDAY, OCTOBER 7, 1970

BE IT REMEMBERED, That on this the 7th day of October, 1970, a Regular Meeting of the County Council was begun and held at the Courthouse, in the City of Chattanooga, when the following proceedings were had, to-wit:-

Present and presiding, the Honorable Chester L. Frost, Chairman.

The County Court Clerk called the Roll of the County Council, and the following, constituting a Quorum, answered to their names: Councilman Long, Councilman Mayfield, Councilman Newell, Councilman Wilson and Judge Frost. Total present-5. Absent-0.

Reverend Herbert Broadwater, Jr. was Chaplain for the day.

ON MOTION of Councilman Mayfield, seconded by Councilman Wilson, to dispense with the reading of the Minutes of the previous meeting, treat same as read, approved, made a matter of record and filed. The foregoing Motion was unanimously Adopted by Acclamation. Total present-5. Absent-0.

RESOLUTION-TITLE A RESOLUTION TO AMEND A REGULATION ENTITLED: "A REGULATION FOR AIR CONSERVATION AND THE PREVENTION: ABATEMENT AND CONTROL OF AIR POLLUTION; CREATING AN AIR POLLUTION CONTROL AUTHORITY AND PRESCRIBING ITS POWERS AND DUTIES; AND ESTABLISHING STANDARDS, RULES AND REGULATIONS FOR THE ABATEMENT AND CONTROL OF AIR POLLUTION AND PROVIDING PENALTIES FOR VIOLATIONS THEREOF."

(FOR PHOTOSTAT OF RESOLUTION SEE PAGES 1A THROUGH 1-JJ)

ON MOTION of Councilman Wilson, seconded by Councilman Mayfield, the foregoing Resolution was unanimously Adopted on a Roll Call vote, with the following members of the County Council being present and voting "Aye": Councilman Long, Councilman Mayfield, Councilman Newell, Councilman Wilson and Judge Frost. Total present-5. Absent-0.

ON MOTION of Judge Frost, seconded by Councilman Mayfield, to defer until the first meeting in November, which will be November 4th, any action on an appeal from the Planning Commission for a conditional permit to move and store explosives at Ooltewah, Tennessee. The foregoing Motion was unanimously Adopted by Acclamation. Total present-5.

RESOLUTION-TITLE STANDARDS FOR SELECTION AND TRAINING OF POLICE OFFICERS AND DEPUTY SHERIFFS IN ACCORDANCE WITH CHAPTER 575, PUBLIC ACTS OF 1970.

BE IT RESOLVED, BY THE COUNTY COUNCIL OF HAMILTON COUNTY, TENNESSEE, IN SESSION ASSEMBLED:-

WHEREAS, The Hamilton County Council along with Sheriff H. Q. Evatt recognize the need for having qualified personnel in the law enforcement agency of this jurisdiction, and having reviewed the requirements set out in Chapter 575, Public Acts of the State of

#### OCTOBER TERM 1970

Tennessee, and the standards and minimum curriculum requirement for training police recruits, as established by the Tennessee Law Enforcement Planning Commission, believe it is necessary that said standards be approved.

NOW, THEREFORE, BE IT RESOLVED, that Hamilton County, Tennessee does hereby adopt and approve said standards.

/s/ Frank Newell
MEMBER OF THE COUNTY COUNCIL

ON MOTION of Councilman Newell, seconded by Councilman Long, the foregoing Resolution was unanimously Adopted on a Roll Call vote, with the following members of the County Council being present and voting "Aye": Councilman Long, Councilman Mayfield, Councilman Newell, Councilman Wilson and Judge Frost. Total present-5. Absent-0.

RESOLUTION-TITLE-TO DECLARE HARLEY LANE A DISTRICT ROAD.

BE IT RESOLVED, BY THE COUNTY COUNCIL OF HAMILTON COUNTY, TENNESSEE, IN SESSION ASSEMBLED:-

THAT, Harley Lane extending from Eller Road in an Easterly and Southerly direction 0.11 of a mile to a turn around be declared a District Road Second Class.

The above named road is in the Second Civil District in Harley Subdivision, has a 50' right-of-way, a 4" stone base, a 2" plant mix pavement with asphalt curbs and was built by Stein Construction Company for the developer, Martin McNabb.

BE IT FURTHER RESOLVED, that this Resolution take effect from and after its passage, the public welfare requiring it.

/s/ Luke Wilson
MEMBER OF THE COUNTY COUNCIL

RESOLUTION-TITLE-TO DECLARE NEWMAN GREEN LANE A DISTRICT ROAD.

BE IT RESOLVED, BY THE COUNTY COUNCIL OF HAMILTON COUNTY, TENNESSEE, IN SESSION ASSEMBLED:-

THAT, Newman Green Lane extending from the end of the present District Road in a Northwardly direction 0.20 of a mile to a dead end be declared a District Road Fifth Class.

The above named road is in the Third Civil District, above Soddy, has a 50' right-of-way and is an old chirt road.

BE IT FURTHER RESOLVED, that this Resolution take effect from and after its passage, the public welfare requiring it.

/s/ Luke Wilson
MEMBER OF THE COUNTY COUNCIL

ON MOTION of Councilman Wilson seconded by Councilman Mayfield, the foregoing two (2) Resolutions were unanimously Adopted by Acclamation. Total present-5. Absent-0.

RESOLUTION-TITLE-TO ABANDON A DRAINAGE EASEMENT BETWEEN TWO LOTS.

BE IT RESOLVED, BY THE COUNTY COUNCIL OF HAMILTON COUNTY, TENNESSEE, IN SESSION ASSEMBLED:-

That, due to one owner buying Lots 5 & 6 in Bonds Terrace Subdivision and desiring to build a house across the original line between these two lots, the 10 foot drainage easement astride this line be abandoned since it is not needed for drainage purposes.

BE IT FURTHER RESOLVED, That this Resolution take effect from and after its passage, the public welfare requiring it.

/s/ Frank Newell
MEMBER OF THE COUNTY COUNCIL

ON MOTION of Councilman Newell, seconded by Councilman Mayffeld, the foregoing Resolution was unanimously Adopted by Acclamation. Total present-5. Absent-0.

a semi graniera

RESOLUTION-TITLE-AUTHORITY TO GRANT TEN THOUSAND DOLLARS (\$10,000.00) MAXIMUM EXEMPTION FROM TAXES ON THE PROPERTY OF JAMES M. MOORE IN ACCORDANCE WITH TENNESSEE CODE ANNOTATED 67-509 WITH AMENDMENTS ADDING EXEMPTIONS TO DISABLED VETERANS, AND TO VOID RESOLUTION DATED APRIL 2, 1969.

WHEREAS, James M. Moore is a disabled U. S. Marine Corps veteran having suffered loss of his right eye, loss of his right foot and loss of use of his left leg during war-time service; and

WHEREAS, Tennessee Code 67-509 provides that such disabled veterans may have a tax exemption on real property up to and including the value of \$10,000.00; and

WHEREAS, the County Council adopted a Resolution on April 2, 1969, granting Mr. Moore such exemption on his home in the Second Civil District of Hamilton County, Tennessee, being Lot 1, Erwin Acres sub-division, as recorded in Book 1787, page 448 in the Register's office, the address being 804 Kay Circle, Chattanooga, Tennessee; and

WHEREAS, Mr. Moore sold this property in May of 1970, to Virgil H. Davis and wife Judy Davis, and has purchased other property in the Second Civil District.

NOW, THEREFORE, BE IT RESOLVED by the Hamilton County Council in session assembled that James M. Moore be and hereby is granted a real estate exemption of \$10,000.00 on his property located in the Second Civil District of Hamilton County, Tennessee, being a part of the Northeast quarter of a Section One (1), Township One (1) south, arranged two (2), west of the basis line in the Ocoee District, as recorded in Book 1907, page 144, in the Register's Office of Hamilton County.

BE IT FURTHER RESOLVED, that Lot 1, Erwin Acres sub-division, as recorded in Book 1787, page 448 and subsequently recorded by Virgil H. Davis and wife Judy Davis be restored to the tax rolls, assessed accordingly, and the Resolution dated April 2, 1969, be and hereby is rescinded.

This Resolution is to take effect upon its passage, the public welfare requiring it.

/s/ Luke Wilson
MEMBER OF THE COUNTY COUNCIL

#### OCTOBER TERM 1970

ON MOTION of Councilman Wilson, seconded by Councilman Long; the foregoing Resolution was unanimously Adopted on a Roll Call vote, with the following members of the County Council being present and voting "Aye": Councilman Long; Councilman Mayfield, Councilman Newell, Councilman Wilson and Judge Frost. Total present-5. Absent-0.

RESOLUTION-TITLE-ACCEPTING BID OF FORREST CATE FORD, INC. FOR SEVEN (7) NEW 1971 MODEL AUTOMOBILES FOR THE SHERIFF'S DEPARTMENT IN THE AMOUNT OF \$19,868.97.

BE IT RESOLVED, BY THE COUNTY COUNCIL OF HAMILTON COUNTY, TENNESSEE, IN SESSION ASSEMBLED:-

WHEREAS, in response to public advertisement bids were received for the purchase of seven new 1971 model automobiles and,

WHEREAS, the bid of Forrest Cate Ford, Inc. was considered the lowest and best bid received.

NOW THEREFORE BE'IT RESOLVED BY THE COUNTY COUNCIL OF HAMILTON COUNTY, TENNESSEE IN SESSION ASSEMBLED: That the Purchasing Agent is hereby authorized to accept the bid of Forrest Cate Ford, Inc. for seven (7) new 1971 model automobiles in the amount of \$19.868.97.

Same to be paid out of County General Fund.

BE IT FURTHER RESOLVED: That this resolution take effect from and after its passage, the public welfare requiring it.

/s/ Frank Newell
MEMBER OF THE COUNTY COUNCIL

ON MOTION of Councilman Newell, seconded by Councilman Long, the foregoing Resolution was unanimously Adopted on a Roll Call vote, with the following members of the County Council being present and voting "Aye": Councilman Long, Councilman Mayfield, Councilman Newell, Councilman Wilson and Judge Frost. Total present-5. Absent-0.

RESOLUTION-TITLE-ACCEPTING BID OF ALLISON MOTOR & EQUIPMENT COMPANY FOR (3) 1971 GMC ½ ton PICK-UP TRUCKS FOR THE HIGHWAY AND MAINTENANCE DEPARTMENTS IN THE AMOUNT OF \$7296.00.

BE IT RESOLVED, BY THE COUNTY COUNCIL OF HAMILTON COUNTY, TENNESSEE, IN SESSION ASSEMBLED:-

whereas, in response to public advertisement bids were received for the purchase of (3) 1971 GMC 1/2 ton Pick-up Trucks and,

WHEREAS, the bid of Allison Motor & Equipment Company was considered the lowest and best bid received.

NOW THEREFORE BE IT RESOLVED BY THE COUNTY COUNCIL OF HAMILTON COUNTY,

TENNESSEE IN SESSION ASSEMBLED: That the Purchasing Agent is hereby authorized to

accept the bid of Allison Motor & Equipment Company for (3) 1971 GMC 1/2 ton Pick-up Trucks
in the amount of \$7296.00.

Same to be paid out of County General Fund.

#### <u>OCTOBER TERM 1970</u>

BE IT FURTHER RESOLVED: That this resolution take effect from and after its passage, the public welfare requiring it.

The first that the second

/s/ Frank Newell
MEMBER OF THE COUNTY COUNCIL

ON MOTION of Councilman Newell, seconded by Councilman Long, the foregoing Resolution was unanimously Adopted on a Roll Call vote, with the following members of the County Council being present and voting "Aye": Councilman Long, Councilman Mayfield, Councilman Newell, Councilman Wilson and Judge Frost. Total present-5. Absent-0.

RESOLUTION-TITLE-ACCEPTING BID OF FORREST CATE FORD, INC. FOR ONE (1) 1971 ONE TON RATED PANEL VAN TRUCK FOR THE MAINTENANCE DEPARTMENT IN THE AMOUNT OF \$2521.17.

BE IT RESOLVED, BY THE COUNTY COUNCIL OF HAMILTON COUNTY, TENNESSEE, IN SESSION ASSEMBLED:

WHEREAS, in response to public advertisement bids were received for the purchase of one panel truck and,

WHEREAS, the bid of Forrest Cate Ford, Inc. was considered the lowest and best bid received.

NOW THEREFORE BE IT RESOLVED BY THE COUNTY COUNCIL OF HAMILTON COUNTY,

TENNESSEE IN SESSION ASSEMBLED: That the Purchasing Agent is hereby authorized to accept
the bid of Forrest Cate Ford, Inc. for one (1) 1971 One Ton rated Panel Van Truck in the
amount of \$2521.17.

Same to be paid out of County General Fund.

the first of the control of the control of the control of the control of the control of the control of the control of the control of the control of the control of the control of the control of the control of the control of the control of the control of the control of the control of the control of the control of the control of the control of the control of the control of the control of the control of the control of the control of the control of the control of the control of the control of the control of the control of the control of the control of the control of the control of the control of the control of the control of the control of the control of the control of the control of the control of the control of the control of the control of the control of the control of the control of the control of the control of the control of the control of the control of the control of the control of the control of the control of the control of the control of the control of the control of the control of the control of the control of the control of the control of the control of the control of the control of the control of the control of the control of the control of the control of the control of the control of the control of the control of the control of the control of the control of the control of the control of the control of the control of the control of the control of the control of the control of the control of the control of the control of the control of the control of the control of the control of the control of the control of the control of the control of the control of the control of the control of the control of the control of the control of the control of the control of the control of the control of the control of the control of the control of the control of the control of the control of the control of the control of the control of the control of the control of the control of the control of the control of the control of the control of the control of the control of the control of the control of the control of the cont

BE IT FURTHER RESOLVED: That this resolution take effect from and after its passage, the public welfare requiring it.

/s/ Frank Newell
MEMBER OF THE COUNTY COUNCIL

ON MOTION of Councilman Newell, seconded by Councilman Long, the foregoing Resolution was unanimously Adopted on a Roll Call vote, with the following members of the County Council being present and voting "Aye": Councilman Long, Councilman Mayfield, Councilman Newell, Councilman Wilson and Judge Frost. Total present-5. Absent-0.

RESOLUTION-TITLE-AUTHORITY TO ACCEPT OFFER OF DEWITT T. SNEED, JR. AND WIFE, NANCY ELIZABETH SNEED TO PURCHASE LOT 11, WARD 15, ENGERTS S. IDLEWILD, REEVES TAX #107-8-2, AS SHOWN IN PLAT BOOK 9, PAGE 6, IN THE REGISTER'S OFFICE OF HAMILTON COUNTY, TENNESSEE IN THE AMOUNT OF \$251.00.

BE IT RESOLVED, BY THE COUNTY COUNCIL OF HAMILTON COUNTY, TENNESSEE, IN SESSION ASSEMBLED:-

WHEREAS, Lot 11, Ward 15, Engerts S. Idlewild, Reeves Tax #107-8-2, as shown in Plat Book 9, Page 6, in the Register's Office of Hamilton County, Tennessee was purchased by Hamilton County and the City of Chattanooga on account of unpaid taxes; and

WHEREAS, said property has been appraised at a value of \$250.00; and WHEREAS, The Mayor and Commissioners of the City of Chattanooga have approved

an offer of \$251.00 from Dewitt T. Sneed, Jr. and wife, Nancy Elizabeth Sneed.

NOW, THEREFORE, BE IT RESOLVED, that the said offer of \$251.00 be approved and the County Judge be authorized to join in a quitclaim deed of conveyance in accordance with the terms of said offer, subject to the redemption laws of the State of Tennessee.

BE IT FURTHER RESOLVED, that Hamilton County and the City of Chattanooga is authorized to proceed with the closing of the transaction and the collection of the consideration and after paying the State its share of the taxes, court costs and expenses of the sale, disburse the balance pro rata, based on the tax rates between the City of Chattanooga and Hamilton County.

BE IT FURTHER RESOLVED, that this Resolution take effect from and after its passage, the public welfare requiring it.

/s/ Jack D. Mayfield
MEMBER OF THE COUNTY COUNCIL

RESOLUTION-TITLE-AUTHORITY TO ACCEPT OFFER OF CARL L. GIBSON TO PURCHASE LOT 22, WARD 12, MARTIN'S ADD OF GLASS FARM, REEVES TAX #20-7-9, AS SHOWN IN PLAT BOOK 1, PAGE 40, IN THE REGISTER'S OFFICE OF HAMILTON COUNTY, TENNESSEE IN THE AMOUNT OF \$201.00.

BE IT RESOLVED, BY THE COUNTY COUNCIL OF HAMILTON COUNTY, TENNESSEE, IN SESSION ASSEMBLED:-

WHEREAS, Lot 22, Ward 12, Martin's Add of Glass Farm, Reeves Tax #20-7-9, as shown in Plat Book 1, Page 40, in the Register's Office of Hamilton County, Tennessee was purchased by Hamilton County and the City of Chattanooga on account of unpaid taxes; and

WHEREAS, said property has been appraised at a value of \$200.00; and

WHEREAS, The Mayor and Commissioners of the City of Chattanooga have approved an offer of \$201.00 from Carl L. Gibson.

NOW, THEREFORE, BE IT RESOLVED, that the said offer of \$201.00 be approved and the County Judge be authorized to join in a quitclaim deed of conveyance in accordance with the terms of said offer, subject to the redemption laws of the State of Tennessee.

BE IT FURTHER RESOLVED, that Hamilton County and the City of Chattanooga is authorized to proceed with the closing of the transaction and the collection of the consideration and after paying the State its share of the taxes, court costs and expenses of the sale, disburse the balance pro rata, based on the tax rates between the City of Chattanooga and Hamilton County.

BE IT FURTHER RESOLVED, that this Resolution take effect from and after its passage, the public welfare requiring it.

/s/ Jack D. Mayfield

MEMBER OF THE COUNTY COUNCIL

RESOLUTION-TITLE-AUTHORITY TO ACCEPT OFFER OF FRANK

L. RAYMORE TO PURCHASE LOTS 9 THROUGH 13, CHATTANOOGA

LAND COMPANY, DIVISION #4, WARD 14, REEVES TAX #53-2-26,

AS SHOWN IN PLAT BOOK 8, PAGE 2, IN THE REGISTER'S OFFICE

OF HAMILTON COUNTY, TENNESSEE IN THE AMOUNT OF \$400.00.

BE IT RESOLVED, BY THE COUNTY COUNCIL OF HAMILTON COUNTY, TENNESSEE, IN SESSION ASSEMBLED:-

WHEREAS, Lots 9 through 13, Chattanooga Land Company, Division #4, Ward 14, Reeves Tax #53-2-26, as shown in Plat Book 8, Page 2, in the Register's Office of Hamilton County, Tennessee was purchased by Hamilton County and the City of Chattanooga on account of unpaid taxes; and

WHEREAS, said property has been appraised at a value of \$400.00; and WHEREAS, The Mayor and Commissioners of the City of Chattanooga have approved an offer of \$400.00 from Frank L. Raymore.

NOW, THEREFORE, BE IT RESOLVED, that the said offer of \$400.00 be approved and the County Judge be authorized to join in a quitclaim deed of conveyance in accordance with the terms of said offer, subject to the redemption laws of the State of Tennessee.

BE IT FURTHER RESOLVED, that Hamilton County and the City of Chattanogga is authorized to proceed with the closing of the transaction and the collection of the consideration and after paying the State its share of the taxes, court costs and expenses of the sale, disburse the balance pro rata, based on the tax rates between the City of Chattanooga and Hamilton County.

BE IT FURTHER RESOLVED, that this Resolution take effect from and after its passage, the public welfare requiring it.

/s/ Jack D. Mayfield
MEMBER OF THE COUNTY COUNCIL

RESOLUTION-TITLE-AUTHORITY TO ACCEPT OFFER OF CARL L. GIBSON TO PURCHASE LOTS SOUTH 50 OF 3, WARD 18, A. M. JOHNSON EST. PLAN, REEVES TAX # 171-1-15, AS SHOWN IN PLAT BOOK 12, PAGE 51, IN THE REGISTER'S OFFICE OF HAMILTON COUNTY, TENNESSEE, IN THE AMOUNT OF \$101.00.

BE IT RESOLVED, BY THE COUNTY COUNCIL OF HAMILTON COUNTY, TENNESSEE, IN SESSION ASSEMBLED:-

WHEREAS, Lot South 50 of 3, Ward 18, A. M. Johnson Est. Plan, Reeves Tax #171-1-15, as shown in Plat Book 12, Page 51, in the Register's Office of Hamilton County,

Tennessee was purchased by Hamilton County and the City of Chattanooga on account of unpaid taxes; and

WHEREAS, said property has been appraised at a value of \$100.00; and WHEREAS, The Mayor and Commissioners of the City of Chattanooga have approved an offer of \$101.00 from Carl L. Gibson.

NOW, THEREFORE, BE IT RESOLVED, that the said offer of \$101.00 be approved and the County Judge be authorized to join in a quitclaim deed of conveyance in accordance with the terms of said offer, subject to the redemption laws of the State of Tennessee.

BE IT FURTHER RESOLVED, that Hamilton County and the City of Chattanooga is authorized to proceed with the closing of the transaction and the collection of the consideration and after paying the State its share of the taxes, court costs and expenses of the sale, disburse the balance pro rata, based on the tax rates between the City of Chattanooga and Hamilton County.

BE IT FURTHER RESOLVED, that this Resolution take effect from and after its passage, the public welfare requiring it.

/s/ Jack D. Mayfield
MEMBER OF THE COUNTY COUNCIL

#### 

RESOLUTION-TITLE-AUTHORITY TO ACCEPT OFFER OF WILLIAM

H. LEWIS, SR., TO PURCHASE REEVES TAX #184-1-3, BEING

4 ACRES MORE OR LESS AND BORDERING ON THE TENNESSEE
GEORGIA STATE LINE IN ST. ELMO, AS SHOWN IN PLAT BOOK

J 19, PAGE 31, IN THE REGISTER'S OFFICE OF HAMILTON

COUNTY, TENNESSEE IN THE AMOUNT OF \$304.00.

BE IT RESOLVED, BY THE COUNTY COUNCIL OF HAMILTON COUNTY, TENNESSEE, IN SESSION ASSEMBLED: -

WHEREAS, Reeves Tax #184-1-3, being 4 acres more or less and bordering on the Tennessee-Georgia State Line in St. Elmo, as shown in Plat Book J 19, Page 31, in the Register's Office of Hamilton County, Tennessee was purchased by Hamilton County and the City of Chattanooga, Tennessee on account of unpaid taxes; and

WHEREAS, said property has been appraised at a value of \$300.00; and WHEREAS, The Mayor and Commissioners of the City of Chattanooga have approved an offer of \$304.00 from William H. Lewis, Sr.

NOW, THEREFORE, BE IT RESOLVED, that the said offer of \$304.00 be approved and the County Judge be authorized to join in a quitclaim deed of conveyance in accordance with the terms of said offer, subject to the redemption laws of the State of Tennessee.

BE IT FURTHER RESOLVED, that Hamilton County and the City of Chattanooga is authorized to proceed with the closing of the transaction and the collection of the consideration and after paying the State its share of the taxes, court costs and expenses of the sale, disburse the balance pro rata, based on the tax rates between the City of Chattanooga and Hamilton County.

BE IT FURTHER RESOLVED, that this Resolution take effect from and after its passage, the public welfare requiring it.

/s/ Jack D. Mayfield
MEMBER OF THE COUNTY COUNCIL

RESOLUTION-TITLE-AUTHORITY TO ACCEPT OFFER OF Z. T. CRISP AND WIFE, FRANCES CRISP TO PURCHASE LOT 440, EAST HIGHLANDS, WARD 2, REEVES TAX #44C-11-16, AS SHOWN IN PLAT BOOK.8, PAGE 26, IN THE REGISTER'S OFFICE OF HAMILTON COUNTY, TENNESSEE IN THE AMOUNT OF \$300.00.

BE IT RESOLVED, BY THE COUNTY COUNCIL OF HAMILTON COUNTY, TENNESSEE, IN SESSION ASSEMBLED: -

WHEREAS, Lot 440, East Highlands, Ward 2, Reeves Tax #44C-11-16, as shown in Plat Book 8, Page 26, in the Register's Office of Hamilton County, Tennessee was purchased by Hamilton County and the City of Chattanooga on account of unpaid taxes; and

WHEREAS, said property has been appraised at a value of \$300.00; and WHEREAS, The Mayor and Commissioners of the City of Chattanooga have approved an offer of \$300.00 from Z. T. Crisp and wife, Frances Crisp.

NOW, THEREFORE, BE IT RESOLVED, that the said offer of \$300.00 be approved and the County Judge be authorized to join in a quitclaim deed of conveyance in accordance with the terms of said offer, subject to the redemption laws of the State of Tennessee.

BE IT FURTHER RESOLVED, that Hamilton County and the City of Chattanooga is

### <u>OCTOBER TERM 1970</u>

authorized to proceed with the closing of the transaction and the collection of the consideration and after paying the State its share of the taxes, court costs and expenses of the sale, disburse the balance pro rata, based on the tax rates between the City of Chattanooga and Hamilton County.

BE IT FURTHER RESOLVED, that this Resolution take effect from and after its passage, the public welfare requiring it.

/s/ Jack D. Mayfield
MEMBER OF THE COUNTY COUNCIL

RESOLUTION-TITLE-AUTHORITY TO ACCEPT OFFER OF WILMA LOUISE BUSH TO PURCHASE LOT 31, BLOCK 2, WARD 18, JOHNSON, S REVISED ADDITION TO ST. ELMO, REEVES TAX #171-14-3, AS SHOWN IN PLAT BOOK 5, PAGE 6, IN THE REGISTER'S OFFICE OF HAMILTON COUNTY, TENNESSEE IN THE AMOUNT OF \$350.00.

BE IT RESOLVED, BY THE COUNTY COUNCIL OF HAMILTON COUNTY, TENNESSEE, IN SESSION ASSEMBLED:-

WHEREAS, Lot 31, Block 2, Ward 18, Johnson's Revised Addition to St. Elmo,
Reeves Tax #171-14-3, as shown in Plat Book 5, Page 6, in the Register's Office of Hamilton County, Tennessee was purchased by Hamilton County and the City of Chattanooga on account of unpaid taxes; and

WHEREAS, siad property has been appraised at a value of \$300.00; and

WHEREAS, The Mayor and Commissioners of the City of Chattanooga have accepted an offer of \$350.00 from Wilma Louise Bush.

NOW, THEREFORE, BE IT RESOLVED, that the said offer of \$350.00 be approved and the County Judge be authorized to join in a quitclaim deed of conveyance in accordance with the terms of said offer, subject to the redemption laws of the State of Tennessee.

BE IT FURTHER RESOLVED, that Hamilton County and the City of Chattanooga is authorized to proceed with the closing of the transaction and the collection of the consideration and after paying the State its share of the taxes, court costs and expenses of the sale, disburse the balance pro rata, based on the tax rates between the City of Chattanooga and Hamilton County.

BE IT FURTHER RESOLVED, that this Resolution take effect from and after its passage, the public welfare requiring it.

the state of the state of the state of the state of the state of the state of the state of the state of the state of the state of the state of the state of the state of the state of the state of the state of the state of the state of the state of the state of the state of the state of the state of the state of the state of the state of the state of the state of the state of the state of the state of the state of the state of the state of the state of the state of the state of the state of the state of the state of the state of the state of the state of the state of the state of the state of the state of the state of the state of the state of the state of the state of the state of the state of the state of the state of the state of the state of the state of the state of the state of the state of the state of the state of the state of the state of the state of the state of the state of the state of the state of the state of the state of the state of the state of the state of the state of the state of the state of the state of the state of the state of the state of the state of the state of the state of the state of the state of the state of the state of the state of the state of the state of the state of the state of the state of the state of the state of the state of the state of the state of the state of the state of the state of the state of the state of the state of the state of the state of the state of the state of the state of the state of the state of the state of the state of the state of the state of the state of the state of the state of the state of the state of the state of the state of the state of the state of the state of the state of the state of the state of the state of the state of the state of the state of the state of the state of the state of the state of the state of the state of the state of the state of the state of the state of the state of the state of the state of the state of the state of the state of the state of the state of the state of the state of the state of the state of the s

A STATE OF THE STATE OF STATE OF STATE OF STATE OF STATE OF STATE OF STATE OF STATE OF STATE OF STATE OF STATE OF STATE OF STATE OF STATE OF STATE OF STATE OF STATE OF STATE OF STATE OF STATE OF STATE OF STATE OF STATE OF STATE OF STATE OF STATE OF STATE OF STATE OF STATE OF STATE OF STATE OF STATE OF STATE OF STATE OF STATE OF STATE OF STATE OF STATE OF STATE OF STATE OF STATE OF STATE OF STATE OF STATE OF STATE OF STATE OF STATE OF STATE OF STATE OF STATE OF STATE OF STATE OF STATE OF STATE OF STATE OF STATE OF STATE OF STATE OF STATE OF STATE OF STATE OF STATE OF STATE OF STATE OF STATE OF STATE OF STATE OF STATE OF STATE OF STATE OF STATE OF STATE OF STATE OF STATE OF STATE OF STATE OF STATE OF STATE OF STATE OF STATE OF STATE OF STATE OF STATE OF STATE OF STATE OF STATE OF STATE OF STATE OF STATE OF STATE OF STATE OF STATE OF STATE OF STATE OF STATE OF STATE OF STATE OF STATE OF STATE OF STATE OF STATE OF STATE OF STATE OF STATE OF STATE OF STATE OF STATE OF STATE OF STATE OF STATE OF STATE OF STATE OF STATE OF STATE OF STATE OF STATE OF STATE OF STATE OF STATE OF STATE OF STATE OF STATE OF STATE OF STATE OF STATE OF STATE OF STATE OF STATE OF STATE OF STATE OF STATE OF STATE OF STATE OF STATE OF STATE OF STATE OF STATE OF STATE OF STATE OF STATE OF STATE OF STATE OF STATE OF STATE OF STATE OF STATE OF STATE OF STATE OF STATE OF STATE OF STATE OF STATE OF STATE OF STATE OF STATE OF STATE OF STATE OF STATE OF STATE OF STATE OF STATE OF STATE OF STATE OF STATE OF STATE OF STATE OF STATE OF STATE OF STATE OF STATE OF STATE OF STATE OF STATE OF STATE OF STATE OF STATE OF STATE OF STATE OF STATE OF STATE OF STATE OF STATE OF STATE OF STATE OF STATE OF STATE OF STATE OF STATE OF STATE OF STATE OF STATE OF STATE OF STATE OF STATE OF STATE OF STATE OF STATE OF STATE OF STATE OF STATE OF STATE OF STATE OF STATE OF STATE OF STATE OF STATE OF STATE OF STATE OF STATE OF STATE OF STATE OF STATE OF STATE OF STATE OF STATE OF STATE OF STATE OF STATE OF STATE OF STATE OF STATE OF STATE OF STATE OF STATE OF STATE OF STATE

/s/ Jack D. Mayfield
MEMBER OF THE COUNTY COUNCIL

RESOLUTION-TITLE-AUTHORITY TO ACCEPT OFFER OF JESSE

L. McCANTS TO PURCHASE LOT NORTH 7 FEET OF 3, E. E.

LAND COMPANY #1, REEVES TAX # 142-19-23, AS SHOWN IN

PLAT BOOK 2, PAGE 22, IN THE REGISTER'S OFFICE OF

HAMILTON COUNTY, TENNESSEE IN THE AMOUNT OF \$50.00.

BE IT RESOLVED, BY THE COUNTY COUNCIL OF HAMILTON COUNTY, TENNESSEE, IN SESSION ASSEMBLED:-

WHEREAS, Lot North 7 feet of 3, E. E. Land ^Company #1, Reeves Tax #142-19-23, as shown in Plat Book 2, Page 22, in the Register's Office of Hamilton County, Tennessee was purchased by Hamilton County and the City of Chattanooga on account of unpaid taxes; and

#### 

WHEREAS, said property has been appraised at a value of \$50.00; and WHEREAS, The Mayor and Commissioners of the City of Chattanooga have accepted an offer of \$50.00 from Jesse L. McCants.

NOW, THEREFORE, BE IT RESOLVED, that the said offer of \$50.00 be approved and the County Judge be authorized to join in a quitclaim deed of conveyance in accordance with the terms of said offer, subject to the redemption laws of the State of Tennessee.

BE IT FURTHER RESOLVED, that Hamilton County and the City of Chattanooga is authorized to proceed with the closing of the transaction and the collection of the consideration and after paying the State its share of the taxes, court costs and expenses of the sale, disburse the balance pro rata, based on the tax rates between the City of Chattanooga and Hamilton County.

BE IT FURTHER RESOLVED, that this Resolution take effect from and after its passage, the public welfare requiring it.

/s/ Jack D. Mayfield
MEMBER OF THE COUNTY COUNCIL

್ತಿತ ಚಟ್ಟು ಎಚ್ಚುತ್ತಿತ

RESOLUTION-TITLE-AUTHORITY TO ACCEPT OFFER OF ARNOLD W. BEYER AND WIFE, CAROLYN STEPHENS BEYER TO PURCHASE LOTS 21 AND 22, BLOCK 27, WARD 17, C.L.L.I. RY #1, REEVES TAX #30-8-1 AND #30-8-2, AS SHOWN IN PLAT BOOK 3, PAGE 33, IN THE REGISTER'S OFFICE OF HAMILTON COUNTY, TENNESSEE IN THE AMOUNT OF \$493,32,

BE IT RESOLVED, BY THE COUNTY COUNCIL OF HAMILTON COUNTY, TENNESSEE, IN SESSION ASSEMBLED: -

WHEREAS, Lots 21 and 22, Block 27, Ward 17, C.L.I. Ry #1, Reeves Tax #30-8-1 and #30-8-2, as shown in Plat Book 3, Page 33, in the Register's Office of Hamilton County, Tennessee was purchased by Hamilton County and the City of Chattanooga on account of unpaid taxes; and

WHEREAS, said property has been appraised at a value of \$300.00; and WHEREAS, The Mayor and Commissioners of the City of Chattanooga have accepted an offer of \$403.32 from Arnold W. Beyer and wife, Carolyn Stephens Beyer.

NOW, THEREFORE, BE IT RESOLVED, that the said offer of \$403.32 be approved and the County Judge be authorized to join in a quitclaim deed of conveyance in accordance with the terms of said offer, subject to the redemption laws of the State of Tennessee.

BE IT FURTHER RESOLVED, that Hamilton County and the City of Chattanooga is authorized to proceed with the closing of the transaction and the collection of the consideration and after paying the State its share of the taxes, court costs and expenses of the sale, disburse the balance pro rata, based on the tax rates between the City of Chattanooga and Hamilton County.

BE IT FURTHER RESOLVED, that this Resolution take effect from and after its passage, the public welfare requiring it.

/s/ Jack D. Mayfield
MEMBER OF THE COUNTY COUNCIL

RESOLUTION-TITLE-AUTHORITY TO ACCEPT OFFER OF HERSCHEL HAWKINS AND WIFE, DORIS E. HAWKINS TO PURCHASE LOT 23, BLOCK 5, WARD 12, CHEROKEE PARK, REEVES TAX #51-4-18, AS SHOWN IN PLAT BOOK 14, PAGE 8, IN THE REGISTER'S OFFICE OF HAMILTON COUNTY, TENNESSEE IN THE AMOUNT OF \$1,300.00.

BE IT RESOLVED, BY THE COUNTY COUNCIL OF HAMILTON COUNTY, TENNESSEE, IN SESSION ASSEMBLED:-

WHEREAS, Lot 23, Block 5, Ward 12, Cherokee Park, Reeves Tax #51-4-18, as shown in Plat Book 14, Page 8, in the Register's Office of Hamilton County, Tennessee was purchased by Hamilton County and the City of Chattanooga on account of unpaid taxes; and

WHEREAS, said property has been appraised at a value of \$1,000.00; and WHEREAS, The Mayor and Commissioners of the City of Chattanooga have approved angoffer of \$1,300.00 from Herschel Hawkins and wife, Doris E. Hawkins.

NOW, THEREFORE, BE IT RESOLVED, that the said offer of \$1,300.00 be approved and the County Judge be authorized to join in a quitclaim deed of conveyance in accordance with the terms of said offer, subject to the redemption laws of the State of Tennessee.

BE IT FURTHER RESOLVED, that Hamilton County and the City of Chattanooga is authorized to proceed with the closing of the transaction and the collection of the consideration and after paying the State its share of the taxes, court costs and expenses of the sale, disburse the balance pro rata, based on the tax rates between the City of Chattanooga and Hamilton County.

BE IT FURTHER RESOLVED, that this Resolution take effect from and after its passage, the public welfare requiring it.

/s/ Jack D. Mayfield
MEMBER OF THE COUNTY COUNCIL

177

RESOLUTION-TITLE-AUTHORITY TO ACCEPT OFFER OF A. J. HAMLER AND WIFE, DAISEY L. HAMLER TO PURCHASE LOT 13, BLOCK 2, WARD 19, ARLINGTON PLAN, REEVES TAX #172-3-10A, AS SHOWN IN-PLAT BOOK 4, PAGE 2-5, IN THE REGISTER'S OFFICE OF HAMILTON COUNTY, TENNESSEE IN THE AMOUNT OF \$ 165.00.

BE IT RESOLVED, BY THE COUNTY COUNCIL OF HAMILTON COUNTY, TENNESSEE, IN SESSION ASSEMBLED:-

whereas, Lot 13, Block 2, Ward 19, Arlington Plan, Reeves Tax #172-3-10A, as shown in Plat Book 4, Page 2-5, in the Register's Office of Hamilton County, Tennessee was purchased by Hamilton County and the City of Chattanooga on account of unpaid taxes; and

WHEREAS, said property has been appraised at a value of \$150.00; and WHEREAS, The Mayor and Commissioners of the City of Chattanooga have approved an offer of \$165.00 from A. J. Hamler and wife, Daisey L. Hamler.

NOW, THEREFORE, BE IT RESOLVED, that the said offer of \$165.00 be approved and the County Judge be authorized to join in a quitclaim deed of conveyance in accordance with the terms of said offer, subject to the redemption laws of the State of Tennessee.

BE IT FURTHER RESOLVED, that Hamilton County and the City of Chattanooga is

#### 

authorized to proceed with the closing of the transaction and the collection of the consideration and after paying the State its share of the taxes, court costs and expenses of the sale, disburse the balance pro rata, based on the tax rates between the City of Chattanooga and Hamilton County.

BE IT FURTHER RESOLVED, that this Resolution take effect from and after its passage, the public welfare requiring it.

/s/ Jack D. Mayfield

MEMBER OF THE COUNTY COUNCIL

RESOLUTION-TITLE-AUTHORITY TO ACCEPT OFFER OF

A. J. HAMLER AND WIFE, DAISEY L. HAMLER TO

PURCHASE LOT 11, BLOCK 2, WARD 19, ARLINGTON

PLAN, REEVES TAX #172-3-10, AS SHOWN IN PLAT

BOOK 4, PAGE 2-5, IN THE REGISTER'S OFFICE OF

HAMILTON COUNTY, TENNESSEE IN THE AMOUNT OF

\$110.00.

BE IT RESOLVED, BY THE COUNTY COUNCIL OF HAMILTON COUNTY, TENNESSEE, IN SESSION ASSEMBLED:-

• • • •

WHEREAS, Lot 11, Block 2, Ward 19, Arlington Plan, Reeves Tax #172-3-10, as shown in Plat Book 4, Page 2-5, in the Register's Office of Hamilton County, Tennessee was purchased by Hamilton County and the City of Chattanooga on account of unpaid taxes; and

WHEREAS, said property has been appraised at a value of \$100.00; and WHEREAS, The Mayor and Commissioners of the City of Chattanooga have approved an offer of \$110.00 from A. J. Hamler and wife, Daisey L. Hamler.

NOW, THEREFORE, BE IT RESOLVED, that the said offer of \$110.00 be approved and the County Judge be authorized to join in a quitclaim deed of conveyance in accordance with the terms of said offer, subject to the redemption laws of the State of Tennessee.

BE IT FURTHER RESOLVED, that Hamilton County and the City of Chattanooga is authorized to proceed with the closing of the transaction and the collection of the consideration and after paying the State its share of the taxes, court costs and expenses of the sale, disburse the balance pro rata, based on the tax rates between the City of Chattanooga and Hamilton County.

BE IT FURTHER RESOLVED, that this Resolution take effect from and after its passage, the public welfare requiring it.

/s/ Jack D. Mayfield
MEMBER OF THE COUNTY COUNCIL

A Commence of the Commence of the Commence of the Commence of the Commence of the Commence of the Commence of the Commence of the Commence of the Commence of the Commence of the Commence of the Commence of the Commence of the Commence of the Commence of the Commence of the Commence of the Commence of the Commence of the Commence of the Commence of the Commence of the Commence of the Commence of the Commence of the Commence of the Commence of the Commence of the Commence of the Commence of the Commence of the Commence of the Commence of the Commence of the Commence of the Commence of the Commence of the Commence of the Commence of the Commence of the Commence of the Commence of the Commence of the Commence of the Commence of the Commence of the Commence of the Commence of the Commence of the Commence of the Commence of the Commence of the Commence of the Commence of the Commence of the Commence of the Commence of the Commence of the Commence of the Commence of the Commence of the Commence of the Commence of the Commence of the Commence of the Commence of the Commence of the Commence of the Commence of the Commence of the Commence of the Commence of the Commence of the Commence of the Commence of the Commence of the Commence of the Commence of the Commence of the Commence of the Commence of the Commence of the Commence of the Commence of the Commence of the Commence of the Commence of the Commence of the Commence of the Commence of the Commence of the Commence of the Commence of the Commence of the Commence of the Commence of the Commence of the Commence of the Commence of the Commence of the Commence of the Commence of the Commence of the Commence of the Commence of the Commence of the Commence of the Commence of the Commence of the Commence of the Commence of the Commence of the Commence of the Commence of the Commence of the Commence of the Commence of the Commence of the Commence of the Commence of the Commence of the Commence of the Commence of the Commence of the Commence of the Commence of the Commence of

RESOLUTION-TITLE-AUTHORITY TO ACCEPT OFFER OF E. K. QUARLES AND WIFE, RUBY P. QUARLES TO PURCHASE LOT 33, BLOCK 11, McCULLOUGH ADD TO HUDDLE FARM, REEVES TAX #119-26-16, AS SHOWN IN PLAT BOOK 1, PAGE 11, IN THE REGISTER'S OFFICE OF HAMILTON COUNTY, TENNESSEE IN THE AMOUNT OF \$803.29.

BE IT RESOLVED, BY THE COUNTY COUNCIL OF HAMILTON COUNTY, TENNESSEE, IN SESSION ASSEMBLED:-

WHEREAS, Lot 33, Block 11, McCullough Add to Huddle Farm, Reeves Tax #119-26-16,

#### <u>OCTOBER TERM 1970</u>

as shown in Plat Book 1, Page 11, in the Register's Office of Hamilton County, Tennessee was purchased by Hamilton County and the City of Chattanooga on account of unpaid taxes; and

WHEREAS, said property has been appraised at a value of \$400.00; and WHEREAS, The Mayor and Commissioners of the City of Chattanooga have approved an offer of \$803.29 from E. K. Quarles and wife, Ruby P. Quarles.

NOW, THEREFORE, BE IT RESOLVED, that the said offer of \$803.29 be approved and the County Judge be authorized to join in a quitclaim deed of conveyance in accordance with the terms of said offer, subject to the redemption laws of the State of Tennessee.

BE IT FURTHER RESOLVED, that Hamilton County and the City of Chattanooga is authorized to proceed with the closing of the transaction and the collection of the consideration and after paying the State its share of the taxes, court costs and expenses of the sale, disburse the balance pro rata, based on the tax rates between the City of Chattanooga and Hamilton County.

BE IT FURTHER RESOLVED, that this Resolution take effect from and after its passage, the public welfare requiring it.

and the contract of the contract of the contract of the contract of the contract of the contract of the contract of the contract of the contract of the contract of the contract of the contract of the contract of the contract of the contract of the contract of the contract of the contract of the contract of the contract of the contract of the contract of the contract of the contract of the contract of the contract of the contract of the contract of the contract of the contract of the contract of the contract of the contract of the contract of the contract of the contract of the contract of the contract of the contract of the contract of the contract of the contract of the contract of the contract of the contract of the contract of the contract of the contract of the contract of the contract of the contract of the contract of the contract of the contract of the contract of the contract of the contract of the contract of the contract of the contract of the contract of the contract of the contract of the contract of the contract of the contract of the contract of the contract of the contract of the contract of the contract of the contract of the contract of the contract of the contract of the contract of the contract of the contract of the contract of the contract of the contract of the contract of the contract of the contract of the contract of the contract of the contract of the contract of the contract of the contract of the contract of the contract of the contract of the contract of the contract of the contract of the contract of the contract of the contract of the contract of the contract of the contract of the contract of the contract of the contract of the contract of the contract of the contract of the contract of the contract of the contract of the contract of the contract of the contract of the contract of the contract of the contract of the contract of the contract of the contract of the contract of the contract of the contract of the contract of the contract of the contract of the contract of the contra

/s/ Jack D. Mayfield

MEMBER OF THE COUNTY COUNCIL

RESOLUTION-TITLE-AUTHORITY TO ACCEPT OFFER OF WILBUR TIGNER AND WIFE, MARY I. TIGNER TO PURCHASE LOT 10, WARD 12, McGILLS SUBDIVISION, REEVES TAX #36-6-12, AS SHOWN IN PLAT BOOK 2, PAGE 20, IN THE REGISTER'S OFFICE OF HAMILTON COUNTY, TENNESSEE IN THE AMOUNT OF \$520.00.

BE IT RESOLVED, BY THE COUNTY COUNCIL OF HAMILTON COUNTY, TENNESSEE, IN SESSION ASSEMBLED:-

WHEREAS, Lot 10, Ward 12, McGills Subdivision, Reeves Tax #36-6-12, as shown in Plat Book 2, Page 20, in the Register's Office of Hamilton County, Tennessee was purchased by Hamilton County and the City of Chattanooga on account of unpaid taxes; and

WHEREAS, said property has been appraised at a value of \$100.00; and

WHEREAS, The Mayor and Commissioners of the City of Chattanooga have approved an offer of \$520.00 from Wilbur Tigner and wife, Mary I. Tigner.

NOW, THEREFORE, BE IT RESOLVED, that the said offer of \$520.00 be approved and the county Judge be authorized to join in a quitclaim deed of conveyance in accordance with the terms of said offer, subject to the redemption laws of the State of Tennessee.

BE IT FURTHER RESOLVED, that Hamilton County and the City of Chattanooga is authorized to proceed with the closing of the transaction and the collection of the consideration and after paying the State its share of the taxes, court costs and expenses of the sale, disburse the balance pro rata, based on the tax rates between the City of Chattanooga and Hamilton County.

BE IT FURTHER RESOLVED, that this Resolution take effect from and after its passage, the public welfare requiring it.

/s/ Jack D. Mayfield
MEMBER OF THE COUNTY COUNCIL

. . . . . . . . . . . . .

## $\dots \quad \stackrel{\circ}{\dots} \quad \stackrel{\circ}{\underline{}} \quad \stackrel{\circ}{\underline{}} \quad \stackrel{\bullet}{\underline{}} \quad \stackrel{$

RESOLUTION-TITLE-AUTHORITY TO ACCEPT OFFER OF RUBY SMITH TO PURCHASE LOT 7, S½ OF 8, P. S. GRIFFITHS SHERMAN HEIGHTS, REEVES TAX #9-6-6, AS SHOWN IN PLAT BOOK 3, PAGE 46, IN THE REGISTER'S OFFICE OF HAMILTON COUNTY, TENNESSEE IN THE AMOUNT OF \$305.00.

the second of the second of the second of the second of the second of the second of the second of the second of the second of the second of the second of the second of the second of the second of the second of the second of the second of the second of the second of the second of the second of the second of the second of the second of the second of the second of the second of the second of the second of the second of the second of the second of the second of the second of the second of the second of the second of the second of the second of the second of the second of the second of the second of the second of the second of the second of the second of the second of the second of the second of the second of the second of the second of the second of the second of the second of the second of the second of the second of the second of the second of the second of the second of the second of the second of the second of the second of the second of the second of the second of the second of the second of the second of the second of the second of the second of the second of the second of the second of the second of the second of the second of the second of the second of the second of the second of the second of the second of the second of the second of the second of the second of the second of the second of the second of the second of the second of the second of the second of the second of the second of the second of the second of the second of the second of the second of the second of the second of the second of the second of the second of the second of the second of the second of the second of the second of the second of the second of the second of the second of the second of the second of the second of the second of the second of the second of the second of the second of the second of the second of the second of the second of the second of the second of the second of the second of the second of the second of the second of the second of the second of the second of the second of the second of the second of the second of th

BE IT RESOLVED, BY THE COUNTY COUNCIL OF HAMILTON COUNTY, TENNESSEE, IN SESSION ASSEMBLED:-

WHEREAS, Lot 7,  $S^{\frac{1}{2}}$  of 8, P. S. Griffiths Sherman Heights, Reeves Tax #9-6-6, as shown in Plat Book 3, Page 46, in the Register's Office of Hamilton County, Tennessee was purchased by Hamilton County and the City of Chattanooga on account of unpaid taxes; and

WHEREAS, said property has been appraised at a value of \$300.00; and WHEREAS, The Mayor and Commissioners of the City of Chattanooga have approved an offer of \$305.00 from Ruby Smith.

NOW, THEREFORE, BE IT RESOLVED, that the said offer of \$305.00 be approved and the County Judge be authorized to join in a quitclaim deed of conveyance in accordance with the terms of said offer, subject to the redemption laws of the State of Tennessee.

BE IT FURTHER RESOLVED, that Hamilton County and the City of Chattanooga is authorized to proceed with the closing of the transaction and the collection of the consideration and after paying the State its share of the taxes, court costs and expenses of the sale, disburse the balance pro rata, based on the tax rates between the City of Chattanooga and Hamilton County.

BE IT FURTHER RESOLVED, that this Resolution take effect from and after its passage, the public welfare requiring it.

/s/ Jack D. Mayfield
MEMBER OF THE COUNTY COUNCIL

and the state of the contract of the state of the state of the state of the state of the state of the state of the state of the state of the state of the state of the state of the state of the state of the state of the state of the state of the state of the state of the state of the state of the state of the state of the state of the state of the state of the state of the state of the state of the state of the state of the state of the state of the state of the state of the state of the state of the state of the state of the state of the state of the state of the state of the state of the state of the state of the state of the state of the state of the state of the state of the state of the state of the state of the state of the state of the state of the state of the state of the state of the state of the state of the state of the state of the state of the state of the state of the state of the state of the state of the state of the state of the state of the state of the state of the state of the state of the state of the state of the state of the state of the state of the state of the state of the state of the state of the state of the state of the state of the state of the state of the state of the state of the state of the state of the state of the state of the state of the state of the state of the state of the state of the state of the state of the state of the state of the state of the state of the state of the state of the state of the state of the state of the state of the state of the state of the state of the state of the state of the state of the state of the state of the state of the state of the state of the state of the state of the state of the state of the state of the state of the state of the state of the state of the state of the state of the state of the state of the state of the state of the state of the state of the state of the state of the state of the state of the state of the state of the state of the state of the state of the state of the state of the state of the state of the state o

RESOLUTION-TITLE-AUTHORITY TO ACCEPT OFFER OF DEWITT T. SNEED, JR. AND WIFE, NANCY ELIZABETH TO PURCHASE LOT 13 AND THE W25 OF 14, WARD 15, C. ENGERTS TO SOUTH IDLEWILD ADDITION, REEVES TAX #107-8-4, AS SHOWN IN PLAT BOOK 9, PAGE 6, IN THE REGISTER'S OFFICE OF HAMILTONCOUNTY, TENNESSEE IN THE AMOUNT OF \$111.00.

BE IT RESOLVED, BY THE COUNTY COUNCIL OF HAMILTON COUNTY, TENNESSEE, IN SESSION ASSEMBLED:-

The second of the second of the second of the second of the second of the second of the second of the second of the second of the second of the second of the second of the second of the second of the second of the second of the second of the second of the second of the second of the second of the second of the second of the second of the second of the second of the second of the second of the second of the second of the second of the second of the second of the second of the second of the second of the second of the second of the second of the second of the second of the second of the second of the second of the second of the second of the second of the second of the second of the second of the second of the second of the second of the second of the second of the second of the second of the second of the second of the second of the second of the second of the second of the second of the second of the second of the second of the second of the second of the second of the second of the second of the second of the second of the second of the second of the second of the second of the second of the second of the second of the second of the second of the second of the second of the second of the second of the second of the second of the second of the second of the second of the second of the second of the second of the second of the second of the second of the second of the second of the second of the second of the second of the second of the second of the second of the second of the second of the second of the second of the second of the second of the second of the second of the second of the second of the second of the second of the second of the second of the second of the second of the second of the second of the second of the second of the second of the second of the second of the second of the second of the second of the second of the second of the second of the second of the second of the second of the second of the second of the second of the second of the second of the second of the second of the second of th

WHEREAS, Lot 13 and the W25 of 14, Ward 15, C. Engerts to South Idlewild

Addition, Reeves Tax #107-8-4, as shown in Plat Book 9, Page 6, in the Register's Office

of Hamilton County, Tennessee was purchased by Hamilton County and the City of Chattanooga

on account of unpaid taxes; and

WHEREAS, said property has been appraised at a value of \$100.00; and WHEREAS, The Mayor and Commissioners of the City of Chattanooga have approved an offer of \$111.00 from Dewitt T. Sneed, Jr. and wife, Nancy Elizabeth.

NOW, THEREFORE, BE IT RESOLVED, that the said offer of \$111.00 be approved and the County Judge be authorized to join in a quitclaim deed of conveyance in accordance with the terms of said offer, subject to the redemption laws of the State of Tennessee.

BE IT FURTHER RESOLVED, that Hamilton County and the City of Chattanooga is

#### $\underline{O} \ \underline{C} \ \underline{T} \ \underline{O} \ \underline{B} \ \underline{E} \ \underline{R} \qquad \underline{T} \ \underline{E} \ \underline{R} \ \underline{M} \qquad \underline{1} \ \underline{9} \ \underline{7} \ \underline{O}$

authorized to proceed with the closing of the transaction and the collection of the consideration and after paying the State its share of the taxes, court costs and expenses of the sale, disburse the balance pro rata, based on the tax rates between the City of Chattanooga and Hamilton County.

BE IT FURTHER RESOLVED, that this Resolution take effect from and after its passage, the public welfare requiring it.

/s/ Jack D. Mayfield
MEMBER OF THE COUNTY COUNCIL

RESOLUTION-TITLE-AUTHORITY TO ACCEPT OFFER OF LLOYD E. WHITMAN AND WIFE, CLARA EDITH WHITMAN TO PURCHASE LOT 739, BLOCK 52, WARD 13, M. R. LAND CO., EAST LAKE, REEVES TAX #152-8-20, AS SHOWN IN PLAT BOOK 2, PAGE 25, IN THE REGISTER'S OFFICE OF HAMILTON COUNTY, TENNESSEE IN THE AMOUNT OF \$400.00.

Section Street

BE IT RESOLVED, BY THE COUNTY COUNCIL OF HAMILTON COUNTY, TENNESSEE, IN SESSION ASSEMBLED:-

WHEREAS, Lot 739, Block 52, Ward 13, M. R. Land Co., East Lake, Reeves Tax #152-8-20, as shown in Plat Book 2, Page 25, in the Register's Office of Hamilton County, Tennessee was purchased by Hamilton County and the City of Chattanooga on account of unpaid taxes; and

WHEREAS, said property has been appraised at a value of \$400.00; and WHEREAS, The Mayor and Commissioners of the City of Chattanooga have approved an offer of \$400.00 from Lloyd E. Whitman and wife, Clara Edith Whitman.

NOW, THEREFORE, BE IT RESOLVED, that the said offer of \$400.00 be approved and the County Judge be authorized to join in a quitclaim deed of conveyance in accordance with the terms of said offer, subject to the redemption laws of the State of Tennessee.

BE IT FURTHER RESOLVED, that Hamilton County and the City of Chattanooga is authorized to proceed with the closing of the transaction and the collection of the consideration and after paying the State its share of the taxes, court costs and expenses of the sale, disburse the balance pro rata, based on the tax rates between the City of Chattanooga and Hamilton County.

BE IT FURTHER RESOLVED, that this Resolution take effect from and after its passage, the public welfare requiring it.

and the second of the second of the second

/s/ Xack D. Mayfield

MEMBER OF THE COUNTY COUNCIL

RESOLUTION-TITLE-AUTHORITY TO ACCEPT OFFER OF CLYDE
W. THOMPSON AND WIFE, PEARL THOMPSON TO PURCHASE LOT
2, BLOCK 2, OLMSTEDS SUB OF MINDEL PARK, REEVES TAX
#117-9-3, AS SHOWN IN PLAT BOOK 6, PAGE 7, IN THE
REGISTER'S OFFICE OF HAMILTON COUNTY, TENNESSEE IN THE
AMOUNT OF \$358.00.

BE IT RESOLVED, BY THE COUNTY COUNCIL OF HAMILTON COUNTY, TENNESSEE, IN SESSION ASSEMBLED:

WHEREAS, Lot 2, Block 2, Olmsteds Sub of Mindel Park, Reeves Tax #117-9-3, as shown in Plat Book 6, Page 7, in the Register's Office of Hamilton County, Tennessee was purchased by Hamilton County and the City of Chattanooga on account of unpaid taxes; and

#### 

WHEREAS, said property has been appraised at a value of \$300.00; and WHEREAS, The Mayor and Commissioners of the City of Chattanooga have approved an offer of \$358.00 from Clyde W. Thompson and wife, Pearl Thompson.

NOW, THEREFORE, BE IT RESOLVED, that the said offer of \$358.00 be approved and the County Judge be authorized to join in a quitclaim deed of conveyance in accordance with the terms of said offer, subject to the redemption laws of the State of Tennessee.

BE IT FURTHER RESOLVED, that Hamilton County and the City of Chattanooga is authorized to proceed with the closing of the transaction and the collection of the consideration and after paying the State its share of the taxes, court costs and expenses of the sale, disburse the balance pro rata, based on the tax rates between the City of Chattanooga and Hamilton, County.

BE IT FURTHER RESOLVED, that this Resolution take effect from and after its passage, the public welfare requiring it.

/s/ Jack D. Mayfield
MEMBER OF THE COUNTY COUNCIL

RESOLUTION-TITLE-AUTHORITY TO ACCEPT OFFER OF CHARLES FRIDDELL, C. C. PLOTT, ANDY HOUSER, TRUSTEES OF CALVARY BAPTIST CHURCH TO PURCHASE LOT 11, WARD 17, MANNING SUB., REEVES TAX #38-27-5, AS SHOWN IN PLAT BOOK 1, PAGE 11, IN THE REGISTER'S OFFICE OF HAMILTON COUNTY, TENNESSEE IN THE AMOUNT OF \$403.95.

BE IT RESOLVED, BY THE COUNTY COUNCIL OF HAMILTON COUNTY, TENNESSEE, IN SESSION ASSEMBLED®-

WHEREAS, Lot 11, Ward 17, Manning Sub., Reeves Tax #38-27-5, as shown in Plat Book 1, Page 11, in the Register's Office of Hamilton County, Tennessee was purchased by Hamilton County and the City of Chattanooga on account of unpaid taxes; and

WHEREAS, said property has been appraised at a value of \$400.00; and

WHEREAS, The Mayor and Commissioners of the City of Chattanooga have approved an offer of \$403.95 from Charles Friddell, C. C. Plott, Andy Houser, Trustees of Calvary Baptist Church.

NOW, THEREFORE, BE IT RESOLVED, that the said offer of \$403.95 be approved and the County Judge Be authorized to join in a quitclaim deed of conveyance in accordance with the terms of said offer, subject to the redemption laws of the State of Tennessee.

BE IT FURTHER RESOLVED, that Hamilton County and the City of Chattanooga is authorized to proceed with the closing of the transaction and the collection of the consideration and after paying the State its share of the taxes, court costs and expenses of the sale, disburse the balance pro rata, based on the tax rates between the City of Chattanooga and Hamilton County.

BE IT FURTHER RESOLVED, that this Resolution take effect from and after its passage, the public welfare requiring it.

Frager is a second of the first second of

one green strong to be all to

/S/ Jack D. Mayfield
MEMBER OF THE COUNTY COUNCIL

ON MOTION of Councilman Mayfield, seconded by Councilman Wilson, the nineteen

#### OFFICE OF REGISTER

#### HAMILTON COUNTY, TENNESSEE

#### FEE REPORT FOR SEPTEMBER 1970

Balance on hand September 1st		\$ 22,097.85
Fees collected for September: Recording Fees State Fees	\$9,572.25 694.00	
Total Collected		10,266.25
		32,364.10
Disbursements:		
Salaries: R. H. Thurman Betty Thigpen Sarah DeFriese Evelyn Stoner Betty Friederichsen Carm Pegram Gail Stiles Janet Conyers Dorothy Brammer	\$840.00 700.00 650.00 600.00 515.00 440.00 440.00 405.00 1375.00 5965.00	
W. R. Nobles, Trustee Pryor, Love & Lewis Postmaster Bishop, Thomas, Leitner etal Robert W. Summar, Clerk & Master Tenn. Assn. of Register	22097.85 145.00 11.48 300.00 39.15 10.00	
Total Disburs	sements	28,568.48
Balance Septe	ember 30, 1970	\$ 3,795.62

I certify that the foregoing is a true report for the month of September 1970.

and subscribed before and day of October 1970.

en Expires Dec. 11, 1971

Z70N CO. TELL

REPORT OF ROBERT W. SUMMAR, CLERK & MASTER OF THE CHANCERY COURT OF HAMILTON COUNTY, TENNESSEE, OF FEES AND COSTS COLLECTED IN THIS OFFICE FOR APRIL, 1970.

Balance due Hamilton County, March 31, 1970 Ck. #0578 to W. R. Nobles, Trustee, April 20, 1970

\$ 4,022.56 4,022.56

Fees collected during April, 1970

10,189.67

#### Less Credits:

	\$1,208.00	
Edna R. Joyce	790.00	
Margaret J. Orrell	725.00	
Jane W. Lynch	450.00	
Christine C. Bigley	430.00	
Ruth W. Cravens	450.00	
Florence G. Crabtree	630.00	
Mary Ann Harding	540.00	
Lucile C. Rader	550.00	
Frances B. Ladd	525.00	
Betty Sue Bell	425.00	
Joyce P. Bradford	410.00	
Lucille F. Kocks	410.00	
Barbara Ruth Austin	4.00.00	
Jewell P. Roark	400.00	8,343.00

Apr. 15, 1970, Ck. #0535 to West Publishing Co. 21.84

Apr. 15, 1970, Ck. #0537 to R.E.A. Express for costs in Transcripts. 12.00 8,376.84 Balance due Hamilton County, April, 1970----1,812.83

I hereby certify that the foregoing is a true report for the above Department for the period ending April, 30, 1970.

Robt. W. Summar, Clerk & Master

Jober 91. Suc

REPORT OF ROBERT W. SUMMAR, CLERK & MASTER OF THE CHANCERY COURT OF HAMILTON COUNTY, TENNESSEE, OF FEES AND COSTS COLLECTED IN THIS OFFICE FOR MAY, 1970.

Balance brought forward from April, 1970 \$ 1,812.83

Clerk & Masters Fees collected in May, 1970 \$ \frac{10,616.53}{12,429.36}

### Less Credits:

May 13, Ck. #0739 to Xerox Corp.	81.30
May 19, Ck. #0791 to Tenn. Title Co. in	
Cause #40827 (Porter vs Thomas)	125.30
May 20. Ck. #0799 to Xerox Corp.	26.00
May 21, Ck. #0800 to Dorothy Brammer, Reg.	4.02
May 21, Ck. #0802 to Xerox Corp.	213.38
(This includes two invoices)	
May 25. Cks. #0814 & #0815 to Xerox Corp.	100.25
May 27, Ck. #0822 to Hamilton National Bank	11.00
Adjustment made to correct erroneous posting	
in Cause #40209 March Account	132.50

Balance due Hamilton County, May, 1970 ----- 3,362.61

I hereby certify that the foregoing is a true report for the above Department for the period ending May, 31, 1970.

Robt. W. Summar, Clerk & Master

8,373.00

9,066.75

Edua R. Sugar

REPORT OF ROBERT W. SUMMAR, CLERK & MASTER OF THE CHANCERY COURT OF HAMILTON COUNTY, TENNESSEE, OF FEES AND COSTS COLLECTED IN THIS OFFICE FOR JUNE, 1970.

Balance brought	forward from May, 1970	\$ 3,362.61
Clerk & Masters	Fees collected in June, 1970	7,563.94 10,926.55

#### Less Credits:

Robert W. Summar, Clerk & Master Edna R. Joyce Margaret J. Orrell Jane W. Lynch Christine C. Bigley Ruth W. Cravens Florence G. Crabtree Mary Ann Harding Lucile C. Rader Frances B. Ladd Betty Sue Bell Joyce P. Bradford Lucille F. Kocks Barbara Ruth Austin Jewell P. Roark	\$1,208.00 790.00 725.00 450.00 450.00 540.00 550.00 440.00 410.00 400.00
Jewell P. Roark	
Susan Diane Ireland	175.00

8,548.00

June 10, Ck. #09	14 to West P	ublishing Co. for	-0.00
three Copies of	Tenn. Rules	of Court.	18.00
June 11, Ck. #09	20 to I.B.M.	Corp. for new	LEO 00
typewriter			459.00
June 12, Ck. #09	48 to Unique	Cleaners	1.40
June 17, Ck. #09	60 to R.E.A.	Express for Trans.	ه مر
Costs in Cause #	38441		8.05
June 29, Ck. #10	24 to Frank	Moore, Postmaster	30.00

9,064.45

Balance due Hamilton County, June, 1970 -----1,862.10

I hereby certify that the foregoing is a true report for the above Department for the period ending June, 30, 1970.

Robt. W. Summar, Clerk & Master

(cdud

REPORT OF ROBERT W. SUMMAR, CLERK & MASTER OF THE CHANCERY COURT OF HAMILTON COUNTY, TENNESSEE, OF FEES AND COSTS COLLECTED IN THIS OFFICE FOR JULY, 1970.

Balance brought forward from June, 1970 \$ 1,862.10
Clerk & Masters Fees collected in July, 1970 9,350.41
\$ 11,212.51

#### Less Credits:

Averilee Welch

July 2, 1970, Ck. #1045 to West Publishing Co. .72

July 7, 1970, Ck. #1059 to Xerox Corporation 175.00

July 15, Ck. #1144 to Xerox Corp. 175.00

July 21, Ck. #1171 to R.E.A. for Transcripts in Cause #42822

July 30, Ck. #1230 to Chatta. Bar Association 6.00

9,168.72

Balance due Hamilton County, July, 1970 ----- \$ 2,043.79

I hereby certify that the foregoing is a true report for the above Department for the period ending July, 31, 1970.

Robt. W. Summar, Clerk & Master

Edua W. 121/4

13

REPORT OF ROBERT W. SUMMAR, CLERK & MASTER OF THE CHANCERY COURT OF HAMILTON COUNTY, TENNESSEE, OF FEES AND COSTS COLLECTED IN THIS OFFICE FOR AUGUST, 1970.

Salance brought forward from July, 1970 \$ 2, Clerk & Masters Fees collected in August, 1970 8,

8,455.1**1** 10,498.90

#### Less Credits:

ı			
ļ	Robert W. Summar, Clerk & Master	\$1,208.00	
	dna R. Joyce	790.00	
	fargaret J. Orrell	725.00	
	ane W. Lynch	450.00	
	haistine C. Bigley	430.00	
	uth W. Cravens	450.00	
	lorence G. Crabtree	630.00	
	ary Ann Harding	540 <b>.</b> 00	
l	ucile C. Rader	550.00	
ì	rances B. Ladd	525.00	
	etty Sue Bell	425.00	
	oyce P. Bradford	440.00	
	ucille F. Kocks	410.00	
	arbara Ruth Austin	400.00	
	ewell P. Roark	400.00	
п	usan Diane Ireland	350.00	
ľ	verilee Welch	140.00	8,863.00
1			

ug. 19, 1970, Ck. #1335 to Xerox Corp. 175.00 ug. 21, 1970, Ck. #1341 to R.E.A for costs in ranscripts in Cause #41947, 43054 8.17 ug. 26, 1970, Ck. #1372 to I.B.M. Corp. 459.00 ug. 28, 1970, Ck. #1416 to Robt. W. Summar, Com. 477.50 9,982.67

alance due Hamilton County, August, 1970----- 516.23

I hereby certify that the foregoing is a true report for he above Department for the period ending August, 1970.

Robt. W. Summar, Clerk & Master

D. C. & M.

#### HUMANE EDUCATIONAL SOCIETY, INC. CHILDREN'S DEPARTMENT JULY, 1970

Number of New Cases Investigated
Number of Children Involved in New Cases
Number of Men and Women Involved in New Cases  Number of Men and Women Involved in Old Cases  Total Number of Men and Women Involved  Total Number of Warnings Issued
notal Number of Families Given Exergency Relief assisting 144 Children and 56 Adults.
Total Number of Referrals 2
NATURE OF NEW CASES
Destitute Circumstances
Alleged Child Abuse
Child Neglect
Investigation for an Outside Agency
Alleged Child Neglect

# HUMANE EDUCATIONAL SOCIETY, INC. HAMILTON COUNTY FINANCIAL STATEMENT JULY, 1970

Balance in the Bank July 1, 1970	310,256.34
Agency Income for July	2,771.03
Grand Total Receipts for the Month	S22,432,12
Grand Total Disbursements for the Month	. 3,239,70 c
Balance in the Bank July 31, 1970	9 9,892.42
RECEIFTS	
LAMILTON CO	DUNTY FOTALS
APPROPRIATIONS \$ 1,333.33	\$ 1,333.33
OPERATIONS	
Dog Tag Sales 769.00	769.03
Shelter Board	446.50
Found Fees accommonweal 224.00	224.79
Miscellaneous & Refunds	1.25
GRAND TOTAL RECEIPES \$ 2,774.08	\$ 3,774.50

### HAMILTON COUNTY

DISBURSEMENTS	TOPMS	
SALARIES AND WAGEN		
Salaries and Wages for July, 1970	\$2,463.45	
Retimement Association .	41.55	2.398.60
SHRVICE AND SUPPLIES		
South Central Bell, Local services	21.48	
	59.79	
Municipal Service Station, gasoline		231 .71
FIXED CHARGES		
Electric Power Doard, local services	17.82	
Employer's F.I.C.A.		
	118.25	
Killebrew, Lyman & Woodworth, workman's compensation		
American Nurane Association, National Dues	7.42	
Farris Pet Supply, dog feed	53.53	
GAF Corp., chloroform	50.50	
Madison Chemical Co., 20 gallon drum zephene	50.00	
Petty Cash, reimburse general fund	29.00	397.23
CONTRACTS		
Red Wing, pest control	5.19	3.13
GRAND TOTAL DISBURSUMENTS	53.139.70	53. 30. 31

## HUMANE EDUCATIONAL SOCIETY, INC. HAMILTON COUNTY DIVISION ANIMAL DEPARTMENT SERVICE REPORT JULY, 1970

Number of New Cases Investigated 10
Number of Animals Involved 12
Number of Animals in Normal Condition, Released to Owners 5
Number of Animals in Normal Condition, Released to Shelter and Destroyed 7
Number of Animals in Shelter and Pound July 1, 1970 22
Number of Animals Received During the Month
Number of Animals Destroyed533
Number of Animals Placed in Homes
Number of Animals Released to Owner 54
Number of Animals in Shelter and Found July 31, 1970 24 TOTAL 717
Total Number of Cats Handled During the Month327
Total Number of Dogs Handled During the Month
Total Number of Other Animals Handled During the Month 5 (one dock - three rats - one pony ) TOTAL 777
Total Number of Ambulance Calls
Total Number of Police Calls
Focal lumber of Injured Calls
Sotal Number of Night Calls
Total Aumber of Miles Driven by Trucks

Respectfully submitted, arthur L. Chadwick

Arthur L. Chadwick Superintendent

#### LUMANE EDUCATIONAL SOCIETY, INC. CHILDREN'S DEPARTMENT AUGUST, 1970

Number of New Cases Investigated	( )
Annation of CIA Coppe Trittochicated macanamamamamamamamamamamamamamamamamama	8
Total Number of Cases Investigated	
Number of Children Involved in New Cases	55
and or of Children Intellect in Old Cages were now we were ment and compared the compared to the compared to the compared to the compared to the compared to the compared to the compared to the compared to the compared to the compared to the compared to the compared to the compared to the compared to the compared to the compared to the compared to the compared to the compared to the compared to the compared to the compared to the compared to the compared to the compared to the compared to the compared to the compared to the compared to the compared to the compared to the compared to the compared to the compared to the compared to the compared to the compared to the compared to the compared to the compared to the compared to the compared to the compared to the compared to the compared to the compared to the compared to the compared to the compared to the compared to the compared to the compared to the compared to the compared to the compared to the compared to the compared to the compared to the compared to the compared to the compared to the compared to the compared to the compared to the compared to the compared to the compared to the compared to the compared to the compared to the compared to the compared to the compared to the compared to the compared to the compared to the compared to the compared to the compared to the compared to the compared to the compared to the compared to the compared to the compared to the compared to the compared to the compared to the compared to the compared to the compared to the compared to the compared to the compared to the compared to the compared to the compared to the compared to the compared to the compared to the compared to the compared to the compared to the compared to the compared to the compared to the compared to the compared to the compared to the compared to the compared to the compared to the compared to the compared to the compared to the compared to the compared to the compared to the compared to the compared to the compared to the compared to the compared to t	Lie
Total Number of Children Involved	11
Number of Men and Women Involved in New Cases	37
Sumbon of Mon and Fomen Invidived in Old Cases meanwharmanness and was	- 1
Total Number of Men and Women Involved	
Potal Number of Warnings Issued	
Total Number of Cases in Court	
Total Number of Families Given Emergency Reliefassisting 70 Children and 35 Adults.	
Potal Number of Referrals	9
NATURE OF NEW CASES	
FELLIGED CHILD NEGLECT	2
CLIED ANUSE	
ELLIGED CHILD ABUSE and an an an an an an an an an an an an an	
INVESTIGATION FOR AN OUTSIDL AGENCY	
DESTITIFE CIRCUMSTANCES	3.5

## HUMANE EDUCATIONAL SOCIETY, INC. FINANCIAL STATEMENT HAMILTON COUNTY AUGUST, 1970

#### AGENCY RECAPITULATION

AGENCY RECAPITULATION		
Balance in the Bank August 1, 1970	and make state graps with signs with signs diffe copy state signs have \$200 bills state the	\$9,892.42
Agency Income for August, 1970	شهر در در در در در در در در در در در در در	\$2,554.33
Grand Total Receipts for the Month	و دره جود حدد دره جود جود جود جود جود جود جود جود جود جود	\$12,446.75
Grand Total Disbursements for the Month	را ويوم موم موم ويوم دمن ويوم ومان ويوم دمن موم مدم موم سده موم دمن	\$3,008.85
Balance in the Bank August 31, 1970	go den gju 10er gill han ugg var gill fler dag van gip hir slå hir blir	\$9,437.90
RECEIPTS		
	HAMILTON COUNTY	TOTAL
APPROPRIATIONS	\$ 1,333.33	\$1,333.33
OPERATIONS		
Dog Tag Sales	\$ 477.00 \$ 147.00	\$ 582.00 \$ 477.00 \$ 147.00 \$ 15.00
GRAND TOTAL RECEIPTS	\$ 2,554.33	\$2,554.33
DISBURSEMENTS		
SALARIES AND WAGES Salaries and Wages for August, 1970 Retirement, Employer's Contribution Total  SERVICE AND SUPPLIES South Central Bell, local services Frinting and Stationery Auto Upkeep, Sedans	ent des ent des von reis ent dis erj op des des ins dej ent des ins ent des l'en aus des 25 not Cus ent des des han des des ent de j	\$2,449.33 \$ 20.99 \$ 108.00
Auto Upkeep, Trucks	100 mm 100 mm 100 tr. (33 mm 40) em 107 tr. (33 mm 100 mm 100 mm 100 mm 100 mm 100 mm 100 mm 100 mm 100 mm 100 mm 100 mm 100 mm 100 mm 100 mm 100 mm 100 mm 100 mm 100 mm 100 mm 100 mm 100 mm 100 mm 100 mm 100 mm 100 mm 100 mm 100 mm 100 mm 100 mm 100 mm 100 mm 100 mm 100 mm 100 mm 100 mm 100 mm 100 mm 100 mm 100 mm 100 mm 100 mm 100 mm 100 mm 100 mm 100 mm 100 mm 100 mm 100 mm 100 mm 100 mm 100 mm 100 mm 100 mm 100 mm 100 mm 100 mm 100 mm 100 mm 100 mm 100 mm 100 mm 100 mm 100 mm 100 mm 100 mm 100 mm 100 mm 100 mm 100 mm 100 mm 100 mm 100 mm 100 mm 100 mm 100 mm 100 mm 100 mm 100 mm 100 mm 100 mm 100 mm 100 mm 100 mm 100 mm 100 mm 100 mm 100 mm 100 mm 100 mm 100 mm 100 mm 100 mm 100 mm 100 mm 100 mm 100 mm 100 mm 100 mm 100 mm 100 mm 100 mm 100 mm 100 mm 100 mm 100 mm 100 mm 100 mm 100 mm 100 mm 100 mm 100 mm 100 mm 100 mm 100 mm 100 mm 100 mm 100 mm 100 mm 100 mm 100 mm 100 mm 100 mm 100 mm 100 mm 100 mm 100 mm 100 mm 100 mm 100 mm 100 mm 100 mm 100 mm 100 mm 100 mm 100 mm 100 mm 100 mm 100 mm 100 mm 100 mm 100 mm 100 mm 100 mm 100 mm 100 mm 100 mm 100 mm 100 mm 100 mm 100 mm 100 mm 100 mm 100 mm 100 mm 100 mm 100 mm 100 mm 100 mm 100 mm 100 mm 100 mm 100 mm 100 mm 100 mm 100 mm 100 mm 100 mm 100 mm 100 mm 100 mm 100 mm 100 mm 100 mm 100 mm 100 mm 100 mm 100 mm 100 mm 100 mm 100 mm 100 mm 100 mm 100 mm 100 mm 100 mm 100 mm 100 mm 100 mm 100 mm 100 mm 100 mm 100 mm 100 mm 100 mm 100 mm 100 mm 100 mm 100 mm 100 mm 100 mm 100 mm 100 mm 100 mm 100 mm 100 mm 100 mm 100 mm 100 mm 100 mm 100 mm 100 mm 100 mm 100 mm 100 mm 100 mm 100 mm 100 mm 100 mm 100 mm 100 mm 100 mm 100 mm 100 mm 100 mm 100 mm 100 mm 100 mm 100 mm 100 mm 100 mm 100 mm 100 mm 100 mm 100 mm 100 mm 100 mm 100 mm 100 mm 100 mm 100 mm 100 mm 100 mm 100 mm 100 mm 100 mm 100 mm 100 mm 100 mm 100 mm 100 mm 100 mm 100 mm 100 mm 100 mm 100 mm 100 mm 100 mm 100 mm 100 mm 100 mm 100 mm 100 mm 100 mm 100 mm 100 mm 100 mm 100 mm 100 mm 100 mm 100 mm 100 mm 100 mm 100 mm 100 mm 100 mm 100 mm 100 mm 100 mm 100 mm 100 mm 100 mm 100 mm 100 mm 100 mm 100 mm 100 mm	\$ 173.07 \$ 336.08
FIXED CHARGES  Electric Power Board, local services  Employer's F.I.C.A.  Shelter & Pound, kennel supplies  Total	ann dan risk dan dan grap pen dan der dan den dan ken dan dan dan dan den dan den dan den den den den den den den den den de	\$ 18.30 \$ 115.57 \$ 47.74 \$ 181.61

#### DISBURSEMENTS - PAGE 2

	TC	TAL
REPAIRS AND REPLACEMENTS		
Repairs to Building	\$	35.43
Contracts		6.40
Total	\$	41.83
GRAND TOTAL DISBURSEMENTS	\$3,	008.85

# HUMANE EDUCATIONAL SOCIETY, INC. HAMILTON COUNTY DIVISION ANIMAL DEPARTMENT - SERVICE REPORT AUGUST, 1970

Number of New Cases Investigated	- 10
Number of Animals Involved	- 10
Number of Animals in Normal Condition, Released to Owners	t)
Number of Animals in Normal Condition, Released to Shelter and Dest.	- 5
Number of Animals in Shelter and Pound August 1, 1970	- 23
Eumber of Animals Received During the MonthTOTAL	- <u>693</u> 716
Number of Animals Destroyed	- 597
Number of Animals Placed in Homes	- 54
Number of Animals Released to Owner	46
Number of Animals in Shelter and Pound August 31, 1970	- <u>19</u> 716
Total Number of Cats Handled During the Month	- 286
Total Number of Dogs Handled During the Month	- 422
Total Number of Other Animals Handled During the Month	- <u>8</u> 716
Total Number of Ambulance Calls	- 262
Total Number of Police Calls	5
Total Number of Injured Calls	
Total Number of Night Calls	- 11
Total Number of Miles Driven by Trucks	5710

Respectfully submitted, arthur L. Chadwick

Arthur L. Chadwick Superintendent

#### OCTOBER <u>T</u> <u>E</u> <u>R</u> <u>M</u> 1970

(19) foregoing Resolutions were unanimously Adopted on a Roll Call vote, with the following members of the County Council being present and voting "Aye": Councilman Long, Councilman Mayfield, Councilman Newell, Councilman Wilson and Judge Frost. Total present 5. Absent-0.

ON MOTION of Councilman Mayfield, seconded by Councilman Wilson, that the Reports of the various County Officials and County Institutions be accepted, treat same as read, approved, made a matter of record and filed. Total present-5. Absent-0. (FOR PHOTOSTATS OF REPORTS SEE PAGES 17A THROUGH 17N)

ON MOTION of Councilman Mayfield, seconded by Judge Frost, the Meeting was adjourned.

 $|x_{ij}-x_{ij}| \leq |x_{ij}-x_{ij}| \leq |x_{ij}-x_$ 

### $\underline{O} \ \underline{C} \ \underline{T} \ \underline{O} \ \underline{B} \ \underline{E} \ \underline{R} \qquad \underline{T} \ \underline{E} \ \underline{R} \ \underline{M} \qquad \underline{1} \ \underline{9} \ \underline{7} \ \underline{0}$

วิธีพระกับ เกิดสาย (1.30 ก.) พระกับ โดยสาย เ<mark>มื่</mark>อ อยามสาย (1.5)

STATE OF TENNESSEE )
COUNTY OF HAMILTON )

WEDNESDAY, OCTOBER 21, 1970

BE IT REMEMBERED, That on this the 21st day of October, 1970, a Regular Meeting of the County Council was begun and held at the Courthouse, in the City of Chattanooga, when the following proceedings were had, to-wit:-

Present and presiding, the Honorable Chester L. Frost, Chairman.

The County Court Clerk called the Roll of the County Council, and the following constituting a Quorum, answered to their names: Councilman Long, Councilman Mayfield, Councilman Newell, Councilman Wilson and Judge Frost. Total present-5. Absent-0.

The invocation was given by Rev. Don McWhorter, pastor of the Greens Lake Road Church of Christ, who was County Chaplain for the day.

ON MOTION of Councilman Mayfield, seconded by Councilman Wilson, to dispense with the reading of the Minutes of the previous Meeting, treat same as read, approved, made a matter of record and filed. The foregoing Motion was unanimously Adopted by Acclamation. Total present-5. Absent-0.

ON MOTION of Councilman Mayfield, seconded by Councilman Wilson, to defer action on Resolution to Rezone (Petition #80-Gibson) until November 18, 1970. The foregoing Motion was unanimously Adopted by Acclamation. Total present-5. Absent-0.

RESOLUTION-TITLE-A RESOLUTION AMENDING THE HAMILTON COUNTY ZONING REGULATIONS TO PERMIT DAY CARE CENTERS AND DAY CARE HOMES UNDER CERTAIN CONDITIONS IN RESIDENTIAL ZONES.

BE IT RESOLVED, BY THE COUNTY COUNCIL OF HAMILTON COUNTY, TENNESSEE, IN SESSION ASSEMBLED: -

WHEREAS, The Planning Commission has recommended that the County Council amend the Hamilton County Zoning Regulations to allow the establish ment of Day Care Centers and Day Care Homes in residential zones.

NOW, THEREFORE, BE IT RESOLVED that the Hamilton County Zoning Regulations are amended as follows:

1. Add to Section 2 - Definitions, the following definitions of "Day Care Center" and "Day Care Home":

Day Care Center:

institution, or other group that received pay for the care of 8 or more children under 17 years of age for less than 24 hours per day, without transfer of custody. The term "Day Care Center" also includes child development centers, nursery schools, day nurseries, play-schools, and kindergartens, as well as agencies providing before-and-after-school care, regardless of name, purpose, or

#### 

Day Care Home:

auspices. (Excluding schools graded 1-12 and kindergartens operated by governmental units or by religious organizations.

A home operated by any person who received pay for providing less than 24-hour supervision and care, without transfer of custody, for 5, 6, or 7 children under 17 years of age who are not related to the operator and whose parents or guardian are not residents of the household. (A license is not required for a home providing care for fewer than 5 children.)

2. Add to Section 501.14 (and therefore 601.11) - (Urban Residence District and Rural Residence District), Principal Uses Permitted:

Day Care Homes

Kindergartens operated by governmental agencies and religious organizations

- 3. Add Sections 501.36 and 601.34 (Additional Uses Permitted, Upon Conditional Permit):

  Day Care Centers
- 4. Add Section 1304.3229 (Under Power to Direct Issuance of Conditional and Temporary Permits) to read as follows:

1304.3229 Day Care Centers

A Conditional Permit may be granted for a Day Care Center on condition that the location, means of ingress and egress, building plans and elevations and such other pertinent items of the development as deemed reasonable to maintain the residential character of the neighborhood, be approved by the Planning Commission with appeal to the County Council as provided for in Section 1304.3229 of this regulation.

BE IT FURTHER RESOLVED, that this resolution take effect from and after its passage, the public welfare requiring it.

/S/ Chester L. Frost MEMBER OF THE COUNTY COUNCIL

ON MOTION of Judge Frost, seconded by Councilman Mayfield, the foregoing Resolution was unanimously Adopted on a Roll Call vote, with the following members of the County Council being present and voting "Aye": Councilman Long, Councilman Mayfield, Councilman Newell, Councilman Wilson and Judge Frost. Total present-5. Absent-0.

ON MOTION of Councilman Mayfield, seconded by Councilman Wilson, that by agreement of all parties concerned Resolution to Rezone #85 ( L. W. Rhodes) be sent back to the Zoning and Planning Commission for their action. The foregoing Motion was unanimously Adopted by Acclamation. Total present-5. Absent-0.

RESOLUTION-TITLE-INITIAL RESOLUTION AUTHORIZING THE ISSUANCE OF \$2,000,000.00 GENERAL IMPROVEMENT BONDS OF HAMILTON COUNTY, TENNESSEE.

BE IT RESOLVED by the County Council of Hamilton County, Tennessee, that there shall be issued the general obligation bonds of said County under the provisions of Sections 5-1019 to 5-1030, inclusive, Tennessee Code Annotated in the principal amount of \$2,000,000.00 for the purpose of constructing improvements and extensions to hospitals

#### <u>OCTOBER TERM 1970</u>

and health centers in Hamilton County, Tennessee, including the acquisition of property both real and personal, appurtenant thereto or connected with such projects.

Said bonds shall bear interest at a rate or rates not exceeding seven percent (7%) per annum and shall be payable exclusively from ad valorem taxes to be levied on all taxable property within Hamilton County without limitation as to rate or amount, and adequate provision will be made for raising annually by taxation on such property a sum sufficient to pay the interest on and principal of such bonds as the same shall become due.

Adopted and approved the 21 day of Oct. 1970.

/s/ Chester L. Frost
COUNTY JUDGE

Attest:

/s/ David M. Ramsey
COUNTY COURT CLERK

(SEAL)

ON MOTION of Judge Frost, seconded by Councilman Mayfield, the foregoing Resolution was unanimously Adopted on a Roll Call vote, with the following members of the County Council being present and voting "Aye": Councilman Long, Councilman Mayfield, Councilman Newell, Councilman Wilson and Judge Frost. Total present-5. Absent-0.

RESOLUTION-TO AMEND THE SCHOOL FUND BUDGET BY ADDING THE FOLLOWING:

INSTRUCTION
ATTENDANCE SERVICE
CAPITAL OUTLAY

\$126,000.00 1,000.00 190,000.00 \$317,000.00

BE IT RESOLVED, BY THE COUNTY COUNCIL OF HAMILTON COUNTY, TENNESSEE, IN SESSION ASSEMBLED:-

WHEREAS, funds are available in the current fiscal year.

NOW, THEREFORE, BE IT RESOLVED, BY THE COUNTY COUNCIL OF HAMILTON COUNTY,

TENNESSEE, IN SESSION ASSEMBLED: That the School Fund Budget is hereby amended by adding:

Instruction \$126,000.00; Attendance Service \$1,000.00; Capital Outlay \$190,000.00.

BE IT FURTHER RESOLVED, that this Resolution take effect from and after its passage, the public welfare requiring it.

/s/ Luke Wilson
MEMBER OF THE COUNTY COUNCIL

ON MOTION of Councilman Wilson, seconded by Councilman Mayfield, the foregoing Resolution was unanimously Adopted on a Roll Call vote, with the following memebers of the County Council being present and voting "Aye": Councilman Long, Councilman Mayfield, Councilman Newell, Councilman Wilson and Judge Frost. Total present-5. Absent-0.

#### 

RESOLUTION-TITLE-TO AMEND THE COUNTY GENERAL FUND
BUDGET BY ADDING OR DEDUCTING THE FOLLOWING:

ADD-HEALTH DEPARTMENT-TB PROJECT \$105,376.00

ADD-HEALTH DEPARTMENT-IMMUNIZATION PROJECT-FEDERAL 8,764.00

DEDUCT-HEALTH DEPARTMENT-COUNTY-WIDE FAMILY
PLANNING-FEDERAL (4,521.00)

\$109,619.00

BE IT RESOLVED, BY THE COUNTY COUNCIL OF HAMILTON COUNTY, TENNESSEE, IN SESSION ASSEMBLED:-

WHEREAS, Additional funds are available in the current fiscal year, in certain programs; and

WHEREAS, Certain Federal Programs have been reduced.

NOW, THEREFORE, BE IT RESOLVED, BY THE COUNTY COUNCIL OF HAMILTON COUNTY,

TENNESSEE, IN SESSION ASSEMBLED: That the County General Fund Budget be amended by adding:

Health Department-T.B. Project \$105,376.00; Health Department Immunization Project 
Federal \$8,764.00 and by deducting; Health Department County-Wide Family Planning 
Federal, \$4,521.00.

BE IT FURTHER RESOLVED, that this Resolution take effect from and after its passage, the public welfare requiring it.

/s/ Frank Newell
MEMBER OF THE COUNTY COUNCIL

ON MOTION of Councilman Newell, seconded by Councilman Long, the foregoing Resolution was unanimously Adopted on a Roll Call vote, with the following members of the County Council being present and voting "Aye": Councilman Long, Councilman Mayfield, Councilman Newell, Councilman Wilson and Judge Frost. Total present-5. Absent-0.

RESOLUTION-TITLE-TO DECLARE INDUSTRIAL BOULEVARD A DISTRICT ROAD.

BE IT RESOLVED, BY THE COUNTY COUNCIL OF HAMILTON COUNTY, TENNESSEE, IN SESSION ASSEMBLED:-

THAT, Industrial Boulevard leading from U. S. Hwy. #27 in a westward direction 0.60 of a mile to Back Valley Road, be declared a district road 2nd Class.

The above named road is in the 3rd Civil District of Hamilton County at Bakewell, has an 80" R/W, a 6" stone base and a 4" Plant mix pavement.

BE IT FURTHER RESOLVED, That this Resolution take effect from and after its passage, the public welfare requiring it.

/s/ Bob Long

MEMBER OF THE COUNTY COUNCIL

ON MOTION of Councilman Long, seconded by Councilman Mayfield, the foregoing Resolution was unanimously Adopted by Acclamation. Total present-5. Absent-0.

RESOLUTION-TITLE-ACCEPTING BID OF AUSTIN MOTORS, INC. FOR THREE (3) 1971 MODEL AUTOMOBILES FOR THE SHERIFF'S DEPARTMENT IN THE AMOUNT OF \$7907.09.

BE IT RESOLVED, BY THE COUNTY COUNCIL OF HAMILTON COUNTY, TENNESSEE, IN SESSION ASSEMBLED:-

WHEREAS, in response to public advertisement bids were received for the purchase of three automobiles and,

WHEREAS, the bid of Austin Motors, Inc. was considered the lowest and best bid received.

NOW THEREFORE BE IT RESOLVED BY THE COUNTY COUNCIL OF HAMELTON COUNTY,

TENNESSEE IN SESSION ASSEMBLED: That the Purchasing Agent is hereby authorized to accept
the bid of Austin Motors, Inc. for three automobiles in the amount of \$7907.09.

Same to be paid out of County General Fund.

BE IT FURTHER RESOLVED: That this resolution take effect from and after its passage, the public welfare requiring it.

/s/ Frank Newell
MEMBER OF THE COUNTY COUNCIL

ON MOTION of Councilman Newell, seconded by Councilman Mayfield, the foregoing Resolution was unanimously Adopted on a Roll Call vote, with the following members of the County Council being present and voting "Aye": Councilman Long, Councilman Mayfield, Councilman Newell, Councilman Wilson and Judge Frost. Total present-5. Absent-0.

RESOLUTION-TITLE-ACCEPTING BID OF GULF OIL CORPORATION FOR APPROXIMATELY 65,000 GALLONS OF PREMIUM GASOLINE FOR THE GAS STATION IN THE AMOUNT OF \$.1269.

BE IT RESOLVED, BY THE COUNTY COUNCIL OF HAMILTON COUNTY, TENNESSEE, IN SESSION ASSEMBLED:-

WHEREAS, in response to public advertisement bids were received for the purchase of gasoline and,

WHEREAS, the bid of Gulf Oil Corporation was considered the lowest and best bid received.

NOW THEREFORE BE IT RESOLVED BY THE COUNTY COUNCIL OF HAMILTON COUNTY,

TENNESSEE IN SESSION ASSEMBLED: That the Purchasing Agent is hereby authorized to accept

the bid of Gulf Oil Corporation for approximately 65,000 gallons of Premium Gasoline in

the amount of \$.1269.

Same to be paid out of County General Fund.

BE IT FURTHER RESOLVED: That this resolution take effect from and after its passage, the public welfare requiring it.

/s/ Luke Wilson
MEMBER OF THE COUNTY COUNCIL

ON MOTION of Councilman Wilson, seconded by Councilman Mayfield, the foregoing Resolution was unanimously Adopted on a Roll Call vote, with the following members of the County Council being present and voting "Aye": Councilman Long, Councilman Mayfield, Councilman Newell, Councilman Wilson and Judge Frost. Total present-5. Absent-0.

ON MOTION of Councilman Mayfield, seconded by Councilman Wilson, that the Reports of the various County Officials and County Institutions be accepted, treat same as read, approved, made a matter of record and filed. The foregoing Motion was unanimously Adopted by Acclamation. Total present-5. Absent-1. (PHOTOSTATS OF REPORTS PAGES 23-28)

JOHN C. GOINS, JUDGE

JAMES F. MORGAN, JUDGE

JOE N. HUNTER, JUDGE

DAVID TOM WALKER, JUDGE

## Circuit Court of Hamilton County

CHATTANOOGA, TENNESSEE 37402

LUCILE HIXSON, CLERK

TO THE HONORABLE CHESTER FROST, JUDGE HAMILTON COUNTY, TENNESSEE

Receipts for September, Balance Forwarded	1970	\$ 16,498.74 21,649.64 38,148.38
DISBURSEMEN TS:		
Railway Express	8.20	
Railway Express	7.60	
W. R. Nobles, Trustee	21,649.64	
Xerox Corp.	467.18	
Railway Express	7.90	
Railway Express	7.60	
Governmental Guide	5.00	
Judith Brown	475.00	
Anna Crawford	475.00	
Carolyn Crowe	420.00	
Hannah Hale	475.00	
Phoebe Hamilton	525.00	
Bettye Held	525.00	
Lucile Hixson	1,375.00	
Judith Howard	650.00	
Mary Howard	475.00	
Gertrude Hunnicutt	650.00	
Vera Hutson	525.00	
Judith Jackson	420.00	
Barbara Jones	525.00	
Margie McGuffie	420.00 525.00 500.00	
Virginia Moses	420.00	
Pamela Ringley	475.00	
Anne Rose	600.00	
Linda Sanders	420.00	
Donald Sneed	225.00	
Tommy Sneed	105.00	
Joan Talley	420.00	
Karen Teague	385.00	
Paula Teague	475.00	
Lois Whaley	475.00	
Louise Worley	420.00	
	34,588.12	
EXCESS		3,560.26

I, LUCILE HIXSON, Clerk of the Circuit Court and General Sessions Court hereby certify that the foregoing is a true and correct copy of the receipts and disbursements of Circuit Court and Excess Fees from General Sessions Court.

Sworn to and subscribed before me UCALE HIXSON, CLERK

23

# OFFICE OF CRIMINAL COURT CLERK HAMILTON COUNTY CLYDE M. SANDERS, CLERK October 20, 1970

TO: HONORABLE CHESTER L. FROST, COUNTY JUDGE, HAMILTON COUNTY, TENNESSEE

REPORT OF CLERK'S FEES COLLECTED AND DISBURSED BY THE OFFICE OF THE CRIMINAL COURT CLERK AND OFFICE OF CLERK OF THE COURT OF GENERAL SESSIONS, CRIMINAL DIVISION:

FROM: September 1, 1970 THRU: September 30, 1970

Reference is made to the cash receipts in the records of both offices, which show in detail each item of collection and the same are hereby made a part of this report.

same are hereby made a part	or onto reports.	
RECEIPTS: Balance of Fees on hand	CRIMINAL COURT	SESSIONS COURT
as of Sept. 1, 1970	\$ 10,221.72	\$ None
Receipts for Sept.1970	6,216.52	4,571.55
Excess Fees from Court of General Sessions	1,732.06	
TOT ALS:	\$ 18,170.30	\$ <u>4,571.55</u>
DISBURSEMENTS: Salaries:		
Clyde M. Sanders, Clerk	\$ <u>1,375.00</u>	
Leon Haley, Jr.	875.00	
Edna M. Camp	675.00	
Benton H. Pitts	550.00	
Sara M. Caperton	550.00	
Charles E. Crowe	550.00	
James P. Turner	550.00	
B. Gary Harris	550.00	
Walter A. Goldston	550.00	
Chas. H. Sutherland		725.00
Chas. H. McArthur		625.00
Floyd E. Wiggins		<u>550.00</u>
Daniel Seebeck		550.00
William Knowlen		550,00
Other:		
Hamilton County-Payment of Excess Fees as of Sept. 1, 1970	10,221.72	
Dietzen, Parks & Dietzen,		
Attorneys: Filing Clerk's	250.00	
Rwalway Express Agency	16.40	
TOTALS:	\$ 16,713.12	\$ 3,000.00
BALANCE OF FEES AS OF <u>Sept. 30, 1970</u>	\$ <u>1,457.18</u>	\$ 1,571.55
STATE OF TENNESSEE) COUNTY OF HAMILTON) I, Clyde M. Sanders, Clerk of the Criminal Division, Court of General County, do hereby certify the foreport of the Clerk's Fees collected from September 1985.	me Criminal Court a eral Sessions, of s oregoing to be a to ected and disbursed	and Clerk of the said State and rue and correct l by me as such
	Fly h IN	Vandun
Sworm and subscribed to before a		COURT CLERK

Notary Public

7-8-73

1

Sworn and subscribed to before me this 20 day of October 19 70

My commission expares: 7-8-73

# W. R. (BILL) NOBLES, TRUSTEE HAMILTON COUNTY, TENNESSEE

ROOM 110 COURT HOUSE CHATTANOOGA, TENNESSEE 37402

REPORT FOR MONTH OF 196 20

क्रिमानुष्य है। सिन्नार्थक

DEFACIMENT	The same of the same of the same of the same of the same of the same of the same of the same of the same of the same of the same of the same of the same of the same of the same of the same of the same of the same of the same of the same of the same of the same of the same of the same of the same of the same of the same of the same of the same of the same of the same of the same of the same of the same of the same of the same of the same of the same of the same of the same of the same of the same of the same of the same of the same of the same of the same of the same of the same of the same of the same of the same of the same of the same of the same of the same of the same of the same of the same of the same of the same of the same of the same of the same of the same of the same of the same of the same of the same of the same of the same of the same of the same of the same of the same of the same of the same of the same of the same of the same of the same of the same of the same of the same of the same of the same of the same of the same of the same of the same of the same of the same of the same of the same of the same of the same of the same of the same of the same of the same of the same of the same of the same of the same of the same of the same of the same of the same of the same of the same of the same of the same of the same of the same of the same of the same of the same of the same of the same of the same of the same of the same of the same of the same of the same of the same of the same of the same of the same of the same of the same of the same of the same of the same of the same of the same of the same of the same of the same of the same of the same of the same of the same of the same of the same of the same of the same of the same of the same of the same of the same of the same of the same of the same of the same of the same of the same of the same of the same of the same of the same of the same of the same of the same of the same of the same of the same of the same of the same of the same of the sa	
OPENING BALANCE	12,580	20
TAX-LEVY		
DO 1% Commission	29,732	62
DO 24 "	1,211	65
DO		
DO		
DO		
DO	}	
DO		
GENERAL RECEIPTS DETAIL ON BACK		
TOTAL — CREDITS	1.5.201	4347
WARRANTS PAID DETAIL ON BACK	19,686	eye"
2'; COMMISSION ON TAX COLLECTIONS		
1% COMMISSION ON GENERAL RECEIPTS		
MISC. — DEBITS —		
TOTAL DEBITS	10.686	25
NET CLOSING BALANCE		ಕಂ
5 5 5 1.45 0 0 5		

Trereby certify that the foregoing is a true report for t	the above stated Department for the Month of
, 196 7 2	
Sworn to before me	W.R. Molly
This day of Can , 1967	W. R. Nobles, Trustee, Hamilton County, Tennessee
Notary Public My Commission Expires Jan.	7, 1971

RECEIPTS DETAIL		
. Excess Feos Paid	12,580	00
Robt. K. Walker, Atty.	- 300	00
Robt. W. Summar, C&M	21	75
Helen P. Graig, Annual Report	90	00
DISBURSEMENTS DETAIL		
W. R. Nobles	1,575	00
Katherine Holland	870	00
Mary Eldridge	675	റാ
. Donothy Smith	575	00
Tot Mirriby	575	00
Helen P. Graig	೯೭೭	00
Martha Donahue	£.4£.	00
EJ nOne ÇngendOn	1:52	00
Helen Devone	1-20	00
Wantpa Googanhana	1-00	00

# HUMANE EDUCATIONAL SOCIETY, INC. HAMILTON COUNTY FINANCIAL STATEMENT SEPTEMBER, 1970

#### AGENCY RECAPITULATION

			9,437.00	
Agency Income for September				
هه ميها دمن وي	and 有证 Ame CID 水素素 水红 不同日	$\mathcal{G}^{\bullet}$	7,343.17	
		7 th	Contract of the section of the section of the section of the section of the section of the section of the section of the section of the section of the section of the section of the section of the section of the section of the section of the section of the section of the section of the section of the section of the section of the section of the section of the section of the section of the section of the section of the section of the section of the section of the section of the section of the section of the section of the section of the section of the section of the section of the section of the section of the section of the section of the section of the section of the section of the section of the section of the section of the section of the section of the section of the section of the section of the section of the section of the section of the section of the section of the section of the section of the section of the section of the section of the section of the section of the section of the section of the section of the section of the section of the section of the section of the section of the section of the section of the section of the section of the section of the section of the section of the section of the section of the section of the section of the section of the section of the section of the section of the section of the section of the section of the section of the section of the section of the section of the section of the section of the section of the section of the section of the section of the section of the section of the section of the section of the section of the section of the section of the section of the section of the section of the section of the section of the section of the section of the section of the section of the section of the section of the section of the section of the section of the section of the section of the section of the section of the section of the section of the section of the section of the section of the section of the section of the section of the section of the secti	
	eranan yayika sarran yaktarin ahadi yekirinin k	d amounds	g Channelle Garage and Channelle St. St. St. St. St. St. St. St. St. St.	
			COTALS	
\$1,	,333.33	0	1,303.33	
\$3. \$3. \$S.	204.00 273.00 2.00	v: 0: 0:	407.00 206.00 273.00 2.00	
\$2	,219.33	Ş	2,229.53	
aan hagii Curu d aan qara qara c ara cara qara b	AC) CUP ACE OF AGE OF AGE	क क्षेत्र	2,813.71 41.55 2,455.26	
100 C/V 6,070 C	000 kgs (ner (kg) kg) (g ) kg) 004 (3,5 (ne kg) - E (55) (kk) 054 kg) (07 kg) ke) (g )	ા છે.	810.54	
	State with state care care to a first state of the state of the state of the state of the state of the state of the state of the state of the state of the state of the state of the state of the state of the state of the state of the state of the state of the state of the state of the state of the state of the state of the state of the state of the state of the state of the state of the state of the state of the state of the state of the state of the state of the state of the state of the state of the state of the state of the state of the state of the state of the state of the state of the state of the state of the state of the state of the state of the state of the state of the state of the state of the state of the state of the state of the state of the state of the state of the state of the state of the state of the state of the state of the state of the state of the state of the state of the state of the state of the state of the state of the state of the state of the state of the state of the state of the state of the state of the state of the state of the state of the state of the state of the state of the state of the state of the state of the state of the state of the state of the state of the state of the state of the state of the state of the state of the state of the state of the state of the state of the state of the state of the state of the state of the state of the state of the state of the state of the state of the state of the state of the state of the state of the state of the state of the state of the state of the state of the state of the state of the state of the state of the state of the state of the state of the state of the state of the state of the state of the state of the state of the state of the state of the state of the state of the state of the state of the state of the state of the state of the state of the state of the state of the state of the state of the state of the state of the state of the state of the state of the state of the state of the state of the state of the state	13	21.13 170.29 111.57 376.19 57.44 99.08	
	EAC SI SSSSS	EAMILION COUNTY \$1,333.33 \$ 407.00 \$ 204.00 \$ 273.00 \$ 2.00 \$ 2.219.33	#AMILTON COUNTY \$1,333.33 \$ \$ 407.00 \$ \$ 204.00 \$ \$ 273.00 \$	

Total -

#### DISBURSEMENTS - PAGE 2

REPAIRS AND REPLACEMENTS		FOTALS
Contracts Total	Ş	5.19
Total	Ş	5.19
PUBLICITY AND EDUCATION Travel and Conventions Total	\$ \$	148.40 148.40
	-	1 11 16
GRAND TOTAL DISBURSEMENTS	\$	5,3T0.00

# HUMANE EDUCATIONAL SOCIETY, INC. HAMILTON COUNTY DIVISION ANIMAL DEPARTMENT - SERVICE REPORT SEPTEMBER, 1970

Number of New Cases investigated	AN STORE STATE STATE STATE STATE STATE STATE STATE STATE STATE	- 1.
Number of Animals Involved	and some data, high state from 8664 state \$450 FEC	· 2.
Number of Animals in Normal Condition, Released to Owners -	\$25 this april april 200 too week man \$40 field \$200	٤
Number of Animals in Normal Condition, Released to Shelter	and Dest.	- 5
Number of Animals in Shelter and Pound September 1, 1970	nua dina cina università april 10 Au anni 11 Au anni 12 Au anni	29
Number of Animals Received During the Month	rotal	645 664
Number of Animals Destroyed	the state data gain again agus anns anns chus thich aide	51.4
Number of Animals Flaced in Homes	يدي وريد خير وريد مدي فيده عدي فيده وريد وريد	- 73
Number of Animals Released to Owner	است های جنب است کال کست ایچ چنب خان دربا	· 4 {
Number of Animals in Shelter and Pound September 30, 1970	notal	29 668
Total Number of Cats Handled During the Month	the spin will seem the same this date than \$250	~25¢
Total Number of Dogs Handled During the Month	ودي برزي ساوي مسه ويها لكان دوليا بيور ساد وي	-367
Total Number of Other Animals Handled During the Month (1 rabbit, 1 o'possum, 1 hamster, 4 ponies)	Potal	
Total Number of Ambulance Calls	الله محلة عليه عليه الله المحلة الله عليه الله المحلة الله المحلة الله المحلة الله المحلة الله المحلة الله	-353
Total Number of Police Calls	والهن مدينه ميش منت سند منت المنا شيد ويون مديد ويون	<b>-</b> ∽ €
Total Number of Injured Calls	The STO and says are also also fore they give size gifts	- 11
Total Number of Night Calls	no new new new new new man dich all 9 (27) the	- 15
Total Number of Miles Driven by Trucks		,152

Respectfully submitted, archer f. Chadence ke

Makan

Arthur L. Chadwick Superintendent

#### <u>O C T O B E R</u> <u>T E R M</u> <u>1 9 7 0</u>

RESOLUTION-TITLE-ACCEPTING BID OF HAJOCA CORPORATION FOR ONE (1) GAS FIRED WATER HEATING SYSTEM, MODEL NO. CF-470-TH LOCHINVAR, FOR THE EAST RIDGE ELEMENTARY SCHOOL IN THE AMOUNT OF \$1567.00.

BE IT RESOLVED, BY THE COUNTY COUNCIL OF HAMILTON COUNTY, TENNESSEE, IN SESSION ASSEMBLED:-

WHEREAS, in response to public advertisement bids were received for the purchase of one heating system, and,

WHEREAS, the bid of Hajoca Corporation was considered the lowest and best bid received.

NOW THEREFORE BE IT RESOLVED BY THE COUNTY COUNCIL OF HAMILTON COUNTY,

TENNESSEE, IN SESSION ASSEMBLED: That the Purchasing Agent is hereby authorized to

accept the bid of Hajoca Corporation for one Gas Fired Water Heating System, Model no.

CF-470-TH Lochinvar, in the amount of \$1567.00.

Same to be paid out of County General Fund.

BE IT FURTHER RESOLVED: That this resolution take effect from and after its passage, the public welfare requiring it.

/s/ Luke Wilson
MEMBER OF THE COUNTY COUNCIL

ON MOTION of Councilman Wilson, seconded by Councilman Mayfield, the foregoing Resolution was unanimously Adopted on a Roll Call vote, with the following members of the County Council being present and voting "Aye": Councilman Long, Councilman Mayfield, Councilman Newell, Councilman Wilson and Judge Frost. Total present-5. Absent-0.

ON MOTION of Councilman Mayfield, seconded by Judge Frost, the Meeting was adjourned.

on the second of the second of the second of the second of the second of the second of the second of the second of the second of the second of the second of the second of the second of the second of the second of the second of the second of the second of the second of the second of the second of the second of the second of the second of the second of the second of the second of the second of the second of the second of the second of the second of the second of the second of the second of the second of the second of the second of the second of the second of the second of the second of the second of the second of the second of the second of the second of the second of the second of the second of the second of the second of the second of the second of the second of the second of the second of the second of the second of the second of the second of the second of the second of the second of the second of the second of the second of the second of the second of the second of the second of the second of the second of the second of the second of the second of the second of the second of the second of the second of the second of the second of the second of the second of the second of the second of the second of the second of the second of the second of the second of the second of the second of the second of the second of the second of the second of the second of the second of the second of the second of the second of the second of the second of the second of the second of the second of the second of the second of the second of the second of the second of the second of the second of the second of the second of the second of the second of the second of the second of the second of the second of the second of the second of the second of the second of the second of the second of the second of the second of the second of the second of the second of the second of the second of the second of the second of the second of the second of the second of the second of the second of the second of the second of the second of the second of

Chalrman CHAIRMAN

STATE OF TENNESSEE )

WEDNESDAY, NOVEMBER 4, 1970

COUNTY OF HAMILTON )

BE IT REMEMBERED, That on this the 4th day of November, 1970, a Regular Meeting of the County Council was begun and held at the Courthouse, in the City of Chattanooga, when the following proceedings were had, to-wit:-

Present and presiding, the Honorable Chester L. Frost, Chairman.

The County Court Clerk called the Roll of the County Council, and the following, constituting a Quorum, answered to their names: Councilman Long, Councilman Mayfield, Councilman Newell, Councilman Wilson and Judge Frost. Total present-5. Absent-0.

The invocation was given by Rev. Glenn Patterson, Pastor of the Highland Plaza Methodist Church, who was County Chaplain for the day.

ON MOTION OF Councilman Mayfield, seconded by Councilman Wilson, to dispense with the reading of the Minutes of the previous meeting, treat same as read, approved, made a matter of record and filed. The foregoing Motion was unanimously Adopted by Acclamation. Total present-5. Absent-0.

ON MOTION of Judge Frost, seconded by Councilman Mayfield, to refer a drainage problem in the Murray Hills Estates Subdivision to the County Manager and to the County Engineer for their study and recommendations, and requesting that they report their findings to the County Council. '(The County Manager is aware of the condition that exists there.) The foregoing Motion was unanimously Adopted by Acclamation. Total present-5. Absent-0.

ON MOTION of Judge Frost, seconded by Councilman Long, to deny the petition of Atlas Chemical Industries for Conditional Permit to construct and operate a mixing and packaging plant (mixture of ammonium nitrate and diesel fuel oil, a low grade explosive) on their property in Ooltewah. The foregoing Motion was unanimously Adopted by Acclamation. Total present-5. Absent-0.

RESOLUTION-TITLE-REZONING FROM RURAL RESIDENTIAL DISTRICT TO GENERAL BUSINESS DISTRICT A TRACT OF LAND BEING LOT 5 OF PITNER'S ADDITION TO EAST BRAINERD. THIS TRACT IS LOCATED 595.5' EAST OF THE EAST LINE OF GRAYSVILLE ROAD, FRONTS 100' ON THE SOUTH LINE OF EAST BRAINERD ROAD AND EXTENDS SOUTHWARDLY BETWEEN PARALLEL LINES 330' TO THE NORTH LINE OF LOT 29.

BE IT RESOLVED, BY THE COUNTY COUNCIL OF HAMILTON COUNTY, TENNESSEE, IN SESSION ASSEMBLED:-

WHEREAS, Mr. James W. Trotter petitioned The Chattanooga-Hamilton County

Planning Commission to rezone a tract of land on East Brainerd Road and Graysville Road,

and said Planning Commission after hearing recommended that said petition be approved;

and

WHEREAS, Mr. Trotter requested that the County Council consider said petition

#### $\underline{N} \underline{O} \underline{V} \underline{E} \underline{M} \underline{B} \underline{E} \underline{R} \underline{T} \underline{E} \underline{R} \underline{M} \underline{1} \underline{9} \underline{7} \underline{0}$

and notice has been published in a newspaper in general circulation in Hamilton County that the County Council would hold a public hearing on November 4, 1970, concerning the passage of this Resolution, as required by law, and such hearing having been held.

NOW, THEREFORE, BE IT RESOLVED, BY THE COUNTY COUNCIL OF HAMILTON COUNTY,

TENNESSEE, IN SESSION ASSEMBLED: That the Zoning Resolution of Hamilton County be amended to rezone from Rural Residential District to General Business District a tract of land
being Lot 5 of Pitner's Addition to East Brainerd. This tract is located 595.5' East of
the East line of Graysville Road, fronts 100' on the South line of East Brainerd Road and
extends Southwardly between parallel lines 330' to the North line of Lot 29.

BE IT FURTHER RESOLVED, That this Resolution take effect from and after its passage, the public welfare requiring it.

/s/ Luke Wilson
MEMBER OF THE COUNTY COUNCIL

ON MOTION of Councilman Wilson, seconded by Councilman Mayfield, the foregoing Resolution was unanimously Adopted by Acclamation. Total present-5. Absent-0.

RESOLUTION-TITLE-REZONING FROM AGRICULTURAL DISTRICT TO URBAN RESIDENTIAL DISTRICT A TRACT OF LAND BEING LOTS 18 & 19 OF THE LEONARD HAMIL SUBDIVISION. THIS TRACT IS LOCATED 405' WEST OF THE WEST LINE OF HIGHWAY 153, FRONTS 200' ON THE NORTH LINE OF COWART DRIVE AND EXTENDS NORTHEASTWARDLY BETWEEN PARALLEL LINES TO THE SOUTHERN LINE OF NORTHERN HILLS SUBDIVISION, THE WESTERN LINE BEING 215.3', THE EASTERN LINE BEING 218.1'.

BE IT RESOLVED, BY THE COUNTY COUNCIL OF HAMILTON COUNTY, TENNESSEE, IN SESSION ASSEMBLED:-

WHEREAS, Mr. Billy G. Rievley petitioned The Chattanooga-Hamilton County Regional Planning Commission to rezone a tract of land on Highway 153 and Hamil Road, and said Planning Commission after hearing recommended that said petition be approved; and

WHEREAS, Mr. Rievley requested that the County Council consider said petition and notice has been published in a newspaper in general circulation in Hamilton County that the County Council would hold a public hearing on November 4, 1970, concerning the passage of this Resolution, as required by law, and such hearing having been held.

NOW, THEREFORE, BE IT RESOLVED, BY THE COUNTY COUNCIL OF HAMILTON COUNTY,

TENNESSEE, IN SESSION ASSEMBLED: That the Zoning Resolution of Hamilton County be amended to rezone from Agricultural District to Urban Residential District a tract of land
being Lots 18 & 19 of the Leonard Hamil Subdivision. This tract is located 405' West of
the West line of Highway 153, fronts 200' on the North line of Cowart Drive and extends
Northeastwardly between parallel lines to the Southern line of Northern Hills Subdivision,
the Western line being 215.3', the Eastern line being 218.1'.

BE IT FURTHER RESOLVED, That this Resolution take effect from and after its passage, the public welfare requiring it.

/s/ Luke Wilson
MEMBER OF THE COUNTY COUNCIL

ON MOTION of Councilman Wilson, seconded by Councilman Mayfield, the foregoing Resolution was unanimously Adopted by Acclamation. Total present-5. Absent-0.

RESOLUTION-TITLE-REZONING FROM AGRICULTURAL DISTRICT TO URBAN RESIDENTIAL DISTRICT A TRACT OF LAND BEING A PART OF THE NORTHEAST QUARTER OF SECTION '1, TOWNSHIP' 6, NORTH OR TWO SOUTH, RANGE 3, WEST OF THE BASIS LINE OCOEE DISTRICT. THIS TRACT IS LOCATED IN THE NORTHEAST CORNER OF SECTION 1, BEGINS AT THE INTERSECTION OF MACKEY BRANCH AND THE NORTH LINE OF SECTION 1, EXTENDS SOUTH-EASTWARDLY ALONG THE NORTH LINE OF SECTION 1 FOR SOME 500 TO A POINT 107.25 WEST OF THE EASTERN SECTION LINE, THENCE SOUTHWESTWARDLY, BEING 107.25' WEST OF AND PARALLEL WITH SAID SECTION LINE FOR 1072.5', THENCE NORTHWESTWARDLY FOR 739' TO THE AKINS BUILDING CORPORATION LINE, THENCE NORTHEASTWARDLY 100', THENCE SOUTHWESTWARDLY ALONG THE NORTH LOT LINES OF HOLLY HILLS SUBDIVISION FOR 537.6' TO MACKEY BRANCH, THENCE NORTHEASTWARDLY ALONG THE CENTER LINE OF MACKEY BRANCH TO ITS INTERSECTION WITH THE NORTHERN LINE OF SECTION 1, THE POINT OF BEGINNING.

BE IT RESOLVED, BY THE COUNTY COUNCIL OF HAMILTON COUNTY, TENNESSEE, IN SESSION ASSEMBLED:--

WHEREAS, Mr. Claude N. Reid petitioned The Chattanooga-Hamilton County
Regional Planning Commission to rezone a tract of land at the intersection of Mackey
Branch, and said Planning Commission after hearing recommended that said petition be
approved; and

WHEREAS, Mr. Reid requested that the County Council consider said petition and notice has been published in a newspaper in general circulation in Hamilton County that the County Council would hold a public hearing on November 4, 1970, concerning the passage of this Resolution, as required by law, and such hearing having been held.

NOW, THEREFORE, BE IT RESOLVED, BY THE COUNTY COUNCIL OF HAMILTON COUNTY,
TENNESSEE, IN SESSION ASSEMBLED: That the Zoning Resolution of Hamilton County be
amended to rezone from Agricultural District to Urban Residential District a tract of
land being a part of the Northeast Quarter of Section 1, Township 6, North or Two South,
Range 3, West of the basis line Ocoee District. This tract is located in the Northeast
corner of Section 1, begins at the intersection of Mackey Branch and the North line of
Section 1, extends Southeastwardly along the North line of Section 1 for some 500' to a
point 107.25' West of the Eastern Section line, thence Southwestwardly being 107.25'
West of and parallel with said Section line for 1072.5', thence Northwestwardly for 739'
to the Akins Building Corporation Line, thence Northeastwardly 100', thence Southwestwardly along the North lot lines of Holly Hills Subdivision for 537.6' to Mackey Branch
thence Northeastwardly along the center line of Mackey Branch to its intersection with
the Northern line of Section 1, the point of beginning.

BE IT FURTHER RESOLVED, that this Resolution take effect from and after its passage, the public welfare requiring it.

` <u>/s/</u>	Cl	ieste	er L.	Fr	cost	
MEMBER						CIL

Action taken Approved

#### 

ON MOTION of Judge Frost, seconded by Councilman Mayfield, the foregoing Resolution was unanimously Adopted by Acclamation. Total present-5. Absent-0.

RESOLUTION-TITLE-PROPOSAL TO REGULATE THE HOLDING OF "ROCK FESTIVALS" AND TO REFER SAME TO THE CHATTANOOGA-HAMILTON COUNTY PLANNING COMMISSION FOR STUDY AND RECOMMENDATION.

WHEREAS, The Hamilton County Council is aware of the fact that the holding of open air music programs commonly referred to as "ROCK FESTIVALS" are attracting large numbers of young people from various parts of the Country, and there has been some inquiry with reference to the holding of one of the so called "ROCK FESTIVALS" in Hamilton County; and

WHEREAS, all the reports from the communities where these festivals are held indicate they result in serious disturbance of the peace in the communities, and have been harmful to the health and welfare of the people. In many instances there is a total disregard of the local health, sanitary, traffic and other laws; and

WHEREAS, The Hamilton County Council being the governing body of this County, desires to preserve the peace enjoyed by the citizens, and to protect the rights and health of our people, and to do so without abridging the right of any people to peacefully assemble; and

WHEREAS, it is our hope to discourage the holding of said "Rock Festivals" within Hamilton County - yet, to do so within the law. It being remembered there is no restrictions nor requirements for permits to hold such a festival at this time, and the purpose of this action today is to give a degree of control in this particular activity. Hamilton County has heretofore passed zoning regulations dealing with the use of property, and it would appear proper to regulate festivals described as "Rock Festivals" through proper zoning regulations, and possibly requiring Conditional permits in each instance permission is requested.

NOW, THEREFORE, BE IT RESOLVED BY THE HAMILTON COUNTY COUNCIL, that this matter be referred to the Chattanooga-Hamilton County Regional Planning Commission and Staff for study and a report back to the Council. Keeping in mind that this Council feels that possibly land zoned as Agricultural should receive serious attention inasmuch as we feel that in no event a parcel of land of less than 50 acres should be used for the purpose described as a "Rock Festival". Most assuredly, we feel that no permit should be issued unless sanitary facilities are installed and maintained in accordance with the recommendations from the Chattanooga-Hamilton County Health Department. Also, portable water supply which is pure and approved by said Department should be a necessary requirement. We suggest that the entrance and exit to the site should be approved by the Sheriff as to location, and that said roads be paved under the direction of the County Engineer. Finally, we would suggest that a bond in cash or by certified check payable to Hamilton County in a sum sufficient to meet the costs of accomplishing the requirements set out in the conditional permit be submitted with the application for a permit to hold said festival.

#### NOVEMBER TERM 1970

BE IT FURTHER RESOLVED that the Planning Commission through its Staff report back to this Council with recommendations so that the necessary action might be taken by this Council.

/s/ Chester L. Frost
MEMBER OF THE COUNTY COUNCIL

Action taken Approved

ON MOTION of Judge Frost, seconded by Councilman Newell, the foregoing Resolution was unanimously Adopted by Acclamation. Total present-5. Absent-0.

RESOLUTION-TITLE-RESOLUTION PROVIDING THE DETAILS OF \$2,000,000 GENERAL IMPROVEMENT BONDS, SERIES 1970, OF HAMILTON COUNTY, TENNESSEE, AUTHORIZING AND DIRECTING THE SALE THEREOF AND LEVYING TAXES TO PAY THE PRINCIPAL OF AND INTEREST ON SAID BONDS.

(FOR PHOTOSTAT OF RESOLUTION SEE PAGES 34-A THROUGH 34-H)

ON MOTION of Judge Frost, seconded by Councilman Mayfield, the foregoing Resolution was unanimously Adopted on a Roll Call vote, with the following members of the County Council being present and voting "Aye": Councilman Long, Councilman Mayfield, Councilman Newell, Councilman Wilson and Judge Frost. Total present-5. Absent-0.

RESOLUTION-TITLE-TO ABANDON A DRAINAGE EASEMENT BETWEEN TWO LOTS.

BE IT RESOLVED, BY THE COUNTY COUNCIL OF HAMILTON COUNTY, TENNESSEE, IN SESSION ASSEMBLED:-

That, due to one owner, Mr. Bill Parker, buying Lots #21 & 22 in Unit #4 of Forest Park S/D and desiring to build a house across the original line between these two lots, the 10 foot drainage easement astride this line be abandoned since it is not needed for drainage purposes.

BE IT FURTHER RESOLVED, That this Resolution take effect from and after its passage, the public welfare requiring it.

/s/ Luke Wilson
MEMBER OF THE COUNTY COUNCIL

ON MOTION of Councilman Wilson, seconded by Councilman Mayfield, the foregoing Resolution was unanimously Adopted by Acclamation. Total present-5. Absent-0.

RESOLUTION-TITLE-TO AMEND THE GENERAL COUNTY

FUND BUDGET BY ADDING:
MISCELLANEOUS APPROPRIATION \$80.75

BE IT RESOLVED, BY THE COUNTY COUNCIL OF HAMILTON COUNTY, TENNESSEE, IN SESSION ASSEMBLED:-

WHEREAS, three checks totaling \$80.75 issued to Emma Garner Whitner by the Alimony Division of the Circuit Court Clerk's Office have been voided and payment has been stopped.

WHEREAS, Emma Garner Whitner has now requested payment of the three checks.

RESOLUTION PROVIDING THE DETAILS OF \$2,000,000 GENERAL IMPROVEMENT BONDS, SERIES 1970, OF HAMILTON COUNTY, TENNESSEE, AUTHORIZING AND DIRECTING THE SALE THEREOF AND LEVYING TAXES TO PAY THE PRINCIPAL OF AND INTEREST ON SAID BONDS.

WHEREAS this County Council has heretofore adopted an Initial Resolution authorizing the issuance of \$2,000,000 bonds of Hamilton County, Tennessee, pursuant to the provisions of Sections 5-1019 to 5-1030, inclusive, of Tennessee Code Annotated, for the purpose of constructing improvements and extensions to hospitals and health centers in Hamilton County, Tennessee, including the acquisition of property both real and personal, appurtenant thereto and connected with such projects, and

WHEREAS it is advisable that proceedings be taken to provide the details of said bonds, to authorize and direct the sale thereof, and to levy taxes to meet the principal and interest thereon as the same fall due;

NOW, THEREFORE, BE IT RESOLVED BY THE COUNTY COUNCIL OF HAMILTON COUNTY, TENNESSEE, as follows:

Section 1. The bonds authorized by the Initial Resolution adopted on October 21, 1970, and referred to in the preamble hereto be sold and issued in the principal amount of \$2,000,000.

Section 2. Said bonds shall be called "General Improvement Bonds, Series 1970", shall be dated December 1, 1970, shall be of \$5,000 denomination each, shall be numbered 1 to 400, inclusive, and shall mature serially in numerical order on December 1 of each of the years 1971 to 1990, as follows:

Year	Amount	Bond	Numbers
1071	2100 000	,	
1971	\$100,000	1	- 20
1972	100,000	21	- 40
1973	100,000	41	- 60
1974	100,000	61	- 80
1975	100,000	81	- 100
1976	100,000	101	- 120
1977	100,000	121	- 140
1978	100,000	141	- 160
1979	100,000	161	- 180
1980	100,000	181	- 200
1981	100,000	201	- 220
1982	100,000	221	- 240
1983	100,000	241	- 260
1984	100,000	261	- 280
1985	100,000	281	- 300
1986	100,000	301	- 320
1987	100,000	321	- 340
1988 -	100,000	341	- 360
1989	100,000	361	- 380
1990	100,000	381	- 400

Bonds maturing on and after December 1, 1981 shall be subject to redemption prior to maturity in inverse numerical order in whole or in part at the option of Hamilton County on December 1, 1980, or on any interest payment date thereafter at the principal amount thereof, accrued interest to the date of redemption, and a premium for each bond so redeemed expressed as a percentage of the principal amount thereof in accordance with the following schedule:

Date of Redemption	Amount of Premium
December 1, 1980 to December 1, 1985	3%
June 1,1986 and prior to maturity	2%

Notice of call for redemption shall be given not less than 30 days prior to the date fixed for redemption by registered mail to the places of payment of the bonds and by publication of an appropriate notice at least one time in a newspaper of general circulation in the City of Chattanooga, Tennessee, and in a financial newspaper or journal published in the City of New York, New York.

Section 3. Said bonds shall bear interest at a rate or rates not exceeding seven percent (7%) per annum, to be determined at the time of the sale thereof, such interest falling due at and

prior to maturity to be represented by appropriate coupons to be attached to said bonds and to be payable June 1, 1971 and semi-annually thereafter on December 1 and June 1 of each year. Both principal of and interest on said bonds shall be payable in lawful money of the United States of America at The Chase Manhattan Bank, New York, N.Y. or at American National Bank and Trust Company, Chattanooga, Tennessee, or at Hamilton National Bank, Chattanooga, Tennessee, or at the Pioneer Bank, Chattanooga, Tennessee, at the option of the holder.

Section 4. Said bonds shall be signed by the County Judge and countersigned by the County Court Clerk with the official seal of said county impressed thereon, and the interest coupons to be attached thereto shall be signed with the facsimile signatures of said officials, and said officials, by the execution of said bonds shall adopt as and for their own official signatures their respective facsimile signatures appearing on said coupons.

Section 5. Said bonds and coupons shall be in substantially the following form, the omissions therein to be appropriately completed upon the printing of the bonds:

(FORM OF BOND)

#### UNITED STATES OF AMERICA

STATE OF TENNESSEE

COUNTY OF HAMILTON

GENERAL IMPROVEMENT BOND, SERIES 1970

,000

No.		\$5

KNOW ALL MEN BY THESE PRESENTS: That Hamilton County, Tennessee, organized and existing under the laws of the State of Tennessee, hereby acknowledges itself indebted and promises to pay to bearer the sum of FIVE THOUSAND DOLLARS (\$5,000) in lawful money of the United States of America on the first day of December, 19_ with interest thereon until this bond is paid at the rate of_ per cent (_ __%) per annum, payable June 1, 1971 and semi-annually thereafter on the first days of December and June of each year, interest to maturity being payable only upon presentation and surrender of the interest 'coupons hereto annexed as they severally become due. Both principal hereof and interest hereon are payable at The Chase Manhattan Bank, New York, New York, or at the American National Bank and Trust Company, Chattanooga, Tennessee, or at Hamilton National Bank, Chattanooga, Tennessee, or at the Pioneer Bank, Chattanooga, Tennessee, at the option of the holder.

The bonds of the issue of which this bond is one maturing on December 1, 1981, and thereafter are subject to redemption prior to maturity in inverse numerical order in whole or in part at the option of Hamilton County on December 1, 1980, or on any interest payment date thereafter at the principal amount thereof, accrued interest to the date of redemption, and a premium for each bond so redeemed expressed as a percentage of the principal amount thereof in accordance with the following schedule:

Date of Redemption

Amount of Premium

December 1, 1980 to December 1, 1985, incl. 3%

June 1, 1986 and prior to maturity 2%

Notice of call for redemption shall be given not less than 30 days prior to the date fixed for redemption by registered mail to the places of payment of the bonds and by publication of an appropriate notice at least one time in a newspaper of general circulation in the City of Chattanooga, Tennessee, and in a financial newspaper or journal published in the City of New York, New York.

For the prompt payment of this bond, both principal and interest as the same shall become due, and for the levying of taxes sufficient therefor, the full faith, credit and resources of Hamilton County are hereby irrevocably pledged.

This bond is one of a series of bonds issued by Hamilton County, Tennessee, aggregating \$2,000,000 for the purpose of constructing improvements and extensions to Hospitals and Health Centers in Hamilton County, Tennessee, including the acquisition of property, both real and personal, appurtenant thereto or connected with such projects, and it is hereby certified, recited and declared that all acts, conditions and things required to be done, exist, happen and be performed precedent to and in the issuance of this bond in order to make this bond a legal, valid and binding obligation of Hamilton County, Tennessee, have been done, exist and have happened and have been performed in due time and in legal and due form and manner as required by the Constitution and Statutes of said State, including Sections 5-1019 to 5-1030, inclusive, of Tennessee Code Annotated, and that this bond and the issue of which it is a part, together with all other indebtedness of Hamilton County, do not exceed any limitation prescribed by the Constitution or Statutes of the State of Tennessee. Said county has provided for the levy of a direct annual irrepealable tax sufficient to pay the interest hereon when it falls due and also to pay and discharge the principal hereof at maturity.

This bond and the income therefrom are exempt from all state, county and municipal taxation except inheritance, transfer and estate taxes.

IN WITNESS WHEREOF, Hamilton County, Tennessee has caused this bond to be signed by its County Judge and countersigned by its County Court Clerk, and the official seal of said county to be impressed hereon, and the coupons hereto attached to be executed by the facsimile signatures of said officials, all as of this first day of December, 1970.

Chester L. Frost	
County Judge	

Countersigned:

David	М.	Ramsey		
Cour	ıty	Court	Clerk	

( FORM OF COUPON )

Number	\$
On the first day of	, 19, unless the
bond to which this coupon is attached is	subject to prior redemption
and shall have been so called for redempt	ion and provision for the
payment thereof duly made, Hamilton Count	y, Tennessee, will pay to
bearer	Dollars (\$) in
lawful money of the United States of Amer	ica at The Chase Manhattan
Bank, New York, N.Y. or at American Nation	nal Bank and Trust Company,
Chattanooga, Tennessee, or at Hamilton Na	tional Bank, Chattanooga,
Tennessee, or at the Pioneer Bank, Chatta	nooga, Tennessee, at the opti
of the holder, being interest then due on	its General Improvement Bond
Series 1970, dated as of December 1, 1970	, No
	Chester L. Frost
Countersigned:	County Judge

David M. Ramsey
County Court Clerk

Section 6. If no referendum petition is filed with the County Court Clerk as permitted by law within ten days after publication of said initial resolution, said bonds shall be sold to the highest bidder by the County Judge and County Court Clerk at not less than par and accrued interest at public sale after advertisement thereof in the manner required by law. Said bonds shall bear interest at the rate or rates specified in the bid accepted therefor, but not to exceed seven per cent (7%) per annum, and there shall be recorded in the minutes of this Council a certificate by the County Judge and the County Court Clerk evidencing the bids received and the award of the bonds to the highest bidder. Such action shall be conclusive and no further action shall be necessary on the part of this Council.

Section 7. The County Council of Hamilton County,

Tennessee, is required by law, and shall and hereby pledges itself

to levy in each year in which any of the bonds herein authorized

are outstanding and unpaid a tax in addition to all other taxes

on all taxable property in Hamilton County, fully sufficient to

pay the interest due on said bonds and to create a sinking fund

sufficient to pay promptly the principal of said bonds as they

fall due. Principal or interest falling due at any time when there

are insufficient funds on hand from such tax levy for the payment

thereof, shall be paid from current funds of said county and

reimbursement therefor shall be made out of the taxes herein

provided for when same shall have been collected.

Section 8. All orders and resolutions, or parts hereof, in conflict herewith are hereby repealed to the extent of such conflict, and this resolution shall be in full force and effect

immediately upon its adoption.

Member of the County Council

Action taken: Approved

Attest:

David M. Ramsey

County Court Clerk

#### NOVEMBER TERM 1970

NOW, THEREFORE, BE IT RESOLVED, BY THE COUNTY COUNCIL OF HAMILTON COUNTY, TENNESSEE, IN SESSION ASSEMBLED: that the General County Fund Budget be amended by adding: Miscellaneous Appropriation \$80.75.

BE IT FURTHER RESOLVED, that this Resolution take effect from and after its passage, the public welfare requiring it.

/s/ Luke@ Wilson
MEMBER OF THE COUNTY COUNCIL

ON MOTION of Councilman Wilson, seconded by Councilman Mayfield, the foregoing Resolution was unanimously Adopted on a Roll Call vote, with the following members of the County Council being present and voting "Aye": Councilman Long, Councilman Mayfield, Councilman Newell, Councilman Wilson and Judge Frost. Total present-5. Absent-0.

RESOLUTION-TITLE-ACCEPTING BID OF FORREST-CATE FORD, INC. FOR THREE (3) NEW 1971 MODEL AUTOMOBILES AND ONE (1) STATION WAGON, NEW 1971 FOR THE HEALTH DEPT., IN THE AMOUNT OF \$10,979.02.

BE IT RESOLVED, BY THE COUNTY COUNCIL OF HAMILTON COUNTY, TENNESSEE, IN SESSION ASSEMBLED:-

WHEREAS, in response to public advertisement bids were received for the purchase of three (3) new 1971 model automobiles and, one (1) Station Wagon new 1971, and,

WHEREAS, the bid of Forrest Cate Ford, Inc. was considered the lowest and best bid received.

NOW THEREFORE BE IT RESOLVED BY THE COUNTY COUNCIL OF HAMILTON COUNTY, TENNESSEE IN SESSION ASSEMBLED: That the Purchasing Agent is hereby authorized to accept the bid of Forrest Cate Ford, Inc. for three (3) new 1971 model automobiles and one (1) station wagon in the amount of \$10,979.02.

Same to be paid out of County General Fund.

BE IT FURTHER RESOLVED: That this resolution take effect from and after its passage, the public welfare requiring it.

/s/ Frank Newell
MEMBER OF THE COUNTY COUNCIL

ON MOTION of Councilman Newell, seconded by Councilman Wilson, the foregoing Resolution was unanimously Adopted on a Roll Call vote, with the following members of the County Council being present and voting "Aye": Councilman Long, Councilman Mayfield, Councilman Newell, Councilman Wilson and Judge Frost. Total present-5. Absent-0.

RESOLUTION-TITLE-AUTHORITY TO ACCEPT OFFER OF ANSEL H. JORDAN AND WIFE, ZAIDA S. JORDAN TO PURCHASE PT. SE 1/4 OF SW 1/4 OF SECTION 36, T1-R4, HARRISON CREEK, REEVES NO. 3205-8-2, 150' x 200', MORE OR LESS IN THE AMOUNT OF \$107.00.

BE IT RESOLVED, BY THE COUNTY COUNCIL OF HAMILTON COUNTY, TENNESSEE, IN SESSION ASSEMBLED:-

WHEREAS, Pt. SE  $\frac{1}{4}$  of SW  $\frac{1}{4}$  of Section 36, Tl-R4, Harrison Creek, Reeves No. 3205-8-2, 150' x 200', more or less, was purchased by Hamilton County on account of

unpaid taxes; and

WHEREAS, said property has been appraised at a value of \$100.00; and

WHEREAS, Hamilton County has received an offer of \$107.00 from Ansel H. Jordan and wife, Zaida S. Jordan.

NOW, THEREFORE, BE IT RESOLVED, that the said offer of \$107.00 be approved and the County Judge be authorized to execute a quitclaim deed of conveyance in accordance with the terms of said offer, subject to the redemption laws of the State of Tennessee.

BE IT FURTHER RESOLVED, that the County Judge is authorized to proceed with the closing of the transaction and the collection of the consideration and after paying the state its share of the taxes, court costs and expenses of the sale, disburse the balance pro rata, based on the tax rate of Hamilton County.

BE IT FURTHER RESOLVED, that this Resolution take effect from and after its passage, the public welfare requiring it.

/s/ Jack D. Mayfield
MEMBER OF THE COUNTY COUNCIL

RESOLUTION-TITLE-AUTHORITY TO ACCEPT OFFER OF RALPH D. WILSON AND WIFE, ELLA WILSON TO PURCHASE LOT 151, 152, WHITE CITY, WARD 13, AS SHOWN IN PLAT BOOK 6, PAGE 56, IN THE REGISTER'S OFFICE OF HAMILTON COUNTY, TENNESSEE IN THE AMOUNT OF \$200.00.

BE IT RESOLVED, BY THE COUNTY COUNCIL OF HAMILTON COUNTY, TENNESSEE, IN SESSION ASSEMBLED: -

WHEREAS, Lot 151, 152, White City, Ward 13, as shown in Plat Book 6, Page 56, in the Register's Office of Hamilton County, Tennessee, was purchased by Hamilton County and the City of Chattanooga on account of unpaid taxes; and

WHEREAS, said property has been appraised at a value of \$200.00; and WHEREAS, The Mayor and Commissioners of the City of Chattanooga have approved an offer of \$200.00 from Ralph D. Wilson and wife, Ella Wilson.

NOW, THEREFORE, BE IT RESOLVED, that the said offer of \$200.00 be approved and the County Judge be authorized to join in a quitclaim deed of conveyance in accordance with the terms of said offer, subject to the redemption laws of the State of Tennessee.

BE IT FURTHER RESOLVED, that Hamilton County and the City of Chattanooga is authorized to proceed with the closing of the transaction and the collection of the consideration and after paying the State its share of the taxes, court costs and expenses of the sale, disburse the balance pro rata, based on the tax rates between the City of Chattanooga and Hamilton County.

BE IT FURTHER RESOLVED, that this Resolution take effect from and after its passage, the public welfare requiring it.

/s/ Jack D. Mayfield
MEMBER OF THE COUNTY COUNCIL

#### $\underline{N} \ \underline{O} \ \underline{V} \ \underline{E} \ \underline{M} \ \underline{B} \ \underline{E} \ \underline{R} \qquad \underline{T} \ \underline{E} \ \underline{R} \ \underline{M} \qquad \underline{1} \ \underline{9} \ \underline{7} \ \underline{O}$

RESOLUTION-TITLE-AUTHORITY TO ACCEPT OFFER OF ALLEN R. MEDLIN TO PURCHASE LOTS 11 AND 12, WARD 13, PURSLEY HEIRS ADDITION, AS SHOWN IN PLAT BOOK 7, PAGE 13, IN THE REGISTER'S OFFICE OF HAMILTON COUNTY, TENNESSEE IN THE AMOUNT OF \$200.00.

BE IT RESOLVED, BY THE COUNTY COUNCIL OF HAMILTON COUNTY, TENNESSEE, IN SESSION ASSEMBLED:-

WHEREAS, Lots 11 and 12, Ward 13, Pursley Heirs Addition, as shown in Plat Book 7, Page 13, in the Register's Office of Hamilton County, Tennessee, was purchased by Hamilton County and the City of Chattanooga on account of unpaid taxes; and

WHEREAS, said property has been appraised at a value of \$200.00; and
WHEREAS, The Mayor and Commissioners of the City of Chattanooga have approved
an offer of \$200.00 from Allen R. Medlin.

NOW, THEREFORE, BE IT RESOLVED, that the said offer of \$200.00 be approved and the County Judge be authorized to join in a quitclaim deed of conveyance in accordance with the terms of said offer, subject to the redemption laws of the State of Tennessee.

BE IT FURTHER RESOLVED, that Hamilton County and the City of Chattanooga is authorized to proceed with the closing of the transaction and the collection of the consideration and after paying the State its share of the taxes, court costs and expenses of the sale, disburse the balance pro rata, based on the tax rates between the City of Chattanooga and Hamilton County.

BE IT FURTHER RESOLVED, that this Resolution take effect from and after its passage, the public welfare requiring it.

/s/ Jack D. Mayfield
MEMBER OF THE COUNTY COUNCIL

RESOLUTION-TITLE-AUTHORITY TO ACCEPT OFFER OF MARY EILEEN SHORT TO PURCHASE W 33.2 OF LOT 4, BLOCK 6, KINGS POINT SUB. AS SHOWN IN PLAT BOOK 16, PAGE 43 OF THE REGISTER'S OFFICE OF HAMILTON COUNTY, TENNESSEE, IN THE AMOUNT OF \$220.00.

BE IT RESOLVED, BY THE COUNTY COUNCIL OF HAMILTON COUNTY, TENNESSEE, IN SESSION ASSEMBLED:-

WHEREAS, W 33.2 of Lot 4, Block 6, Kings Point Sub.as shown in Plat Book 16, Page 43 of the Register's Office of Hamilton County, Tennessee was purchased by Hamilton County on account of unpaid taxes; and

WHEREAS, said property has been appraised at a value of \$200.00; and WHEREAS, Hamilton County has received an offer of \$220.00 from Mary Eileen Short.

NOW, THEREFORE, BE IT RESOLVED, that the said offer of \$220.00 be approved and the County Judge be authorized to execute a quitclaim deed of conveyance in accordance with the terms of said offer, subject to the redemption laws of the State of Tennessee.

BE IT FURTHER RESOLVED, that the County Judge is authorized to proceed with the closing of the transaction and the collection of the consideration and after paying the state its share of the taxes, court costs and expenses of the sale, disburse the balance pro rata, based on the tax rate of Hamilton County.

### NOVEMBER TERM 1970

BE IT FURTHER RESOLVED, that this Resolution take effect from and after its passage, the public welfare requiring it.

/s/ Jack D. Mayfield
MEMBER OF THE COUNTY COUNCIL

RESOLUTION-TITLE-AUTHORITY TO ACCEPT OFFER OF RALPH G. LEWIS, JR. TO PURCHASE LOTS 61 AND 65, DALLAS VIEW SUBDIVISION AS SHOWN IN PLAT BOOK 14, PAGE 137 IN THE REGISTER'S OFFICE OF HAMILTON COUNTY, TENNESSEE, IN THE AMOUNT OF \$700.00.

BE IT RESOLVED, BY THE COUNTY COUNCIL OF HAMILTON COUNTY, TENNESSEE, IN SESSION ASSEMBLED:-

WHEREAS, Lots 61 and 65, Dallas View Subdivision as shown in Plat Book 14,

Page 137 in the Register's Office of Hamilton County, Tennessee was purchased by Hamilton

County on account of unpaid taxes; and

WHEREAS, said property has been appraised at a value of \$700.00; and WHEREAS, Hamilton County has received an offer of \$700.00 from Ralph G. Lewis, Jr.

NOW, THEREFORE, BE IT RESOLVED, that the said offer of \$700.00 be approved and the County Judge be authorized to execute a quitclaim deed of conveyance in accordance with the terms of said offer, subject to the redemption laws of the State of Tennessee.

BE IT FURTHER RESOLVED, that the County Judge is authorized to proceed with the closing of the transaction and the collection of the consideration and after paying the state its share of the taxes, court costs and expenses of the sale, disburse the balance pro rata, based on the tax rate of Hamilton County.

BE IT FURTHER RESOLVED, that this Resolution take effect from and after its passage, the public welfare requiring it.

/s/ Jack D. Mayfield
MEMBER OF THE COUNTY COUNCIL

RESOLUTION-TITLE-AUTHORITY TO ACCEPT OFFER OF JOE E. PRICE, JR. TO PURCHASE LOTS 10 AND 11, GEO. W. CHAMLEE SUB. REEVES NO. 3267-2-12 AND REEVES NO. 3267-2-13; PT. NW ¼ OF NW ¼ SEC. 13-T4-R2, REEVES NO. 3267-2-5; PT. OF D1, EVANS TR. #10, H. CLAY EVANS SUB., REEVES NO. 3223-14-13; AND LOT 6, BLOCK 41, EAST CHATTANOOGA LAND CO. AS SHOWN IN PLAT BOOK 3, PAGE 17 & 21, REEVES NO. 3244-14-11 AS SHOWN IN THE REGISTER'S OFFICE OF HAMILTON COUNTY, TENNESSEE IN THE AMOUNT OF \$653.00.

BE IT RESOLVED, BY THE COUNTY COUNCIL OF HAMILTON COUNTY, TENNESSEE, IN SESSION ASSEMBLED: -

WHEREAS, Lots 10 and 11, Geo. W. Chamlee Sub., Reeves No. 3267-2-12 and Reeves No. 3267-2-13; Pt. NW 1/4 of NW 1/4 Sec. 13-T4-R2, Reeves No. 3267-2-5; Pt. of Dl, Evans Tr. #10, H. Clay Evans Sub., Reeves No. 3223-14-13; and Lot 6, Block 41, East Chattanooga Land Co. as shown in Plat Book 3, Page 17 & 21, Reeves No. 3244-14-11 as shown in the Register's Office of Hamilton County, Tennessee was purchased by Hamilton County on account of unpaid taxes; and

WHEREAS, said property has been appraised at a value of \$500.00; and WHEREAS, Hamilton County has received an offer of \$653.00 from Joe E. Price,

#### $\underline{N} \ \underline{O} \ \underline{V} \ \underline{E} \ \underline{M} \ \underline{B} \ \underline{E} \ \underline{R} \qquad \underline{T} \ \underline{E} \ \underline{R} \ \underline{M} \qquad \underline{1} \ \underline{9} \ \underline{7} \ \underline{O}$

NOW, THEREFORE, BE IT RESOLVED, that the said offer of \$653.00 be approved and the County Judge be authorized to execute a quitclaim deed of conveyance in accordance with the terms of said offer, subject to the redemption laws of the State of Tennessee.

BE IT FURTHER RESOLVED, that the County Judge is authorized to proceed with the closing of the transaction and the collection of the consideration and after paying the state its share of the taxes, court costs and expenses of the sale, disburse the balance Pro rata, based on the tax rate of Hamilton County.

BE IT FURTHER RESOLVED, that this Resolution take effect from and after its passage, the public welfare requiring it.

/s/ Jack D. Mayfield
MEMBER OF THE COUNTY COUNCIL

RESOLUTION-TITLE-AUTHORITY TO ACCEPT OFFER OF CARL L. GIBSON, JR. TO PURCHASE LOTS 3 AND 4, BLOCK 6, ANDERSON, FORD & REED SUBDIVISION, AS SHOWN IN PLAT BOOK 6, PAGE 5 IN THE REGISTER'S OFFICE OF HAMILTON COUNTY, TENNESSEE AND E5 OF 12 ALL OF 13 TO 15, BLOCK 41, E. CHATTANOOGA MIDDLE SEC., REEVES NO. 3244-14-2 AS SHOWN IN PLAT BOOK 3, PAGE 17 & 21 IN THE REGISTER'S OFFICE OF HAMILTON COUNTY, TENNESSEE IN THE AMOUNT OF \$1,500.00.

BE IT RESOLVED, BY THE COUNTY COUNCIL OF HAMILTON COUNTY, TENNESSEE, IN SESSION ASSEMBLED:-

WHEREAS, Lots 3 and 4, Block 6, Anderson, Ford & Reed Subdivision, as shown in Plat Book 6, Page 5 in the Register's Office and E5 of 12, all of 13 to 15, Block 41, E. Chattanooga Middle Sec., Reeves No. 3244-14-2 as shown in Plat Book 3, Page 17 & 21 in the Register's Office of Hamilton County, Tennessee was purchased by Hamilton County on account of unpaid taxes; and

WHEREAS, said property has been appraised at a value of \$1,200.00; and

WHEREAS, Hamilton County has received an offer of \$1,500.00 from Carl L. Gibson,

Jr.

NOW, THEREFORE, BE IT RESOLVED, that the said offer of \$1,500.00 be approved and the County Judge be authorized to execute a quitclaim deed of conveyance in accordance with the terms of said offer, subject to the redemption laws of the State of Tennessee.

BE IT FURTHER RESOLVED, that the County Judge is authorized to proceed with the closing of the transaction and the collection of the consideration and after paying the state its share of the taxes, court costs and expenses of the sale, disburse the balance pro rata, based on the tax rate of Hamilton County.

BE IT FURTHER RESOLVED, that this Resolution take effect from and after its passage, the public welfare requiring it.

/s/ Jack D. Mayfield
MEMBER OF THE COUNTY COUNCIL

RESOLUTION-TITLE-AUTHORITY TO ACCEPT OFFER OF JOSEPH C. HERMAN AND WIFE, LOUISE T. TO PURCHASE PT. S.E. & OF N.W. & SECTION 30-T4-R2, ONE ACRE, MORE OR LESS, REEVES NO. 3194-10-3 IN THE AMOUNT OF \$400.00.

BE IT RESOLVED, BY THE COUNTY COUNCIL OF HAMILTON COUNTY, TENNESSEE, IN SESSION ASSEMBLED:-

#### <u>NOVEMBER TERM 1970</u>

WHEREAS, Pt. S. E. 4 of N.W. 4 Section 30-T4-R2, one acre, more or less,

Reeves No. 3194-10-3 was purchased by Hamilton County on account of unpaid taxes; and

WHEREAS, said property has been appraised at a value of \$400.00; and

WHEREAS, Hamilton County has received an offer of \$400.00 from Joseph C. Herman

and wife, Louise T.

NOW, THEREFORE, BE IT RESOLVED, that the said offer of \$400.00 be approved and the County Judge be authorized to execute a quitclaim deed of conveyance in accordance with the terms of said offer, subject to the redemption laws of the State of Tennessee.

BE IT FURTHER RESOLVED, that the County Judge is authorized to proceed with the closing of the transaction and the collection of the consideration and after paying the state its share of the taxes, court costs and expenses of the sale, disburse the balance pro rata, based on the tax rate of Hamilton County.

BE IT FURTHER RESOLVED, that this Resolution take effect from and after its passage, the public welfare requiring it.

/s/ Jack D. Mayfield
MEMBER OF THE COUNTY COUNCIL

ON MOTION of Councilman Mayfield, seconded by Councilman Long, the eight (8) foregoing Resolutions were unanimously Adopted on a Roll Call vote, with the following members of the County Council being present and voting "Aye": Councilman Long, Councilman Mayfield, Councilman Newell, Councilman Wilson and Judge Frost. Total present-5. Absent-0.

ON MOTION of Councilman Mayfield, seconded by Councilman Wilson, that the Reports of the various County Officials and County Institutions be accepted, treat same as read, approved, made a matter of record and filed. The foregoing Motion was unanimously Adopted by Acclamation. Total present-5. Absent-0.(FOR PHOTOSTATS SEE PAGES 41-48.)

ON MOTION of Councilman Mayfield, seconded by Judge Frost, the Meeting was adjourned.

hester I grod

H. Q. Evatt _, SHERIFF OFFICE OF. HAMILTON COUNTY, TENNESSEE FINANCIAL STATEMENT FOR MONTH OF July Opening Cash Balance.... s 3,304.25 Receipts: \$ 2,826.50 552.00 -Misdemeanor Costs.... County-Waiting on Courts..... Summoning Jurors.
State—Felony Costs 7,481.25 1,599.58 729.30 2,124.25 Criminal Court—Fees
Criminal Court, Sessions Division—Fees
Circuit Court—Fees Circuit Court—rees. 6.636.92
Circuit Court, Seesions Division—Fees 6.636.92
KNOWNYKKOWKEFEES Board. Soddy-Daisy Prisoners 267.75
Returning Prisoners 213.08
Boarding Federal Prisoners 3.962.00 3,962.00 368.25 Boarding City Prisoners 136.50 Boarding Red Bank - White Oak Prisoners. 37,500.00 Ex-Officio Allowance Workhouse Cases 575.65 Workhouse Cases

Serving Foreign Papers

Miscellaneous Board. Signal Mtn. Prisoners

Alcoholic Officer Salary
Supreme Ct. Garnishment Paul Lexon

Refund on Narcotic School for 4

Total Receipts

Total Available Cash \$ 66,344.02 \$ 69,648.27 Disbursements: 51,470.70 240.00 9,032.68 .... Salaries... Automobile Allowance
Provisions
Automobile Repairs 1,321.00 996.73 2,466.05 Gas and Oil
Tires and Tubes
ТИКОГОН ОГЕТИТЕТ Salary Office Expense
Kitchen Expense Sanitation Expense Returning Prisoners
RXMXXXXXX Narcotic School for 4 for 1 180,90 400.00 Other Expense (Specify Below)
Supreme Court Garnishment-Paul Lezon 86.47 Lisc. & Title on Detective Car 4.
otal Disbursements § 67,553.43 Total Disbursements s 2,094.84 Closing Cash Balance Accounts Payable (See Detail Attached)..... Surplus or (Deficit)... Signed. Sheriff Sworn to and subscribed to before me, this the day of Ottober 19 10.

#### PAYROLL FOR: EMPLOYEE'S OF THE SHERIFF FOR THE MONTH OF JULY, 1970

H. Q. Evatt	Sheriff	\$ 1,375.00
Frank Coulter	Chief Bookkeeper	600.00
Mary J. Schoolfield	Co-Ordinator 2	415.00
Mary C. Sivley	Staff-Secretary	475.00
Marguerite M. White	Ass't. Bookkeeper	500.00
Aubrey Haley	Utility Clerk	330.00
Donna Russell	Utility Clerk	176.05
Lenda Reeves	Utility Clerk	206.25
Judith Rigler	Dispatcher	400.00
Lester Shell, Jr.	Dispatcher	400.00
Louise Twyman	Dispatcher	450.00
Grover C. Fuller	Chief Jailer	500.00
Harry Bible	Jailer	480.00
Sammy L. Dave	Jailer	480.00
Robert L. Mowery	Jailer	480.00
Ralph Murphy	Jailer	35⊉.00 480.00
Lewis Phillips	Jailer Jailer	450.00
Henry L. Patterson Wiley Perkinson	Jailer	480.00
Shelby Rogers	Jailer	480.00
Young M. Thomas	Jailer	480.00
Harley Stoe	Jailer	465.00
Charlotte Bolden	Matron	330.00J
Jewel Hardaway	Matron	330.00
Mary Hunter	Matron	140.00
Marion M. Kirkland	Matron	330.00
Pauline Westbrooks	Matron	330.00
Edward J. Russell	Chief Deputy	790.00
A. L. McCullough	Ass't. Chief Deputy	570.00
Robert Cornish	Chief of Detectives	625.00
Thomas Beavers	Detective	535.00
Earl H. Gant	Detective	535.00
Stanley Lewis	Detective	535.00
Carl Locke	Detective	535.00
Wm. Landers	Detective	535.00
Oscar McMillian	Detective	535.00
S. M. Nelson	Detective	535.00
Wm. Robbs	Detective	535.00
Clarence Schroyer	Detective	535.00
C. L. Westbrooks	Detective	535.00
John D. Holt	Captain	565.00
Buford Duggan	Captain	565.00
Roy Hale	Captain	565.00
Thomas Farmer	Patrol Sergeant	535.00
Wm. A. Robinson	Patrol Sergeant	535.00
Marion J. Wilkey	Patrol Sergeant	535.00
Robert F. Burkhart	Patrolman	500.00
James Arrowood	Patrolman	500.00
Daniel E. Collins	Patrolman	460.00
James Cope Robert Davis	Patrolman Patrolman	500.00 487.50
Chas. A. Dent	Patrolman	467.50
Andrew J. Ellis	Patrolman	60.00
Dennis Huckabee	Patrolman	500.00
Clyde Hullander	Patrolman	500.00
Max V. Hilton	Patrolman	460.00
Sam James	Patrolman	500.00
Melvin M. Johnson	Patrolman	427.46
Thomas R. Johnson	Patrolman	500.00
Edward Kirkland	Patrolman	500.00
James O. Lane	Patrolman	500.00
Bobby J. Leamon	Patrolman	460.00
Donald McCullough	Patrolman	500.00
John S. Maxwell	Patrolman	450.02
Fletcher D. Miller	Patrolman	500.00

\$ 51,955.70

## PAYROLL FORE EMPLOYEE'S OF THE SHERIFF FOR THE MONTH OF JULY, 1970

David Minnich	Patrolman	500.00
R. L. Monger	Patrolman	500.00
Wayne H. Mull	Patrolman	500.00
Fred Paul	Patrolman	500.00
Wm. E. Peace	Patrolman	500.00
Ervin O. Partridge	Patrolman	500.00
Foster Phillips	Patrolman	500.00 460.00
Thomas Ratledge	Patrolman	500.00
Randall Rich	Patrolman	460.00
Fred Stafford	Patrolman Patrolman	500.00
Chas. J. Shelton	Patrolman	460.00
Grady Smith	Patrolman	460.00
Calvin Sivley J. Harvey Steele	Patrolman	500.00
Donald Thompson	Patrolman	475.00
Milton Trotter	Patrolman	500.00
Willie Turner	Patrolman	500.00
Chester Westfield	. Patrolman	449.92
James Wilken	Patrolman	500.00
F. A. Wilson	Patrolman	465.00
John White	Patrolman	60.00 475.00
Bill Uren	Patrolman	120.00
Joe Bush	Patrolman	180.00
James Hardy	Patrolman Court Officer	500.00
Glenn Broyles	Court Officer	500.00
Claude Kersey	Court Officer	500.00
H. R. Long A. L.Dempsey	Process Server	425.00
Wm. F. Drew	Process Server	425.00
James G. Holder	Process Server	425.00
Bryant Turner	Process Server	425.00
Donald Allen	Special Officer	60.00
W. Frank Clark	Special Officer	60.00
Owen Burns	Special Officer	60.00
John R. Cr <del>w</del> wford	Special Officer	60.00
Wm. E. DeSha, Jr.	Special Officer	60.00
Mitchell Durham	Special Officer	60.00 60.00
W. H. Garner	Special Officer	60.00
Wm. Graham	Special Officer Special Officer	60.00
Wm. A. Goodman	Special Officer	60.00
George Hixson	Special Officer	60.00
R. W. Janaway	Special Officer	60.00
Wayne Johnson John Lanham	Special Officer	60.00
Melvin Lovelady	Special Officer	60.00
Edward E. Robinson	Special Officer	60.00
Leslie Satterfield	Special Officer	60.00
Howard Shutters	Special Officer	60.00
Luther Tilley	Special Officer	60.00
T. H. Weese	Special Officer	30.00
A J. Wilson	Special Officer	60.00
Wm. M. Kay	Special Officer (Janitor)	120.00 280.00
Robert Allen	Special Officer (Janitor)	535.00
John Allison	Civil Officer Civil Officer	535.00
Harry Cooke	Civil Officer	535.00
E. Jonah Harris	Civil Officer	535.00
W. J. Moore	Civil Officer	535.00
M. L. Price E. J. Self	Civil Officer	535.00
Shelton Swafford	Civil Officer	535.00
Johnnie Wilhoite	Civil Officer	535.00
Theodore Hyatte	Civil Officer	535.00
Patrick Hatfield	XXXXX Officer(Alcoholic)	<u>485.0</u> 0

# HUMANE EDUCATIONAL SOCIETY, INC. HAMILTON COUNTY FINANCIAL STATEMENT SEPTEMBER, 1970

#### AGENCY RECAPITULATION

AGENCY RECAPITULATION			
Balance in the Bank September 1, 1970	a little some delta case sella cess d'ille clim	\$	9,437.90
Agency Income for September	ca) die Ch sie die die es lee	\$	2,219.33
Grand Total Receipts for the Month	Câu fert nas fille (ja) ere (ja) (ye	\$	11,657.23
Grand Total Disbursements for the Month	· (1885- 1882) · (1872- 1872) · (1872- 1872) · (1872- 1872)	45	4,314.06
Balance in the Bank September 30, 1970	* ***** **** **** **** **** **** ****	\$	7,343.17
		gard, un resp	
RECEIPTS		( "Salam man)	ACTION AND DESCRIPTION AND DES
	AMILTON COUNTY		TOTALS
APPROPRIATIONS \$	1,333.33	43	1,333.33
OPERATIONS Dog Tag Sales	204.00 273.00 2.00	· 45 45 45 45	407.00 204.00 273.00 2.00
GRAND TOTAL RECEIPTS Ş	2,219.33	s.	2,219.33
DISBURSEMENTS			
Salaries and Wages for September, 1970	en all tal dis tal que e sta dis sen un tes cos sen ula te : en un que ciu sen esa das gas	क कोल	2,413.71 41.55 2,455.26
SERVICE AND SUPPLIES South Central Bell, local services Printing and Stationery Auto Upkeep, Sedans Auto Upkeep, Trucks	BATA STAN SIZES SHAN HIGH EARN HITS SALE BATA SHAN HI SP STAN ATTO SHA SALES SALE BATA SHAN HITS SALE SALES SAND SALES SA	S 48 W	23.41 30.50 10.76 610.54 874.71
FIXED CHARGES Electric Power Board, local services Agency Heat Employer's F.I.C.A. Insurance, Workman's Compensation Shelter and Pound, Kennel Supplies General Expense	een tijd een dan een tijs een geb eer dan tijs han hijs een een rijs bijs Con som tom hijk wan hij, n.v.	\$ \$ \$ \$ \$ W	21.13 170.29 115.57 376.19 57.44
moto 1	the man traps are the sale of the co.	2	89.88

## HUMANE EDUCATIONAL SOCIETY, INC. HAMILTON COUNTY DIVISION ANIMAL DEPARTMENT - SERVICE REPORT SEPTEMBER, 1976

Jumber of New Cases Investigated	40: CO 400 (At 100 Mm GC) 400 EN (A)	11
Number of Animals Involved	ومن بين ميد هاي ودن پريد (45 كان ميد ومد)	cus em au 11
Number of Animals in Normal Condition, Released to Owners	وري دهش البواع مده ميرن نوسي ارزات زادوا نورون	
Sumber of Animals in Mormal Condition, Released to Shelte	r and Dest	5
Number of Animals in Shelter and Pound September 1, 1970	ggs ton any one ere gus tire side in	29
Sumber of Animals Received During the Month	Total	649 664
Number of Animals Destroyed	with such spin size for the time size with	5] <u>&amp;</u>
Number of Animals Placed in Homes	مان مساد خود شده خود شده چون داده مان مساد خود شده خود شده چون داده	73
Number of Animals Released to Owner	क्षमं, भटन गाम स्थाप क्षमा क्षम ब्रोडिन मोनो बहुए सर्वे	
Jumber of Animals in Shelter and Pound September 30, 1970	Total	29 663
Potal Number of Cats Handled During the Month	man haya man agay agan 100 ann bios des agu	250
Potal Number of Dogs Handled During the Month	then that will care thin the the things we	367
Potal Number of Other Animals Handled During the Month (1 rabbit, 1 o'possum, 1 hamster, 4 ponies)	Total	7 764
Potal Number of Ambulance Calls	Car day any \$12 men at the last file too on	353
Fotal Number of Police Calls	unit that and Eap has upon that him the and	E
Potal Number of Injured Calls	min quit you con and has not go	11
Fotal Number of Night Calls	difference   42 days have done from the that the	
Potal Number of Miles Driven by Trucks	<b>キャン・チャ・オンタ・イネル・オスタ・ダンス・タン・ダブ</b>	4,152

Respectfully submitted, archew of Chadwick

Arthur L. Chadwick Superintendent

DISBURSEMENTS - PAGE 2

TOTAL TOTAL DISSURCEMENTS COMMENCED COMMENCED COMMENCED COMMENCED COMMENCED COMMENCED COMMENCED COMMENCED COMMENCED COMMENCED COMMENCED COMMENCED COMMENCED COMMENCED COMMENCED COMMENCED COMMENCED COMMENCED COMMENCED COMMENCED COMMENCED COMMENCED COMMENCED COMMENCED COMMENCED COMMENCED COMMENCED COMMENCED COMMENCED COMMENCED COMMENCED COMMENCED COMMENCED COMMENCED COMMENCED COMMENCED COMMENCED COMMENCED COMMENCED COMMENCED COMMENCED COMMENCED COMMENCED COMMENCED COMMENCED COMMENCED COMMENCED COMMENCED COMMENCED COMMENCED COMMENCED COMMENCED COMMENCED COMMENCED COMMENCED COMMENCED COMMENCED COMMENCED COMMENCED COMMENCED COMMENCED COMMENCED COMMENCED COMMENCED COMMENCED COMMENCED COMMENCED COMMENCED COMMENCED COMMENCED COMMENCED COMMENCED COMMENCED COMMENCED COMMENCED COMMENCED COMMENCED COMMENCED COMMENCED COMMENCED COMMENCED COMMENCED COMMENCED COMMENCED COMMENCED COMMENCED COMMENCED COMMENCED COMMENCED COMMENCED COMMENCED COMMENCED COMMENCED COMMENCED COMMENCED COMMENCED COMMENCED COMMENCED COMMENCED COMMENCED COMMENCED COMMENCED COMMENCED COMMENCED COMMENCED COMMENCED COMMENCED COMMENCED COMMENCED COMMENCED COMMENCED COMMENCED COMMENCED COMMENCED COMMENCED COMMENCED COMMENCED COMMENCED COMMENCED COMMENCED COMMENCED COMMENCED COMMENCED COMMENCED COMMENCED COMMENCED COMMENCED COMMENCED COMMENCED COMMENCED COMMENCED COMMENCED COMMENCED COMMENCED COMMENCED COMMENCED COMMENCED COMMENCED COMMENCED COMMENCED COMMENCED COMMENCED COMMENCED COMMENCED COMMENCED COMMENCED COMMENCED COMMENCED COMMENCED COMMENCED COMMENCED COMMENCED COMMENCED COMMENCED COMMENCED COMMENCED COMMENCED COMMENCED COMMENCED COMMENCED COMMENCED COMMENCED COMMENCED COMMENCED COMMENCED COMMENCED COMMENCED COMMENCED COMMENCED COMMENCED COMMENCED COMMENCED COMMENCED COMMENCED COMMENCED COMMENCED COMMENCED COMMENCED COMMENCED COMMENCED COMMENCED COMMENCED COMMENCED COMMENCED COMMENCED COMMENCED COMMENCED COMMENCED COMMENCED COMMENCED COMMENCED COMMENCED COMMENCED COMMENCED COMMENCED COMMENCED COMMENCED COMMENCED COMMENCED COMMENCED COMMENCED COMMENCED

REPORT OF DAVID M. RAMSEY, COUNTY COURT CLERK , 1970 FOR THE MONTH OF FEES, COMMISSIONS AND DISBURSEMENTS .....\$ 1,375.00 David M. Ramsey Estil Varner 840.00 Joseph Tocco Mary Ella Foster 740.00 575.00 640.00 Donald Hixson 640.00 Everett Schaerer 550.00 Edna Wiseman 550.00 Frances Marlowe 550.00 Theresa Stanley 525.00 Minnie H. Wade 525.00 Kittie B. Wallace Carolyn Williams 550.00 525.00 Ruth E. Schmid 525.00 Barbara Adams Rubye Henley Ray Fisher Walter Newman T. Gordon Baker 525.00 525.00 525.00 640.00 Carolyn Baggett
Dorothy Bowling
Lilyan M. Lucas
Betty Sutherland 525.00 525.00 550.00 525.00 475.00 Gwendolyn Fletcher..... TOTAL REGULARS \$13,925.00 OTHER DISBURSEMENTS: Trustee, Exce^{SS} Fees \$24,066.78 2.60 Street Guides Atty.Fee-W.A.Wilkerson 300.00 5.00 Unload License Plates Travel expense 38.50 250.00 Auto Expense 44.45 Clerk & Master \$ 24,707.33 TOTAL OTHER \$ 38,632.33 TOTAL DISBURSEMENTS \$ 14,932.25 Fees and Commissions for Sept. ,1970 24,066.78 Previously Reported Fees..... 38,999.03 TOTAL 38,632.33 LESS DISBURSEMENTS 366.70 TOTAL EXCESS FEES..... This is to certify that this is a true and correct report of the ments for this period. receipts and disburse-711X ausel [ c-e C DAVID M. RAMSEY COUNTY COURT CLERK

REPORT OF DAVID M. RAMSEY, COUNTY COURT CLERK
FOR THE MONTH OF OCTOBER , 1970
FEES, COMMISSIONS AND DISBURSEMENTS
David M. Ramsey \$ 1,375.00  Estil Varner \$ 840.00  Joseph Tocco 740.00  Mary Ella Foster 575.00  Donald Hixson 640.00  Everett Schaerer 640.00  Edna Wiseman 550.00  Frances Marlowe 550.00  Theresa Stanley 550.00  Minnie H. Wade 525.00  Kittie B. Wallace 525.00  Carolyn Williams 550.00  Ruth E. Schmid 525.00  Barbara Adams 525.00  Rubye Henley 525.00  Rubye Henley 525.00  Walter Newman 525.00  T. Gordon Baker 640.00  Carolyn Baggett 525.00  Carolyn Baggett 525.00  Dorothy Bowling 525.00  Eetty Sutherland 525.00  Gwendolyn Fletcher \$57.50  Auto Expense 250.00  Auto Expense 250.00
Auto Expense 250.00
·
TOTAL OTHER \$ 307.50
TOTAL DISBURSEMENTS \$ 14,232.50
Fees and Commissions for October ,1970 \$ 15,182.65 Previously Reported Fees
TOTAL \$ 15,549.35
LESS DISBURSEMENTS 14,232.50
TOTAL EXCESS FEES \$ 1,316.85
This is to certify that this is a true and correct report of the receipts and disbursements for this period.
DAVID M. RAMSEY - COUNTY COURT CLERK

STATE OF TENNESSEE )

WEDNESDAY, NOVEMBER 18, 1970

COUNTY OF HAMILTON )

BE IT REMEMBERED, That on this the 18th day of November, 1970, a Regular Meeting of the County Council was begun and held at the Courthouse, in the City of Chattanooga, when the following proceedings were had, to-wit:-

Present and presiding the Honorable Chester L. Frost, Chairman.

The County Court Clerk called the Roll of the County Council, and the following, constituting a Quorum, answered to their names: Councilman Long, Councilman Mayfield, Councilman Newell, Councilman Wilson and Judge Frost. Total present-5. Absent-0.

The invocation was given by Reverend Milfred Ely, who was County Chaplain for the day.

ON MOTION of Councilman Mayfield, seconded by Councilman Wilson, to dispense with the reading of the Minutes of the previous meeting, treat same as read, approved, made a matter of record and filed. The foregoing Motion was unanimously Adopted by Acclamation. Total present-5. Absent-0.

RESOLUTION-TITLE-REZONING FROM AGRICULTURAL AND RURAL RESIDENTIAL DISTRICTS TO GENERAL BUSINESS DISTRICT A TRACT OF LAND BEING PART OF LOT 21, SECTION 13, TOWN-SHIP 6, RANGE 3W ON EAST BRAINERD ROAD. THIS TRACT IS LOCATED SOME 33' NORTHEAST OF THE NORTH ABUTMENT OF THE RYALL SPRINGS BRANCH BRIDGE, FRONTS 400' ON THE WEST LINE OF EAST BRAINERD ROAD AND EXTENDS NORTHWESTWARDLY BETWEEN PARALLEL LINES A DISTANCE OF 500'.

BE IT RESOLVED, BY THE COUNTY COUNCIL OF HAMILTON COUNTY, TENNESSEE, IN SESSION ASSEMBLED:-

WHEREAS, Leota C., John C., and William M. Gibson petitioned The ChattanoogaHamilton County Regional Planning Commission to rezone a tract of land on East Brainerd
Road, and said Planning Commission after hearing recommended that said petition be denied;
and

WHEREAS, Leota C., John C., and William M. Gibson requested that the County Council consider said petition and notice has been published in a newspaper in general circulation in Hamilton County that the County Council would hold a public hearing on June 3, 1970, concerning the passage of this Resolution as required by law, and such hearing having been held.

NOW, THEREFORE, BE IT RESOLVED, BY THE COUNTY COUNCIL OF HAMILTON COUNTY,

TENNESSEE, IN SESSION ASSEMBLED: That the Zoning Resolution of Hamilton County be amended to rezone from Agricultural District and Rural Residential District to General Business District a tract of land being part of Lot 21, Section 13, Township 6, Range 3W on East Brainerd Road. This tract is located some 33' Northeast of the North abutment of the Ryall Springs Branch Bridge, fronts 400' on the West line of East Brainerd Road and Extends Northwestwardly between parallel lines a distance of 500'.

#### $\underline{\mathtt{N}} \ \underline{\mathtt{O}} \ \underline{\mathtt{V}} \ \underline{\mathtt{E}} \ \underline{\mathtt{M}} \ \underline{\mathtt{B}} \ \underline{\mathtt{E}} \ \underline{\mathtt{R}} \qquad \underline{\mathtt{T}} \ \underline{\mathtt{E}} \ \underline{\mathtt{R}} \ \underline{\mathtt{M}} \qquad \underline{\mathtt{1}} \ \underline{\mathtt{9}} \ \underline{\mathtt{7}} \ \underline{\mathtt{0}}$

BE IT FURTHER RESOLVED, that this Resolution take effect from and after its passage, the public welfare requiring it.

/s/ Luke Wilson
MEMBER OF THE COUNTY COUNCIL

ON MOTION of Councilman Wilson, seconded by Councilman Mayfield, the foregoing Resolution was unanimously Adopted by Acclamation. Total present-5. Absent-0.

RESOLUTION-TITLE-ACCEPTING BID OF FORREST CATE FORD, INC. FOR ONE 1971 MODEL 10 PASSENGER STATION WAGON FOR THE SHERIFF'S DEPARTMENT IN THE AMOUNT OF \$3,526.00.

BE IT RESOLVED, BY THE COUNTY COUNCIL OF HAMILTON COUNTY, TENNESSEE, IN SESSION ASSEMBLED:-

WHEREAS, in response to public advertisement bids were received for the purchase of one automobile and,

WHEREAS, the bid of Forrest Cate Ford was considered the lowest and best bid received.

NOW THEREFORE BE IT RESOLVED BY THE COUNTY COUNCIL OF HAMILTON COUNTY, TENNESSEE IN SESSION ASSEMBLED: That the Purchasing Agent is hereby authorized to accept the bid of Forrest Cate Ford for one automobile in the amount of \$3,526.00.

Same to be paid out of County General Fund.

BE IT FURTHER RESOLVED: That this resolution take effect from and after its passage, the public welfare requiring it.

/s/ Frank Newell
MEMBER OF THE COUNTY COUNCIL

ON MOTION of Councilman Newell, seconded by Councilman Mayfield, the foregoing Resolution was unanimously Adopted on a Roll Call vote, with the following members of the County Council being present and voting "Aye": Councilman Long, Councilman Mayfield, Councilman Newell, Councilman Wilson and Judge Frost. Total present-5. Absent-0.

RESOLUTION-TITLE-AMENDING RESOLUTION OF AUGUST 19, 1970. AUTHORITY TO ACCEPT OFFER OF HAROLD L. MILLER AND WIFE, MARY H. AND RON MURPHY AND WIFE, LINDA KAYE TO PURCHASE 755 X 1150, EIGHTEEN ACRES, MORE OR LESS, REEVES NO. 1750A-1-12 IN THE AMOUNT OF \$1,800.00.

BE IT RESOLVED, BY THE COUNTY COUNCIL OF HAMILTON COUNTY, TENNESSEE, IN SESSION ASSEMBLED:-

WHEREAS, 755  $\times$  1150, eighteen acres, more or less, Reeves No. 1750A-1-12 was purchased by Hamilton County on account of unpaid taxes; and

WHEREAS, the property has been appraised at a value of \$1,500.00; and WHEREAS, Hamilton County has received an offer of \$1,800.00 from Harold L. Miller and wife, Mary H. and Ron Murphy and wife, Linda Kaye.

NOW, THEREFORE, BE IT RESOLVED, that the said offer of \$1,800.00 be approved and the County Judge be authorized to execute a Quitclaim Deed of conveyance in accordance with the terms of said offer, subject to the redemption laws of the State of Tennessee.

#### NOVEMBER TERM 1970

This Resolution amends the Resolution of August 19,1970.

BE IT FURTHER RESOLVED, that the County Judge is authorized to proceed with the closing of the transaction and the collection of the consideration and after paying the state its share of the taxes, court costs and expenses of the sale, disburse the balance pro rata, based on the tax rate of Hamilton County.

BE IT FURTHER RESOLVED, that this Resolution take effect from and after its passage the public welfare requiring it.

/s/ Jack D. Mayfield
MEMBER OF THE COUNTY COUNCIL

RESOLUTION-TITLE-AUTHORITY TO ACCEPT OFFER OF JOHN W. COTTEN AND WIFE, EDNA H. COTTEN TO PURCHASE LOTS 7 AND 8, BLOCK 4, WARD 11, PRICE ADDITION #2, AS SHOWN IN PLAT BOOK 22, PAGE 2, IN THE REGISTER'S OFFICE OF HAMILTON COUNTY, TENNESSEE IN THE AMOUNT OF \$100.00.

BE IT RESOLVED, BY THE COUNTY COUNCIL OF HAMILTON COUNTY, TENNESSEE, IN SESSION ASSEMBLED:

WHEREAS, Lots 7 and 8, Block 4, Ward 11, Price Addition #2, as shown in Plat Book 22, Page 2, in the Register's Office of Hamilton County, Tennessee was purchased by Hamilton County and the City of Chattanooga on account of unpaid taxes; and

WHEREAS, said property has been appraised at a value of \$100.00; and WHEREAS, The Mayor and Commissioners of the City of Chattanooga have approved and offer of \$100.00 from John W. Cotten and wife, Edna H. Cotten.

NOW, THEREFORE, BE IT RESOLVED, that the said offer of \$100.00 be approved and the County Judge be authorized to join in a quitclaim deed of conveyance in accordance with the terms of said offer, subject to the redemption laws of the State of Tennessee.

BE IT FURTHER RESOLVED, that Hamilton County and the City of Chattanooga is authorized to proceed with the closing of the transaction and the collection of the consideration and after paying the State its share of the taxes, court costs and expenses of the sale, disburse the balance pro rata, based on the tax rates between the City of Chattanooga and Hamilton County.

BE IT FURTHER RESOLVED, that this Resolution take effect from and after its passage, the public welfare requiring it.

/s/ Jack D. Mayfield
MEMBER OF THE COUNTY COUNCIL

RESOLUTION-TITLE-AUTHORITY TO ACCEPT OFFER OF DONALD E. RILEY AND WIFE, CHARLOTTE RILEY TO PURCHASE LOTS 86 TO 89, WARD 14, PICKENS SUBDIVISION AS SHOWN IN PLAT BOOK 2, PAGE 1, IN THE REGISTER'S OFFICE OF HAMILTON COUNTY, TENNESSEE IN THE AMOUNT OF \$327.91.

BE IT RESOLVED, BY THE COUNTY COUNCIL OF HAMILTON COUNTY, TENNESSEE, IN SESSION ASSEMBLED:-

WHEREAS, Lots 86 to 89, Ward 14, Pickens Subdivision, as shown in Plat Book 2, Page 1, in the Register's Office of Hamilton County, Tennessee was purchased by Hamilton

#### $\underline{N} \ \underline{O} \ \underline{V} \ \underline{E} \ \underline{M} \ \underline{B} \ \underline{E} \ \underline{R} \qquad \underline{T} \ \underline{E} \ \underline{R} \ \underline{M} \qquad \underline{1} \ \underline{9} \ \underline{7} \ \underline{O}$

0

County and the City of Chattanooga on account of unpaid taxes; and

WHEREAS, said property has been appraised at a value of \$300.00; and WHEREAS, The Mayor and Commissioners of the City of Chattanooga have approved an offer of \$327.91 from Donald E.Riley and wife, Charlotte Riley.

NOW, THEREFORE, BE IT RESOLVED, that the said offer of \$327.91 be approved and the County Judge be authorized to join in a quitclaim deed of conveyance in accordance with the terms of said offer, subject to the redemption laws of the State of Tennessee.

BE IT FURTHER RESOLVED, that Hamilton County and the City of Chattanooga is authorized to proceed with the closing of the transaction and the collection of the consideration and after paying the State its share of the taxes, court costs and expenses of the sale, disburse the balance pro rata, based on the tax rates between the City of Chattanooga and Hamilton County.

BE IT FURTHER RESOLVED, that this Resolution take effect from and after its passage, the public welfare requiring it.

/s/ Jack D. Mayfield
MEMBER OF THE COUNTY COUNCIL

RESOLUTION-TITLE-AUTHORITY TO ACCEPT OFFER OF AMY
L. PICKETT, SINGLE, AND MRS. LENA PICKETT BENNETT,
MARRIED, TO PURCHASE LOT 83, WARD 13, LEE ALLEN
SUBDIVISION; AS SHOWN IN PLAT BOOK _____, PAGE
IN THE REGISTER'S OFFICE OF HAMILTON COUNTY,
TENNESSEE IN THE AMOUNT OF \$627.72.

BE IT RESOLVED, BY THE COUNTY COUNCIL OF HAMILTON COUNTY, TENNESSEE, IN SESSION ASSEMBLED:-

WHEREAS, Lot 83, Ward 13, Lee Allen Subdivision, as shown in Plat Book

Page _____ in the Register's Office of Hamilton County, Tennessee was purchased by

Hamilton County and the City of Chattanooga on account of unpaid taxes; and

WHEREAS, said property has been appraised at a value of \$600.00; and
WHEREAS, The Mayor and Commissioners of the City of Chattanooga have approved
an offer of \$627.72 from Amy L. Pickett, Single, and Mrs. Lena Pickett Bennett, Married.

NOW, THEREFORE, BE IT RESOLVED, that the said offer of \$627.72 be approved and the County Judge be authorized to join in a quitclaim deed of conveyance in accordance with the terms of said offer, subject to the redemption laws of the State of Tennessee.

BE IT FURTHER RESOLVED, that Hamilton County and the City of Chattanooga is authorized to proceed with the closing of the transaction and the collection of the consideration and after paying the State its share of the taxes, court costs and expenses of the sale, disburse the balance pro rata, based on the tax rates between the City of Chattanooga and Hamilton County.

BE IT FURTHER RESOLVED, that this Resolution take effect from and after its passage, the public welfare requiring it.

/s/ Jack D. Mayfield
MEMBER OF THE COUNTY COUNCIL

RESOLUTION-TITLE-AUTHORITY TO ACCEPT OFFER OF WILLIE A. MITCHELL AND WIFE, SHERALINE MITCHELL TO PURCHASE LOTS 9, 10, 11, 12 AND 13, WAYNE'S SUB. OF HAMILTON'S SUB (GRIFFITHS) OF GLASS FARM, AS SHOWN IN PLAT BOOK 3, PAGE 9, IN THE REGISTER'S OFFICE OF HAMILTON COUNTY, TENNESSEE IN THE AMOUNT OF \$327.49.

BE IT RESOLVED, BY THE COUNTY COUNCIL OF HAMILTON COUNTY, TENNESSEE, IN SESSION ASSEMBLED:-

WHEREAS, Lots 9, 10, 11, 12 and 13, Wayne's Sub. of Hamilton's Sub. (Griffiths) of Glass Farm, as shown in Plat Book 3, Page 9, in the Register's Office of Hamilton County, Tennessee was purchased by Hamilton County and the City of Chattanooga on account of unpaid taxes; and

WHEREAS, said property has been appraised at a value of \$300.00; and WHEREAS, The Mayor and Commissioners of the City of Chattanooga have approved an offer of \$327.49 from Willie A. Mitchell and wife, Sheraline Mitchell.

NOW, THEREFORE, BE IT RESOLVED, that the said offer of \$327.49 be approved and the County Judge be authorized to join in a quitclaim deed of conveyance in accordance with the terms of said offer, subject to the redemption laws of the State of Tennessee.

BE IT FURTHER RESOLVED, that Hamilton County and the City of Chattanooga is authorized to proceed with the closing of the transaction and the collection of the consideration and after paying the State its share of the taxes, court costs and expenses of the sale, disburse the balance pro rata, based on the tax rates between the City of Chattanooga and Hamilton County.

BE IT FURTHER RESOLVED, that this Resolution take effect from and after its passage, the public welfare requiring it.

/s/ Jack D. Mayfield
MEMBER OF THE COUNTY COUNCIL

RESOLUTION-TITLE-AUTHORITY TO ACCEPT OFFER OF CHARLES WHITLEY AND WIFE, REITA M. WHITLEY TO PURCHASE LOT 170, WHITE CITY, AS SHOWN IN PLAT BOOK 6, PAGE 39 OR 56, IN THE REGISTER'S OFFICE OF HAMILTON COUNTY, TENNESSEE IN THE AMOUNT OF \$225.50.

BE IT RESOLVED, BY THE COUNTY COUNCIL OF HAMILTON COUNTY, TENNESSEE, IN SESSION ASSEMBLED:-

WHEREAS, Lot 170, White City, as shown in Plat Book 6, Page 39 or 56, in the Register*s Office of Hamilton County, Tennessee was purchased by Hamilton County and the City of Chattanooga on account of unpaid taxes; and

WHEREAS, said property has been appraised at a value of \$200.00; and WHEREAS, The Mayor and Commissioners of the City of Chattanooga have approved an offer of \$225.50 from Charles Whitley and wife, Reita M. Whitley.

NOW, THEREFORE, BE IT RESOLVED, that the said offer of \$225.50 be approved and the County Judge be authorized to join in a quitclaim deed of conveyance in accordance with the terms of said offer, subject to the redemption laws of the State of Tennessee.

BE IT FURTHER RESOLVED, that Hamilton County and the City of Chattanooga is authorized to proceed with the closing of the transaction and the collection of the

consideration and after paying the State its share of the taxes, court costs and expenses of the sale, disburse the balance pro rata, based on the tax rates between the City of Chattanooga and Hamilton County.

BE IT FURTHER RESOLVED, that this Resolution take effect from and after its passage, the public welfare requiring it.

/s/ Jack D. Mayfield
MEMBER OF THE COUNTY COUNCIL

RESOLUTION-TITLE-AUTHORITY TO ACCEPT OFFER OF WILLIAM L. THOMAS TO PURCHASE LOT SOUTH 25 FEET OF 15, BLOCK 5, BOYCE TOWN, AS SHOWN IN PLAT BOOK PAGE 1, IN THE REGISTER'S OFFICE OF HAMILTON COUNTY, TENNESSEE IN THE AMOUNT OF \$200.00.

BE IT RESOLVED, BY THE COUNTY COUNCIL OF HAMILTON COUNTY, TENNESSEE, IN SESSION ASSEMBLED:-

WHEREAS, Lot South 25 feet of 15, Block 5, Boyce Town, as shown in Plat Book, Page, in the Register's Office of Hamilton County, Tennessee was purchased by Hamilton County and the City of Chattanooga on account of unpaid taxes; and

WHEREAS, The Mayor and Commissioners of the City of Chattanooga have approved an offer of \$200.00 from William L. Thomas.

WHEREAS, said property has been appraised at a value of \$200.00; and

NOW, THEREFORE, BE IT RESOLVED, that the said offer of \$200.00 be approved and the County Judge be authorized to join in a quitclaim deed of conveyance in accordance with the terms of said offer, subject to the redemption laws of the State of Tennessee.

BE IT FURTHER RESOLVED, that Hamilton County and the City of Chattanooga is authorized to proceed with the closing of the transaction and the collection of the consideration and after paying the State its share of the taxes, court costs and expenses of the sale, disburse the balance pro rata, based on the tax rates between the City of Chattanooga and Hamilton County.

BE IT FURTHER RESOLVED, that this Resolution take effect from and after its passage, the public welfare requiring it.

/s/ ' Jack D. Mayfield
MEMBER OF THE COUNTY COUNCIL '

RESOLUTION-TITLE-AUTHORITY TO ACCEPT OFFER OF WILLIAM O. RIVERS, JR., AND WIFE, DEHAVILLAND RIVERS TO PURCHASE LOT 18, BLOCK 21, WARD 12, STRATTON SUB., AS SHOWN IN PLAT BOOK ____, PAGE _____; LOT 53, WARD 12, MISS. PARK RESUB., AS SHOWN IN PLAT BOOK 6, PAGE 45; LOTS 37 AND 38, WARD 12, P. S. GRIFFITH SUB., AS SHOWN IN PLAT BOOK 3, PAGE 46 AND LOT 63, WARD 12, MISSION PL. RESUB., AS SHOWN IN PLAT BOOK 6, PAGE 45 IN THE REGISTER'S OFFICE OF HAMILTON COUNTY, TENNESSEE IN THE AMOUNT OF \$769.50.

BE IT RESOLVED, BY THE COUNTY COUNCIL OF HAMILTON COUNTY, TENNESSEE, IN SESSION ASSEMBLED:-

WHEREAS, Lot 18, Block 21, Ward 12, Stratton Sub., as shown in Plat Book ______

Page ____; Lot 53, Ward 12, Miss. Park Resub., as shown in Plat Book 6, Page 45, Lots

37 and 38, Ward 12, P. S.Griffith Sub., as shown in Plat Book 3, Page 46 and Lot 63,

Ward 12, Mission Pl. Resub., as shown in Plat Book 6, Page 45 in the Register's Office

#### $\underline{N} \ \underline{O} \ \underline{V} \ \underline{E} \ \underline{M} \ \underline{B} \ \underline{E} \ \underline{R} \qquad \underline{T} \ \underline{E} \ \underline{R} \ \underline{M} \qquad \underline{1} \ \underline{9} \ \underline{7} \ \underline{O}$

of Hamilton County, Tennessee was purchased by Hamilton County and the City of Chattanooga on account of unpaid taxes; and

WHEREAS, said property has been appraised at a value of \$650.00; and

WHEREAS, The Mayor and Commissioners of the City of Chattanooga have approved an offer of \$769.50 from William O. Rivers, Jr., and wife, DeHavilland Rivers.

NOW, THEREFORE, BE IT RESOLVED, that the said offer of \$769.50 be approved and the County Judge be authorized to join in a Quitclaim Deed of conveyance in accordance with the terms of said offer, subject to the redemption laws of the State of Tennessee.

BE IT FURTHER RESOLVED, that Hamilton County and the City of Chattanooga is authorized to proceed with the closing of the transaction and the collection of the consideration and after paying the State its share of the taxes, court costs and expenses of the sale, disburse the balance pro rata, based on the tax rates between the City of Chattanooga and Hamilton County.

BE IT FURTHER RESOLVED, that this Resolution take effect from and after its passage, the public welfare requiring it.

/s/ Jack D. Mayfield
MEMBER OF THE COUNTY COUNCIL

RESOLUTION-TITLE-AUTHORITY TO ACCEPT OFFER OF CHARLES
H. FRIDDELL AND WIFE, CALLIE LEE FRIDELL TO PURCHASEPARCEL #1, LOTS 17 AND 18, BLOCK 2, HIGHLANDS SUBDIVISION,
AS SHOWN IN PLAT BOOK 29, PAGE 6; PARCEL #2, LOT 23, BLOCK
22, WARD 17, C L C I RY #1 SUBDIVISION AS SHOWN IN PLAT
BOOK 31, PAGE 3, AND PARCEL #3, LOTS 16, 19, 20, 23, 24, 27, 28
and 31, WARD 17, J. T. THOMAS SUBDIVISION AS SHOWN IN PLAT
BOOK 10, PAGE 28, IN THE REGISTER'S OFFICE OF HAMILTON
COUNTY, TENNESSEE IN THE AMOUNT OF \$1,463.00.

BE IT RESOLVED, BY THE COUNTY COUNCIL OF HAMILTON COUNTY, TENNESSEE, IN SESSION ASSEMBLED:-

WHEREAS, Lots 17 and 18, Block 2, Highlands Subdivision, as shown in Plat
Book 29, Page 6; Lot 23, Block 22, Ward 17, C L C I Ry #1 Subdivision as shown in Plat
Book 31, Page 3 and Lots 16, 19, 20, 23, 24, 27, 28, and 31, Ward 17, J. T. Thomas Subdivision and shown in Plat Book 10, Page 28, in the Register's Office of Hamilton County,
Tennessee was purchased by Hamilton County and the City of Chattanooga on account of unpaid taxes; and

WHEREAS, said property has been appraised at a value of \$1,000.00; and WHEREAS, The Mayor and Commissioners of the City of Chattanooga have approved an offer of \$1,463.00 from Charles H. Friddell and wife, Callie Lee Fridell.

NOW, THEREFORE, BE IT RESOLVED, that the said offer of \$1,463.00 be approved and the County Judge be authorized to join in a quitclaim deed of conveyance in accordance with the terms of said offer, subject to the redemption laws of the State of Tennessee.

BE IT FURTHER RESOLVED, that Hamilton County and the City of Chattanooga is authorized to proceed with the closing of the transaction and the collection of the consideration and after paying the State its share of the taxes, court costs and espenses of the sale, disburse the balance pro rata, based on the tax rates between the City of

Chattanooga and Hamilton County.

BE IT FURTHER RESOLVED, that this Resolution take effect from and after its passage, the public welfare requiring it.

/s/ Jack D: Mayfield
MEMBER OF THE COUNTY COUNCIL

ON MOTION of Councilman Mayfield, seconded by Councilman Long, the foregoing nine (9) Resolutions were unanimously Adopted on a Roll Call vote, with the following members of the County Council being present and voting "Aye": Councilman Long, Councilman Mayfield, Councilman Newell, Councilman Wilson and Judge Frost. Total present-5.

Absent-0.

ON MOTION of Councilman Mayfield, seconded by Councilman Wilson, to Accept the Reports of the various County Officials and County Institutions, treat same as read, approved, made a matter of record and filed. The foregoing Motion was unanimously Adopted by Acclamation. Total present-5. Absent-0. (FOR PHOTOSTATS SEE PAGES 57-62.)

ON MOTION of Councilman Mayfield, seconded by Judge Frost, the Meeting was adjourned.

CHAIRMAN

### OFFICE OF REGISTER

HAMILTON COUNTY, TENNLESEE

FEE REPORT FOR COTOBLE 1970

Palance on hand October 1st

L 4400

₽ 3**,**395.62

Fees collected for October: Recording fees State Fees

10,051.00 717.00

Total Collected

10,768.00

TOTAL RECEIPTS

\$ 14,563.62

Disbursements:
R. F. Thurman
Retty Thimpen
Serah DeFriese
Evelyn Stoner
Retty Friederichsen
Garn Ferren
Gail Stiles
Janet Conyers
Dorothy Francer

\$ 840.00 700.00 650.00 600.00 715.00 107.00 1379.00

Postmaster

5.49

TOTAL PISBUSSEMNIS

5,970...8

Bulance Cotober 31, 1970

8,593.74

T contify the him time time the t. I then report for the month of Catcher 1979.

Doracky F. Brammer

Licket Thurman

Commission Expires Dec. 11, 1974

DAVID TOM WALKER, JUDGE

#### Circuit Court of Hamilton County

CHATTANOOGA, TENNESSEE 37402

LUCILE HIXSON, CLERK

OGGO GUMPAUN TIRAGON

TO THE HONORABLE CHESTER FROST, JUDGE HAMILTON COUNTY, TENNESSEE

Receipts for October, 1970 Balance Forwarded DISBURSIMENTS: Xerox Corp.
T. H. Payne Co.
Jere Tipton, Atty.
Lucile Hixson - Travel Expense 527.20 450.00 29.52 1.22 Chattanooga Rubber Stamp Co. Jo Ann Abercrombie Judith Brown 143.75 525.00 525.00 Anna Crawford Carolyn Crowe <u> 4</u>80.00 Hannah Hale
Phoebe Hamilton
Bettye Held
Lucile Hixson
Judith Howard 575.00 625.00 625.00 1,375.00 800.00 Mary Howard Gertrude Hunnicutt 525.00 800.00 Vera Hutson Judith Jackson 625.00 480.00 912.50 950.00 480.00 Barbara Jones Margie McGuffie Virginia Moses Pamela Ringley 475.00 750.00 480.00 275.00 Anne Rose Linda Sancers Donald Sneed 480.00 Joan Talley

Keren Teague

Paula Teague Thompson

Lois Whaley

Louise Worley 515.00 525.00 575.00 580.00 16,020.19 EXCESS .

I, LUCILE HIXSON, Clerk of the Circuit Court and General Sessions Court hereby certify that the foregoing is a true and correct copy of the receipts and disbursements of Circuit Court and Excess Fees from General Sessions Court.

Sworn to and subscribed before me this MR day of November, 1970.

LUVILA HIXSON, CLARK

 $\overline{\mathbb{D}.\mathbb{C}}$ .

#### W. R. (BILL) NOBLES, TRUSTEE

#### HAMILTON COUNTY, TENNESSEE

ROOM 110 COURT HOUSE CHATTANOOGA, TENNESSEE 37402

Ontober 196... REPORT FOR MONTH OF___

"munthesis Offic.

DEPARTMENT_ 33, 837 OPENING BALANCE TAX-LEVY 20 Gormiasion DO 28.087 AB 1d Cormination DO 17,201 01 DODODODO DO GENERAL RECEIPTS DETAIL ON BACK TOTAL — CREDITS 67,108 64 WARRANTS PAID — DETAIL ON BACK — 9,11 00 2% COMMISSION ON TAX COLLECTIONS 16 COMMISSION ON GENERAL RECEIPTS MISC. — DEBITS — TOTAL DEBITS 8,111 00 10,000 NET CLOSING BALANCE JE Va 110 11/11

I hereby certify that the foregoing is a true report for	the above stated Department for the Month of
Dollar 3 1980	
Sworn to before me	WIR NAO.
Phillips of Monember, 1980	W. R. Nobles, Trustee, Hamilton County, Tennessee
Man Hold Notes Bell and	
Notary Public My Commission Expires Ju	ly 9, 1973

RECEIPTS DETAIL		
W. R. Noblec	1,575	00
Katherine Holland	870	00
Mary Fldridge	675	00
Dorothy Smith	575	00
DISBURSEMENTS DETAIL Tot Murphy	575	00
Talen Gueig	575	00
Mantha Donahue	ジョン	<b>υ</b> (
Tinora Anderson	425	
Holon Povore	450	30
్రార్మం డిర్వానించిన పాల	<u> </u>	00
Pam Bobertaon	1,00	00
Donothy Brancor - Financial Statements	C	00
Stanlow Lachman Co Employees Bond	266	00
<u> </u>	1,1,	<b>00</b>
mOO.vT.	ි,11 ¹ :	<b>00</b>

# OFFICE OF CRIMINAL COURT CLERK HAMILTON COUNTY CLYDE M. SANDERS, CLERK November 10, 1970

TO: HONORABLE CHESTER L. FROST, COUNTY JUDGE, HAMILTON COUNTY, TENNESSEE

REPORT OF CLERK'S FEES COLLECTED AND DISBURSED BY THE OFFICE OF THE CRIMINAL COURT CLERK AND OFFICE OF CLERK OF THE COURT OF GENERAL SESSIONS, CRIMINAL DIVISION:

FROM: October 1, 1970 THRU: October 31, 1970

Reference is made to the cash receipts in the records of both offices, which show in detail each item of collection and the same are hereby made a part of this report.

same are hereby made a part	of this report.	
RECEIPTS:	CRIMINAL COURT	SESSIONS COURT
Balance of Fees on hand as of Oct. 1, 1970	\$ <u>1,457.18</u>	\$ None
Receipts for Oct. 1970	6,977.46	4,222.30
Excess Fees from Court of General Sessions	1,571.55	
TOTALS:	\$10,006.19	\$ <u>4,222.30</u>
DISBURSEMENTS: Salaries:		
Clyde M. Sanders, Clerk	<b>1,375.00</b>	
Leon Haley, Jr.	875.00	
Edna M. Camp	<u>675.00</u>	
Benton H. Pitts	550 <b>.</b> 00	
Sara M. Caperton	550,00	
Charles E. Crowe	<u>550.00</u>	
James P. Turner	550.00	
B. Gary Harris	550,00	
Walter A. Goldston	550.00	
Charles H. Sutherland		725.00
Charles H. McArthur		625.00
Floyd E. Wiggins		550.00
Daniel Seebeck		550.00
William L. Knowlen		550.00
21.1		
Other:	16.10	
Railway Express Agency Clerk's Travel Expense	16.40 91.35	
J.Ernest Taylor Ins.Agcy.	71.077	
Blanket Employe Bond	256.00	
DISTRICT MIDTOYS BOILD	2)0.00	
TOTALS:	6,588,75	\$ 3,000 <b>.</b> 00
BALANCE OF FEES		*
AS OF <u>Oct. 31, 1970</u>	\$ 3,417.44	\$ 1,222.30
TE OF TENNESSEE) NTY OF HAMILTON) Clyde M. Sanders, Clerk of t ainal Division, Court of Gen nty, do hereby certify the f of the Clerk's Fees coll k for period from October	ected and disbursed 1, 1970 thru Octobe (Lyan Minal	nd Clerk of the aid State and ue and correct by me as such er 31, 1970.
rn and subscribed to before		
19 November 19		<b>***</b> ()
My commission expires: 40	Notary Public	

My commission expires:

STATE OF TENNESSEE )

WEDNESDAY, DECEMBER 2, 1970

COUNTY OF HAMILTON )

BE IT REMEMBERED, That on this the 2nd day of December, 1970, a Regular Meeting of the County Council was begun and held at the Courthouse, in the City of Chattanooga, when the following proceedings were had, to-wit:-

Present and presiding the Honorable Chester L. Frost, Chairman.

The County Court Clerk called the Roll of the County Council, and the following, constituting a Quorum, answered to their names: Councilman Long, Councilman Mayfield, Councilman Newell, Councilman Wilson and Judge Frost. Total present-5.

Absent-0.

The invocation was given by Reverend Harry Phillips, Pastor of the Rivermont Presbyterian Church, who was County Chaplain for the day.

ON MOTION of Councilman Mayfield, seconded by Councilman Wilson, to dispense with the reading of the Minutes of the previous meeting, treat same as read, approved, made a matter of record and filed. The foregoing Motion was unanimously Adopted by Acclamation. Total present-5. Absent-0.

ON MOTION of Judge Frost, seconded by Councilman Mayfield, that the County Council Adopt the Statement by Judge Chester L. Frost concerning a new County Jail. The foregoing Motion was Adopted by Acclamation, with provisions from Councilman Newell and Councilman Long that this be done if it can be done without a tax increase. Total present-5. Absent-0.

#### STATEMENT BY CHESTER L. FROST, COUNTY JUDGE

#### RE: COUNTY JAIL

Prior to World War 2 when I was Assistant District Attorney General we were having complaints about the County Jail, and all through the years these complaints have continued -- and, we add, rightly so!

In 1962 the County Council permitted me to get some information on the cost of a new facility, and on February 19, 1964, we submitted plans for a new Jail with some six floors, which were prepared by Mr. Mario Bianculli, Architect. At that time the cost was estimated to be \$2,500,000.00.

Because of the cost we considered the possibility of repairing the present jail, and on request of the County Council we secured a Federal Jail Inspector to inspect said facility along with the County Council on February 15, 1967. After the inspection the Inspector advised us that it would cost more to put the present structure into proper condition than it would to build a new jail. In fact, he advised the

present facility could not be made into a modern jail.

By this time the Architect estimated the cost to have increased to \$3,000,000.00, and the County Council, while not agreeing altogether with the plans on hand, did submit to the people of Hamilton County on May 18, 1967, the question as to whether to issue \$3,000,000.00 in jail bonds, and at that time the people voted against the proposal. I strongly advocated the issuance of the necessary bonds to meet this critical need.

The need for a new facility grew more acute and again on April 22, 1969, the County Council submitted the question of whether to issue the \$3,000,000.00 in Jail bonds and the people voted 18,752 against issuance of the bonds to 11,514 for issuance of same. Again, on this occasion as best we could we presented the terrific need for this new facility and urged our people to face reality even though in issuing said bonds we would of necessity have to raise taxes some five cents on the \$100.00 of assessed valuation.

There is still a tremendous need for a new Jail, and the last report from the Hamilton County Grand Jury stated "A new jail must be provided soon"! The report called attention to two recent jail breaks, and the danger of having to confine citizens charged with minor offenses with those charged with sex and other vile crimes, in a structure much too small to accommodate the large number of inmates. The Grand Jurors suggested that those who feel a new Jail is not necessary should give one hour of their time for an inspection of the facility. Most assuredly we believe the citizens would overwhelmingly approve the bond issue for a new Jail if they would follow this simple suggestion.

A recent report stated more than 100 prisoners were sleeping on the floor at the jail because of the large number of inmates at this time, and on November 25, 1970, U.S. District Court Judge Frank Wilson denied a petition of three prisoners to require the Sheriff to improve conditions at the jail - not because the conditions were not bad, but because he had no jurisdiction to make orders about administration of state or local penal institutions.

The time has come for the County Council to take the necessary action which will lead to the construction of a new County Jail. This Council does have the authority to issue bonds to meet this need and we must act now in my opinion! At your request we have made inquiry as to what we could do that would be helpful to this County in securing planning funds and possibly construction grants for this necessary facility. We have contacted Mr. Wendell Davis, and he is to report back to us, and a Federal Jail Inspector did advise us some months ago that it is possible we could receive some construction grants in the year ahead, but all this is not enough action for us now!

I move we immediately begin action leading to a new jail even if it means we must issue bonds in the amount necessary to construct a County Jail that will meet our needs. If there is no immediate planning grant or construction funds, then this Council

should employ an Architect to prepare the necessary plans and move with dispatch and determination....taking advantage of all grants available, but if necessary in order to have a new county jail at the earliest possible time we should issue general obligation bonds to meet this need of our people!

With your permission we will make diligent search and determine within the next few weeks whether planning or construction funds are available, and if it is found that no such funds may be secured at this time, I will report back to you so that the Council may immediately employ an Architect to prepare the necessary plans.

RESOLUTION-TITLE-ACCEPTING OPTION FROM CHATTANOOGA DISPOSAL, INC., AND PURCHASING ELEVEN AND ONE-HALF (11½) ACRES OF LAND ADJACENT TO THE CITY OF CHATTANOOGA LANDFILL AT SUMMIT, IN HAMILTON COUNTY, TENNESSEE.

BE IT RESOLVED, BY THE COUNTY COUNCIL OF HAMILTON COUNTY, TENNESSEE, IN SESSION ASSEMBLED:-

WHEREAS, Chattanooga Disposal, Inc. has an option to purchase the following described land adjacent to the City of Chattanooga landfill in Summit, to-wit: 11-1/2 acres - 2nd Civil District, Chattanooga, Hamilton County, Tennessee. Part of Section 29, Township 4, Range 2, West of Basis line. Prior title in Book 979, page 503, Register's Office, Hamilton County. This option is for a selling price of \$10,500.00; and

WHEREAS, said Chattanooga Disposal, Inc. has offered Hamilton County the right to take up the option to purchase said land at the stated price. The only condition being that the said Chattanooga Disposal, Inc. would be permitted to deposit the refuse of their industrial and commercial customers outside of the City of Chattanooga upon payment of the prevailing rate; and.

WHEREAS, Hamilton County needs this particular land to begin a sanitary land-fill at this time. It being remembered that this particular tract of land has already been approved as a sanitary landfill site.

NOW, THEREFORE, BE IT RESOLVED, that the County Judge of Hamilton County be authorized to accept the offer of this option from the Chattanooga Disposal, Inc., and purchase said property for the sum set out herein.

/s/ Chester L. Frost
MEMBER OF THE COUNTY COUNCIL

ON MOTION of Judge Frost, seconded by Councilman Mayfield, the foregoing Resolution was unanimously Adopted on a Roll Call vote, with the following members of the County Council being present and voting "Aye": Councilman Long, Councilman Mayfield, Councilman Newell, Councilman Wilson and Judge Frost. Total present-5. Absent-0.

ON MOTION of Judge Frost, seconded by Councilman Long, to refer RESOLUTION TO REZONE (#120-Petition of Mr. and Mrs. Woodrow Long to rezone from Agricultural, Urban Residential and Local Business Districts to Tourist Court and Motel District (trailer park) a forty acre tract in Tiftonia South of Cummings Highway near Moss Avenue) back to the Zoning and Planning Commission for their action. The foregoing Motion was Adopted by

#### DECEMBER TERM 1970

Acclamation, with the voting being as follows: Councilman Long, "Aye"; Councilman Mayfield, "Aye"; Councilman Newell, "Nay"; Councilman Wilson, "Aye"; Judge Frost, "Aye".

Total "Aye" votes-4. Total "Nay" votes-1.

RESOLUTION-TITLE-REZONING FROM AGRICULTURAL DISTRICT TO RURAL RESIDENTIAL DISTRICT A TRACT OF LAND BEING IN THE SOUTHWEST QUARTER OF THE NORTHWEST QUARTER OF SECTION 32, TOWNSHIP 3, RANGE 2, WEST OF THE BASIS LINE, OCOEE DISTRICT. THIS TRACT IS LOCATED SOME 1023' WEST OF OOLTEWAH-GEORGETOWN ROAD, FRONTS 100' ON THE WEST LINE OF BLANCHE ROAD (GLOVER LANE) AND CONTINUES NORTHEASTWARDLY FOR 687' TO A POINT, THENCE WESTWARDLY FOR 729', THENCE SOUTHWESTWARDLY FOR 773', THENCE SOUTHEASTWARDLY FOR 777' TO THE WEST LINE OF BLANCHE ROAD, THE POINT OF BEGINNING.

BE IT RESOLVED, BY THE COUNTY COUNCIL OF HAMILTON COUNTY, TENNESSEE, IN SESSION ASSEMBLED:-

WHEREAS, The Capri Enterprises Limited, Inc., by Mr. James H. Guffey, Secretary, petitioned the Chattanooga-Hamilton County Regional Planning Commission to rezone a tract of land West of Oolteway-Georgetown Road and fronting on Blanche Road, and said Planning Commission after hearing recommended that said petition be approved; and

WHEREAS, Mr. Guffey requested that the County Council consider said petition and notice has been published in a newspaper in general circulation in Hamilton County that the County Council would hold a public hearing on December 2, 1970, concerning the passage of this Resolution, as required by law, and such hearing having been held.

NOW, THEREFORE, BE IT RESOLVED, BY THE COUNTY COUNCIL OF HAMILTON COUNTY,

TENNESSEE, IN SESSION ASSEMBLED: That the Zoning Resolution of Hamilton County be amended to rezone from Agricultural District to Rural Residential District a tract of land being in the Southwest Quarter of the Northwest Quarter of Section 32, Township 3, Range 2, West of the Basis Line, Ocoee District. This tract is located some 1023' West of Coltewah-Georgetown Road, fronts 100' on the West line of Blanche Road (Glover Lane) and continues Northeastwardly for 687' to a point, thence Westwardly for 729', thence Southwestwardly for 773', thence Southeastwardly for 777' to the West line of Blanche Road, the point of beginning.

BE IT FURTHER RESOLVED, that this Resolution take effect from and after its passage, the public welfare requiring it.

/s/ Frank Newell
MEMBER OF THE COUNTY COUNCIL

ON MOTION of Councilman Newell, seconded by Councilman Mayfield, the foregoing Resolution was unanimously Adopted by Acclamation. Total present-5. Absent-0.

RESOLUTION-TITLE-REZONING FROM AGRICULTURAL DISTRICT TO RURAL RESIDENTIAL DISTRICT A TRACT OF LAND, BEING A PART OF THE WALLACE MOON TRACT. THIS TRACT IS LOCATED SOME 2230' NORTHWEST OF HIGHWAY 58, FRONTS 460' ON THE WEST LINE OF BRAMLETT ROAD AND EXTENDS NORTHWESTWARDLY BETWEEN PARALLEL LINES, THE NORTH LINE BEING 433', THE SOUTH LINE BEING 440'.

BE IT RESOLVED, BY THE COUNTY COUNCIL OF HAMILTON COUNTY, TENNESSEE, IN SESSION ASSEMBLED:-

#### DECEMBER TERM 1970

WHEREAS, Mr. James H. Guffey, Trustee, petitioned The Chattanooga-Hamilton
County Regional Planning Commission to rezone a tract of land located Northwest of Highway 58 and fronting on Bramlett Road, and said Planning Commission after hearing recommended that said petition be approved; and

WHEREAS, Mr. Guffey requested that the County Council consider said petition and notice has been published in a newspaper in general circulation in Hamilton County that the County Council would hold a public hearing on December 2, 1970 concerning the passage of this Resolution, as required by law, and such hearing having been held.

NOW, THEREFORE, BE IT RESOLVED, BY THE COUNTY COUNCIL OF HAMILTON COUNTY,
TENNESSEE, IN SESSION ASSEMBLED: That the Zoning Resolution of Hamilton County be amended to rezone from Agricultural District to Rural Residential District a tract of land,
being a part of the Wallace Moon tract. This tract is located some 2230' Northwest of
Highway 58, fronts 460' on the West line of Bramlett Road and extends Northwestwardly between parallel lines, the North line being 433', the South line being 440'.

BE IT FURTHER RESOLVED, that this Resolution take effect from and after its passage, the public welfare requiring it.

/s/ Bob Long
MEMBER OF THE COUNTY COUNCIL

ON MOTION of Councilman Long, seconded by Councilman Mayfield, the foregoing Resolution was unanimously Adopted by Acclamation. Total present-5. Absent-0.

international and the contraction of the first of the contraction of the contraction of the contraction of the contraction of the contraction of the contraction of the contraction of the contraction of the contraction of the contraction of the contraction of the contraction of the contraction of the contraction of the contraction of the contraction of the contraction of the contraction of the contraction of the contraction of the contraction of the contraction of the contraction of the contraction of the contraction of the contraction of the contraction of the contraction of the contraction of the contraction of the contraction of the contraction of the contraction of the contraction of the contraction of the contraction of the contraction of the contraction of the contraction of the contraction of the contraction of the contraction of the contraction of the contraction of the contraction of the contraction of the contraction of the contraction of the contraction of the contraction of the contraction of the contraction of the contraction of the contraction of the contraction of the contraction of the contraction of the contraction of the contraction of the contraction of the contraction of the contraction of the contraction of the contraction of the contraction of the contraction of the contraction of the contraction of the contraction of the contraction of the contraction of the contraction of the contraction of the contraction of the contraction of the contraction of the contraction of the contraction of the contraction of the contraction of the contraction of the contraction of the contraction of the contraction of the contraction of the contraction of the contraction of the contraction of the contraction of the contraction of the contraction of the contraction of the contraction of the contraction of the contraction of the contraction of the contraction of the contraction of the contraction of the contraction of the contraction of the contraction of the contraction of the contraction of the contraction of t

RESOLUTION-TITLE-REZONING FROM RURAL RESIDENTIAL
DISTRICT TO LOCAL BUSINESS DISTRICT A TRACT OF
LAND BEING A PART OF THE NORTHWEST QUARTER, OF
SECTION 31, TOWNSHIP 5, RANGE 3, WEST OF THE BASIS
LINE IN THE OCOEE DISTRICT.: THIS TRACT IS LOCATED
AT THE NORTHEAST INTERSECTION OF HIGHWAY 58 AND
153, FRONTS 160' ON THE NORTH LINE OF HIGHWAY 153,
FRONTS 225' ON THE NORTH LINE OF HIGHWAY 58, AND
EXTENDS NORTHWARDLY 223' TO THE REAR LOT LINES OF
BLOCK 7, MURRAY HILLS SUBDIVISION, THENCE NORTH—
WESTWARDLY SOME 260' TO A POINT IN THE REAR LINE
OF LOT 6, BLOCK 7, MURRAY HILLS SUBDIVISION, THENCE
SOUTHWESTWARDLY 378' TO THE NORTH LINE OF HIGHWAY
153, THE POINT OF BEGINNING.

BE IT RESOLVED, BY THE COUNTY COUNCIL OF HAMILTON COUNTY, TENNESSEE, IN SESSION ASSEMBLED:-

WHEREAS, Mr. E. D. Latimer and Others petitioned the Chattanooga-Hamilton County Regional Planning Commission to rezone a tract of land located at the Northeast interesection of Highway 58 and 153, and said Planning Commission after hearing recommended that said petition be approved; and

whereas, Mr. Latimer and Others requested that the County Council consider and the control of the Market of the County of the County of the County of the County Council would hold a public hearing on December 2, 1970, and the passage of this Resolution, as required by law, and such hearing having the held.

NOW, THEREFORE, BE IT RESOLVED, BY THE COUNTY COUNCIL OF HAMILTON COUNTY, AND ADDRESSED ASSEMBLED: That the Zoning Resolution of Hamilton County be

#### <u>DECEMBER</u> <u>TERM</u> <u>1970</u>

amended to rezone from Rural Residential District to Local Business District a tract of land being a part of the Northwest Quarter of Section 31, Township 5, Range 3, West of the Basis Line in the Ocoee District. This tract is located at the Northeast intersection of Highway 58 and 153, fronts 160' on the North line of Highway 153, fronts 225' on the North line of Highway 58, and extends Northwardly 223' to the rear lot lines of Block 7, Murray Hills Subdivision, thence Northwestwardly some 260' to a point in the rear line of Lot 6, Block 7, Murray Hills Subdivision, thence Southwestwardly 378' to the North line of Highway 153, the point of beginning.

BE IT FURTHER RESOLVED, that this Resolution take effect from and after its passage, the public welfare requiring it.

/s/ Frank Newell
MEMBER OF THE COUNTY COUNCIL

ON MOTION of Councilman Newell, seconded by Councilman Mayfield, the foregoing Resolution was unanimously Adopted by Acclamation. Total present-5. Absent-0.

RESOLUTION-TITLE-TO AMEND THE COUNTY GENERAL FUND BUDGET BY ADDING: MISCELLANEOUS APPROPRIATION

BE IT RESOLVED, BY THE COUNTY COUNCIL OF HAMILTON COUNTY, TENNESSEE, IN SESSION ASSEMBLED:-

WHEREAS, a check for \$33.25 issued to Cora Lee Raines by the Alimony Division of the Circuit Court Clerk's office has been voided and payment stopped; and

WHEREAS, Cora Lee Raines has now requested payment of the check.

NOW, THEREFORE, BE IT RESOLVED, BY THE COUNTY COUNCIL OF HAMILTON COUNTY, TENNESSEE, IN SESSION ASSEMBLED: That the County General Fund Budget be amended by adding: Miscellaneous Appropriation \$33.25.

BE IT FURTHER RESOLVED, that this Resolution take effect from and after its passage, the public welfare requiring it.

many distributed by a country of the property of the property of

/s/ Jack D. Mayfield
MEMBER OF THE COUNTY COUNCIL

ON MOTION of Councilman Mayfield, seconded by Councilman Long, the foregoing Resolution was unanimously Adopted on a Roll Call vote, with the following members of the County Council being present and voting "Aye": Councilman Long, Councilman Mayfield Councilman Newell, Councilman Wilson and Judge Frost. Total present-5. Absent-0.

RESOLUTION-TITLE-TO DECLARE STONEHENGE DRIVE A DISTRICT ROAD.

BE IT RESOLVED, BY THE COUNTY COUNCIL OF HAMILTON COUNTY, TENNESSEE, IN SESSION ASSEMBLED:-

Talah Salah 
That, Stonehenge Drive extending from Old Lee Highway in an easterly and southerly direction 0.75 of a mile to the south line of Lot #17, be declared a district road 2nd Class.

The above named road is in the 2nd Civil District, in Stonehenge Subdivision,

the control of the control of the control of the control of the control of the control of the control of the control of the control of the control of the control of the control of the control of the control of the control of the control of the control of the control of the control of the control of the control of the control of the control of the control of the control of the control of the control of the control of the control of the control of the control of the control of the control of the control of the control of the control of the control of the control of the control of the control of the control of the control of the control of the control of the control of the control of the control of the control of the control of the control of the control of the control of the control of the control of the control of the control of the control of the control of the control of the control of the control of the control of the control of the control of the control of the control of the control of the control of the control of the control of the control of the control of the control of the control of the control of the control of the control of the control of the control of the control of the control of the control of the control of the control of the control of the control of the control of the control of the control of the control of the control of the control of the control of the control of the control of the control of the control of the control of the control of the control of the control of the control of the control of the control of the control of the control of the control of the control of the control of the control of the control of the control of the control of the control of the control of the control of the control of the control of the control of the control of the control of the control of the control of the control of the control of the control of the control of the control of the control of the control of the control of the control of the control of the control of the control of the control of the co

The first of the first of

has a 50' R/W, a 4" stone base, has a triple surface penetration pavement in part, the rest being a 2" plant mix pavement with asphalt curbs and concrete sidewalks. It was built by Lonas Construction Company for the developer: Mr. Clyde Roy.

BE IT FURTHER RESOLVED, That this Resolution take effect from and after its passage, the public welfare requiring it.

/s/ Frank Newell
MEMBER OF THE COUNTY COUNCIL

RESOLUTION-TITLE-TO DECLARE GRANDA DRIVE AND MAROMEDE LANE DISTRICT ROADS.

BE IT RESOLVED, BY THE COUNTY COUNCIL OF HAMILTON COUNTY, TENNESSEE, IN SESSION ASSEMBLED:-

That, Granda Drive extending from Hickory Valley Road in an easterly and northerly direction 0.20 of a mile to Ty-Hi Drive; and that Maromede Lane extending from & Granda Drive in a southerly direction 0.15 of a mile to a turn-around, be declared district roads 2nd class.

The above named roads are in the 2nd Civil District, in Units 1 & 2 of Roberson Hills Subdivision, have a 50' R/W, a 4" stone base, a 2" plant mix pavement with asphalt curbs and were built by Thomas Brothers Construction Company for the developer; Mr. James Armstrong.

BE IT FURTHER RESOLVED, That this Resolution take effect from and after its passage, the public welfare requiring it.

/s/ Frank Newell
MEMBER OF THE COUNTY COUNCIL

RESOLUTION-TITLE-TO DECLARE ESQUIRE DRIVE AND ESQUIRE LANE DISTRICT ROADS

BE IT RESOLVED, BY THE COUNTY COUNCIL OF HAMILTON COUNTY, TENNESSEE, IN SESSION ASSEMBLED:-

That, Esquire Drive leading from Old Lower Mill Road in a northerly and westerly direction 0.15 of a mile to Esquire Lane; and that Esquire Lane leading from Old.Lower Mill Road in a northerly direction 0.26 of a mile to a turn-around, be declared district roads 2nd Class.

The above named roads are in the 3rd Civil District, in Esquire Estates Subdivision, have a 50' R/W, a 6" stone base, a 2" plant mix pavement with asphalt curbs and were built by Payne & Gamble for the developer: Mr. Calvin Payne.

BE IT FURTHER RESOLVED, That this Resolution take effect from and after its passage, the public welfare requiring it.

'____/s/ Frank Newell
MEMBER OF THE COUNTY COUNCIL

RESOLUTION-TITLE-TO DECLARE CARY LANE AND DANA LANE DISTRICT ROADS

BE IT RESOLVED, BY THE COUNTY COUNCIL OF HAMILTON COUNTY, TENNESSEE, IN SESSION ASSEMBLED:-

That, Cary Lane extending from Delashmitt Road in a southerly direction 0.15 of a mile to a turn-around; and that Dana Lane extending from CaryaLane in an easterly direction 0.03 of a mile to a turn-around be declared district roads 2nd Class.

The above named roads are in the 3rd Civil District, in Unit #2 of Plaza Hills Middle of Plaza Hills Middle of Plaza Hills Middle of Plaza Hills Middle of Plaza Hills Middle of Plaza Hills Middle of Plaza Hills Middle of Plaza Hills Middle of Plaza Hills Middle of Plaza Hills Middle of Plaza Hills Middle of Plaza Hills Middle of Plaza Hills Middle of Plaza Hills Middle of Plaza Hills Middle of Plaza Hills Middle of Plaza Hills Middle of Plaza Hills Middle of Plaza Hills Middle of Plaza Hills Middle of Plaza Hills Middle of Plaza Hills Middle of Plaza Hills Middle of Plaza Hills Middle of Plaza Hills Middle of Plaza Hills Middle of Plaza Hills Middle of Plaza Hills Middle of Plaza Hills Middle of Plaza Hills Middle of Plaza Hills Middle of Plaza Hills Middle of Plaza Hills Middle of Plaza Hills Middle of Plaza Hills Middle of Plaza Hills Middle of Plaza Hills Middle of Plaza Hills Middle of Plaza Hills Middle of Plaza Hills Middle of Plaza Hills Middle of Plaza Hills Middle of Plaza Hills Middle of Plaza Hills Middle of Plaza Hills Middle of Plaza Hills Middle of Plaza Hills Middle of Plaza Hills Middle of Plaza Hills Middle of Plaza Hills Middle of Plaza Hills Middle of Plaza Hills Middle of Plaza Hills Middle of Plaza Hills Middle of Plaza Hills Middle of Plaza Hills Middle of Plaza Hills Middle of Plaza Hills Middle of Plaza Hills Middle of Plaza Hills Middle of Plaza Hills Middle of Plaza Hills Middle of Plaza Hills Middle of Plaza Hills Middle of Plaza Hills Middle of Plaza Hills Middle of Plaza Hills Middle of Plaza Hills Middle of Plaza Hills Middle of Plaza Hills Middle of Plaza Hills Middle of Plaza Hills Middle of Plaza Hills Middle of Plaza Hills Middle of Plaza Hills Middle of Plaza Hills Middle of Plaza Hills Middle of Plaza Hills Middle of Plaza Hills Middle of Plaza Hills Middle of Plaza Hills Middle of Plaza Hills Middle of Plaza Hills Middle of Plaza Hills Middle of Plaza Hills Middle of Plaza Hills Middle of Plaza Hills Middle of Plaza Hills Middle of Plaza Hills Middle of Plaza Hills Middle of

BE IT FURTHER RESOLVED, That this Resolution take effect from and after its passage, the public welfare requiring it.

/s/ Frank Newell
MEMBER OF THE COUNTY COUNCIL

ON MOTION of Councilman Newell, seconded by Councilman Mayfield, the four (4) foregoing Resolutions were unanimously Adopted by Acclamation. Total present-5. Absent-0.

RESOLUTION-TITLE-AUTHORITY TO ACCEPT OFFER OF
H. DEAN GROSS, CHARLES A. LEE, CHARLES L. ALSOBROOK
AND DANNY J. ROWLAND TO PURCHASE LOT 12, BLOCK 40,
WARD 12, VAN DEMANS SUBDIVISION, REEVES TAX #9-1-30,
AS SHOWN IN PLAT BOOK 2, PAGE 18, IN THE REGISTER'S
OFFICE OF HAMILTON COUNTY, TENNESSEE IN THE AMOUNT
OF \$100.00.

BE IT RESOLVED, BY THE COUNTY COUNCIL OF HAMILTON COUNTY, TENNESSEE, IN SESSION ASSEMBLED:-

WHEREAS, Lot 12, Block 40, Ward 12, Van Demans Subdivision, Reeves Tax #9-1-30 as shown in Plat Book 2, Page 18, in the Register's Office of Hamilton County, Tennessee was purchased by Hamilton County and the City of Chattanooga on account of unpaid taxes; and

WHEREAS, said property has been appraised at a value of \$100.00; and

WHEREAS, The Mayor and Commissioners of the City of Chattanooga have approved an offer of \$100.00 from Charles A. Lee, Charles L. Alsobrook, H. Dean Gross and Danny J. Rowland.

NOW, THEREFORE, BE IT RESOLVED, that the said offer of \$100.00 be approved and the County Judge be authorized to join in a quitclaim deed of conveyance in accordance with the terms of said offer, subject to the redemption laws of the State of Tennessee.

BE IT FURTHER RESOLVED, that Hamilton County and the City of Chattanooga is authorized to proceed with the closing of the transaction and the collection of the consideration and after paying the State its share of the taxes, court costs and expenses of the sale, disburse the balance pro rata, based on the tax rates between the City of Chattanooga and Hamilton County.

BE IT FURTHER RESOLVED, that this Resolution take effect from and after its passage, the public welfare requiring it.

/s/ Jack D. Mayfield
MEMBER OF THE COUNTY COUNCIL

RESOLUTION-TITLE-AUTHORITY TO ACCEPT OFFER OF RONNIE E? HAWK TO PURCHASE LOT 121, FRAZIER'S #2, REEVES TAX #29-22-5, AS SHOWN IN PLAT BOOK 5, PAGE 62, IN THE REGISTER'S OFFICE OF HAMILTON COUNTY, TENNESSEE IN THE AMOUNT OF \$50.00.

BE IT RESOLVED, BY THE COUNTY COUNCIL OF HAMILTON COUNTY, TENNESSEE, IN SESSION ASSEMBLED:-

WHEREAS, Lot 121, Frazier's #2, Reeves Tax #29-22-5, as shown in Plat Book 5, page 62, in the Register's Office of Hamilton County, Tennessee was purchased by Hamilton County and the City of Chattanooga on account of unpaid taxes; and

WHEREAS, said property has been appraised at a value of \$50.00; and WHEREAS, The Mayor and Commissioners of the City of Chattanooga have approved an offer of \$50.00 from Ronnie E. Hawk.

NOW, THEREFORE, BE IT RESOLVED, that the said offer of \$50.00 be approved and the County Judge be authorized to join in a Quitclaim Deed of conveyance in accordance with the terms of said offer, subject to the redemption laws of the State of Tennessee.

BE IT FURTHER RESOLVED, that Hamilton County and the City of Chattanooga is authorized to proceed with the closing of the transaction and the collection of the consideration and after paying the State its share of the taxes, court costs and expenses of the sale, disburse the balance pro rata, based on the tax rates between the City of Chattanooga and Hamilton County.

BE IT FURTHER RESOLVED, that this Resolution take effect from and after its passage, the public welfare requiring it.

/s/ Jack D. Mayfield
MEMBER OF THE COUNTY COUNCIL

RESOLUTION-TITLE-AUTHORITY TO ACCEPT OFFER OF GARY EDWARD RANDALL AND WIFE, MARTHA RANDALL TO PURCHASE LOT 11, BLOCK 40, WARD 12, VAN DEMANS SUBDIVISION, REEVES TAX #9-1631, AS SHOWN IN PLAT BOOK 2, PAGE 18, IN THE REGISTER'S OFFICE OF HAMILTON COUNTY, TENNESSEE IN THE AMOUNT OF \$100.00.

BE IT RESOLVED, BY THE COUNTY COUNCIL OF HAMILTON COUNTY, TENNESSEE, IN SESSION ASSEMBLED: -

WHEREAS, Lot 11, Block 40, Ward 12, Van Demans Subdivision, Reeves Tax #9-1-31 as shown in Plat Book 2, Page 18, in the Register's Office of Hamilton County, Tennessee was purchased by Hamilton County and the City of Chattanooga on account of unpaid taxes; and

WHEREAS, said property has been appraised at a value of \$100.00; and WHEREAS, The Mayor and Commissioners of the City of Chattanooga have approved an offer of \$100.00 from Gary Edward Randall and wife, Martha Randall.

NOW, THEREFORE, BE IT RESOLVED, that the said offer of \$100.00 be approved and the County Judge be authorized to join in a quitclaim deed of conveyance in accordance with the terms of said offer, subject to the redemption laws of the State of Tennessee.

BE IT FURTHER RESOLVED, that Hamilton County and the City of Chattanooga is authorized to proceed with the closing of the transaction and the collection of the

#### DECEMBER TERM 1970

consideration and after paying the State its share of the taxes, court costs and expenses of the sale, disburse the balance pro rata, based on the tax rates between the City of Chattanooga and Hamilton County.

BE IT FURTHER RESOLVED, that this Resolution take effect from and after its passage, the public welfare requiring it.

/s/ Jack D. Mayfield MEMBER OF THE COUNTY COUNCIL

RESOLUTION-TITLE-AUTHORITY TO ACCEPT OFFER OF ROY D. CRONON TO PURCHASE LOTS 16 AND 17, BLOCK 25, WARD 13, BOULEVARD PARK, REEVES TAX #167-27-6 AND #167-27-7, AS SHOWN IN PLAT BOOK , PAGE IN THE REGISTER'S OFFICE OF HAMILTON COUNTY, TENNESSEE IN THE AMOUNT OF \$400.00.

BE IT RESOLVED, BY THE COUNTY COUNCIL OF HAMILTON COUNTY, TENNESSEE, IN SESSION ASSEMBLED:-

WHEREAS, Lots 16 and 17, Block 25, Ward 13, Boulevard Park, Reeves Tax #167-27-6 and #167-27-7, as shown in Plat Book , Page , in the Register's Office of Hamilton County, Tennessee was purchased by Hamilton County and the City of Chattanooga on account of unpaid taxes; and

WHEREAS, said property has been appraised at a value of \$400.00; and WHEREAS, The Mayor and Commissioners of the City of Chattanooga have approved an offer of \$400.00 from Roy D. Cronon.

NOW, THEREFORE, BE IT RESOLVED, that the said offer of \$400.00 be approved and the County Judge be authorized to join in a Quitclaim Deed of conveyance in accordance with the terms of said offer, subject to the redemption laws of the State of Tennessee.

BE IT FURTHER RESOLVED, that Hamilton County and the City of Chattanooga is authorized to proceed with the closing of the transaction and the collection of the consideration and after paying the State its share of the taxes, court costs and expenses of the sale, disburse the balance pro rata, based on the tax rates between the City of Chattanooga and Hamilton County.

BE IT FURTHER RESOLVED, that this Resolution take effect from and after its passage, the public welfare requiring it.

/s/ Jack D. Mayfield
MEMBER OF THE COUNTY COUNCIL

ON MOTION of Councilman Mayfield, seconded by Councilman Long, the four (4) foregoing Resolutions were unanimously Adopted on a Roll Call vote, with the following members of the County Council being present and voting "Ayé": 1Councilman Long, Councilman Mayfield, Councilman Newell, Councilman Wilson and Judge Frost. Total present-5.

Absent-0.

H. Q. Evatt OFFICE OF HAMILTON COUNTY, TENNESSEE _, 19_70 FINANCIAL STATEMENT FOR MONTH OF August 2,094.84 Opening Cash Balance..... -Misdemeanor Costs..... Receipts: 3,418.00 County-Waiting on Courts..... 998.50 Summoning Jurors..... 8,521.00 State-Felony Costs..... 2,059.69 674.70 2,130.45 Criminal Court—Fees......Criminal Court, Sessions Division—Fees..... Circuit Court—Fees.... 5,661.68 954.00 576.71 Returning Prisoners..... 312.50 Boarding Federal Prisoners..... 343.00 Boarding City Prisoners..... Boarding Kott Bank YWMK Walk Prisoners. Soddy. Daisy. 51.50 37,500.00 458.06 203.00 Serving Foreign Papers..... Miscellaneous.
Supreme C. Garnishment(Jasse H. McChec)
Alcoholic Officer Salary 213.42 525.00 \$ 64,611.21 Total Receipts.... \$ 66,706.05 Total Available Cash..... **Disbursements:** 51,817.50 Salaries... 240.00 ,723.52 43.65 Automobile Allowance..... Provisions Automobile Repairs. 2.00 Gas and Oil..... Thes and Tubes Telephonkand Telegraph Alcoholic Officer Salary Office Expense..... Kitchen Expense Sanitation Expense..... Returning Prisoners.... Radio Service Other Expense (Specify Below)
Suprama C. Garnishment (Jesse H. MaChae) Total Disbursements Closing Cash Balance Accounts Payable (See Detail Attached)..... Surplus or (Deficit) Signed Sheriff Sworn to and subscribed to before me, this the 24 day of November 1970. County Court Clerk ·

## PAYROLL FOR: EMPLOYEE'S OF THE SHERIFF FOR THE MONTH OF AUGUST, 1970

H. Q. Evatt	Sheriff	1 225 00
Frank Coulter	Chief Bookkeeper	1,375.00 600 <b>/</b> 00
Mary J. Schoolfield	Co-Ordinator	415.00
Mary C. Sivley	Staff-Secretary	475.00
Marguerite M. White	Ass't. Bookkeeper	500.00
Aubrey Haley	Utility Clerk	330.00
Donna Russell	Utility Clerk	325.00
Londa Reeves	Utility Clerk	165.00
Judith Rigler Lester Shell, Jr.	Dispatcher Dispatcher	400.00
Louise Twyman	Dispatcher	400.00
Gower C. Fuller	Chief Jailer	450.00 500.00
Harry Bible	Jailer	480.00
Sammy L. Dave	Jailer	480.00
Robert L. Mowery	Jailer	480.00
RalphtMurphy	Jailer	465.00
Lewis Phillips	Jailer	480.00
Henry L. Patterson Wiley Perkinson	Jailer	450.00
Shelby Rogers	Jailer Jailer	480.00
Young M. Thomas	Jailer	480.00
Harley Stoe	Jailer	480.00 465.00
Charlotte Bolden	Matron	330.00
Jewel Hardaway	Matron	330.00
Mary Hunter	Matron	140.00
Marion M. Kirkland	Matron	330.00
Pauline Westbrooks	Matron	330.00
Edward J. Russell . A. L. McCullough	Chief Deputy	790.00
Robert Cornish	Ass't. Chief Deputy	570.00
Thomas Beavers	Chief of Detectives Detective	625.00
Earl H. Gant	Detective	535.00
Stanley Lewis	Detective	535.00 535.00
Carl Locke	Detective	535.00
Wm. Landers	Detective	535.00
Oscar McMillian	Detective	535.00
S. M. Nelson	Detective	535.00
Wm. Robbs	Detective	535.00
Clarence Schroyer	Detective	535.00
C. L. Westbrooks John D. Holt	Detective	535.00
Buford Duggan	Captain Captain	565.00
Roy Hale	Captain	5 <b>65.</b> 00
Thomas Parmer	Patrol Sergeant	565.00 535.00
Wm. A. Robinson	Patrol Sergeant	535.00 535.00
Marion J. Wilkey	Patrol Sergeant	535.00
Robert F. Burkhart	Patrolman	500.00
James Arrowood	Patrolman	500.00
Daniel E. Collins	Patrolman	460.00
James Cope Robert Davis	Patrolman	500.00
Chas. A. Dent	Patrolman	500.00
Andrew J. Ellis	Patrolman Patrolman	475.00
Dennis Huckabee	Patrolman	60.00
Clyde Hullander	Patrolman	500.00
Max V. Hilton	Patrolman	500.00 460.00
Sam James	Patrolman	500.00
Melvin K. Johnson	Patrolman	475.00
Thomas R. Johnson	Patrolman	500.00
Edward Kirkland	Patrolman	500.00
James O. Lane	Patrolman	500.00
Bobby J. Leamon	Patrolman	460.00
Donald McCullough John S. Maxwell	Patrolman	500.00
Fletcher D. Miller	Patrolman	250.00
David Minnich	Patrolman Patrolman	500.00
	Patrolman	500.00

## PAYROLL FOR: EMPLOYEE'S OF THE SHERIFF FOR THE MONTH OF AUGUST, 1970

R. L. Monger	Patrolman	500.00
Wayne H. Mull	Patrolman	500.00
Fred Paul Wm. E. Peace	Patrolman	500.00
Er <b>v</b> in O. Partridge	Patrolman	500.00
Foster Phillips	Patrolman	500.00
Thomas Ratledge	Patrolman	500.00
Randall Rich	Patrolman	460.00
Fred Stafford	Patrolman	500.00
Thurman Stamps	Patrolman	460.00
Chas. J. Shelton	Patrolman	237.50
Grady Smith	Patrolman Patrolman	500.00
Calvin Sivley	Patrolman	460.00
J. Harvey Steele	Patrolman	460.00
Donald Thompson	Patrolman	500.00
Milton Trotter	Patrolman	475.00
Willie Turner	Patrolman	500.00
Chester Westfield	Patrolman	500.00
James Wilken	Patrolman	500.00 500.00
F. A. Wilson	Patrolman	465.00
John White	Patrolman	60.00
Bill Uren	Patrolman	475.00
Joe Bush	Patrolman	120.00
James Hardy	Patrolman	180.00
Glenn Broyles	Court Officer	500.00
Claude Kersey	Court Officer	500.00
H. R. Long	Court Officer	500.00
A. L. Dempsey	Process Server	425.00
Wm. F. Drew	Process Server	425.00
James G. Holder	Process Server	425.00
Bryant Turner Donald Allen	Process Server	425.00
W. Frank Clark	Special Officer	60.00
Owen Burns	Special Officer	60.00
John R. Crawford	Special Officer	60.00
Wm. E. DeSha, Jr.	Special Officer	60.00
Mitchell Durham	Special Officer	60.00
W. H. Garner	Special Officer	60.00
Wm. Graham	Special Officer	60.00
Wm. A. Goodman	Special Officer	60.00
George Hixson	Special Officer	69.00
R. W. Janaway	Special Officer Special Officer	60.00
Wayne Johnson	Special Officer	60.00
John Lanham	Special Officer	60.00
Melvin Lovelady	Special Officer	60.00
Edward E. Robinson	Special Officer	60.00
Leslie Satterfield	Special Officer	60.00
Howard Shutters	Special Officer	60.00
Luther Tilley	Special Officer	60.90 60.00
A. J. Wilson	Special Officer	60.00
Wm. M. Kay	Special Officer(Janitor)	120.00
Robert Allen	Special Officer(Janitor)	280.00
John Allison	Civil Officer	535.00
Harry Cooke	Civil Officer	535.00
E. Jonah Harris	Civil Officer '	535 00
W. J. Moore	Civil Officer	535.00
M. L. Price E. J. Self	Civil Officer	535.00
Shelton Swafford	Civil Officer	535.00
Johnnia Wilboita	Civil Officer	535.00
Theodore Hyatte	Civil Officer	535.00
Patrick Hatfield	Civil Officer	535.00
	Alcoholic Officer	495.00

REPORT OF DAVID M. RAMSEY, COUNTY COURT CLERK
FOR THE MONTH OF NOVEMBER , 1970
FEES, COMMISSIONS AND DISBURSEMENTS
David M. Ramsey       \$ 1,375.00         Estil Varner       840.00         Joseph Tocco       740.00         Mary Ella Foster       575.00         Donald Hixson       640.00         Everett Schaerer       640.00         Edna Wiseman       550.00         Frances Marlowe       550.00         Minnie H. Wade       525.00         Kittie B. Wallace       525.00         Carolyn Williams       550.00         Ruth E. Schmid       525.00         Barbara Adams       525.00         Rubye Henley       525.00         Ray Fisher       525.00         T. Gordon Baker       640.00         Carolyn Baggett       525.00         Dorothy Bowling       525.00         Lilyan M. Lucas       550.00
Betty Sutherland
TOTAL REGULARS \$13,925.00
OTHER DISBURSEMENTS:
Travel Expense \$ 92.92
Credit Card Bank Adjust. 18.50
License Fee Refund 2.00
Auto Expense 250.00
TOTAL OTHER \$ 363.42
TOTAL DISBURSEMENTS \$ 14,288.42
Fees and Commissions for November, 1970 \$ 16,263.95  Previously Reported Fees
TOTAL \$17.580.80
LESS DISBURSEMENTS14.288.42
· · · · · · · · · · · · · · · · · · ·
TOTAL EXCESS FEES \$ 3,292.38
This is to certify that this is a true and
ments for this period.  DAVID M. RAMSEY - COUNTY COURT CLERK

#### $\underline{D} \,\underline{E} \,\underline{C} \,\underline{E} \,\underline{M} \,\underline{B} \,\underline{E} \,\underline{R} \qquad \underline{T} \,\underline{E} \,\underline{R} \,\underline{M} \qquad \underline{1} \,\underline{9} \,\underline{7} \,\underline{0}$

ON MOTION of Councilman Mayfield, seconded by Councilman Wilson, that the Reports of the various County Officials and County Institutions be Accepted, treat same as read, approved, made a matter of record and filed. The foregoing Motion was unanimously Adopted by Acclamation. Total present-5. Absent-0.

ON MOTION of Councilman Mayfield, seconded by Judge Frost, the Meeting was adjourned.

CHAIRMAN

STATE OF TENNESSEE )

COUNTY OF HAMILTON )

WEDNESDAY, DECEMBER 16, 1970

BE IT REMEMBERED, That on this the 16th day of December, 1970, a Regular Meeting of the County Council was begun and held at the Courthouse, in the City of Chattanooga, when the following proceedings were had, to-wit:-

Present and presiding, the Honorable Chester L. Frost, Chairman.

The County Court Clerk called the Roll of the County Council, and the following, constituting a Quorum, answered to their names: Councilman Long, Councilman Mayfield, Councilman Newell, Councilman Wilson and Judge Frost. Total present-5. Absent-0.

The invocation was given by Reverend Thomas Harris, Pastor of the Candler Memorial Methodist Church, who was County Chaplain for the day.

ON MOTION of Councilman Mayfield, seconded by Councilman Wilson, to dispense with the reading of the Minutes of the previous meeting, treat same as read, approved, made a matter of record and filed. The foregoing Motion was unanimously Adopted by Acclamation. Total present-5. Absent-0.

RESOLUTION-TITLE-REZONING FROM AGRICULTURAL DISTRICT TO URBAN RESIDENTIAL DISTRICT A TRACT OF LAND BEING THE LEN G. ROBINSON TRACT AND A PART OF THE PERRY ROBINSON TRACT. THIS TRACT IS LOCATED SOME 3600' SOUTH OF THE SOUTH LINE OF McCALLIE FERRY ROAD, FRONTS 830 + ON THE WEST LINE OF LILLARD ROAD TO ITS INTER-SECTION WITH MAY BRANCH: THENCE SOUTHWESTWARDLY ALONG THE CENTER LINE OF MAY BRANCH FOR SOME 1070' TO A POINT IN THE T.V.A. RESERVATION BOUNDARY SOME 80' WEST OF T.V.A. MONUMENT 1430-2; THENCE FOLLOWING THE T.V.A. RESERVATION BOUNDARY SOME 572' TO T.V.A. MONUMENT C.R. 476-1; THENCE NORTHEWSTWARDLY 1,405' TO T.V.A. MONUMENT C.R. 476-3; THENCE SOUTHWESTWARDLY 1164' TO T.V.A. MONUMENT C.R. 272-1; THENCE NORTHWESTWARDLY 1631' TO T.V.A. MONUMENT C.R. 639-1; THENCE SOUTHEASTWARDLY ALONG JOHN R. EVANS LINE FOR 1654.4'; THENCE SOUTHWESTWARDLY 132'; THENCE SOUTHEASTWARDLY ALONG SAID EVANS LINE FOR 1291.3' TO LILLARD ROAD, THE POINT OF BEGINNING.

BEGIT RESOLVED, BY THE COUNTY COUNCIL OF HAMILTON COUNTY, TENNESSEE, IN SESSION ASSEMBLED:-

WHEREAS, The Tennala Land Company, Inc., by Mr. Bretton M. Blackmon, petitioned
The Chattanooga-Hamilton County Regional Planning Commission to rezone a tract of land
on McCallie Ferry Road and Lillard Road, and said Planning Commission after hearing
recommended that said petition be approved; and

WHEREAS, The Tennala Land Company, Inc., by Mr. Bretton M. Blackmon, requested that the County Council consider said petition and notice has been published in a newspaper in general circulation in Hamilton County that the County Council would hold a public hearing on December 3, 1969 concerning the passage of this Resolution, as required by law, and such hearing having been held.

NOW, THEREFORE BE IT RESOLVED, BY THE COUNTY COUNCIL OF HAMILTON COUNTY,
TENNESSEE, IN SESSION ASSEMBLED: That the Zoning Resolution of Hamilton County be amended

#### $\underline{D} \ \underline{E} \ \underline{C} \ \underline{E} \ \underline{M} \ \underline{B} \ \underline{E} \ \underline{R} \qquad \underline{T} \ \underline{E} \ \underline{R} \ \underline{M} \qquad \underline{1} \ \underline{9} \ \underline{7} \ \underline{0}$

to rezone from Agricultural District to Urban Residential District a tract of land being the Len G. Robinson Tract and a part of the Perry Robinson Tract. This tract is located some 3600' South of the South line of McCallie Ferry Road, fronts 830' ± on the West line of Lillard Road to its intersection with May Branch; thence Southwestwardly along the center line of May Branch for some 1070' to a point in the T.V.A. Reservation Boundary some 80' West of T.V.A. Monument 1430-2; thence following the T.V.A. Reservation Boundary some 572' to T.V.A. Monument C.R. 476-1; thence Northwestwardly 1405' to T.V.A. Monument C.R. 476-3; thence Southwestwardly 1164' to T.V.A. Monument C.R. 472-1; thence Northwestwardly 1631' to T.V.A. Monument C.R. 639-1; thence Southeastwardly along John R. Evans line for 1654.5' thence Southwestwardly 132'; thence Southeastwardly along said Evans line for 1291.3' to Lillard Road, the point of beginning.

BE IT FURTHER RESOLVED, that this Resolution take effect from and after its passage, the public welfare requiring it.

/s/ Chester L. Frost
MEMBER OF THE COUNTY COUNCIL

ON MOTION of Judge Frost, seconded by Councilman Mayfield, the foregoing Resolution was unanimously Adopted by Acclamation. Total present-5. Absent-0.

RESOLUTION-TITLE-REZONING FROM AGRICULTURAL DISTRICT TO URBAN RESIDENTIAL DISTRICT A TRACT OF LAND BEING A PORTION OF THE S. R. & T. B. SHOEMATE TRACT. TRACT IS LOCATED 226' SOUTH OF THE SOUTH LINE OF DALLAS LAKE ROAD, FRONTS 735.3' ON THE WEST LINE OF HENSLEY ROAD AND EXTENDS NORTHWESTWARDLY 365 ALONG THE NORTHERN LINE OF HENSLEY CEMETARY, THENCE SOUTHWESTWARDLY 104.36 ALONG WEST LINE OF SAID CEMETERY, THENCE NORTHWESTWARDLY 634.72' TO THE SOUTHEAST CORNER OF DALLAS VIEW SUBDIVISION, THENCE NORTHWESTWARDLY ALONG THE EAST LINE OF DALLAS VIEW SUBDIVISION 460.76' TO NORTH LINE OF ROBERSON STREET, THENCE NORTHWESTWARDLY ALONG THE NORTH LINE OF ROBERSON STREET FOR 110.2', THENCE NORTHEASTWARDLY FOR 343.16' TO THE SOUTH LOT LINES OF DALLAS GARDENS SUBDIVISION, THENCE. SOUTHEASTWARDLY ALONG THE SOUTH LINE OF DALLAS GARDENS SUBDIVISION FOR 1,227' TO THE EAST LINE OF HENSLEY ROAD, THE POINT OF BEGINNING.

BE IT RESOLVED, BY THE COUNTY COUNCIL OF HAMILTON COUNTY, TENNESSEE, IN SESSION ASSEMBLED:-

WHEREAS, The Tennessee Title@Company of Chattanooga, Inc., by Mr. W. O. Woods, Jr., petitioned The Chattanooga-Hamilton County Regional Planning Commission to rezone a tract of land on Dallas Lake Road and Hensley Road, and said Planning Commission after hearing recommended that said petition be approved; and

WHEREAS, Mr. Woods requested that the County Council consider said petition and notice has been published in a newspaper in general circulation in Hamilton County that the County Council would hold a public hearing on December 16, 1970, concerning the passage of this Resolution, as required by law, and such hearing having been held.

NOW, THEREFORE, BE IT RESOLVED, BY THE COUNTY COUNCIL OF HAMILTON COUNTY,

TENNESSEE, IN SESSION ASSEMBLED: That the Zoning Resolution of Hamilton County be amended to rezone from Agricultural District to Urban Residential District a tract of land being a portion of the S. R. & T. B. Shoemate Tract. This tract is located 226' South

of the South line of Dallas Lake Road, fronts 735.3' on the West line of Hensley Road and extends Northwestwardly 365' along the Northern line of Hensley Cemetery, thence Southwestwardly 104.36' along West line of said cemetery, thence Northwestwardly 634.72' to the Southeast corner of Dallas View Subdivision, thence Northwestwardly along the East line of Dallas View Subdivision 460.76' to North line of Roberson Street, thence Northwestwardly along the North line of Roberson Street for 110.2', thence Northeastwardly for 343.16' to the South lot lines of Dallas Gardens Subdivision, thence Southeastwardly along the South line of Dallas Gardens Subdivision for 1,227' to the East line of Hensley Road, the point of beginning.

BE IT FURTHER RESOLVED, That this Resolution take effect from and after its passage, the public welfare requiring it.

/s/ Luke Wilson

ON MOTION of Councilman Wilson seconded by Councilman Mayfield, the foregoing Resolution was unanimously Adopted by Acclamation. Total present-5. Absent-0.

'RESOLUTION-TITLE-TO DECLARE FOREST DALE LANE AND FOREST WOOD LANE DISTRICT ROADS.

BE IT RESOLVED, BY THE COUNTY COUNCIL OF HAMILTON COUNTY, TENNESSEE, IN SESSION ASSEMBLED: -

THAT, Forest Dale Lane extending from Eldridge Road in a westerly direction 0.15 of a mile to a turn-around; and that Forest Wood Lane extending from Forest Dale Lane in a southerly direction 0.12 of a mile to a turn-around, be declared district roads 2nd Class.

The above named roads are in the 3rd Civil District, in Forest Dale Subdivision, have a 50' R/W, a 4" stone base, a 2" plant mix pavement with asphalt curbs and were built by Lonas Construction Company for the developers: John Sutton and Bobby Dixon.

BE IT FURTHER RESOLVED, That this Resolution take effect from and after its passage, the public welfare requiring it.

/s/ Luke Wilson
MEMBER OF THE COUNTY COUNCIL

ON MOTION of Councilman Wilson seconded by Councilman Mayfield, the foregoing Resolution was unanimously Adopted by Acclamation. Total present-5. Absent-0.

RESOLUTION-TITLE-TO AMEND RESOLUTION DATED AUGUST 5, 1970: DECREASE FEDERAL PROGRAMS-SUMMER CAMPING PROGRAM \$4,200.00 IN SCHOOL FUND. INCREASE FEDERAL PROGRAM-SUMMER CAMPING PROGRAM \$4,200.00 IN 89-10 FUND.

BE IT RESOLVED, BY THE COUNTY COUNCIL OF HAMILTON COUNTY, TENNESSEE, IN SESSION ASSEMBLED:-

WHEREAS, a Resolution dated August 5, 1970 amended the School Fund Budget by adding Federal Program-Summer Camping Program \$4,200.00.

WHEREAS, this amendment should have been to the 89-10 Fund Budget.

#### DECEMBER TERM 1970

NOW, THEREFORE, BE IT RESOLVED, BY THE COUNTY COUNCIL OF HAMILTON COUNTY, TENNESSEE, IN SESSION ASSEMBLED: That a Resolution dated August 5, 1970 be amended by decreasing the School Fund Budget by \$4,200.00 and increasing the 89-10 Fund Budget \$4,200.00 Federal Programs-Summer Camping Program.

BE IT FURTHER RESOLVED, that this Resolution take effect from and after its passage, the public welfare requiring it.

/s/ Luke Wilson
MEMBER OF THE COUNTY COUNCIL

ON MOTION of Councilman Wilson, seconded by Councilman Mayfield, the foregoing Resolution was unanimously Adopted on a Roll Call vote, with the following members of the County Council being present and voting "Aye": Councilman Long, Councilman Mayfield, Councilman Newell, Councilman Wilson and Judge Frost. Total present-5. Absent-0.

RESOLUTION-TITLE-ACCEPTING BID OF FORREST CATE FORD, INC., FOR TWO NEW 1971 MODEL AUTOMOBILES FOR THE HIGHWAY DEPARTMENT IN THE AMOUNT OF \$5,947.80.

BE IT RESOLVED, BY THE COUNTY COUNCIL OF HAMILTON COUNTY, TENNESSEE, IN SESSION ASSEMBLED:-

WHEREAS, in response to public advertisement bids were received for the purchase of two automobiles and,

WHEREAS, the bid of Forrest Cate Ford, Inc. was considered the lowest and best bid received.

NOW THEREFORE BE IT RESOLVED BY THE COUNTY COUNCIL OF HAMILTON COUNTY, TENNESSEE IN SESSION ASSEMBLED: That the Purchasing Agent is hereby authorized to accept the bid of Forrest Cate Ford, Inc. for two new automobiles in the amount of \$5,947.80.

Same to be paid out of County General Fund.

BE IT FURTHER RESOLVED: That this resolution take effect from and after its passage, the public welfare requiring it.

/s/ Bob Long
MEMBER OF THE COUNTY COUNCIL

ON MOTION of Councilman Long, seconded by Councilman Mayfield, the foregoing Resolution was unanimously Adopted on a Roll Call vote, with the following members of the County Council being present and voting "Aye": Councilman Long, Councilman Mayfield, Councilman Newell, Councilman Wilson and Judge Frost. Total present-5. Absent-0.

The Hamilton County School Board presented a Projection of Building Needs for Hamilton County Schools in the amount of \$8,054,000.00. (Projection not for Copy, but filed with these Minutes.)

RESOLUTION-TITLE-AUTHORITY FOR THE HAMILTON COUNTY ELECTION
COMMISSION TO CHANGE THE EXISTING PRECINCT BOUNDARIES OF
COLLEGEDALE TO BE CO-EXTENSIVE WITH THE BOUNDARIES OF THE
CITY OF COLLEGEDALE AS THEY EXIST AFTER THE ANNEXATION OF
DECEMBER 3, 1970, TO CHANGE THE EXISTING PRECINCT BOUNDARIES
OF APISON AND OOLTEWAH MADE NECESSARY BY THE CHANGING OF THE
COLLEGEDALE PRECINCT BOUNDARIES, TO DESIGNATE SAID BOUNDARIES
BY A MAP, TO RECORD THE MAP WITH THE COUNTY COURT CLERK PURSUANT
TO T.C.A. 2-701 AND TO KEEP SAID MAP AS CERTIFIED TO BY THE
COUNTY COURT CLERK IN ITS POSSESSION, AND TO AMEND THE OFFICIAL
MAP OF THE PRECINCT BOUNDARIES AS PROVIDED BY RESOLUTION OF MAY
6, 1970, TO CONFORM WITH THE CHANGES MADE IN THIS RESOLUTION.

BE IT RESOLVED, BY THE COUNTY COUNCIL OF HAMILTON COUNTY, TENNESSEE, IN SESSION ASSEMBLED:-

WHEREAS, THE Hamilton County Election Commission has been advised by the city of Collegedale that the boundaries of said city have been changed and enlarged by annexation which was finalized on December 3, 1970; and

WHEREAS, the boundaries of the City of Collegedale are co-extensive with the boundaries of the precinct of Collegedale; and

WHEREAS, the precincts of Apison and Ooltewah are contiguous to the precinct of Collegedale and of necessity would be altered by the enlarging of the precinct of Collegedale; and

WHEREAS, on May 6, 1970, the Hamilton County Election Commission, by Resolution of the County Council was given authority to clarify the then existing precinct boundaries within the county by drawing same upon a map for the purposes of clarification; and the precincts of Collegedale, Apison and Ooltewah were recorded and drawn upon said map as the boundaries then existed; and

WHEREAS the boundaries of the precinct of Collegedale and the City of Collegedale, being co-extensive, have been set forth by an official map which was drawn in accordance with the annexation of December 3, 1970, showing the new boundaries of the City of Collegedale and the precinct of Collegedale.

NOW, THEREFORE, BE IT RESOLVED BY THE COUNTY COUNCIL OF HAMILTON COUNTY, TENN-ESSEE, IN SESSION ASSEMBLED: That the Hamilton County Election Commission be and hereby is authorized to change the existing boundaries of the precinct of Collegedale to conform with and be co-extensive with the boundaries of the City of Collegedale as they exist after the annexation of December 3, 1970, and to change the contiguous precincts of Apison and Ooltewah to conform with the changes of the Collegedale precinct.

BE IT FURTHER RESOLVED, that the Hamilton County Election Commission is hereby authorized to change the official map of precinct boundaries, as provided by Resolution on May 6, 1970, to show the new precinct boundaries of Collegedale, Apison, and Ooltewah to conform with the changes herein authorized.

BE IT FURTHER RESOLVED that the official map of the present boundaries of the City of Collegedale be recorded with the County Court Clerk of Hamilton County pursuant to T.C.A. 2-701 and after the County Court Clerk has certified thereon that it is the official map for the City of Collegedale as of this date, the County Court Clerk shall thereupon have the care, custody and control of said map subject to inspection by the general public during regular office hours.

BE IT FURTHER RESOLVED, that the County Court Clerk note in the official minutes

### $\underline{D} \ \underline{E} \ \underline{C} \ \underline{E} \ \underline{M} \ \underline{B} \ \underline{E} \ \underline{R} \qquad \underline{T} \ \underline{E} \ \underline{R} \ \underline{M} \qquad \underline{1} \ \underline{9} \ \underline{7} \ \underline{0}$

of this Court the recording of the said map for the City of Collegedale.

BE IT FURTHER RESOLVED that this Resolution take effect from and after its passage, the general welfare requiring it.

/s/ Chester L. Frost
MEMBER OF THE COUNTY COUNCIL

ON MOTION of Judge Frost, seconded by Councilman Wilson, the foregoing Resolution was unanimously Adopted by Acclamation. Total present-5. Absent-0.



#### 

RESOLUTION-TITLE-ACCEPTING BIDS OF VULCAN MATERIALS COMPANY AND MID-STATE MATERIALS COMPANY, INC. FOR A SIX MONTHS SUPPLY OF ROAD MATERIALS FOR THE HAMILTON COUNTY HIGHWAY DEPARTMENT.

BE IT RESOLVED, BY THE COUNTY COUNCIL OF HAMILTON COUNTY, TENNESSEE, IN SESSION ASSEMBLED:-

WHEREAS, in response to public advertisement bids were received for the purchase of a six months supply of road materials for the Hamilton County Highway Department;

WHEREAS, the bids received were as follows:

Asphalt Emulsion (Mid-State Materials) \$31.86 per ton
Asphalt Emulsion (Vulcan Materials) \$32.67 per ton
Crushed Stone (Vulcan Materials) \$1.25 per ton
Hot Mix Asphalt (Vulcan Materials) \$6.75 per ton
Cold Mix Asphalt (Vulcan Materials) \$7.25 per ton

NOW, THEREFORE, BE IT RESOLVED BY THE COUNTY COUNCIL OF HAMILTON COUNTY,
TENNESSEE, IN SESSION ASSEMBLED: That the Purchasing Agent is hereby authorized to
accept the bids of the above companies for a six months supply of various road materials
and to purchase said materials at the supply point affording the most economical haul
for the county.

Same to be paid out of Highway Department budget.

BE IT FURTHER RESOLVED, that this Resolution take effect from and after its passage, the public welfare requiring it.

/s/ Jack D. Mayfield
MEMBER OF THE COUNTY COUNCIL

ON MOTION of Councilman Mayfield, seconded by Councilman Long, the foregoing Resolution was unanimously Adopted on a Roll Call vote, with the following members of the County Council being present and voting "Aye": Councilman Long, Councilman Mayfield, Councilman Newell, Councilman Wilson and Judge Frost. Total present-5. Absent-0.

RESOLUTION-TITLE-AUTHORITY TO GRANT TWENTY-FIVE THOUSAND DOLLARS (\$25,000.00) MAXIMUM EXEMPTION FROM TAXES ON THE PROPERTY OF WILLIS ALLEN IN ACCORDANCE WITH TENNESSEE CODE ANNOTATED 67-509 WITH AMENDMENTS ADDING EXEMPTIONS TO DISABLED VETERANS.

WHEREAS, Willis Allen is a disabled U.S. Army veteran of World War II, having lost both legs from wounds received in Europe; and

WHEREAS, Tennessee Code 67-509 provides that such disabled veterans may have a tax exemption on real property up to and including the value of \$25,000.00;

NOW, THEREFORE, BE IT RESOLVED by the Hamilton County Council in session assembled that Willis Allen be and hereby is granted a real estate exemption of \$25,000.00 on his residence located in the Third Civil District of Hamilton County, Tennessee, being that property beginning at a point where the Eastern line of Bell Avenue, a 25 foot street, intersects the South line of Timseville Avenue, as recorded in Book 1905, page 614; in the Register's Office of Hamilton County, Tennessee; the address for said property

#### 

being Route 2, Box 9-A, Signal Mountain, Tennessee

This Resolution is to take effect upon its passage, the public welfare requiring it.

/s/ Jack D. Mayfield
MEMBER OF THE COUNTY COUNCIL

RESOLUTION-TITLE-AUTHORITY TO GRANT TWENTY-FIVE THOUSAND DOLLARS (\$25,000.00) MAXIMUM EXEMPTION FROM TAXES ON THE PROPERTY OF C. A. WINDSOR IN ACCORDANCE WITH TENNESSEE CODE ANNOTATED 67-509 WITH AMENDMENTS ADDING EXEMPTIONS TO DISABLED VETERANS,

WHEREAS, C. A. Windsor is a disabled U. S. Army veteran of World War II, having sustained severe injuries resulting in industrial blindness; and

WHEREAS, Tennessee Code 67-509 provides that such disabled veterans may have a tax exemption on real property up to and including the value of \$25,000.00;

NOW, THEREFORE, BE IT RESOLVED by the Hamilton County Council in session assembled that C. A. Windsor be and hereby is granted a real estate exemption of \$25,000.00 on his residence located in Hamilton County, Tennessee, being Lot #7, Block K. Frederick Homes sub-division; Reeves Plan #332-3G-1.

This Resolution is to take effect upon its passage, the public welfare requiring it.

/s/ Jack D. Mayfield
MEMBER OF THE COUNTY COUNCIL

ON MOTION of Councilman Mayfield, seconded by Councilman Long, the two (2) foregoing Resolutions were unanimously Adopted on a Roll Call vote, with the following members of the County Council being present and voting "Aye": Councilman Long, Councilman Mayfield, Councilman Newell, Councilman Wilson and Judge Frost. Total present-5.

Absent-0.

ON MOTION of Councilman Wilson to adopt Resolution to maccept bid of R.C.A.

Corporation for equipment to be used by the Sheriff's Department. Said Motion died for lack of a second. Councilman Wilson withdrew his Motion.

ON MOTION of Councilman Wilson, seconded by Councilman Long, to authorize the County Manager to readvertise for the Radio Equipment for the Sheriff's Department. The foregoing Motion was unanimously Adopted by Acclamation. Total present-5. Absent-0.

RESOLUTION-TITLE-ACCEPTING BID OF RCA FOR TWO WALKIE-TALKIES FOR THE SHERIFF'S DEPARTMENT IN THE AMOUNT OF \$1,361.40.

BE IT RESOLVED, BY THE COUNTY COUNCIL OF HAMILTON COUNTY, TENNESSEE, IN SESSION ASSEMBLED:-

WHEREAS, in response to public advertisement bids were received for the purchase of two walkie-talkies and,

WHEREAS, the bid of RCA was considered the lowest and best bid received.

NOW THEREFORE BE IT RESOLVED BY THE COUNTY COUNCIL OF HAMILTON COUNTY,

TENNESSEE IN SESSION ASSEMBLED: That the Purchasing Agent is hereby authorized to accept the bid of RCA for two walkie-talkies in the amount of \$1,361.40.

Same to be paid out of County General Fund.

BE IT FURTHER RESOLVED: That this resolution take effect from and after its passage, the public welfare requiring it.

/s/ Luke Wilson
MEMBER OF THE COUNTY COUNCIL

ON MOTION of Councilman Wilson, seconded by Councilman Mayfield, the foregoing Resolution was unanimously Adopted on a Roll Call vote, with the following members of the County Council being present and voting "Aye": Councilman Long, Councilman Mayfield, Councilman Newell, Councilman Wilson and Judge Frost. Total present-5. Absent-0.

RESOLUTION-TITLE-AUTHORITY TO ACCEPT OFFER OF WILLIAM

L. VENTRESS AND DOROTHY Y. VENTRESS, WIDOW, TO PURCHASE
LOT 2, T. P. DAVIS SUBDIVISION, REEVES TAX #181-13-9,
WARD 18, AS SHOWN IN PLAT BOOK 5, PAGE 56, IN THE
REGISTER'S OFFICE OF HAMILTON COUNTY, TENNESSEE IN THE
AMOUNT OF \$150.00.

BE IT RESOLVED, BY THE COUNTY COUNCIL OF HAMILTON COUNTY, TENNESSEE, IN SESSION ASSEMBLED:-

WHEREAS, Lot 2, T. P. Davis Subdivision, Reeves Tax #181-13-9, Ward 18, as shown in Plat Book 5, Page 56, in the Register's Office of Hamilton County, Tennessee was purchased by Hamilton County and the City of Chattanooga on account of unpaid taxes; and

WHEREAS, said property has been appraised at a value of \$150.00 and WHEREAS, The Mayor and Commissioners of the City of Chattanooga have approved an offer of \$150.00 from William L. Ventress and Dorothy Y. Ventress, Widow.

NOW, THEREFORE, BE IT RESOLVED, that the said offer of \$150.00 be approved and the County Judge be authorized to join in a quitclaim deed of conveyance in accordance with the terms of said offer, subject to the redemption laws of the State of Tennessee.

BE IT FURTHER RESOLVED, that Hamilton County and the City of Chattanooga is authorized to proceed with the closing of the transaction and the collection of the consideration and after paying the State its share of the taxes, court costs and expenses of the sale, disburse the balance pro rata, based on the tax rates between the City of Chattanooga and Hamilton County.

BE IT FURTHER RESOLVED, that this Resolution take effect from and after its passage, the public welfare requiring it.

/s/ Jack D. Mayfield
MEMBER OF THE COUNTY COUNCIL

RESOLUTION-TITLE-AUTHORITY TO ACCEPT OFFER OF GEORGE STANLEY WOODS AND WIFE, HANNAH WOODS TO PURCHASE LOT 17, BLOCK 40, WARD 12, VAN DEMANS SUBDIVISION REEVES TAX #9-1-25, AS SHOWN IN PLAT BOOK 2, PAGE 18, IN THE REGISTER'S OFFICE OF HAMILTON COUNTY, TENNESSEE IN THE AMOUNT OF \$100.00.

BE IT RESOLVED, BY THE COUNTY COUNCIL OF HAMILTON COUNTY, TENNESSEE, IN SESSION ASSEMBLED:-

#### $\underline{D} \ \underline{E} \ \underline{C} \ \underline{E} \ \underline{M} \ \underline{B} \ \underline{E} \ \underline{R} \qquad \underline{T} \ \underline{E} \ \underline{R} \ \underline{M} \qquad \underline{1} \ \underline{9} \ \underline{7} \ \underline{0}$

WHEREAS, Lot 17, Block 40, Ward 12, Van Demans Subdivision, Reeves Tax #9-1-25, as shown in Plat Book 2, Page 18, in the Register's Office of Hamilton County, Tennessee was purchased by Hamilton County and the City of Chattanooga on account of unpaid taxes; and

WHEREAS, said property has been appraised at a value of \$100; and WHEREAS, The Mayor and Commissioners of the City of Chattanooga have approved an offer of \$100.00 from George Stanley Woods and wife, Hannah Woods.

NOW, THEREFORE, BE IT RESOLVED, that the said offer of \$100.00 be approved and the County Judge be authorized to join in a quitclaim deed of conveyance in accordance with the terms of said offer, subject to the redemption laws of the State of Tennessee.

BE IT FURTHER RESOLVED, that Hamilton County and the City of Chattanooga is authorized to proceed with the closing of the transaction and the collection of the consideration and after paying the State its share of the taxes, court costs and expenses of the sale, disburse the balance pro rata, based on the tax rates between the City of Chattanooga and Hamilton County.

BE IT FURTHER RESOLVED, that this Resolution take effect from and after its passage, the public welfare requiring it.

/s/ Jack D. Mayfield
MEMBER OF THE COUNTY COUNCIL

RESOLUTION-TITLE-AUTHORITY TO ACCEPT OFFER OF TOM WOODS AND WIFE, NORMA J. WOODS TO PURCHASE LOT 18, BLOCK 40, WARD 12, VAN DEMANS SUBDIVISION, REEVES TAX #9-1-24, AS SHOWN IN PLAT BOOK 2, PAGE 18, IN THE REGISTER'S OFFICE OF HAMILTON COUNTY, TENNESSEE IN THE AMOUNT OF \$100.00.

BE IT RESOLVED, BY THE COUNTY COUNCIL OF HAMILTON COUNTY, TENNESSEE, IN SESSION ASSEMBLED:-

WHEREAS, Lot 18, Block 40, Ward 12, Van Demans Subdivision, Reeves Tax #9-1-24, as shown in Plat Book 2, Page 18, in the Register's Office of Hamilton County, Tennessee was purchased by Hamilton County and the City of Chattanooga on account of unpaid taxes; and

WHEREAS, said property has been appraised at a value of \$100.00; and WHEREAS, The Mayor and Commissioners of the City of Chattanooga have approved an offer of \$100.00 from Tom Woods and wife, Norma J. Woods.

NOW, THEREFORE, BE IT RESOLVED, that the said offer of \$100.00 be approved and the County Judge be authorized to join in a quitclaim deed of conveyance in accordance with the terms of said offer, subject to the redemption laws of the State of Tennessee.

BE IT FURTHER RESOLVED, that Hamilton County and the City of Chattanooga is authorized to proceed with the closing of the transaction and the collection of the consideration and after paying the State its share of the taxes, court costs and expenses of the sale, disburse the balance pro rata, based on the tax rates between the City of Chattanooga and Hamilton County.

BE IT FURTHER RESOLVED, that this Resolution take effect from and after its passage, the public welfare requiring it.

/s/ Jack D. Mayfield
MEMBER OF THE COUNTY COUNCIL

### $\underline{D} \ \underline{E} \ \underline{C} \ \underline{E} \ \underline{M} \ \underline{B} \ \underline{E} \ \underline{R} \qquad \underline{T} \ \underline{E} \ \underline{R} \ \underline{M} \qquad \underline{1} \ \underline{9} \ \underline{7} \ \underline{0}$

ON MOTION of Councilman Mayfield, seconded by Councilman Wilson, the three (3) foregoing Resolutions were unanimously Adopted on a Roll Call vote, with the following members of the County Council being present and voting "Aye": Councilman Long, Councilman Mayfield, Councilman Newell, Councilman Wilson and Judge Frost. Total present-5. Absent-0.

ON MOTION of Councilman Mayfield, seconded by Councilman Wilson, to Accept the Reports of the various County Officials and County Institutions, treat same as read, approved, made a matter of record and filed. The foregoing Motion was unanimously Adopted by Acclamation. Total present-5. Absent-0.

ON MOTION of Councilman Mayfield, seconded by Judge Frost, the Meeting was adjourned.

CHAIRMAN

JOHN C. GOINS, JUDGE

JAMES F. MORGAN, JUDGE

JOE N. HUNTER, JUDGE

DAVID TOM WALKER, JUDGE

## Circuit Court of Hamilton County

CHATTANOOGA, TENNESSEE 37402

LUCILE HIXSON, CLERK

TO THE HONORABLE CHESTER FROST, JUDGE .
HAMILTON COUNTY, TENNESSEE

Receipts for November, 1970 Balance Forwarded 21,309.18 DISBURSEMENTS: West Publishing Co. - Tenn. Rules The Bobbs-Merrill Co. 6.00 80.68 3.30 527.20 9.98 575.00 T. H. Payne Co.
Xerox Corp.
R.E.A. Express
Jo Ann Abercrombie 575.00 500.00 500.00 Judith Brown Anna Crawford Carolyn Crowe
Hannah Hale
Phoebe Hamilton
Bettye Held
Lucile Hixson
Judith Howard 450.00 25.00 575.00 575.00 1,375.00 725.00 500.00 725.00 Mary Howard Gertrude Hunnicutt Vera Hutson
Judith Jackson
Margie McGuffie
Virginia Moses
Pamela Ringley 450.00 675.00 450.00 475.00 675.00 Anne Rose Linda Sanders Donald Sneed 250.00 450.00 Joan Talley 450.00 Karen Teague Paula Thompson Lois Whaley Louise Worley 500.00 525.00 500.00

7,232.02

14,077.16
7,232
Court hereby certify that the foregoing is a true and correct copy of the receipts and disbursements of Circuit Court and Excess Fees from General Sessions Court.

LUCILE HIXSON, CLERK

Sworn to and subscribed before me this _ \$ 770_ day of December, 1970.

### OFFICE OF REGISTER HAMILTON COUNTY, TENNESSEE FEE REPORT FOR NOVEMBER 1970

Balance on hand November	lst	\$8,593.14
Fees collected for November Recording fees State Fees	\$8,356.25 565.00	
Total Collected	đ	8,921.25
TOTA	AL RECEIPTS	\$17,514.39
Disbursements: R. H. Thurman Betty Thigpen Sarah DeFriese Evelyn Stoner Betty Friederichsen Carm Pegram Gail Stiles Dorothy Brammer  Postmaster Tenn. Assn. of Register	\$ 840.00 700.00 650.00 600.00 515.00 440.00 440.00 1375.00 5560.00 5.48 30.00	
TOTAL	DISBURSEMENTS	5,595.48
Balanc	e November 30, 1970	\$11,918.91

I certify that the foregoing is a true report for the month of November 1970. Deraty P. Bremmer

Sworn to and subscribed before me this 3rd day

23 255, 22, 288

MO Ponimission Explora Dan. 21, 1971

# OFFICE OF CRIMINAL COURT CLERK HAMILTON COUNTY CLYDE M. SANDERS, CLERK December 11, 1970

TO: HONORABLE CHESTER L. FROST, COUNTY JUDGE, HAMILTON COUNTY, TENNESSEE

REPORT OF CLERK'S FEES COLLECTED AND DISBURSED BY THE OFFICE OF THE CRIMINAL COURT CLERK AND OFFICE OF CLERK OF THE COURT OF GENERAL SESSIONS, CRIMINAL DIVISION:

November 1, 1970 THRU: November 30, 1970

Reference is made to the cash receipts in the records of both offices, which show in detail each item of collection and the same are hereby made a part of this report.

same are nereby made a part	of this report.	
RECEIPTS:	CRIMINAL COURT	SESSIONS COURT
Balance of Fees on hand as of Nov. 1, 1970	\$ <u>3,417,44</u>	\$None
Receipts for Nov. 1970	6,150.70	4,299.88
Excess Fees from Court of General Sessions	1,222.30	
TOTALS:	<u>\$ 10,790.44</u>	\$ 4,299.88
DISBURSEMENTS: Salaries:		
Clyde M. Sanders, Clerk	<b>\$</b> 1,375.00	
Leon Haley, Jr.	875.00	
Edna M. Camp	675.00	
Benton H. Pitts	550.00	
Sara M. Caperton	550.00	
Charles E. Crowe	550.00	
James P. Turner	<u>575.</u> 00	
B. Gary Harris	550.00	
Walter A. Goldston	550.00	
Chas. H. Sutherland		725.00
Charles McArthur		625.00
Floyd E. Wiggins		550.00
Daniel Seebeck		<u>550.00</u>
William Knowlen		550.00
Thomas Hopkins		380.96
Other:		
Clerk's Travel Expense	154.23	
TOTALS:	\$ 6,404.23	\$ <u>3,380.96</u>
BALANCE OF FEES AS OF Nov. 30, 1970	\$ 4,386.21	\$ 918.92
TE OF TENNESSEE) NTY OF HAMILTON) Clyde M. Sanders, Clerk of t minal Division, Court of Gen nty, do hereby certify the f ort of the Clerk's Fees coll rk for pariod from November	he Criminal Court a eral Sessions, of s oregoing to be a tr ected and disbursed	aid State and we and correct by me as such
	(Cyal)	Vander -
wind subscribed to before		COURT CLERK

Sworn and subscribed to before me

of December, 19<u>70</u> _Notary Public

My commission expires: 7-8-73 **(1)** 

# HUMANE EDUCATIONAL SOCIETY, INC. HAMILTON COUNTY DIVISION ANIMAL DEPARTMENT SERVICE REPORT NOVEMBER, 1970

Number of New Cases Investigated	7
Number of Animals Involved	· 7
Number of Animals in Normal Condition, Released to Owners	
Number of Animals in Normal Condition, Released to Shelter and Dest.	
Number of Animals Died, Heads sent to Health Dept. & Report Negative	
Number of Animals in Shelter and Pound November 1, 1970	
Number of Animals Received During the Month	
Number of Animals Destroyed	415
Number of Animals Placed in Homes	
Number of Animals Released to Owner	
Number of Animals in Shelter and Pound November 30, 1970 TOTAL	<b></b> 9
Total Number of Cats Handled During the Month	199
Total Number of Dogs Handled During the Month	307
Total Number of Other Animals Handled During the Month TOTAL	
Total Number of Ambulance Calls	14(
Total Number of Police Calls	
Total Number of Injured Calls	
Total Number of Night Calls	- 400 FEE 400
Total Number of Miles Driven by Trucks	- 312

Respectfully submitted,

(fither K, Che Arthur L. Chadwick Superintendent

#### HUMANE EDUCATIONAL SOCIETY, INC. SIGNAL MOUNTAIN DIVISION ANIMAL DEPARTMENT SERVICE REPORT NOVEMBER, 1970

	$\frac{16}{16}$
Number of Animals Destroyed	12
Number of Animals Placed in Homes	1
Number of Animals Released to Owner TOTAL	$\frac{3}{16}$
Total Number of Cats Handled During the Month	10
Total Number of Dogs Handled During the MonthTOTAL	$\frac{6}{16}$
Total Number of Ambulance Calls	5
Respectfully submitted	1
Other X. Chad us Arthur L. Chadwick Superintendent	eß

## HUMANE EDUCATIONAL SOCIETY, INC. CHATTANOOGA DIVISION ANIMAL DEPARTMENT SERVICE REPORT NOVEMBER, 1970

Number of New Cases Investigated	. 15
Number of Animals Involved	17
Number of Animals in Normal Condition, Released to Owners	. 8
Number of Animals in Normal Condition, Released to Shelter and Dest	. 1
Number of Animals Died, Heads sent to Health Dept. & Report Negative -	. 1
Number of Animals in Shelter and Pound November 1, 1970	- 20
Number of Animals Received During the MonthTOTAL	534 604
Number of Animals Destroyed	445
Number of Animals Placed in Homes	98
Number of Animals Released to Owner	55
Number of Animals in Shelter and Pound November 30, 1970	604
Total Number of Cats Handled During the Month	250
Total Number of Dogs Handled During the Month	350
Total Number of Other Animals Handled During the Month TOTAL	604
Total Number of Ambulance Calls	230
Total Number of Police Calls	9
Total Number of Injured Calls	19
Total Number of Night Calls	1.5
Total Number of Miles Driven by Trucks 4	056

Respectfully submitted,

Jithur J. ( Keec) Arthur L. Chadwick Superintendent

## HUMANE EDUCATIONAL SOCIETY, INC. CHILDREN'S DEPARTMENT DATE: NOVEMBER, 1976

Number of New Cases Investigated	35
Number of Old Cases Investigated	10
Total Number of Cases Investigated	45
Number of Children Involved in New Cases	0.5
Number of Children Involved in Old Cases	33
Total Number of Children Involved	128
TOTAL NUMBER OF CHIEFFER THYOTVER	
Number of Men and Women Involved in New Cases	48
Number of Men and Women Involved in Old Cases	1.3
Total Number of Men and Women Involved	61
Total Number of Warnings Issued	2
Total Number of Cases in Court	2
Total Number of Cases in Court	U
Total Number of Families Given Emergency Relief	37
assisting 105 Children and 49 Adults.	
Total Number of Referrals	17
NATURE OF NEW CASES	
Destitute Circumstances	22
Destitute Circumstances	32
Alleged Child Neglect	7
VITEACH CUITIO MAGICAL	J

#### 

STATE OF TENNESSEE )
COUNTY OF HAMILTON )

WEDNESDAY, JANUARY 6, 1971

BE IT REMEMBERED, That on this the 6th day of January, 1971, a Regular Meeting of the County Council was begun and held at the Courthouse, in the City of Chattanooga, when the following proceedings were had, to-wit:-

Present and presiding, the Honorable Chester L. Frost, Chairman.

The County Court Clerk called the Roll of the County Council, and the following, constituting a Quorum, answered to their names: Councilman Long, Councilman Mayfield, Councilman Newell, Councilman Wilson and Judge Frost. Total present-5.

Absent-0.

The invocation was given by Reverend Hobart Linkous, Pastor of the Boulevard Baptist Church, who was County Chaplain for the day.

ON MOTION of Councilman Mayfield, seconded by Councilman Wilson, to dispense with the reading of the minutes of the previous meeting, treat same as read, approved, made a matter of record and filed. The foregoing Motion was unanimously Adopted by Acclamation. Total present-5. Absent-0.

#### RESOLUTION

WHEREAS, the County Council of Hamilton County, Tennessee is aware of the fact that there are at present many civil lawsuits pending against the Sheriff of Hamilton County and his patrolmen growing out of incidents arising in the performance of their official duties as law enforcement officers and while engaged in the course of their employment; and WHEREAS, the sheriff and his patrolmen have no means of securing competent representation, nor are they qualified to defend themselves, in our civil courts, no matter how meritorious their defense might be; and WHEREAS, our law enforcement officers should not be relegated to the status of paupers and foced to seek free legal services; and WHEREAS, it is the responsiblity of this governing body, both legally and morally, to provide defense counsel for these men whom we rely upon to protect us and whose duty is the prevention of crime and the apprehension of those persons who perpetrate crimes against our society, and who in performing their duty not only expose themselves to the risk of personal injury, but more and more are being exposed to economic disaster in our civil courts; and WHEREAS, it is provided in Tennessee Code Annotated, Section 6-640, that political subdivisions of the State of Tennessee shall be authorized and required to provide defense counsel for law enforcement officers and to indemnify them from any judgement rendered against them; and WHEREAS, the Private Act of 1941, Chapter No. 156, authorizes the Council to contract with attorneys for special services;

NOW, THEREFORE, Be It Resolved by the County Council of Hamilton County, Tennessee:

- 1. That an additional attorney be employed by the Council to serve at the pleasure of the Council.
- 2. That said additional attorney's duty shall be to defend the sheriff or any of his employees engaged in law enforcement and police activities when said officers are sued for compensatory damages arising out of the performance of their official duties and while engaged in the course of their employment.
- 3. That said additional attorney be paid a retainer of Ten Thousand (\$10,000.00) Dollars per year, payable monthly on the first day of each month.
- 4. That all reasonable expenses incurred in employing court reporters, witness fees and other litigation expenses shall be billed to and paid by the Department of Accounts and Budgets from the county general funds.
- 5. That the sheriff or any of his law enforcement officers be indemnified from any final judgement rendered against them arising out of the performance of their official duties and in the course of their employment, except a judgment for punitive damages or damages arising out of willful wrongdoing.

This resolution shall become immediately effective upon its passage.

Adopted this 6 day of January, 1971.

/s/	Bob	Long		

ON MOTION of Councilman Long, seconded by Councilman Newell, the foregoing Resolution was Adopted on a Roll Call vote, with the following members of the County Council being present and voting as follows: Councilman Long, "Aye"; Councilman Mayfield, "Nay"; Councilman Newell, "Aye"; Councilman Wilson, "Aye" and Judge Frost, "Nay". Total "Aye" votes-3; Total "Nay" votes-2.

ON MOTION of Councilman Newell, and seconded by Councilman Wilson, that Mr. Walter Lusk, Attorney, be employed as an Assistant County Attorney, at a retainer of \$10,000.00 a year to defend the Sheriff and any deputies against law suits filed in cases pertaining to the performance of their duties, etc. in keeping with Resolution set out above. The foregoing Motion was Adopted on a Roll Call vote, with the following members of the County Council being present and voting as follows: Councilman Long, "Aye"; Councilman Mayfield, "Nay"; Councilman Newell, "Aye"; Councilman Wilson, "Aye"; Judge Frost, "Nay". Total "Aye" votes-3. Total "Nay" votes-2.

Judge Chester Frost then pointed out that no County money would be paid out in connection with above matters, including the salary for the added Assistant County Attorney until a Court of competent jurisdiction had acted on the matter.

#### JANUARY TERM 1971

RESOLUTION-TITLE-REZONING FROM RURAL RESIDENTIAL DISTRICT TO TOURIST COURT AND MOTEL DISTRICT A TRACT OF LAND BEING LOTS 5, 6 AND PART OF 7 OF THE JEWELL TRACT. THIS TRACT IS LOCATED SOME 1101' SOUTHWEST OF CLARK ROAD AND 200' NORTH OF AND PARALLEL WITH HIGHWAY 58 FOR 525', AND EXTENDS NORTHWARDLY ALONG THE CHICKAMAUGA (T.V.A.) RESERVATION BOUNDARY FOR 1097', THENCE EASTWARDLY 767', THENCE SOUTHWARDLY 310' TO JEWELL ROAD, THENCE CONTINUING SOUTHWARDLY ALONG THE WESTERN LINE OF JEWELL ROAD FOR 485' TO A POINT 200' NORTH OF HIGHWAY 58.

, BE IT RESOLVED, BY THE COUNTY COUNCIL OF HAMILTON COUNTY, TENNESSEE, IN SESSION ASSEMBLED:-

WHEREAS, Mr. Martin McNabb and Others, petitioned The Chattanooga-Hamilton County Regional Planning Commission to rezone a tract of land off Highway 58, and said Planning Commission after hearing recommended that said petition be denied; and

WHEREAS, Mr. McNabb requested that the County Council consider said petition and notice has been published in a newspaper in general circulation in Hamilton County that the County Council would hold a public hearing on January 6, 1971, concerning the passage, of this Resolution, as required by law, and such hearing having been held.

NOW, THEREFORE, BE IT RESOLVED, BY THE COUNTY COUNCIL OF HAMILTON COUNTY,
TENNESSEE, IN SESSION ASSEMBLED: That the Zoning Resolution of Hamilton County be
amended to rezone from Rural Residential District to Tourist Court and Motel District a
tract of land being Lots 5, 6 and part of 7 of the Jewell Tract. This tract is located
some 1101' Southwest of Clark Road and 200' North of and parallel with Highway 58 for
525', and extends Northwardly along the Chickamauga (T.V.A.) Reservation Boundary for
1097', thence Eastwardly 767', thence Southwardly 310' to Jewell Road, thence continuing
Southwardly along the Western line of Jewell Road for 485' to a point 200' North of
Highway 58.

BE IT FURTHER RESOLVED, that this Resolution take effect from and after its passage, the public welfare requiring it.

_/s/	Cł	neste	er	L.	Fr	os	t
MEMBER	OF	THE	CC	נמט	ľΥ	CO	UNCIL

ACTION TAKEN ____ Denied

ON MOTION of Judge Frost, seconded by Councilman Long, the foregoing Resolution was unanimously <u>DENIED</u> by Acclamation. Total present-5. Absent-0.

RESOLUTION-TITLE-REZONING FROM AGRICULTURAL DISTRICT TO GENERAL BUSINESS DISTRICT A TRACT OF LAND BEING LOTS 25 AND 26 OF PITNERS' ADDITION TO EAST BRAINERD. THIS TRACT IS LOCATED 867' SOUTHEAST OF EAST BRAINERD ROAD, FRONTS 240' ON THE EAST LINE OF GRAYSVILLE ROAD AND EXTENDS NORTHEASTWARDLY 394.5', THENCE SOUTHEASTWARDLY ALONG THE REAR LINES OF LOTS 13 AND 14 FOR 209.6', THENCE SOUTHWESTWARDLY 328.1' TO GRAYSVILLE ROAD, THE POINT OF BEGINNING.

BE IT RESOLVED, BY THE COUNTY COUNCIL OF HAMILTON COUNTY, TENNESSEE, IN SESSION ASSEMBLED:-

WHEREAS, Messrs. Willard V. Lawrence and J. F. Crawford petitioned The Chattanooga-Hamilton County Regional Planning Commission to rezone a tract of land on

Graysville Road, and said Planning Commission after hearing recommended that said petition be denied; and

WHEREAS, Messrs. Lawrence and Crawford requested that the County Council consider said petition and noitce has been published in a newspaper in general circulation in Hamilton County that the County Council would hold a public hearing on January 6, 1971, concerning the passage of this Resolution, as required by law, and such hearing having been held.

NOW, THEREFORE, BE IT RESOLVED, BY THE COUNTY COUNCIL OF HAMILTON COUNTY,
TENNESSEE, IN SESSION ASSEMBLED: That the Zoning Resolution of Hamilton County be
amended to rezone from Agricultural District to General Business District a tract of
land being Lots 25 and 26 of Pitners' Addition to East Brainerd. This tract is located
867' Southeast of East Brainerd Road, fronts 240' on the East line of Graysville Road
and extends Northeastwardly 394.5', thence Southeastwardly along the rear lines of Lots
13 and 14 for 209.6', thence Southwestwardly 328.1' to Graysville Road, the point of beginning.

BE IT FURTHER RESOLVED, that this Resolution take effect from and after its passage, the public welfare requiring it.

/s/ Bob Long
MEMBER OF THE COUNTY COUNCIL

ACTION TAKEN ____DENIED

ON MOTION of Councilman Long, seconded by Judge Frost, the foregoing Resolution was unanimously <u>DENIED</u> by Acclamation. Total present-5. Absent-0.

ON MOTION of Councilman Mayfield, seconded by Councilman Long, to confirm the appointment of Mrs. Holbert Law as a member of the Juvenile Court Commission to fill out the unexpired term of Mrs. Bruce Bishop. The foregoing Motion was unanimously Adopted by Acclamation. Total present-5. Absent-0.

RESOLUTION-TITLE-AUTHORITY TO ACCEPT OFFER OF WILLIAM F. HATFIELD AND WIFE, ALINE R. TO PURCHASE LOTS 8 & 9, BLOCK 8, SIGNAL HILLS SUBDIVISION AS RECORDED IN PLAT BOOK 8 PAGE 5 IN THE REGISTER'S OFFICE OF HAMILTON COUNTY, TENNESSEE IN THE AMOUNT OF \$200.00.

BE IT RESOLVED, BY THE COUNTY COUNCIL OF HAMILTON COUNTY, TENNESSEE, IN SESSION ASSEMBLED:-

WHEREAS, Lots 8 & 9, Block 8, Signal Hills Subdivision as recorded in Plat Book 8, Page 5 in the Register's Office of Hamilton County Tennessee was purchased by Hamilton County on account of unpaid taxes; and

WHEREAS, the property has been appraised at a value of \$200.00; and WHEREAS, Hamilton County has received an offer of \$200.00 from William F. Hatfield and wife, Aline R.

NOW, THEREFORE, BE IT RESOLVED, that the said offer of \$200.00 be approved and the County Judge be authorized to execute a quitclaim deed of conveyance in

#### 

accordance with the terms of said offer, subject to the redemption laws of the State of Tennessee.

BE IT FURTHER RESOLVED, that the County Judge is authorized to proceed with the closing of the transaction and the collection of the consideration and after paying the state its share of the taxes, court costs and expenses of the sale, disburse the balance pro rata, based on the tax rate of Hamilton County.

BE IT FURTHER RESOLVED, that this Resolution take effect from and after its passage, the public welfare requiring it.

/s/ Jack D. Mayfield
MEMBER OF THE COUNTY COUNCIL

ON MOTION of Councilman Mayfield, seconded by Councilman Long, the foregoing Resolution was unanimously Adopted on a Roll Call vote, with the following members of the County Council being present and voting "Aye": Councilman Long, Councilman Mayfield, Councilman Newell, Councilman Wilson and Judge Frost. Total present-5. Absent-0.

ON MOTION of Councilman Long, seconded by Councilman Wilson, to discharge the Hamilton County Park Superintendent, Mr. Hardie Stulce. The foregoing Motion was Adopted on a Roll Call vote, with the following members of the County Council being present and voting as follows: Councilman Long, "Aye"; Councilman Mayfield, "Nay"; Councilman Newell, "Aye"; Councilman Wilson, "Aye"; Judge Frost, "Nay". Total "Aye" votes-3. Total "Nay" votes-2. Councilman Mayfield and Judge Frost both stated that they felt it was unfair to discharge a man without giving him a reason or allowing him to be heard.

#### RESOLUTION

WHEREAS, the members of the County Council are required to approve many extensive contractual obligations involving large sums of county funds; and WHEREAS, in past the members of the County Council have approved said transactions without benefit of prior knowledge concerning the bids and supplies, or the number of participants involved in dealing with the county government; and WHEREAS, prudence dictates that the Council should be given ample time in which to study and review such contracts prior to being asked to approve them;

NOW, THEREFORE, Be It Resolved by the County Council of Hamilton County, Tennessee:

That the County Manager or County Purchasing Agent submit to each member of the County Council ten (10) days before a vote of approval is made the names and proposals of all suppliers or others who have made bids on any contract or proposed transaction which requires the approval of the Council.

This resolution shall become immediately effective upon its passage.

Adopted this 6 day of January, 1971.

/s/ Luke Wilson

ON MOTION of Councilman Wilson, seconded by Councilman Newell, the foregoing Resolution was unanimously Adopted by Acclamation. Total present-5. Absent-0.

 $(x_1, x_2, \dots, x_n) = (x_1, x_2, \dots, x_n) + (x_1, x_2, \dots, x_n) + (x_1, x_2, \dots, x_n) + (x_1, x_2, \dots, x_n) + (x_1, x_2, \dots, x_n) + (x_1, x_2, \dots, x_n) + (x_1, x_2, \dots, x_n) + (x_1, x_2, \dots, x_n) + (x_1, x_2, \dots, x_n) + (x_1, x_2, \dots, x_n) + (x_1, x_2, \dots, x_n) + (x_1, x_2, \dots, x_n) + (x_1, x_2, \dots, x_n) + (x_1, x_2, \dots, x_n) + (x_1, x_2, \dots, x_n) + (x_1, x_2, \dots, x_n) + (x_1, x_2, \dots, x_n) + (x_1, x_2, \dots, x_n) + (x_1, x_2, \dots, x_n) + (x_1, x_2, \dots, x_n) + (x_1, x_2, \dots, x_n) + (x_1, x_2, \dots, x_n) + (x_1, x_2, \dots, x_n) + (x_1, x_2, \dots, x_n) + (x_1, x_2, \dots, x_n) + (x_1, x_2, \dots, x_n) + (x_1, x_2, \dots, x_n) + (x_1, x_2, \dots, x_n) + (x_1, x_2, \dots, x_n) + (x_1, x_2, \dots, x_n) + (x_1, x_2, \dots, x_n) + (x_1, x_2, \dots, x_n) + (x_1, x_2, \dots, x_n) + (x_1, x_2, \dots, x_n) + (x_1, x_2, \dots, x_n) + (x_1, x_2, \dots, x_n) + (x_1, x_2, \dots, x_n) + (x_1, x_2, \dots, x_n) + (x_1, x_2, \dots, x_n) + (x_1, x_2, \dots, x_n) + (x_1, x_2, \dots, x_n) + (x_1, x_2, \dots, x_n) + (x_1, x_2, \dots, x_n) + (x_1, x_2, \dots, x_n) + (x_1, x_2, \dots, x_n) + (x_1, x_2, \dots, x_n) + (x_1, x_2, \dots, x_n) + (x_1, x_2, \dots, x_n) + (x_1, x_2, \dots, x_n) + (x_1, x_2, \dots, x_n) + (x_1, x_2, \dots, x_n) + (x_1, x_2, \dots, x_n) + (x_1, x_2, \dots, x_n) + (x_1, x_2, \dots, x_n) + (x_1, x_2, \dots, x_n) + (x_1, x_2, \dots, x_n) + (x_1, x_2, \dots, x_n) + (x_1, x_2, \dots, x_n) + (x_1, x_2, \dots, x_n) + (x_1, x_2, \dots, x_n) + (x_1, x_2, \dots, x_n) + (x_1, x_2, \dots, x_n) + (x_1, x_2, \dots, x_n) + (x_1, x_2, \dots, x_n) + (x_1, x_2, \dots, x_n) + (x_1, x_2, \dots, x_n) + (x_1, x_2, \dots, x_n) + (x_1, x_2, \dots, x_n) + (x_1, x_2, \dots, x_n) + (x_1, x_2, \dots, x_n) + (x_1, x_2, \dots, x_n) + (x_1, x_2, \dots, x_n) + (x_1, x_2, \dots, x_n) + (x_1, x_2, \dots, x_n) + (x_1, x_2, \dots, x_n) + (x_1, x_2, \dots, x_n) + (x_1, x_2, \dots, x_n) + (x_1, x_2, \dots, x_n) + (x_1, x_2, \dots, x_n) + (x_1, x_2, \dots, x_n) + (x_1, x_2, \dots, x_n) + (x_1, x_2, \dots, x_n) + (x_1, x_2, \dots, x_n) + (x_1, x_2, \dots, x_n) + (x_1, x_2, \dots, x_n) + (x_1, x_2, \dots, x_n) + (x_1, x_2, \dots, x_n) + (x_1, x_2, \dots, x_n) + (x_1, x_2, \dots, x_n) + (x_1, x_2, \dots, x_n) + (x_1, x_1, \dots, x_n) + (x_1, x_1, \dots, x_n) + (x_1, x_1, \dots, x_n) + (x_1, x_1, \dots, x_n) + (x_1, x_1, \dots, x_n) + (x_1, x_1, \dots, x_n) + (x_1, x$ 

And the second of the second of the second of the second of the second of the second of the second of the second of the second of the second of the second of the second of the second of the second of the second of the second of the second of the second of the second of the second of the second of the second of the second of the second of the second of the second of the second of the second of the second of the second of the second of the second of the second of the second of the second of the second of the second of the second of the second of the second of the second of the second of the second of the second of the second of the second of the second of the second of the second of the second of the second of the second of the second of the second of the second of the second of the second of the second of the second of the second of the second of the second of the second of the second of the second of the second of the second of the second of the second of the second of the second of the second of the second of the second of the second of the second of the second of the second of the second of the second of the second of the second of the second of the second of the second of the second of the second of the second of the second of the second of the second of the second of the second of the second of the second of the second of the second of the second of the second of the second of the second of the second of the second of the second of the second of the second of the second of the second of the second of the second of the second of the second of the second of the second of the second of the second of the second of the second of the second of the second of the second of the second of the second of the second of the second of the second of the second of the second of the second of the second of the second of the second of the second of the second of the second of the second of the second of the second of the second of the second of the second of the second of the second of the second of the second of the second o

ON MOTION of Councilman Mayfield, seconded by Judge Frost, the Meeting was adjourned.

Chesta Stroot

#### $\underline{J} \underline{A} \underline{N} \underline{U} \underline{A} : \underline{R} \underline{Y} \underline{T} \underline{E} \underline{R} \underline{M} \underline{1} \underline{9} \underline{7} \underline{1}$

STATE OF TENNESSEE )

WEDNESDAY, JANUARY 20, 1971

COUNTY OF HAMILTON )

BE IT REMEMBERED, That on this the 20th day of January, 1971, a Regular Meeting of the County Council was begun and held at the Courthouse, in the City of Chattanooga, when the following proceedings were had, to-wit:-

Present and presiding, the Honorable Chester L. Frost, Chairman.

The County Court Clerk called the Roll of the County Council, and the following, constituting a Quorum, answered to their names: Councilman Long, Councilman Mayfield, Councilman Newell, Councilman Wilson and Judge Frost. Total present-5. Absent-0.

The invocation was given by Reverend Paul M. Brown, Pastor of the Lookout Mountain United Methodist Church, who was County Chaplain for the day.

ON MOTION of Councilman Mayfield, seconded by Councilman Wilson, to dispense with the reading of the minutes of the previous meeting, treat same as read, approved, made a matter of record and filed. The foregoing Motion was unanimously Adopted by Acclamation. Total present-5. Absent-0.

RESOLUTION-TITLE-REZONING FROM RURAL RESIDENTIAL DISTRICT TO LOCAL BUSINESS DISTRICT A TRACT ADJOINING THE SIGNAL TERRACE SUBDIVISION. THIS TRACT IS LOCATED 200' SOUTH OF THE SOUTH LINE OF ALBERT ROAD, FRONTS 720' ON THE WEST LINE OF TAFT HIGHWAY, AND EXTENDS NORTHWESTWARDLY 149' TO THE SOUTHEAST CORNER OF LOT 59 SIGNAL TERRACE SUBDIVISION, THENCE NORTHEASTWARDLY ALONG THE REAR LOT LINES OF SAID SUBDIVISION 722', THENCE SOUTHEASTWARDLY 266.1' TO TAFT HIGHWAY, THE POINT OF BEGINNING.

BE IT RESOLVED, BY THE COUNTY COUNCIL OF HAMILTON COUNTY, TENNESSEE, IN SESSION ASSEMBLED:-

WHEREAS, Mr. W. B. Willingham and Others by Thomas S. Kale, Attorney, petitioned The Chattanooga-Hamilton County Regional Planning Commission to rezone a tract of land South of Albert Road and West of Taft Highway, and said Planning Commission after hearing recommended that said petition be denied; and

whereas, Mr. W. B. Willingham and Others by Thomas S. Kale, Attorney requested that the County Council consider said petition and notice has been published in a newspaper in general circulation in Hamilton County that the County Council would hold a public hearing on January 20, 1971, concerning the passage of this Resolution, as required by law, and such hearing having been held.

NOW, THEREFORE, BE IT RESOLVED, BY THE COUNTY COUNCIL OF HAMILTON COUNTY,
TENNESSEE, IN SESSION ASSEMBLED: That the Zoning Resolution of Hamilton County be
amended to rezone from Rural Residential District to Local Business District a tract
adjoining the Signal Terrace Subdivision. This tract is located 200' South of the
South line of Albert Road, fronts 720' on the West line of Taft Highway, and extends
Northwestwardly 149' to the Southeast corner of Lot 59 Signal Terrace Subdivision,

thence Northeastwardly along the rear lot lines of said Subdivision 722', thence South-eastwardly 266.1' to Taft Highway, the point of beginning.

BE IT FURTHER RESOLVED, That this Resolution take effect from and after its passage, the public welfare requiring it.

__/s/ Bob Long
MEMBER OF THE COUNTY COUNCIL

ON MOTION of Councilman Long, seconded by Councilman Mayfield, the foregoing Resolution was Adopted by Acclamation, with the members of the County Council voting as follows: Councilman Long "Aye"; Councilman Mayfield, "Aye"; Councilman Newell, "Aye"; Councilman Wilson, "Aye"; Judge Frost, "Nay". Total "Aye" votes-4. Total "Nay" votes-1.

 $\frac{1}{2}(\mathbf{A}_{i}) = -\mathbf{A}_{i}\mathbf{A}_{i} = -\mathbf{A}_{i}\mathbf{A}_{i} = -\mathbf{A}_{i}\mathbf{A}_{i}$ 

RESOLUTION-TITLE-REZONING FROM AGRICULTURAL DISTRICT TO URBAN RESIDENTIAL DISTRICT A TRACT OF LAND BEING A PART OF THE Northeast quarter of section 19 AND A PART OF THE SOUTH HALF OF SECTION 18, TOWNSHIP 1, RANGE 2, WEST OF THE BASIS LINE OCOEE DISTRICT. THIS TRACT IS LOCATED SOME 400' SOUTH OF THE SOUTH LINE OF EAST BRAINERD ROAD AND SOME 800' WEST OF THE WEST LINE OF FULLER ROAD, BEGINS AT A POINT IN THE WESTERN LINE OF THE EAST 1/2 OF SECTION 18 LOCATED 65' NORTH OF THE SOUTHWEST CORNER OF THE EAST 1/2 OF SECTION 18 THENCE EXTENDS SOUTHWESTWARDLY ALONG THE WEST LINE OF THE EAST 1/2 OF SECTION 19 FOR 2075', THENCE SOUTHEASTWARDLY FOR 1608', THENCE NORTHEASTWARDLY FOR 882, THENCE NORTH-WESTWARDLY FOR 1446' TO A POINT IN THE DIVIDING LINE OF SECTIONS 18 & 19, THENCE WESTWARDLY ALONG SAID DIVIDING LINE FOR 523', THENCE NORTHEASTWARDLY FOR 330', THENCE NORTHWESTWARDLY FOR 30', THENCE NORTHEAST-WARDLY 185', THENCE SOUTHWESTWARDLY 390', THENCE SOUTH-EASTWARDLY 325', THENCE SOUTHWESTWARDLY 130' TO A POINT OF BEGINNING. TOGETHER WITH A STRIP OF LAND 70' WIDE, EXTENDING FROM THE NORTHERNMOST LINE OF THE ABOVE DESCRIBED PROPERTY TO A POINT 340' FROM THE CENTER LINE OF EAST BRAINERD ROAD.

BE IT RESOLVED, BY THE COUNTY COUNCIL OF HAMILTON COUNTY, TENNESSEE, IN SESSION ASSEMBLED:

WHEREAS, The Town and Country Developers, Inc., by Mr. Elgin Smith, President, petitioned The Chattanooga-Hamilton County Regional Planning Commission to rezone a tract of land South of East Brainerd Road and West of Fuller Road, and said Planning Commission after hearing recommended that said petition be approved; and

WHEREAS, Mr. Smith requested that the County Council consider said petition and notice has been published in a newspaper in general circulation in Hamilton County that the County Council would hold a public hearing on January 20, 1971, concerning the passage, of this Resolution, as required by law, and such hearing having been held.

NOW, THEREFORE, BE IT RESOLVED, BY THE COUNTY COUNCIL OF HAMILTON COUNTY,
TENNESSEE, IN SESSION ASSEMBEED: That the Zoning Resolution of Hamilton County be amended to rezone from Agricultural District to Urban Residential District a tract of land being a part of the Northeast Quarter of Section 19 and a part of the South half of Section 18, Township 1, Range 2, West of the Basis Line Ocoee District. This tract is located some 400' South of the South line of East Brainerd Road and some 800' West of the West line of Fuller Road, begins at a point in the Western line of the East 1/2 of Section 18 located 65' North of the Southwest corner of the East 1/2 of Section 18 thence

STATE OF TENNESSEE )

COUNTY OF HAMILTON )

I, Chester L. Frost, County Judge of Hamilton County, do hereby certify that pursuant to advertisement of sale, sealed bids were received by me at 11:00 A. M., E. S. T., on January 12, 1971, for \$2,000,000 General Improvement Bonds, Series 1970, of Hamilton County, Tennessee, dated December 1, 1970. Out of a total of 17 bids, the best bid submitted for said bonds was the bid of:

First National Bank of Memphis, Memphis, Tennessee and American National Bank and Trust Company, Chattanooga, Tennessee.

A list of all bids received is attached hereto.

I further certify that said highest and best bid for said bonds was for bonds bearing interest at the following rates:

```
6 1/4% for all bonds maturing 1971-1975, inclusive; 5 3/4% for all bonds maturing 1976-1979, inclusive; 5 1/4% for all bonds maturing 1980; 4 3/4% for all bonds maturing 1981-1985, inclusive; 5% for all bonds maturing 1986; 5.20% for all bonds maturing 1987-1989; inclusive; 0.10% for all bonds maturing 1990
```

at a price of par and accrued interest plus a premium of None and that I have officially awarded said bonds to First National Bank of Memphis, Memphis, Tennessee, and American National Bank and Trust Company, Chattanooga, Tennessee, upon their above-described highest and best bid submitted for said bonds.

I hereby declare the interest rates which said bonds shall bear shall be those rates set forth in said above-described highest and best bid, which interest rates are as follows:

```
6 1/4% for all bonds maturing 1971-1975, inclusive; 5 3/4% for all bonds maturing 1976-1979, inclusive; 5 1/4% for all bonds maturing 1980; 4 3/4% for all bonds maturing 1981-1985, inclusive; 5% for all bonds maturing 1986; 5.20% for all bonds maturing 1987-1989, inclusive; 0.10% for all bonds maturing 1990
```

and that said interest shall be paid June 1, 1971 and semiannually thereafter on the first days of December and June of each year.

WITNESS my official signature this 20 day of January,

1971.

Hamilton County, Tennessee

Attest:

Hamilton County, Tennessee

With regard to the sale of \$2,000,000 General Improvement Bonds, Series 1970, the County Judge presented the following Certificate and Bid:

STATE OF TENNESSEE )
COUNTY OF HAMILTON )

We, the undersigned, hereby certify that we are the qualified and acting County Judge and County Court Clerk, respectively, of Hamilton County, Tennessee, and as such officials we further certify that pursuant to a resolution of the County Council of said County adopted on November 4, 1970, and pursuant to advertised notice of sale, we received on January 12, 1971 at 11:00 o'clock A. M., E. S. T., at the Courthouse in the City of Chattanooga, Tennessee, the following bids for the purchase of \$2,000,000 General Improvement Bonds, Series 1970 of said County, dated December 1, 1970:

## BIDS RECEIVED ON \$2,000,000 HAMILTON COUNTY, TENNESSEE, GENERAL IMPROVEMENT BONDS, SERIES 1970, January 12, 1971

	<u>Bidder</u>	Maturities	Interest Rates	Premium	Average Rate
1.	First National Bank of Memphis American National Bank & Trust Co., Chattanooga, Tennessee	1971-1975 1976-1979 1980 1981-1985 1986 1987-1989	6 1/4% 5 3/4 5 1/4 4 3/4 5 5.20 0.10	0	4.715%
2.	Goldman, Sachs & Co. and Associates	1971-1975 1976-1978 1979-1981 1982 1983 1984-1986 1987-1988	5% 4 3/4 4 1/2 4 3/4 4.80 5 5 1/4 4	0	4.7328%
3.	Continental Illinois National Bank & Trust Company	1971 1972 1973-1974 1975 1976 1977 1978 1979 1980 1981 1982 1983 1984 1985 1986 1987 1988	2.90% 3 6 4.10 3.60 3.80 4 4.10 4.20 4.30 4.40 4.60 4 3/4 4.90 5 5.10 5.20 5 1/4 5.30	\$290.00	4.7436%
4.	Trust Company of Georgia and Associates	1971-1973 1974-1978 1979-1981 1982 1983 1984 1985 1986 1987 1988 1989	5% 4 4 1/4 4.40 4.60 4 3/4 4.90 5 5.10 5.20 5.30 5.40	\$320.00	4.7569%

			Interest		Average
	Bidder	<u>Maturities</u>	Rates	Premium	<u>Rate</u>
	a G Decker and Co Inc	1971-1979	6%	\$122.00	4.7646%
5.	A. G. Becker and Co. Inc. and Associates	1980	5.80	<b>VIZZ.</b>	11,010,0
	and Associates	1981	4.40		
		1982	4.60		
		1983	4.70		
		1984	4.90		
		1985	5		
		1986	5.10		
		1987-1989	5.20		
		1990	0.10		
6.	Chemical Bank and	1971	6.20%	\$ 1.00	4.7976%
	Associates	1972-1979	7		
		1980-1981	4.40		
		1982	4.60		
		. 1983	4.70		
		1984	4.90		
		1985	5		•.
		1986	5.10		•
		1987	5.20		
		1988-1990	3		
7.	Kidder, Peabody & Co.	1971-1977	7%	\$26.00	4.7994%
	and Associates	1978	6.20		•
		1979-1982	4 1/2		
		1983	4.70		
		1984	4.80		
		1985	5		
		1986	5.10		
		1987	5.20		
		1988	5.30		
		1989	5.40		
		1990	0.10		
8.	A. Duncan Williams and	1971-1981	7%	\$100.00	4.801%
	Associates	1982	4.40		
		1983	4.70		
		1984	5		
		1985	5.20		
•		1986	5.40		
		1987	5.50		
		1988	5.60		
		1989-1990	0.10		
9.	White, Weld & Co. and	1971-1977	7%	\$117.00	4.802%
	Associates	1978-1979	6 1/2		
		1980-1985	5		
		1986	5.10		
		1987	5 1/4		
		1988	5.40`		
		1989	3		
		1990	0.10		

			Interest		Average
	<u>Bidder</u>	<u>Maturities</u>	Rates	Premium	Rate
10.	Equitable Securities, Morton	1971-1975	7%	0	4.8238%
	& Co., Inc. and Associates	1976 <b>-197</b> 8	6		
		1979	4.30		
		1980	4.10		
		1981	4.20 4.40		
		1982 1983	4.60		
		1984	4.80		
		1985	5		
		1986-1987	5.20		
		1988-1990	4		
11.	Citizens & Southern National	1971-1978	4.30%	0	4.839048%
	Bank and Associates	1979	4.10		
		1980	4.20		
		1981-1982	4.50		
		1983-1984	4.80		•
		1985-1986 1987	5 5.20		
		1987	5.30		<b>*</b>
		1989-1990	5.40		
12.	Bankers Trust Company and	1971	3%	\$47.60	4.8607%
12.	Associates	1972-1978	7		Span.
		1979	5.40		·
		1980	4.20		
		1981	4.40		
		1982	4.50 4.70		
		1983 1984	4.70		
		1985	5		
		1986	5.20		
		1987	5.30		
		1988-1989	5.40		
		1990	0.10		
13.	First National City Bank of	1971-1981	7%	\$94.00	4.8683%
	New York and Associates	1982	6.60		
		1983 1984	4 3/4 4.90		
		1984 1985	5.10		
		1986	5.20		
		1987	5.30		
		1988	5.40		
		1989-1990	0.10		
14.		1971	3.20%	\$ 8.00	4.8721%
	and Associates	1972-1979	7 5 <b>.</b> 40		
		1980	4 1/2		
		1981 1982	4 1/2		
		1982	4.80		
		1984	4.90		
		1985	5		
		1986	5.10		
		1987	5 1/4		
		1988	5.40		
		1989	4		
		1990	0.10		
		- 3 -			

			Interest		Average
	Bidder	<u>Maturities</u>	Rates_	Premium	Rate
15.	Halsey, Stuart & Co. Inc. and Associates	1971-1976 1977 1978-1981 1982 1983 1984 1985 1986 1987	7% . 6.40 4 1/2 4.60 4 3/4 4.90 5 5.20 5.30 4	\$140.00	4.8786%
16.	Harris Trust & Savings Bank and Associates	1971 1972-1978 1979 1980 1981 1982 1983 1984 1985 1986 1987 1988	3% 7 5.60 4.40 4.50 4.60 4.70 4.90 5 5.20 5 1/4 5.40 5.50 0.10	\$206.44	4.894%
17.	Phelps, Fenn & Co. and Associates	1971-1978 1979 1980-1981 1982-1983 1984 1985 1986 1987 1988 1989	7% 4.20 4 1/2 4.80 5 5.10 5 1/4 5.40 5.60 0.10	0	4.9238%

We further certify that we accepted the bid of First National Bank of Memphis and American National Bank & Trust Company, Chattanooga, Tennessee, shown above for the purchase of said bonds at par, accrued interest to the date of delivery and a premium of none.

We further certify that said bonds shall bear interest in accordance with the bid accepted as follows:

- 6 1/4% for all bonds maturing 1971-1975, inclusive; 5 3/4% for all bonds maturing 1976-1979, inclusive; 5 1/4% for all bonds maturing 1980; 4 3/4% for all bonds maturing 1981-1985, inclusive;

- 5% for all bonds maturing 1986;
- 5.20% for all bonds maturing 1987-1989, inclusive;
- 0.10% for all bonds maturing 1990.

We further certify that attached hereto is a true copy of the best and highest bid.

WITNESS our official signatures this Doday of January, 1971.

County Judge



It was moved by Councilman Mayfield

and seconded by Councilman Wilson that the

Certificate of the County Judge and County Court Clerk be
entered upon the Minutes of the County Council. Upon roll
being called the following members of the Council voted:

Aye: Councilman Long
Councilman Mayfield
Councilman Newell
Councilman Wilson
Judge Frost

Nay:

The County Judge declared the motion adopted.

Upon motion made and seconded the County Council adjourned.

Chester L. Frost
County Judge

Attest:

David M. Ramsey
County Court Clerk

STATE OF TENNESSEE )
COUNTY OF HAMILTON

I, Chester L. Frost, do hereby certify that I am the qualified and acting County Judge of Hamilton County, Tennessee, and as such official I further certify that the attached certificate with respect to the sale and award of \$2,000,000 General Improvement Bonds, Series 1970, dated December 1, 1970, has been recorded in the Minutes of the County Council of said County.

I further certify that attached hereto is a true copy of the bid for said bonds submitted by First National Bank of Memphis, Memphis, Tennessee, and American National Bank and Trust Company, Chattanooga, Tennessee.

WITNESS my official signature and the official seal of said County this  $\mathcal{P} \mathcal{L}$  day of January, 1971.

County Judge

Attest:

County Court Clerk

The state of the state of the state of the state of the state of the state of the state of the state of the state of the state of the state of the state of the state of the state of the state of the state of the state of the state of the state of the state of the state of the state of the state of the state of the state of the state of the state of the state of the state of the state of the state of the state of the state of the state of the state of the state of the state of the state of the state of the state of the state of the state of the state of the state of the state of the state of the state of the state of the state of the state of the state of the state of the state of the state of the state of the state of the state of the state of the state of the state of the state of the state of the state of the state of the state of the state of the state of the state of the state of the state of the state of the state of the state of the state of the state of the state of the state of the state of the state of the state of the state of the state of the state of the state of the state of the state of the state of the state of the state of the state of the state of the state of the state of the state of the state of the state of the state of the state of the state of the state of the state of the state of the state of the state of the state of the state of the state of the state of the state of the state of the state of the state of the state of the state of the state of the state of the state of the state of the state of the state of the state of the state of the state of the state of the state of the state of the state of the state of the state of the state of the state of the state of the state of the state of the state of the state of the state of the state of the state of the state of the state of the state of the state of the state of the state of the state of the state of the state of the state of the state of the state of the state of the state of the state of the state of the state of the state of the s

STATE OF TENNESSEE
COUNTY OF HAMILTON

I, David M. Ramsey, hereby certify that I am the duly qualified and acting County Court Clerk of Hamilton County, Tennessee, and as such official I further certify that attached hereto is a copy of excerpts from the Minutes of the meeting of the County Council of said County held on January 20, 1971; that I have compared said copy with the original Minute Record of said meeting in my official custody; and that said copy is a true, correct and complete transcript from said original Minute Record insofar as said original record relates to \$2,000,000 General Improvement Bonds, Series 1970 of said County, dated December 1, 1970.

WITNESS my official signature and the seal of said County this day of January, 1971.

County Court Clerk

(SEAL)

STATE OF TENNESSEE )
COUNTY OF HAMILTON )

We, the undersigned, hereby certify that we are the duly qualified acting County Judge, County Court Clerk and County Trustee, respectively, of Hamilton County, Tennessee, and as such officials we further certify that there is not now pending or threatened any litigation relative to the organization of said county, the right of any of its officials to their respective offices, or in any way relative to the issuance of \$2,000,000 General Improvement Bonds, Series 1970 of said county, dated December 1, 1970.

We further certify that the officials of said county and their respective terms of office are as follows:

<u>Office</u>	Name	End of Term
County Judge	Chester L. Frost	August 31, 1974
County Court Clerk	David M. Ramsey	August 31, 1974
County Trustee	William R.(Bill) Nobles	August 31, 1974
Councilman .	Robert E. Long	August 31, 1974
Councilman	Jack D. Mayfield	August 31, 1974
Councilman	Frank Newell	August 31, 1974
Councilman	Luke Wilson	August 31, 1974

We further certify that said county is governed by a County Council pursuant to Chapter 156 of the 1941 Private Acts of Tennessee, as amended.

We further certify that the regular meetings of the County Council of said county are held on the first and third Wednesdays of each month.

We further certify that the assessed value of all taxable property in said county as last officially completed and determined being for the year 1970 amounts to the sum of \$511,219,329.

We further certify that the total indebtedness of said county for all purposes, including school debt and other indebtedness, amounts to the sum of \$29,761,000.

We further certify that there is no city or town or special school district within said county which operates its schools independently in the county with the exception of the following: Chattanooga.

WITNESS our official signatures and the seal of said county this 200 day of January, 1971.

aved de Many

County Court Clerk

County Trustee

(SEAL)

M

# JANUARY TERM 1971

extends Southwestwardly along the West line of the East 1/2 of Section 19 for 2075', thence Southeastwardly for 1608', thence Northeastwardly for 882', thence Northwestwardly for 1446' to a point in the dividing line of Sections 18 & 19, thence Westwardly along said dividing line for 523', thence Northeastwardly for 330', thence Northwestwardly for 30', thence Northeastwardly 185', thence Southwestwardly 390", thence Southeastwardly 325', thence Southwestwardly 130' to point of beginning. Together with a strip of land 70' wide, extending from the Northernmost line of the above described property to a point 340' from the center line of East Brainerd Road.

BE IT FURTHER RESOLVED, That this Resolution take effect from and after its passage, the public welfare requiring it.

/s/ Bob Long
MEMBER OF THE COUNTY COUNCIL

ON MOTION of Councilman Long, seconded by Councilman Mayfield, the foregoing Resolution was unanimously Adopted by Acclamation. Total present-5. Absent-0.

ON MOTION of Councilman Mayfield, seconded by Councilman Wilson, that the certification with respect to the sale and award of the \$2,000,000.00 General Improvement Bonds, Series 1970, be made a part of the Minutes of this Council. (For Photostat of Certification see Pages 105-A through 105-L) The foregoing Motion was unanimously Adopted on a Roll Call vote, with the following members of the County Council being present and voting "Aye": Councilman Long, Councilman Mayfield, Councilman Newell, Councilman Wilson and Judge Frost. Total present-5. Absent-0.

RESOLUTION-TITLE-A RESOLUTION AUTHORIZING THE COUNTY JUDGE OF HAMILTON COUNTY TO MAKE APPLICATION FOR FUNDS FOR PLANNING AND THE CONSTRUCTION OF A COUNTY JAIL TO THE TENNESSEE LAW ENFORCEMENT PLANNING COMMISSION, AND THE LAW ENFORCEMENT ASSISTANCE ADMINISTRATION, UNDER THE OMNIBUS CRIME CONTROL AND SAFE STREETS ACT OF 1968; AS AMENDED

BE IT RESOLVED, BY THE COUNTY COUNCIL OF HAMILTON COUNTY, TENNESSEE, IN SESSION ASSEMBLED:-

BE IT RESOLVED BY THE COUNTY COUNCIL OF HAMILTON COUNTY, TENNESSEE, that the County Judge be and is hereby authorized to make application for funds for planning and the construction of a County Jail to the Tennessee Law Enforcement Planning Commission and the Law Enforcement Assistance Administration pursuant to the provision of the Omnibus Crime Control and Safe Streets Act of 1968, as amended.

BE IT FURTHER RESOLVED, that this resolution take effect from and after its passage, the public welfare requiring it.

/s/ Luke Wilson
MEMBER OF THE COUNTY COUNCIL

ON MOTION of Councilman Wilson, seconded by Councilman Mayfield, the foregoing Resolution was unanimously Adopted on a Roll Call vote, with the following members of the Council being present and voting "Aye": Councilman Long, Councilman Mayfield Councilman Newell, Councilman Wilson and Judge Frost. Total present-5. Absent-0.

RESOLUTION-TITLE-RESOLUTION AUTHORIZING THE COUNTY JUDGE TO CONTRACT WITH THE CITY OF CHATTANOOGA FOR THE JOINT OPERATION OF A SANITARY LANDFILL, ON, A TEMPORARY BASIS.

BE IT RESOLVED, BY THE COUNTY COUNCIL OF HAMILTON COUNTY, TENNESSEE, IN SESSION ASSEMBLED:-

WHEREAS, The City of Chattanooga is presently operating a Sanitary Landfill in Hamilton County; and

WHEREAS, It is the desire of the County Council to serve the citizens of Hamilton County by providing a Sanitary Landfill; and

WHEREAS, Hamilton County owns suitable landfill property adjacent to the City of Chattanooga; and

WHEREAS, It would appear to be more economical to operate a joint fill at this time; and

WHEREAS, The City of Chattanooga through its Commissioner of Public Works has indicated a desire to cooperate with Hamilton County in this project; and

WHEREAS, A temporary arrangement needs to be made in anticipation of Federal funds for the operation of a consolidated landfill in the near future.

NOW, THEREFORE, BE IT RESOLVED, BY THE COUNTY COUNCIL OF HAMILTON COUNTY,

TENNESSEE, IN SESSION ASSEMBLED: That the County Judge be authorized to negotiate a

contract with the City of Chattanooga for the joint operation of a Sanitary Landfill on

a temporary basis under the following provisions:

- 1. The City will operate and dispose of all of the agreed waste material from within Hamilton County at the City and County Landfill in Summit. The County will record the amount of garbage entering the landfill from all sources outside the City of Chattanooga that are not otherwise under contract with the City of Chattanooga.
- 2. The County will charge a rate per compacted cubic yard as negotiated with the City of Chattanooga.
- 3. The County will remit the total amount charged by the County, to the City of Chattanooga.
- 4. The County and the City will jointly set reasonable rules and regulations as regards materials to be received and hours of operation.
- 5. Any contract so entered into may be cancelled by either party upon thirty days written notice.

BE IT FURTHER RESOLVED, That this Resolution take effect from and after its passage, the public welfare requiring it.

/s/ Frank Newell
MEMBER OF THE COUNTY COUNCIL

ON MOTION of Councilman Newell, seconded by Councilman Wilson, the foregoing Resolution was unanimously Adopted on a Roll Call vote, with the following members of the County Council being present and voting "Aye": Councilman Long, Councilman Mayfield, Councilman Newell, Councilman Wilson and Judge Frost. Total present-5.

Absent-0.

## OFFICE OF CRIMINAL COURT CLERK HAMILTON COUNTY CLYDE M. SANDERS, CLERK January 6, 1971

TO: HONORABLE CHESTER L. FROST, COUNTY JUDGE, HAMILTON COUNTY, TENNESSEE

REPORT OF CLERK'S FEES COLLECTED AND DISBURSED BY THE OFFICE OF THE CRIMINAL COURT CLERK AND OFFICE OF CLERK OF THE COURT OF GENERAL SESSIONS, CRIMINAL DIVISION:

FROM: December 1, 1970 THRU: December 3h, 1970

Reference is made to the cash receipts in the records of both offices, which show in detail each item of collection and the same are hereby made a part of this report.

RECEIPTS:	CRIMINAL COURT	SESSIONS COURT
Balance of Fees on hand as of Dec. 1, 1970	\$ 4,386.21	<pre>\$ None</pre>
Receipts for Dec. 1970	6,719.13	4,535.45
Excess Fees from Court of General Sessions	918.92	
TOTALS:	\$ 12,024.26	\$ 4,535.45
DISBURSEMENTS: Salaries:		
Clyde M. Sanders, Clerk	<b>\$</b> 1,375.00	
Leon Haley, Jr.	875.00	
Edna M. Camp	675.00	
Benton H. Pitts	550.00	
Sara M. Caperton	<u>550.00</u>	
Charles E. Crowe	<u>550.00</u>	
James P. Turner	575 <b>.</b> 00	
B. Gary Harris	<u>550.00</u>	
Walter A. Goldson	550.00	
Gifford L. Fuller	500.00	
Chas. H. Sutherland		725.00
Chas. H. McArthur		625.00
Floyd Wiggins		550 <b>,</b> 00
Daniel Seebeck		550.00
William L. Knowlen		550.00
Thomas Hopkins		500,00
Other:		
Railway Express Agency	23.40	XXXXX
Am. Natl. Bank & Trust Co.		
Printing Check Book	8.97	
TOTALS:	6,782.37	\$ 3,500.00
BALANCE OF FEES		\$ 1,035.45

COUNTY OF HAMILTON)

I, Clyde M. Sanders, Clerk of the Criminal Court and Clerk of the Criminal Division, Court of General Sessions, of said State and County, do hereby certify the foregoing to be a true and correct report of the Clerk's Fees collected and disbursed by me as such Clerk for period from December 1, 1970 thru December 31, 1970. GRIMENAL COURT CLERKS

Sworn and subscribed to before me

_Notary Public

- (T

this 6th day of January 1971

My commission expires: 75

# OFFICE OF RUGISTER HAMILTON COUNTY, TRANSSAE FEE REPORT FOR DECEMBER 1970

Balance on hand December 1st

9 11,918.91

Fees collected for December: Recording fees State foos

310,4.2.00 646.50

Total Collected

11,082.50

TOTAL RECEIPTS

\$ 23,007.41

Disbursemente: R. H. Tharman Fetty Thispen Sarah DeFrioce Sand Perriche Evelyn Stoner Petty Priedericheen Carm Parross Cail Stiler Dorothy Eneman

9 840.00 709.00 650.00

·* 0 5 6

Postmaster - Postage

Section Carees as a second

The state of the

\$17,4h2.59

report for the month of December 1970.

200

# W. R. (BILL) NOBLES, TRUSTEE HAMILTON COUNTY, TENNESSEE ROOM 110 COURT HOUSE

CHATTANOOGA, TENNESSEE 37402

__196<u>70</u> REPORT FOR MONTH OF_ December

TRUSTEE'S OFFICE

DEPARTMENT TROSTED 6 OFF TON		
OPENING BALANCE	56,022	17
TAX-LEVY 2% Commission	94,307	12
DO 1% Commission	14,571	58
DO		
DO		1
DO ·		
DO		
DO		
DO .		
GENERAL RECEIPTS DETAIL ON BACK		
TOTAL — CREDITS	164,900	87
WARRANTS PAID — DETAIL ON BACK —	112,311	8L‡
2% COMMISSION ON TAX COLLECTIONS		
1% COMMISSION ON GENERAL RECEIPTS		
MISC. — DEBITS —		
TOTAL DEBITS	112,311	8l _i .
NET CLOSING BALANCE	52,589	03
Trustee's Investment Fund	150,000	00

I hereby certify that the foregoing is a true report for t	he above stated Department for the Month of
Degentie , 1980	
Sworn to before me.	W.R. Molly
This Diggs of January, 1981	W. R. Nobles, Trustee, Hamilton County, Tennesse
TON CO Notary Public Suries luly	9. 1973

RECEIPTS DETAIL			
W. R. Nobles	1,575	00	
Katherine Holland	870	00	
. Mary Eldridge	675	00	
Dorothy Smith	575	00	
DISBURSEMENTS DETAIL			
Tot Murphy	575	00	
Helen DeVore	525	00	
Marth Donahue	575	00	
Elnora Anderson	425		
Martha Gardenhire	400		
Pam Robertson	400	00	
Mary Sue Reed	4.00	00	
Certificate of Deposit #31748	100,000	00	
Burroughs Corp.	5 <b>,</b> 316	84	
	112,311	84	

DAVID TOM WALKER, JUDGE

# Circuit Court of Hamilton County

CHATTANOOGA, TENNESSEE 37402

. LUCILE HIXSON, CLERK

TO THE HONORABLE CHESTER FROST, JUDGE HAMILTON COUNTY, TENNESSEE

	<u></u>
Receipts for December, 1970	\$16,949 <b>.</b> 916 7 <b>,2</b> 32 <b>.</b> 02
Balance Forwarded	7,832.02
DIG DITD GEMENING .	24,181.96
DISBURSEMENTS:	11 00
T. H. Payne Co.	11.00
Chattanooga Rubber Stamps Co.	2.90
Xerox Corp.	500.00
I.B.MMaintenance	438.90
R.E.A. Express	9.98
Lucile Hixson - Travel Expense	32.00
Xerox Corp.	106.50
R. E. A. Express	7.90
Jo Ann Abercrombie	575.00
Judith Brown	500.00 500.00
Anna Crawford	1.50.00
Carolyn Crowe	450.00
Hannah Hale	525.00
Phoebe Hamilton	575.00 575.00
Bettye Held	5/5.00
Lucile Hixson	1,375.00
Judith Howard	725.00
Mary Howard	500.00
Gertrude Hunnicutt	725.00
Vera Hutson	575.00
Judith Jackson	450.00
Margie McGuffee	675.00
Winona Morgan	150.00
Virginia Moses	450.00
Pamela Ringley	475.00
Anne Rose	675.00
Linda Sanders	450.00
Donald Sneed	250.00
Joan Talley	450.00
Karen Teague	450.00
Paula Thompson	500.00
Lois Whaley	525.00
Louise Worley	500.00
Amy dang c	14,709.18
BXCESS	9,472.78
I. LUCILE HIXSON Clerk of the Ci	rcuit Court and General Sessions
To LUCILE HIXSON Clerk of the for	egoing is a true and correct copy
of the receipts and disbursements	of Circuit Court and Excess Fees
from General Sessions Court.	
	Benile Duyson Clerk
to a	LUCILA HIXSON, CLERK
Sworn to and subscribed before me	
this day of January, 19	71

day of January, 1971

D.C. Um Asse

CONTRACTOR OF STATE OF STATE OF STATE OF STATE OF STATE OF STATE OF STATE OF STATE OF STATE OF STATE OF STATE OF STATE OF STATE OF STATE OF STATE OF STATE OF STATE OF STATE OF STATE OF STATE OF STATE OF STATE OF STATE OF STATE OF STATE OF STATE OF STATE OF STATE OF STATE OF STATE OF STATE OF STATE OF STATE OF STATE OF STATE OF STATE OF STATE OF STATE OF STATE OF STATE OF STATE OF STATE OF STATE OF STATE OF STATE OF STATE OF STATE OF STATE OF STATE OF STATE OF STATE OF STATE OF STATE OF STATE OF STATE OF STATE OF STATE OF STATE OF STATE OF STATE OF STATE OF STATE OF STATE OF STATE OF STATE OF STATE OF STATE OF STATE OF STATE OF STATE OF STATE OF STATE OF STATE OF STATE OF STATE OF STATE OF STATE OF STATE OF STATE OF STATE OF STATE OF STATE OF STATE OF STATE OF STATE OF STATE OF STATE OF STATE OF STATE OF STATE OF STATE OF STATE OF STATE OF STATE OF STATE OF STATE OF STATE OF STATE OF STATE OF STATE OF STATE OF STATE OF STATE OF STATE OF STATE OF STATE OF STATE OF STATE OF STATE OF STATE OF STATE OF STATE OF STATE OF STATE OF STATE OF STATE OF STATE OF STATE OF STATE OF STATE OF STATE OF STATE OF STATE OF STATE OF STATE OF STATE OF STATE OF STATE OF STATE OF STATE OF STATE OF STATE OF STATE OF STATE OF STATE OF STATE OF STATE OF STATE OF STATE OF STATE OF STATE OF STATE OF STATE OF STATE OF STATE OF STATE OF STATE OF STATE OF STATE OF STATE OF STATE OF STATE OF STATE OF STATE OF STATE OF STATE OF STATE OF STATE OF STATE OF STATE OF STATE OF STATE OF STATE OF STATE OF STATE OF STATE OF STATE OF STATE OF STATE OF STATE OF STATE OF STATE OF STATE OF STATE OF STATE OF STATE OF STATE OF STATE OF STATE OF STATE OF STATE OF STATE OF STATE OF STATE OF STATE OF STATE OF STATE OF STATE OF STATE OF STATE OF STATE OF STATE OF STATE OF STATE OF STATE OF STATE OF STATE OF STATE OF STATE OF STATE OF STATE OF STATE OF STATE OF STATE OF STATE OF STATE OF STATE OF STATE OF STATE OF STATE OF STATE OF STATE OF STATE OF STATE OF STATE OF STATE OF STATE OF STATE OF STATE OF STATE OF STATE OF STATE OF STATE OF STATE OF STATE OF STATE O	
	• 4.5
REPORT OF DAVID M. RAMSEY, COUNTY COU	IRT CLERK
FOR THE MONTH OF DECEMBER, 1970	
FEES, COMMISSIONS AND DISBURSEMENTS	
TEES, COMMISSIONS AND DISSONDERMINIS	_
David M. Ramsey	
Estil Varner Joseph Tocco	840.00 740.00
Joseph Tocco Mary Ella Foster	575.00
Donald Hixson	640.00
Everett Schaerer	640.00
Edna Wiseman	550.00
Frances Marlowe Theresa Stanley	550.00 550.00
Minnie H. Wade	525.00
Kittie B.Wallace	
Carolyn Williams	550.00
Ruth E.Schmid	
Barbara Adams Rubye Henley	525.00 525.00
Ray Fisher	525.00
Walter Newman	525.00
T. Gordon Baker	640.00
Carolyn Baggett	525.00
Dorothy Bowling Lilyan M.Lucas	525.00 550.00
Betty Sutherland	525.00
Gwendolyn Fletcher	475.00
TOTAL REGULARS \$	13,925.00
OTHER DISBURSEMENTS:	
Postage \$ 18.00	
Auto Expense 250.00	
Ass.of Clerks dues 20.00	
TOTAL OTHER \$	288.00
TOTAL DISBURSEMENTS\$	14.213.00
	14,213.00
Fees and Commissions for December, 1970	15,635,09
Fees Previously Reported	3,292.38
TOTAL \$	18,927.47
	20,52,01,
LESS DISBURSEMENTS-	14,213.00
TOTAL EXCESS FEES \$	1 714 47
3	4,714.47
mhia ia ta anntifu that this is a tour and	
This is to certify that this is a true and	
correct report of the receipts and disburse-	

RAMSEY-COUNTY COURT CLERK

RESOLUTION-TITLE-SETTING THE TERMS OF SERVICE FOR MEMBERS OF THE HAMILTON COUNTY BEER BOARD AND PROVIDING FOR THE APPOINTMENT OF ITS CHAIRMAN.

BE IT RESOLVED, BY THE COUNTY COUNCIL OF HAMILTON COUNTY, TENNESSEE, IN SESSION ASSEMBLED:-

That the terms of service for members of the Hamilton County Beer Board be set as follows:

Two to serve for three years; two to serve for two years; and one to serve for one year.

BE IT FURTHER RESOLVED, that Ray Evatt and Bryan Lane shall serve for three years; that Herbert Robbs, Jr. and Leland Gann shall serve for two years; and Spencer Flinn shall serve for one year.

BE IT FURTHER RESOLVED that the members shall, by majority vote of the full membership, appoint one of its members as Chairman at its first regular meeting in February of each year, commencing with February of 1971.

BE IT FURTHER RESOLVED that said members shall serve for the periods hereinbefore set forth subject to the will of the Hamilton County Council.

BE IT FURTHER RESOLVED that this Resolution take effect from and after its passage, the public welfare requiring it.

/s/ Bob Long
MEMBER OF THE COUNTY COUNCIL

ON MOTION of Councilman Long, seconded by Councilman Wilson, the foregoing Resolution was unanimously Adopted by Acclamation. Total present-5. Absent-0.

ON MOTION of Councilman Mayfield, seconded by Councilman Wilson, that the Reports of the various County Officials and County Institutions be Accepted, treat same as read, approved, made a matter of record and filed. The foregoing Motion was unanimously Adopted by Acclamation. Total present-5. Absent-0. (PHOTOSTATS ON PAGES 107A-F)

ON MOTION of Councilman Mayfield, seconded by Judge Frost, the meeting was adjourned.

CHAIRMAN

STATE OF TENNESSEE )

WEDNESDAY, FEBRUARY 3, 1971

COUNTY OF HAMILTON )

BE IT REMEMBERED, That on this the 3rd day of February, 1971, a Regular Meeting of the County Council was begun and held at the Courthouse, in the City of Chattanooga, when the following proceedings were had, to-wit:-

Present and presiding, the Honorable Chester L. Frost, Chairman.

The County Court Clerk called the Roll of the County Council, and the following, constituting a Quorum, answered to their names: Councilman Long, Councilman Mayfield, Councilman Newell, Councilman Wilson and Judge Frost. Total present-5. Absent-0.

The invocation was given by Reverend Charles Wesley, Pastor of the Sale Creek

Presbyterian Church, who was County Chaplain for the day.

ON MOTION of Councilman Mayfield, seconded by Councilman Wilson, to dispense with the reading of the minutes of the previous meeting, treat same as read, approved, made a matter of record and filed. The foregoing Motion was unanimously Adopted by Acceleration. Total present-5. Absent-0.

RESOLUTION-TITLE-REZONING FROM RURAL RESIDENTIAL AND AGRICULTURAL DISTRICTS TO LOCAL BUSINESS DIS-TRICT A TRACT OF LAND BEING A PART OF LOT 1 AND LOT 2 OF THE JOHN RAWLSTON ESTATE. THIS TRACT IS LOCATED AT THE SOUTHWEST INTERSECTION OF THRASHER PIKE AND MIDDLE VALLEY PIKE, FRONTS 571' ON THE SOUTH LINE OF THRASHER PIKE, FRONTS 728 ON THE WEST LINE OF MIDDLE VALLEY PIKE AND EXTENDS NORTHWESTWARDLY, BEING 72' NORTH OF AND PARALLEL WITH THE NORTH LOT LINES OF VALLEY ESTATES SUBDIVISION FOR SOME 750'; THENCE NORTHEASTWARDLY AT A RIGHT ANGLE FOR 428', THENCE SOUTHEASTWARDLY ALONG THE SOUTH LINE OF THE HIRAM PENNY PROPERTY FOR 200', THENCE NORTHEASTWARDLY ALONG THE EASTERN LINE OF THE PENNY PROPERTY FOR 300' TO THE SOUTH LINE OF THRASHER PIKE, THE POINT OF BEGINNING.

BE IT RESOLVED, BY THE COUNTY COUNCIL OF HAMILTON COUNTY, TENNESSEE, IN SESSION ASSEMBLED:-

WHEREAS, Mrs. L. W. Rhodes, Sr., petitioned The Chattanooga-Hamilton County
Regional Planning Commission to rezone a tract of land on Middle Valley Pike at Thrasher
Pike, and said Planning Commission after hearing recommended that said petition be
approved; and

WHEREAS, Mr. Rhodes requested that the County Council consider said petition and notice has been published in a newspaper in general circulation in Hamilton County that the County Council would hold a public hearing on February 3, 1971, concerning the passage of this Resolution, as required by law, and such hearing having been held.

NOW, THEREFORE, BE IT RESOLVED, BY THE COUNTY COUNCIL OF HAMILTON COUNTY,

TENNESSEE, IN SESSION ASSEMBLED: That the Zoning Resolution of Hamilton County be amended to rezone from Rural Residential and Agricultural Districts to Local Business District a tract of land being a part of Lot 1 and Lot 2 of the John Rawlston Estate. This tract

is located at the Southwest intersection of Thrasher Pike and Middle Valley Pike, fronts 571' on the South line of Thrasher Pike, fronts 728' on the West line of Middle Valley Pike and extends Northwestwardly, being 72' North of and parallel with the North lot lines of Valley Estates Subdivision for some 750'; thence Northeastwardly at a right angle for 428', thence Southeastwardly along the South line of the Hiram Penny Property for 200', thence Northeastwardly along the Eastern line of the Penny Property for 300' to the South line of Thrasher Pike, the point of beginning.

BE IT FURTHER RESOLVED, That this Resolution take effect from and after its passage, the public welfare requiring it.

/s/ Luke Wilson
MEMBER OF THE COUNTY COUNCIL

ON MOTION of Councilman Wilson, seconded by Councilman Mayfield, the foregoing Resolution was unanimously Adopted by Acclamation. Total present-5. Absent-0.

RESOLUTION-TITLE-REZONING FROM AGRICULTURAL DISTRICT TO RURAL RESIDENTIAL DISTRICT THE FOLLOWING TRACTS OF LAND BEING A PART OF THE FORMER SAME KEESE TRACT AND LOCATED AT THE INTERSECTION OF DALLAS HOLLOW ROAD AND SMITH MORGAN ROAD.

- THIS TRACT BEGINS AT A POINT IN THE EAST LINE OF DALLAS HOLLOW ROAD SOME 500' NORTH OF THE NORTH LINE OF SMITH MORGAN ROAD, FRONTS 240' ON THE E. LINE OF DALLAS HOLLOW ROAD AND EXTENDS EASTWARDLY 150', THENCE SOUTHWARDLY 156' THENCE NORTHWESTWARDLY 190' TO THE EAST LINE OF DALLAS HOLLOW ROAD, FRONTS 150' ON THE EAST LINE OF DALLAS HOLLOW ROAD TO THE NORTH LINE OF SMITH MORGAN ROAD, FRONTS 920' ON THE NORTH LINE OF SMITH MORGAN ROAD AND EXTENDS EASTWARDLY SOME 670', THENCE NORTHWARDLY 700', THENCE WESTWARDLY SOME 1480' TO DALLAS HOLLOW ROAD, THE POINT OF BEGINNING. THIS TRACT FRONTS SOME 694' ON THE EAST LINE OF DALLAS HOLLOW ROAD AND EXTENDS SOUTHEASTWARDLY 231.4', THENCE NORTHEASTWARDLY SOME 540', THENCE EASTWARDLY 694.5' TO THE SOUTH LINE OF SMITH MORGAN ROAD, FRONTS SOME 920' ON THE SOUTH LINE OF SMITH MORGAN ROAD TO DALLAS HOLLOW ROAD, THE POINT OF BEGINNING.
- 3. THIS TRACT BEGINS SOME 794' SOUTH OF THE SOUTH LINE OF SMITH MORGAN ROAD, FRONTS SOME 530' ON THE EAST LINE OF DALLAS HOLLOW ROAD AND EXTENDS EASTWARDLY 363', THENCE NORTHEASTWARDLY 450', THENCE NORTHWEST-WARDLY 251.7' TO THE EAST LINE OF DALLAS HOLLOW ROAD, THE POINT OF BEGINNING.

BE IT RESOLVED, BY THE COUNTY COUNCIL OF HAMILTON COUNTY, TENNESSEE IN SESSION ASSEMBLED:-

WHEREAS, Mr. Raymond K. Whalen, Jr. and Dr. L. Samuel Gill, petitioned The Chattanooga-Hamilton County Regional Planning Commission to rezone three tracts of land located on Dallas Hollow Road and Smith Morgan Road, and said Planning Commission after hearing recommended that said petition be approved; and

WHEREAS, Mr. Whalen and Dr. Gill requested that the County Council consider said petition and notice has been published in a newspaper in general circulation in Hamilton County that the County Council would hold a public hearing on February 3, 1971, concerning the passage of this Resolution, as required by law, and such hearing having been held.

NOW, THEREFORE, BE IT RESOLVED, BY THE COUNTY COUNCIL OF HAMILTON COUNTY, TENNESSEE, IN SESSION ASSEMBLED: That the Zoning Resolution of Hamilton County be

amended to rezone from Agricultural District to Rural Residential District the following tracts of land being a part of the former Sam E. Keese Tract and located at the intersection of Dallas Hollow and Smith Morgan Roads.

- 1. This tract begins at a point in the East line of Dallas Hollow Road some 500'
  North of the North line of Smith Morgan Road, fronts 240' on the East line of Dallas
  Hollow Road and extends Eastwardly 150', thence Southwardly 156', thence Northwestwardly
  190' to the East line of Dallas Hollow Road, fronts 150' on the East line of Dallas
  Hollow Road to the North line of Smith Morgan Road, fronts 920' on the North line of
  Smith Morgan Road and extends Eastwardly some 670', thence Northwardly 700', thence Westwardly some 1480' to Dallas Hollow Road, the point of beginning.
- 2. This tract fronts some 694' on the East line of Dallas Hollow Road, and extends Southeastwardly 231.4', thence Northeastwardly some 540', thence Eastwardly 694.5 to the South line of Smith Morgan Road, fronts some 920' on the South line of Smith Morgan Road to Dallas Hollow Road, the point of beginning.
- 3. This tract begins some 794' South of the South line of Smith Morgan Road, fronts some 530' on the East line of Dallas Hollow Road and extends Eastwardly 363', thence Northeastwardly 450', thence Northwestwardly 251.7' to the East line of Dallas Hollow Road, the point of beginning.

BE IT FURTHER RESOLVED, That this Resolution take effect from and after its passage, the public welfare requiring it.

/s/ Luke Wilson
MEMBER OF THE COUNTY COUNCIL

ON MOTION of Councilman Wilson, seconded by Councilman Mayfield, the foregoing Resolution was unanimously Adopted by Acclamation. Total present-5. Absent-0.

RESOLUTION-TITLE-ACCEPTING BID OF FORREST CATE FORD, INC. FOR ONE NEW 1971 POLICE CAR FOR THE SHERIFF'S DEPARTMENT IN THE AMOUNT OF \$3,170.34.

BE IT RESOLVED, BY THE COUNTY COUNCIL OF HAMILTON COUNTY, TENNESSEE, IN SESSION ASSEMBLED:-

WHEREAS, in response to public advertisement bids were received for the purchase of one new police car and,

WHEREAS, the bid of Forrest Cate Ford, Inc. was considered the lowest and best bid received.

NOW THEREFORE BE IT RESOLVED BY THE COUNTY COUNCIL OF HAMILTON COUNTY, TENNESSEE IN SESSION ASSEMBLED: That the Purchasing Agent is hereby authorized to accept the bid of Forrest Cate Ford, Inc. for one new 1971 model Police Car in the amount of \$3,170.34.

Same to be paid out of the County General Fund.

BE IT FURTHER RESOLVED: That this resolution take effect from and after its passage, the public welfare requiring it.

/s/ Luke Wilson
MEMBER OF THE COUNTY COUNCIL

# $\underline{F} \ \underline{E} \ \underline{B} \ \underline{R} \ \underline{U} \ \underline{A} \ \underline{R} \ \underline{Y} \qquad \underline{T} \ \underline{E} \ \underline{R} \ \underline{M} \qquad \underline{1} \ \underline{9} \ \underline{7} \ \underline{1}$

ON MOTION of Councilman Wilson, seconded by Councilman Mayfield, the foregoing Resolution was unanimously Adopted on a Roll Call vote, with the following members of the County Council being present and voting "Aye": Councilman Long, Councilman Mayfield, Councilman Newell, Councilman Wilson and Judge Frost. Total present-5. Absent-0.

RESOLUTION-TITLE-ACCEPTING BID OF RCA FOR 19
TWO-WAY RADIO UNITS FOR THE HAMILTON COUNTY
SHERIFF'S DEPARTMENT IN THE AMOUNT OF \$10,560.20.

BE IT RESOLVED, BY THE COUNTY COUNCIL OF HAMILTON COUNTY, TENNESSEE, IN SESSION ASSEMBLED:-

WHEREAS, in response to public advertisement bids were received for the purchase of 19 Two-Way Radio Units and,

WHEREAS, the bid of RCA was considered the lowest and best bid received.

NOW THEREFORE BE IT RESOLVED BY THE COUNTY COUNCIL OF HAMILTON COUNTY, TENNESSEE IN SESSION ASSEMBLED: That the Purchasing Agent is hereby authorized to accept the bid of RCA for 19 Two-Way Radio Units in the amount of \$10,560.20.

Same to be paid out of the County General Fund.

BE IT FURTHER RESOLVED: That this resolution take effect from and after its passage, the public welfare requiring it.

_____/s/ Luke Wilson
MEMBER OF THE COUNTY COUNCIL

ON MOTION of Councilman Wilson seconded by Councilman Long, the foregoing Resolution was unanimously Adopted on a Roll Call vote, with the following members of the County Council being present and voting "Aye": Councilman Long, Councilman Mayfield, Councilman Newell, Councilman Wilson and Judge Frost. Total present-5. Absent-0.

RESOLUTION-TITLE-ACCEPTING BID OF FORREST CATE FORD, INC. FOR ONE NEW 1971 MODEL FORD F-100 FLARESIDE PICK-UP TRUCK FOR THE HAMILTON COUNTY PARK DEPARTMENT IN THE AMOUNT OF \$2,449.85.

BE IT RESOLVED, BY THE COUNTY COUNCIL OF HAMILTON COUNTY, TENNESSEE, IN SESSION ASSEMBLED:-

WHEREAS, in response to public advertisement bids were received for the purchase of one new pick-up truck and,

WHEREAS, the bid of Forrest Cate Ford, Inc. was considered the lowest and best bid received.

NOW, THEREFORE BE IT RESOLVED BY THE COUNTY COUNCIL OF HAMILTON COUNTY,
TENNESSEE IN SESSION ASSEMBLED: That the Purchasing Agent is hereby authorized to accept
the bid of Forrest Cate Ford, Inc. for one new 1971 Model Pick-up Truck in the amount of
\$2449.85.

Same to be paid out of County General Fund.

BE IT FURTHER RESOLVED: That this resolution take effect from and after its passage, the public welfare requiring it.

/s/ Luke Wilson
MEMBER OF THE COUNTY COUNCIL

ON MOTION of Councilman Wilson, seconded by Councilman Mayfield, the foregoing Resolution was unanimously Adopted on a Roll Call vote, with the following members of the County Council being present and voting "Aye": Councilman Long, Councilman Mayfield, Councilman Newell, Councilman Wilson and Judge Frost. Total present-5. Absent-0.

RESOLUTION-TITLE-TO DECLARE CLIPPER DRIVE, ST. LAWRENCE ROAD, ELBE DRIVE, NILE ROAD AND DANUBE DRIVE DISTRICT ROADS.

BE IT RESOLVED, BY THE COUNTY COUNCIL OF HAMILTON COUNTY, TENNESSEE, IN SESSION ASSEMBLED:-

THAT, Clipper Drive extending from Standifer Gap Road in an easterly direction 0.28 of a mile to Nile Road; that Nile Road extending from Clipper Road in a northerly direction 0.18 of a mile to Elbe Drive; that Elbe Drive extending from Nile Road in a westerly direction 0.12 of a mile to St. Lawrence Road; that St. Lawrence Road extending from Elbe Drive in a southerly direction 0.18 of a mile to Clipper Drive; and that Danube Drive extending from Nile Road in a westerly direction 0.12 of a mile to St. Lawrence Road, be declared district roads 2nd Class.

The above named roads are in the 2nd Civil District, in Yorktown Woods Sub-division, have a 50' R/W, a 4" stone base, a 2" plant mix pavement with asphalt curbs and were built by Thomas Brothers & Road Builders Inc. for the developer: Orlin Edwards.

BE IT FURTHER RESOLVED, That this Resolution take effect from and after its passage, the public welfare requiring it.

/s/ Luke Wilson
MEMBER OF THE COUNTY COUNCIL

ON MOTION of Councilman Wilson, seconded by Councilman Mayfield, the foregoing :: Resolution was unanimously Adopted by Acclamation. Total present-5. Absent-0.

RESOLUTION-TITLE-CHANGING THE NAME OF CANYON ROAD AND/OR OLD CANYON ROAD AND/OR THRASHER CANYON ROAD TO CASH CANYON ROAD.

WHEREAS, all'property owners living on or served by Canyon Road and/or Old Canyon Road and/or Thrasher Canyon Road having petitioned the Hamilton County Council to change the name thereof to Cash Canyon Road; and

WHEREAS, the United States Postal Service, as evidenced by its letter tated January 25, 1971, has no objection

NOW THEREFORE BE IT RESOLVED BY THE COUNTY COUNCIL OF HAMILTON COUNTY,

TENNESSEE, IN SESSION ASSEMBLED that the Road heretofore known as Canyon Road and/or

Old Canyon Road and/or Thrasher Canyon Road be and hereby is changed to Cash Canyon Road.

BE IT FURTHER RESOLVED that this Resolution take effect from and after its passage, the public welfare requiring it.

/s/ Bob Long
MEMBER OF THE COUNTY COUNCIL

# $\underline{F} \ \underline{E} \ \underline{B} \ \underline{R} \ \underline{U} \ \underline{A} \ \underline{R} \ \underline{Y} \qquad \underline{T} \ \underline{E} \ \underline{R} \ \underline{M} \qquad \underline{1} \ \underline{9} \ \underline{7} \ \underline{1}$

ON MOTION of Councilman Long, seconded by Councilman Mayfield, the foregoing Resolution was unanimously Adopted by Acclamation. Total present-5. Absent-0.

ON MOTION of Councilman Mayfield, seconded by Judge Frost, the Meeting was adjourned.

CHAIRMAN

STATE OF TENNESSEE ) WEDNESDAY, FEBRUARY 17, 1971 COUNTY OF HAMILTON )

BE IT REMEMBERED, That on this the 17th day of February, 1971, a Regular Meeting of the County Council was begun and held at the Courthouse, in the City of Chattanooga, when the following proceedings were had, to-wit:-

Present and presiding, the Honorable Chester L. Frost, Chairman.

The County Court Clerk called the Roll of the County Council, and the following, constituting a Quorum, answered to their names: Councilman Long, Councilman Mayfield, Councilman Newell, Councilman Wilson and Judge Frost. Total present-5.

Absent-0.

The invocation was given by Reverend Calvin Wigley, Pastor of the Fourth Avenue Church of God, who was County Chaplain for the day.

ON MOTION of Councilman Mayfield, seconded by Councilman Wilson, to dispense with the reading of the minutes of the previous meeting, treat same as read, approved, made a matter of record and filed. The foregoing Motion was unanimously Adopted by Acclamation. Total present-5. Absent-0.

RESOLUTION-TITLE-REZONING FROM AGRICULTURAL DISTRICT TO RURAL RESIDENTIAL DISTRICT A TRACT OF LAND BEING A PART OF THE SOUTHWEST QUARTER OF SECTION 4 AND THE SOUTHEAST QUARTER OF SECTION 5, TOWNSHIP 1 SOUTH, RANGE 2, WEST OF THE BASIS LINE, OCOEE DISTRICT. THIS TRACT IS LOCATED SOME 2700' NORTHWEST OF THE OOLTEWAH-RINGGOLD ROAD, FRONTS A TOTAL OF 128' ON THE EAST LINE OF STANDIFER GAP ROAD AND EXTENDS NORTHEASTWARDLY ALONG THE SOUTH LINE OF A PRIVATE RIGHT-OF-WAY FOR 675°, THENCE SOUTHEASTWARDLY FOR 800' TO A POINT, THENCE NORTHWESTWARDLY 405' TO A POINT 270' SOUTHEAST OF STANDIFER GAP ROAD, THENCE NORTHWESTWARDLY ALONG THE JAMES A. SCROGGINS PROPERTY LINE FOR 270.2 THENCE SOUTHWESTWARDLY 147' TO THE EAST LINE OF STANDIFER GAP ROAD, THENCE NORTHWESTWARDLY ALONG THE EASTERN LINE OF STANDIFER GAP ROAD FOR 100', THENCE NORTHEASTWARDLY FOR 136', THENCE NORTHWESTWARDLY FOR 103.5', THENCE SOUTHWESTWARDLY FOR 125' TO THE EAST LINE OF STANDIFER GAP ROAD, THENCE NORTHWESTWARDLY ALONG THE EAST LINE OF STANDIFER GAP ROAD FOR 28' TO THE PRIVATE RIGHT-OF-WAY, THE POINT OF BEGINNING.

BE IT RESOLVED, BY THE COUNTY COUNCIL OF HAMILTON COUNTY, TENNESSEE, IN SESSION ASSEMBLED:-

WHEREAS, Mr. Martin McNabb and Others, petitioned The Chattanooga-Hamilton
County Regional Planning Commission to rezone a tract of land located Northwest of the
Ooltewah-Ringgold Road and fronting on Standifer Gap Road, and said Planning Commission
after hearing recommended that said petition be approved; and

WHEREAS, Mr. McNabb and Others requested that the County Council consider said petition and notice has been published in a newspaper in general circulation in Hamilton County that the County Council would hold a public hearing on February 17, 1971, concerning the passage of this Resolution, as required by law, and such hearing having been

held:

NOW, THEREFORE, BE IT RESOLVED, BY THE COUNTY COUNCIL OF HAMILTON COUNTY,

TENNESSEE, IN SESSION ASSEMBLED: That the Zoning Resolution of Hamilton County be amended to rezone from Agricultural District to Rural Residential District a tract of land being a part of the Southwest Quarter of Section 4 and the Southeast quarter of Section 5, Township 1 South, Range 2, West of the Basis Line, Occee District. This tract is located some 2700' Northwest of the Ooltewah-Ringgold Road, fronts a total of 128' on the East line of Standifer Gap Road and extends Northeastwardly along the South line of a private right-of-way for 675', thence Southeastwardly for 800' to a point, thence Northwestwardly 405' to a point 270' Southeast of Standifer Gap Road, thence Northwestwardly along the James A. Scroggins Property Line for 270.2' thence Southwestwardly 147' to the East line of Standifer Gap Road, thence Northwestwardly along the Eastern line of Standifer Gap Road for 100', thence Northwestwardly for 136', thence Northwestwardly for 103.5', thence Southwestwardly for 125' to the East line of Standifer Gap Road, thence Northwestwardly along the East line of Standifer Gap Road, thence Northwestwardly along the East line of Standifer Gap Road for 28' to the private right-of-way, the point of beginning.

BE IT RESOLVED, That this Resolution take effect from and after its passage, the public welfare requiring it.

/s/ Bob Long

MEMBER OF THE COUNTY COUNCIL

ON MOTION of Councilman Long, seconded by Councilman Mayfield, the foregoing Resolution was unanimously Adopted by Acclamation. Total present-5. Absent-0.

RESOLUTION-TITLE-REZONING FROM RURAL RESIDENTIAL DISTRICT TO LOCAL BUSINESS DISTRICT A TRACT OF LAND BEING A PART OF SECTION 20, TOWNSHIP 5, RANGE 3, WEST OF THE BASIS LINE, OCOEE DISTRICT. THIS TRACT IS LOCATED SOME 2100' SOUTHWEST OF THE INTERSECTION OF SWAN ROAD AND HIGHWAY 58, FRONTS 185' ON THE SOUTH LINE OF HIGHWAY 58 AND EXTENDS SOUTHEAST-WARDLY BETWEEN PARALLEL LINES, THE NORTH LINE BEING 225', THE SOUTH LINE BEING 330'.

BE IT RESOLVED, BY THE COUNTY COUNCIL OF HAMILTON COUNTY, TENNESSEE, IN SESSION ASSEMBLED:-

WHEREAS, Milligan-Reynolds Guaranty Title Agency, Inc., by Mr. S. P. Hale, Secretary, petitioned The Chattanooga-Hamilton County Regional Planning Commission to rezone a tract of land Southwest of the intersection of Swan Road and Highway 58, and said Planning Commission after hearing recommended that said petition be approved; and

WHEREAS, Milligan-Reynolds Guaranty Title Agency, Inc. by Mr. Hale requested that the County Council consider said petition and notice has been published in a newspaper in general circulation in Hamilton County that the County Council would hold a public hearing on February 17, 1971, concerning the passage of this Resolution, as required by law, and such hearing having been held.

NOW, THEREFORE, BE IT RESOLVED, BY THE COUNTY COUNCIL OF HAMILTON COUNTY,

TENNESSEE, IN SESSION ASSEMBLED: That the Zoning Resolution of Hamilton County be amended to rezone from Rural Residential District to Local Business District a tract of land

## FEBRUARY TERM 1971

being a part of Section 20, Township 5, Range 3, West of the Basis Line, Ocoee District.

This tract is located some 2100' Southwest of the intersection of Swan Road and Highway

58, fronts 185' on the South line of Highway 58 and extends Southeastwardly between paral
lel lines, the North line being 225', the South line being 330'.

BE IT FURTHER RESOLVED, That this Resolution take effect from and after its passage, the public welfare requiring it.

/s/ Frank Newell
MEMBER OF THE COUNTY COUNCIL

ON MOTION of Councilman Newell, seconded by Councilman Wilson, the foregoing Resolution was unanimously <u>DENIED</u> by Acclamation. Total present-5. Absent-0.

RESOLUTION-TITLE-REZONING FROM AGRICULTURAL DISTRICT TO RURAL RESIDENTIAL DISTRICT A TRACT OF LAND BEING A PART OF LOT 66, CHATTANOOGA GARDEN FARMS SUBDIVISION. THIS TRACT IS LOCATED 125' WEST OF FAIROAKS AVENUE, FRONTS 300' ON THE NORTH LINE OF WEST CRABTREE ROAD AND EXTENDS NORTHEASTWARDLY BETWEEN PARALLEL LINES FOR 400'.

BE IT RESOLVED, BY THE COUNTY COUNCIL OF HAMILTON COUNTY, TENNESSEE, IN-SESSION ASSEMBLED:-

WHEREAS, Mr. Jessie Nance, Jr. petitioned The Chattanooga-Hamilton County
Regional Planning Commission to rezone a tract of land located West of Fairoaks Avenue
and North of West Crabtree Road, and said Planning Commission after hearing recommended
that said petition be approved; and

WHEREAS, Mr. Nance requested that the County Council consider said petition and notice has been published in a newspaper in general circulation in Hamilton County that the County Council would hold a public hearing on February 17, 1971, concerning the passage of this Resolution, as required by law, and such hearing having been held.

NOW, THEREFORE, BE IT RESOLVED, BY THE COUNTY COUNCIL OF HAMILTON COUNTY,

TENNESSEE, IN SESSION ASSEMBLED: That the Zoning Resolution of Hamilton County be amended to rezone from AGricultural District to Rural Residential District a tract of land being a part of Lot 66, Chattanooga Garden Farms Subdivision. This tract is located 125 West of Fairoaks Avenue, fronts 300' on the North line of West Crabtree Road and extends Northeastwardly between parallel lines for 400'.

BE IT FURTHER RESOLVED, That this Resolution take effect from and after its passage, the public welfare requiring it.

/s/ Luke Wilson .
MEMBER OF THE COUNTY COUNCIL

ON MOTION of Councilman Wilson, seconded by Councilman Mayfield, the foregoing Resolution was unanimously Adopted by Acclamation. Total present-5. Absent-0.

RESOLUTION-TITLE-ACCEPTING THE BID OF GULF OIL COMPANY FOR APPROXIMATELY 65,000 GALLONS OF PREMIUM GASOLINE, 98 @QCTANE OR BETTER, IN THE AMOUNT OF \$ .1323.

BE IT RESOLVED, BY THE COUNTY COUNCIL OF HAMILTON COUNTY, TENNESSEE, IN SESSION ASSEMBLED:-

### 1971 <u>FEBRUARY</u> <u>TERM</u>

WHEREAS, in response to public advertisement bids were received for the purchase of gasoline and,

WHEREAS, the bid of Gulf Oil Company was considered the lowest and best bid received. But the Control of the March 1988 . Contract to the second

NOW THEREFORE BE IT RESOLVED BY THE COUNTY COUNCIL OF HAMILTON COUNTY, TENNESSEE, IN SESSION ASSEMBLED: That the Purchasing Agent is hereby authorized to accept the bid of Gulf Oil Company for gasoline in the amount of \$ .1323.

Same to be paid out of County General Fund.

BE IT FURTHER RESOLVED: That this resolution take effect from and after its passage, the public welfare requiring it.

> /s/ Luke Wilson MEMBER OF THE COUNTY COUNCIL

ON MOTION of Councilman Wilson, seconded by Councilman Mayfield, the foregoing Resolution was unanimously Adopted on a Roll Call vote, with the following members of the County Council being present and voting "Aye"; Councilman Long, Councilman Mayfield, Councilman Newell, Councilman Wilson and Judge Frost. Total present-5. Absent-0.

> RESOLUTION-TITLE-TO DECLARE HIGHCREST DRIVE, HIGHCREST COURT AND WINGATE LANE DISTRICT ROADS.

BE IT RESOLVED, BY THE COUNTY COUNCIL OF HAMILTON COUNTY, TENNESSEE, IN SESSION ASSEMBLED: -

THAT, Highcrest Drive extending from the end of the present district road at a temporary turn-around at the west line of Lots 14 & 17 in a westerly direction 0.25 of a mile to Wingate Lane; that Highcrest Court extending from Highcrest Drive in a northeasterly direction 0.07 of a mile to a turn-around; and that Wingate Lane extending from Highcrest Drive in a northerly direction 0.06 of a mile to a turn-around, be declared district roads 2nd Class.

The above named roads are in the 3rd Civil District, in North Glen Estates Subdivision, a 50' R/W on Highcrest Drive and a 40' R/W on Wingate Lane and Highcrest Court, a 4" stone base, a 2" plant mix pavement with asphalt curbs and were built by Paul Wilbanks & Dave Brown for the developers: Harrel Case & Paul Walker.

BE IT FURTHER RESOLVED, That this Resolution take effect from and after its passage, the public welfare requiring it. 0.7403 343

and the second of the second of the second

/s/ Luke Wilson MEMBER OF THE COUNTY COUNCIL

Maria de la Medica de la composición de la composición de la composición de la composición de la composición de la composición de la composición de la composición de la composición de la composición de la composición de la composición de la composición de la composición de la composición de la composición de la composición de la composición de la composición de la composición de la composición de la composición de la composición de la composición de la composición de la composición de la composición de la composición de la composición de la composición de la composición de la composición de la composición de la composición de la composición de la composición de la composición de la composición de la composición de la composición de la composición de la composición de la composición de la composición de la composición de la composición de la composición de la composición de la composición de la composición de la composición de la composición de la composición de la composición de la composición de la composición de la composición de la composición de la composición de la composición de la composición de la composición de la composición de la composición de la composición de la composición de la composición de la composición de la composición de la composición de la composición de la composición de la composición de la composición de la composición de la composición de la composición de la composición de la composición de la composición de la composición de la composición de la composición de la composición de la composición de la composición de la composición de la composición de la composición de la composición de la composición de la composición de la composición della composición della composición della composición della composición della composición della composición della composición della composición della composición della composición della composición della composición della composición della composición della composición della composición della composición della composición della composición della compo

ON MOTION of Councilman Wilson, seconded by Councilman Mayfield, the foregoing Resolution was unanimously Adopted by Acclamation. Total present-5. Absent-0.

> RESOLUTION-TITLE-TO DECLARE BATTLEFIELD TRAIL A DISTRICT ROAD.

BE IT RESOLVED, BY THE COUNTY COUNCIL OF HAMILTON COUNTY, TENNESSEE, IN SESSION ASSEMBLED: -

THAT, Battlefield Trail leading from Shingle Road in a northerly and westerly direction 0.12 of a mile to a point at or near the intersection with Hardy Trail, be

declared a district road 5th Class.

This is an old chert-gravelly road located on the side of Lookout Mountain on Chattanooga #7 Quadrangle and has no definite right-of-way.

BE IT FURTHER RESOLVED, That this Resolution take effect from and after its passage, the public welfare requiring it.

/s/ Luke Wilson
MEMBER OF THE COUNTY COUNCIL

ON MOTION of Councilman Wilson, seconded by Councilman Mayfield, the foregoing Resolution was unanimously Adopted by Acclamation. Total present-5. Absent-0.

ON MOTION of Councilman Mayfield, seconded by Councilman Wilson, that the Reports of the various County Officials and County Institutions be accepted, treat same as read, approved, made a matter of record and filed. The foregoing Motion was unanimously Adopted by Acclamation. Total present-5. Absent-0. (FOR PHOTOSTATS OF REPORTS SEE PAGES 119-122.)

ON MOTION of Councilman Newell, seconded by Councilman Wilson, to employ Mr. Ernest Barker as Superintendent of the Hamilton County Park.

Councilman Mayfield nominated Mr. Jim Booker as Superintendent of the Hamilton County Park. His nomination was seconded by Councilman Long.

On Roll Call vote those voting for Mr. Booker were Councilman Long, Councilman Mayfield and Judge Frost. Those voting for Mr. Barker were Councilman Newell and Councilman Wilson. Total votes for Mr. Booker - 3. Total votes for Mr. Barker - 2.

Mr. Jim Booker was elected as the Superintendent of the Hamilton County Park to serve at the present salary designated for this particular post.

ON MOTION of Councilman Wilson, seconded by Councilman Newell, to employ Mr.

Ernest Barker as Assistant Superintendent of the White Oak Highway Department, and that

Mr. Hoyt Branham be made Shop Foreman. On Roll Call vote, voting was as follows:

Councilman Long, "Aye"; Councilman Mayfield, "Nay"; Councilman Newell, "Aye"; Councilman

Wilson, "Aye"; Judge Frost, "Nay". Total "Aye" votes-3. Total "Nay" votes-2. Mr. Ernest

Barker was named as Assistant Superintendent to the White Oak Highway Department, and Mr.

ON MOTION of Councilman Mayfield, seconded by Councilman Newell the meeting was adjourned.

CHAIRMAN

JOE N. HUNTER, JUDGE

DAVID TOM WALKER, JUDGE

# Circuit Court of Hamilton County

CHATTANOOGA, TENNESSEE 37402

LUCILE HIXSON, CLERK

TO THE HONORABLE CHESTER FROST, JUDGE HAMILTON COUNTY, TENNESSEE

Balance Forwarded 9,472.78	
25,708.62	
DISBURSEMENTS:	
Burroughs Corp. 381.00	
Seros Corp. 500.00	
Burroughs Corp. 87.07	
Xerox Corp. 27.20	
Jo Ann Abercrombie 575.00	
Jo Ann Abercrombie 575.00 Judith Brown 500.00 Anna Crawford 500.00 Carolyn Crowe 450.00	
Anna Crawford 500.00	
Carolyn Crowe 450.00	
Hannah Hale 525.00	
Phoebe Hamilton 575.00	
Bettye Held 575.00	
Lucile Hixson 1,375.00	
Judith Howard 725.00	
Mary Howard 500.00	
Gertrude Hunnicutt 725.00	
Vera Hutson 575.00	
Judith Jackson 900.00	
Margie McGuffee 675.00	
Virginia Moses 450.00	
Pamela Ringley 475.00	
Anne Rose 675.00	
Linda Sanders 900.00	
Donald Sneed 450.00	
Joan Talley 450.00	
Karen Teague 450.00	
Paula Thompson 500.00	
Lois Whaley 525.00	
Louise Worley 500.00	
15,545.27	
EXCESS	
I, LUCILE HIXSON, Clerk of the Circuit Court and General Sessions	
Court hereby certify that the foregoing is a true and correct copy	
of the receipts and disbursements of Circuit Court and Excess Fees	
from General Sessions Court.	
Juile Veynon.	
LUCILE HIXSON, CLERK	
Sworn to and subscribed before me	
this //to day of February, 1971.	

# W. R. (BILL) NOBLES, TRUSTEE

HAMILTON COUNTY, TENNESSEE

ROOM 110 COURT HOUSE CHATTANOOGA, TENNESSEE 37402

REPORT FOR MONTH OF January 196 71

DEPARTMENT Trustee's Office

OPENING BALANCE	52,589	03
TAX-LEVY 2% Commision	21,772	37
DO 1 % Commision	21,056	21
Commision Adjustment DO	600	00
DO		
DO		
DO		
DO		
ĎO		
GENERAL RECEIPTS DETAIL ON BACK		
TOTAL — CREDITS		61
WARRANTS PAID — DETAIL ON BACK —	56,922	
-2% COMMISSION ON TAX COLLECTIONS		
1% COMMISSION ON GENERAL RECEIPTS		
MISC. — DEBITS —		
TOTAL DEBITS	56,922	10
NET CLOSING BALANCE	39,095	51
Trustee's Investment Fund (Certificates of Deposit)	200,000	00
THE WE THEN THE		
British Control of the Control of the Control of the Control of the Control of the Control of the Control of the Control of the Control of the Control of the Control of the Control of the Control of the Control of the Control of the Control of the Control of the Control of the Control of the Control of the Control of the Control of the Control of the Control of the Control of the Control of the Control of the Control of the Control of the Control of the Control of the Control of the Control of the Control of the Control of the Control of the Control of the Control of the Control of the Control of the Control of the Control of the Control of the Control of the Control of the Control of the Control of the Control of the Control of the Control of the Control of the Control of the Control of the Control of the Control of the Control of the Control of the Control of the Control of the Control of the Control of the Control of the Control of the Control of the Control of the Control of the Control of the Control of the Control of the Control of the Control of the Control of the Control of the Control of the Control of the Control of the Control of the Control of the Control of the Control of the Control of the Control of the Control of the Control of the Control of the Control of the Control of the Control of the Control of the Control of the Control of the Control of the Control of the Control of the Control of the Control of the Control of the Control of the Control of the Control of the Control of the Control of the Control of the Control of the Control of the Control of the Control of the Control of the Control of the Control of the Control of the Control of the Control of the Control of the Control of the Control of the Control of the Control of the Control of the Control of the Control of the Control of the Control of the Control of the Control of the Control of the Control of the Control of the Control of the Control of the Control of the Control of the Control of the Control of the Control of the Control of th		

r the above stated Department for the Month of
W.R. Nobly
W. R. Nobles, Trustee, Hamilton County, Tennessee
- (1)

RECEIPTS DETAIL		
William R. Nobles	1,575	00
Katherine Holland	870	00
Mary Eldridge	. 675	00
Dorothy Smith	575	00
DISBURSEMENTS DETAIL		
Tot Murphy	575	00
Martha Donahue	575	00
Helen DeVore	525	00
Elnora Anderson	425	00
Martha Gardenhire	400	00
Pam Robertson	400	00
Mary Reed	300	00
Certificate Deposit # 31864	50,000	00
United Postal Service Paid by Martha Donahue	2	10
1971 Dues for Trustee's Association	25	00
Total	56,922	10

# OFFICE OF CRIMINAL COURT CLERK HAMILTON COUNTY CLYDE M. SANDERS, CLERK February 8, 1971

TO: HONORABLE CHESTER L. FROST, COUNTY JUDGE, HAMILTON COUNTY, TENNESSEE

REPORT OF CLERK'S FEES COLLECTED AND DISBURSED BY THE OFFICE OF THE CRIMINAL COURT CLERK AND OFFICE OF CLERK OF THE COURT OF GENERAL SESSIONS, CRIMINAL DIVISION:

__ THRU: January 31, 1971 FROM: January 1, 1971

Reference is made to the cash receipts in the records of both offices, which show in detail each item of collection and the same are hereby made a part of this report.

RECEIPTS:	CRIMINAL COURT	SESSIONS COURT
Balance of Fees on hand as of Jan, 1, 1971	5,241.89	<pre>\$ None</pre>
Receipts for Jan. 1971	5,386.59	4,739.23
Excess Fees from Court of General Sessions	1,035.45	
TOT ALS:	11,663.93	\$ <u>4,739.23</u>
DISBURSEMENTS: Salaries:		
Clyde M. Sanders, Clerk	<b>1,375.00</b>	
Leon Haley, Jr.	875.00_	
Edna M. Camp	675.00	
Benton H. Pitts	550.00	
Sara M. Caperton	550.00	
·Charles E. Crowe	550.00	
James P. Turner	575.00	
B. Gary Harris	550.00	
Walter A. Goldston	550.00	
Gifford L. Fuller	500.00	
Chas. H. Sutherland		725,00
Chas. H. McArthur		625.00
Floyd E. Wiggins		550.00
Daniel Seebeck		<u>550,00</u>
William L. Knowlen		<u> 550.00                                </u>
Thomas E. Hopkins		500.00
Other:		
Railway Express Agency	39.41	
Clerk's Travel Expense	<u>53.61</u>	
TOTALS:	6,843.02	\$ 3,500.00
BALANCE OF FEES	\$ 4,820.91	\$ 1,239.23

COUNTY OF HAMILTON)
I, Clyde M. Sanders, Clerk of the Criminal Court and Clerk of the Criminal Division, Court of General Sessions, of said State and County do hereby certify the foregoing to be a true and correct report for the Clerk's Fees collected and disbursed by me as such Clerk for period from January 1, 1971 through January 31, 1971.

CRIMINAL COURT CLERK

· (E)

Sworn and subscribed to before me this of the day of February, 1971

My commission expires: 7-8

Notary Public

7-8-73

# <u>M A R C H</u> <u>T E R M</u> <u>1 9 7 1</u>

STATE OF TENNESSEE )
COUNTY OF HAMILTON )

WEDNESDAY, MARCH 3, 1971.

BE IT REMEMBERED, That on this the 3rd day of March, 1971, a Regular Meeting of the County Council was begun and held at the Courthouse, in the City of Chattanooga, when the following proceedings were had, to-wit:-

Present and presiding, the Honorable Chester L. Frost, Chairman.

The County Court Clerk called the Roll of the County Council, and the following, constituting a Quorum, answered to their names: Councilman Long, Councilman Mayfield, Councilman Newell, Councilman Wilson and Judge Frost. Total present-5.

Absent-0.

The invocation was given by Reverend William M. Waddell, Trinity Lutheran Church, who was County Chaplain for the day.

ON MOTION of Councilman Mayfield, seconded by Councilman Wilson, to dispense with the reading of the minutes of the previous Meeting, treat same as read, approved, made a matter of record and filed. The foregoing Motion was unanimously Adopted by Acclamation. Total present-5. Absent-0.

the state of the state of the state of the state of the state of the state of the state of the state of the state of the state of the state of the state of the state of the state of the state of the state of the state of the state of the state of the state of the state of the state of the state of the state of the state of the state of the state of the state of the state of the state of the state of the state of the state of the state of the state of the state of the state of the state of the state of the state of the state of the state of the state of the state of the state of the state of the state of the state of the state of the state of the state of the state of the state of the state of the state of the state of the state of the state of the state of the state of the state of the state of the state of the state of the state of the state of the state of the state of the state of the state of the state of the state of the state of the state of the state of the state of the state of the state of the state of the state of the state of the state of the state of the state of the state of the state of the state of the state of the state of the state of the state of the state of the state of the state of the state of the state of the state of the state of the state of the state of the state of the state of the state of the state of the state of the state of the state of the state of the state of the state of the state of the state of the state of the state of the state of the state of the state of the state of the state of the state of the state of the state of the state of the state of the state of the state of the state of the state of the state of the state of the state of the state of the state of the state of the state of the state of the state of the state of the state of the state of the state of the state of the state of the state of the state of the state of the state of the state of the state of the state of the state of the state of the state of the state of the state of the state of the state of the s

RESOLUTION-TITLE-REZONING FROM AGRICULTURAL DISTRICT
TO RURAL RESIDENTIAL DISTRICT A TRACT OF LAND BEING
A PART OF THE EDGAR W. DENT ESTATE. THIS TRACT IS
LOCATED SOME 920' SOUTH OF THE SOUTH LINE OF GANN
ROAD, FRONTS 1180' ON THE WEST LINE OF SOUTH DENT
ROAD AND EXTENDS NORTHWESTWARDLY SOME 600' TO A
POINT, THENCE NORTHWESTWARDLY SOME 963' TO A POINT,
THENCE NORTHEASTWARDLY FOR SOME 213', THENCE NORTHWESTWARDLY FOR 260' TO A POINT, THENCE SOUTHWESTWARDLY FOR 840', THENCE SOUTHEASTWARDLY FOR 208' TO
A POINT, THENCE SOUTHWESTWARDLY FOR SOME 805', THENCE
SOUTHEASTWARDLY FOR SOME 1650' TO THE WEST LINE OF
DENT ROAD, THE POINT OF BEGINNING.

BE IT RESOLVED, BY THE COUNTY COUNCIL OF HAMILTON COUNTY, TENNESSEE, IN SESSION ASSEMBLED:-

WHEREAS, Mr. Charles C. Huff petitioned The Chattanooga-Hamilton County
Regional Planning Commission to rezone a tract of land located South of Gann Road and
fronting on the West line of South Dent Road, and said Planning Commission after hearing
recommended that said petition be approved; and

whereas, Mr. Huff requested that the County Council consider said petition and notice has been published in a newspaper in general circulation in Hamilton County that the County Council would hold a public hearing on March 3, 1971, concerning the passage of this Resolution as required by law, and such hearing having been held.

NOW, THEREFORE, BE IT RESOLVED, BY THE COUNTY COUNCIL OF HAMILTON COUNTY,
TENNESSEE, IN SESSION ASSEMBLED: That the Zoning Resolution of Hamilton County be amended to rezone from Agricultural District to Rural Residential District a tract of land being a part of the Edgar W. Dent Estate. This tract is located some 920' South of the

South line of Gann Road, fronts 1180' on the West line of South Dent Road and extends

Northwestwardly some 600' to a point, thence Northwestwardly some 963' to a point, thence

Northeastwardly for some 213', thence Northwestwardly for 260' to a point, thence South
westwardly for 840', thence Southeastwardly for 208' to a point, thence Southwestwardly

for some 805', thence Southeastwardly for some 1650' to the West line of Dent Road, the

point of beginning.

BE IT FURTHER RESOLVED, that this Resolution take effect from and after its passage, the public welfare requiring it.

/s/ Bob Long
MEMBER OF THE COUNTY COUNCIL

ON MOTION of Councilman Long, seconded by Councilman Mayfield, the foregoing Resolution was unanimously Adopted by Acclamation. Total present-5. Absent-0.

RESOLUTION-TITLE-REZONING FROM LOCAL BUSINESS DISTRICT TO GENERAL BUSINESS DISTRICT A TRACT OF LAND BEING TRACTS 2, PART OF 4, 6, 8, TRACTS 10, 12, 14, 16, 18, AND PART OF 20 OF LEE PARKWAY. THIS TRACT IS LOCATED AT THE NORTHWEST INTERSECTION OF SHALLOWFORD ROAD AND LEE HIGHWAY, FRONTS 205' ON THE WEST LINE OF LEE HIGHWAY, FRONTS 120' ON THE NORTH LINE OF SHALLOWFORD ROAD, FRONTS SOME 1120' ON THE EAST AND SOUTH LINES OF LEE PARKWAY AND EXTENDS SOUTHWESTWARDLY FOR 745.1' TO LEE HIGHWAY, THE POINT OF BEGINNING.

BE IT RESOLVED, BY THE COUNTY COUNCIL OF HAMILTON COUNTY, TENNESSEE, IN SESSION ASSEMBLED:

WHEREAS, Mr. Wynston E. Bland, Sr. petitioned The Chattanooga-Hamilton County
Regional Planning Commission to rezone a tract of land at the intersection of Shallowford
Road and Lee Highway, and said Planning Commission after hearing recommended that said
petition be approved; and

whereas, Mr. Bland, Sr. requested that the County Council consider said petition and notice has been published in a newspaper in general circulation in Hamilton County that the County Council would hold a public hearing on March 3, 1971 concerning the passage of this Resolution as required by law, and such hearing having been held.

NOW, THEREFORE, BE IT RESOLVED, BY THE COUNTY COUNCIL OF HAMILTON COUNTY,
TENNESSEE, IN SESSION ASSEMBLED: That the Zoning Resolution of Hamilton County be amended to rezone from Local Business District to General Business District a tract of land being Tracts 2, part of 4, 6, 8, Tracts 10, 12, 14, 16, 18 and part of 20 of Lee Parkway. This tract is located at the Northwest intersection of Shallowford Road and Lee Highway, fronts 205' on the West line of Lee Highway, fronts 120' on the North line of Shallowford Road, fronts some 1120' on the East and South lines of Lee Parkway and extends Southwestwardly for 745.1' to Lee Highway, the point of beginning.

BE IT FURTHER RESOLVED, that this Resolution take effect from and after its passage, the public welfare requiring it.

/s/ Bob Long
MEMBER OF THE COUNTY COUNCIL

ON MOTION of Councilman Long, seconded by Councilman Mayfield, the foregoing Resolution was unanimously Adopted by Acclamation. Total present-5. Absent-0.

# <u>MARCH TERM 1971</u>

ON MOTION of Councilman Mayfield, seconded by Councilman Wilson, to delay action on Resolution #170, (Mr. Allie O. McDaniel), for 60 days. The foregoing Motion was unanimously Adopted by Acclamation. Total present-5. Absent-0.

RESOLUTION-TITLE-REZONING FROM AGRICULTURAL DISTRICT TO LOCAL BUSINESS DISTRICT A TRACT OF LAND BEING A PART OF THE REBECCA HAMILL WILSON TRACT. THIS TRACT IS LOCATED AT THE NORTHEAST INTERSECTION OF HIGHWAY 153 AND WINDING LANE, FRONTS 155 ON THE EAST LINE OF HIGHWAY 153 AND EXTENDS EASTWARDLY 85 TO THE WEST LINE OF WINDING LANE, FRONTS 155 ON THE WEST LINE OF WINDING LANE AND FRONTS 75 ON THE NORTHERN LINE OF WINDING LANE.

BE IT RESOLVED, BY THE COUNTY COUNCIL OF HAMILTON COUNTY, TENNESSEE, IN SESSION ASSEMBLED:-

the control of the property of the state of the state of

WHEREAS, Mr. F. Morgan Tate petitioned The Chattanooga-Hamilton County Regional Planning Commission to rezone a tract of land at the intersection of Highway 153 and Winding Lane, and said Planning Commission after hearing recommended that said petition be denied; and

whereas, Mr. Tate requested that the County Council consider said petition and notice has been published in a newspaper in general circulation in Hamilton County that the County Council would hold a public hearing on March 3, 1971 concerning the passage of this Resolution as required by law, and such hearing having been held.

NOW, THEREFORE, BE IT RESOLVED, BY THE COUNTY COUNCIL OF HAMILTON COUNTY,
TENNESSEE, IN SESSION ASSEMBLED: That the Zoning Resolution of Hamilton County be amended to rezone from Agricultural District to Local Business District a tract of land being a part of the Rebecca Hamill Wilson Tract. This tract is located at the Northeast intersection of Highway 153 and Winding Lane, fronts 155' on the East line of Highway 153 and extends Eastwardly 85' to the West line of Winding Lane, fronts 155' on the West line of Winding Lane and fronts 75' on the Northern line of Winding Lane.

BE IT FURTHER RESOLVED, that this Resolution take effect from and after its passage, the public welfare requiring it.

/s/ Luke Wilson
MEMBER OF THE COUNTY COUNCIL

ON MOTION of Councilman Wilson, seconded by Councilman Newell, the foregoing Resolution was unanimously Adopted by Acclamation. Total present-5. Absent-0.

ON MOTION of Councilman Mayfield, seconded by Councilman Long, to delay action on Resolution to Rezone #173 (Mr. Sam Keese & Mr. W. O. Nelson) until the State can be heard from concerning R/W for a road. The foregoing Motion was unanimously Adopted by Acclamation. Total present-5. Absent-0.

## MARCH TERM 1971

RESOLUTION-TITLE-REZONING FROM AGRICULTURAL DISTRICT TO URBAN RESIDENTIAL DISTRICT A TRACT OF LAND KNOWN AS THE LATE FRED HIXSON TRACT. THIS TRACT IS LOCATED ON THE NORTH AND SOUTH LINES OF BOY SCOUT ROAD, WEST OF AND ADJACENT TO STERLING PARK SUBDIVISION, BEGINS AT THE INTERSECTION OF BOY SCOUT AND DENT ROADS AND EXTENDS NORTHWESTWARDLY 784.96', THENCE SOUTHWESTWARDLY FOR 791.76' TO THE SOUTH LINE OF BOY SCOUT ROAD FOR 249.57', THENCE SOUTHEASTWARDLY FOR 1268.19' THENCE NORTHEASTWARDLY FOR 1021.52', THENCE NORTHWESTWARDLY FOR 599', THENCE NORTHEASTWARDLY FOR 533.06' TO THE SOUTH LINE OF BOY SCOUT ROAD (EXCLUDING THEREFROM THE RIGHT-OF-WAY OF BOY SCOUT ROAD RUNNING THROUGH SAID PROPERTY).

BE IT RESOLVED, BY THE COUNTY COUNCIL OF HAMILTON COUNTY, TENNESSEE, IN SESSION ASSEMBLED:-

WHEREAS, Mr. John H. Sutton, Jr. petitioned The Chattanooga-Hamilton County Regional Planning Commission to rezone a tract of land located on the North and South lines of Boy Scout Road, and said Planning Commission after hearing recommended that said petition be approved; and

WHEREAS, Mr. Sutton, Jr. requested that the County Council consider said petition and notice has been published in a newspaper in general circulation in Hamilton County that the County Council would hold a public hearing on March 3, 1971 concerning the passage of this Resolution as required by law, and such hearing having been held.

NOW, THEREFORE, BE IT RESOLVED, BY THE COUNTY COUNCIL OF HAMILTON COUNTY,
TENNESSEE, IN SESSION ASSEMBLED: That the Zoning Resolution of Hamilton County be amended to rezone from Agricultural District to Urban Residential District a tract of land known as the late Fred Hixson Tract. This tract is located on the North and South lines of Boy Scout Road, West of and adjacent to Sterling Park Subdivision, begins at the intersection of Boy Scout and Dent Roads and extends Northwestwardly 784.96', thence Southwestwardly for 791.76' to the South line of Boy Scout Road, thence Southwestwardly along the South line of Boy Scout Road for 249.57', thence Southeastwardly for 1268.19' thence Northeastwardly for 1021.52', thence Northwestwardly for 599', thence Northeastwardly for 533.06' to the South line of Boy Scout Road (excluding therefrom the right-of-way of Boy Scout Road running through said property).

BE IT FURTHER RESOLVED, that this Resolution take effect from and after its passage, the public welfare requiring it.

. .

/s/ Bob Long
MEMBER OF THE COUNTY COUNCIL

ON MOTION of Councilman Long, seconded by Councilman Mayfield, the foregoing Resolution was unanimously Adopted by Acclamation. Total present-5. Absent-0.

RESOLUTION-TITLE-REZONING FROM AGRICULTURAL DISTRICT TO URBAN RESIDENTIAL DISTRICT A TRACT OF LAND BEING THE NORTH 30 ACRES OF LOT NO. 4 AND A PART OF LOT 5 OF THE FRED LOVELADY ESTATE. THIS TRACT IS LOCATED NORTH OF THRASHER PIKE AND EAST OF GANN ROAD, BEGINS AT A POINT 1900' SOUTHEAST OF GANN ROAD AND SOME 1150' NORTH OF THRASHER PIKE AND EXTENDS SOUTHEASTWARDLY IN A DIRECT EXTENSION OF SEVIER ESTATES, UNIT 1 SOUTH LINE FOR 1623', THENCE NORTHEASTWARDLY 130', THENCE SOUTHEASTWARDLY FOR 291', THENCE NORTHEASTWARDLY FOR 650' TO A POINT IN THE G. E. RAULSTON PROPERTY, THENCE NORTHWESTWARDLY FOR 1914' TO THE NORTHERN LINE OF SEVIER ESTATES UNIT 1, THENCE SOUTHWARDLY ALONG THE EASTERN LINE OF SEVIER ESTATES ESTATES FOR 805' TO THE POINT OF BEGINNIN.

# $\underline{M} \ \underline{A} \ \underline{R} \ \underline{C} \ \underline{H} \qquad \underline{T} \ \underline{E} \ \underline{R} \ \underline{M} \qquad \underline{1} \ \underline{9} \ \underline{7} \ \underline{1}$

BE IT RESOLVED, BY THE COUNTY COUNCIL OF HAMILTON COUNTY, TENNESSEE, IN SESSION ASSEMBLED:

WHEREAS, Mr. Frank Lovelady petitioned The Chattanooga-Hamilton County Regional Planning Commission to rezone a tract of land located North of Thrasher Pike and East of Gann Road, and said Planning Commission after hearing recommended that said petition be approved; and

WHEREAS, Mr. Lovelady requested that the County Council consider said petition and notice has been published in a newspaper in general circulation in Hamilton County that the County Council would hold a public hearing on March 3, 1971 concerning the passage of this Resolution as required by law, and such hearing having been held.

NOW, THEREFORE, BE IT RESOLVED, BY THE COUNTY COUNCIL OF HAMILTON COUNTY,

TENNESSEE, IN SESSION ASSEMBLED: That the Zoning Resolution of Hamilton County be amended to rezone from Agricultural District to Urban Residential District a tract of land being the North 30 acres of Lot No. 4 and a part of Lot 5 of the Fred Lovelady Estate.

This tract is located North of Thrasher Pike and East of Gann Road, begins at a point 1900' Southeast of Gann Road and some 1150' North of Thrasher Pike and extends Southeastwardly in a direct extension of Sevier Estates, Unit 1 South line for 1623', thence Northeastwardly 130', thence Southeastwardly for 291', thence Northeastwardly for 650' to a point in the G.E. Raulston property, thence Northwestwardly for 1914' to the Northern line of Sevier Estates Unit 1, thence Southwardly along the Eastern line of Sevier Estates for 805' to the point of beginning.

BE IT FURTHER RESOLVED, that this Resolution take effect from and after its passage, the public welfare requiring it.

/s/ Bob Long
MEMBER OF THE COUNTY COUNCIL

ON MOTION of Councilman Long, seconded by Councilman Mayfield, the foregoing Resolution was unanimously Adopted by Acclamation. Total present-5. Absent-0.

# -TITLE-

RESOLUTION-REZONING FROM AGRICULTURAL DISTRICT TO URBAN RESIDENTIAL DISTRICT A TRACT OF LAND BEING IN THE THIRD CIVIL DISTRICT. THIS TRACT IS LOCATED NORTH OF HIXSON PIKE AND SOUTH OF PRAIRIE HEIGHTS SUBDIVISION, FRONTS SOME 200' ON THE WEST LINE OF NORTH PRAIRIE CIRCLE TO THE PRESENT LIMITS OF THE LOCAL BUSINESS ZONING AND EXTENDS WESTWARDLY SOME 200' THENCE NORTHWESTWARDLY FOR SOME 480', THENCE NORTHEASTWARDLY FOR 360' TO A POINT IN THE REAR LOT LINES OF PRAIRIE HEIGHTS S/D, THENCE SOUTHEASTWARDLY ALONG THE REAR LOT LINES OF SAID S/D FOR 594.5' TO THE WEST LINE OF N. PRAIRIE CIRCLE, THE POINT OF BEGINNING.

BE IT RESOLVED, BY THE COUNTY COUNCIL OF HAMILTON COUNTY, TENNESSEE, IN SESSION ASSEMBLED:-

WHEREAS, Mr. Jim J. Eakin petitioned The Chattanooga-Hamilton County Regional Planning Commission to rezone a tract of land located North of Hixson Pike and South of Prairie Heights Subdivision, and said Planning Commission after hearing recommended that said petition be approved; and

WHEREAS, Mr. Eakin requested that the County Council consider said petition

and notice has been published in a newspaper in general circulation in Hamilton County that the County Council would hold a public hearing on March 3, 1971 concerning the passage of this Resolution as required by law, and such hearing having been.

NOW, THEREFORE, BE IT RESOLVED, BY THE COUNTY COUNCIL OF HAMILTON COUNTY,

TENNESSEE, IN SESSION ASSEMBLED: That the Zoning Resolution of Hamilton County be amended to rezone from Agricultural District to Urban Residential District a tract of land being in the Third Civil District. This tract is located North of Hixson Pike and South of Prairie Heights Subdivision, fronts some 200' on the West line of North Prairie Circle to the present limits of the Local Business Zoning and extends Westwardly some 200', thence Northwestwardly for some 480', thence Northeastwardly for 360' to a point in the rear lot lines of Prairie Heights Subdivision, thence Southeastwardly along the rear lot lines of said Subdivision for 594.5' to the West line of North Prairie Circle, the point of beginning.

BE IT FURTHER RESOLVED, that this Resolution take effect from and after its passage, the public welfare requiring it.

the second second

_____/s/ Luke Wilson
MEMBER OF THE COUNTY COUNCIL

ON MOTION of Councilman Wilson, seconded by Councilman Mayfield, the foregoing Resolution was unanimously Adopted by Acclamation. Total present-5. Absent-0.

RESOLUTION-TITLE-REZONING FROM AGRICULTURAL DISTRICT TO RURAL RESIDENTIAL DISTRICT A TRACT OF LAND BEING A PART OF THE NORTHWEST 1/4 OF SECTION 16, TOWNSHIP 1, RANGE 2, WEST OF THE BASIS LINE, OCOEE DISTRICT. THIS TRACT IS LOCATED SOME 1400' WEST OF OOLTEWAH-RINGGOLD ROAD, BEING SOME 340' SOUTH OF AND PARALLEL WITH EAST BRAINERD ROAD FOR SOME 1040', AND EXTENDS SOUTHEASTWARDLY 840' TO A POINT, THENCE EASTWARDLY FOR 630' TO A POINT, THENCE NORTHWESTWARDLY FOR SOME 1440' TO THE POINT OF BEGINNING.

BE IT RESOLVED, BY THE COUNTY COUNCIL OF HAMILTON COUNTY, TENNESSEE, IN SESSION ASSEMBLED:-

WHEREAS, Mr. C. W. Allen petitioned The Chattanooga-Hamilton County Regional Planning Commission to rezone a tract of land located West of Ooltewah-Ringgold Road and South of and parallel with East Brainerd Road, and said Planning Commission after hearing recommended that said petition be approved; and

WHEREAS, Mr. Allen requested that the County Council consider said petition and notice has been published in a newspaper in general circulation in Hamilton County that the County Council would hold a public hearing on March 3, 1971 concerning the passage of this Resolution as required by law, and such hearing having been held.

NOW, THEREFORE, BE IT RESOLVED, BY THE COUNTY COUNCIL OF HAMILTON COUNTY,
TENNESSEE, IN SESSION ASSEMBLED: That the Zoning Resolution of Hamilton County be amended to rezone from Agricultural District to Rural Residential District a tract of land
being a part of the Northwest 1/4 of Section 16, Township 1, Range 2, West of the Basis
Line, Ocoee District. This tract is located some 1400' West of Coltewah-Ringgold Road,
being some 340' South of and parallel with East Brainerd Road for some 1040', and extends
Southeastwardly 840' to a point, thence Eastwardly for 630' to a point, thence Northwestwardly for some 1440' to the point of beginning.

# MARCH TERM 1971

BE IT FURTHER RESOLVED, that this Resolution take effect from and after its passage, the public welfare requiring it.

/s/ Luke Wilson
MEMBER OF THE COUNTY COUNCIL

ON MOTION of Councilman Wilson, seconded by Councilman Mayfield, the fore-going Resolution was unanimously Adopted by Acclamation. Total present-5. Absent-0.

JUDGE FROST AUTHORIZED TO ACCEPT THE PROPOSAL OF ARTHUR ANDERSEN & COMPANY TO DO THE AUDIT FOR HAMILTON COUNTY, ERLANGER HOSPITAL, THE WILLIAM L. BORK MEMORIAL HOSPITAL AND THE HAMILTON COUNTY NURSING HOME

Judge Frost reported that Arthur Andersen & Company had proposed to do the Hamilton County audit for the fiscal year of 1970-71 for \$35,000.00, the audit for Baroness Erlanger Hospital for \$12,000.00, and the audit at William Bork Memorial Hospital and the Hamilton County Nursing Home for \$3,750.00.

Judge Frost moved that we accept this proposal. Said motion was seconded by Councilman Wilson and on a roll call vote it was voted unanimously for Arthur Andersen & Company to do said audit.

ON MOTION of Judge Frost, seconded by Councilman Wilson, the foregoing Motion was unanimously Adopted on a Roll Call vote, with the following members of the County Council being present and voting "Aye": Councilman Long, Councilman Mayfield, Councilman Newell, Councilman Wilson and Judge Frost. Total present-5. Absent-0.

RESOLUTION-TITLE-AUTHORITY TO ACCEPT OFFER OF JAMES B. WILLIAMS AND WIFE, ALICE R. WILLIAMS, AND JAMES H. DILL, SR., AND WIFE, BETTY M. DILL, TO PURCHASE LOT 28, SPEARS ADDITION, WARD 17, REEVES TAX #22-3-6, AS SHOWN IN PLAT BOOK 1, PAGE 27, IN THE REGISTER'S OFFICE OF HAMILTON COUNTY, TENNESSEE IN THE AMOUNT OF \$150.00.

BE IT RESOLVED, BY THE COUNTY COUNCIL OF HAMILTON COUNTY, TENNESSEE, IN SESSION ASSEMBLED:-

Section 1 to the contract of

WHEREAS, Lot 28, Spears Addition, Ward 17, Reeves Tax #22-3-6, as shown in Plat Book 1, Page 27, in the Register's Office of Hamilton County, Tennessee was purchased by Hamilton County and the City of Chattanooga on account of unpaid taxes; and

WHEREAS, said property has been appraised at a value of \$150.00; and
WHEREAS, The Mayor and Commissioners of the City of Chattanooga have approved
an offer of \$150.00 from James B. Williams and wife, Alice R. Williams, and James H.
Dill, Sr., and wife, Betty M. Dill.

NOW, THEREFORE, BE IT RESOLVED, that the said offer of \$150.00 be approved and the County Judge be authorized to join in a quitclaim deed of conveyance in accordance with the terms of said offer, subject to the redemption laws of the State of Tennessee.

BE IT FURTHER RESOLVED, that Hamilton County and the City of Chatttanooga is

authorized to proceed with the closing of the transaction and the collection of the consideration and after paying the State its share of the taxes, court costs and expenses of the sale, disburse the balance pro rata, based on the tax rates between the City of Chattanooga and Hamilton County.

BE IT FURTHER RESOLVED, that this Resolution take effect from and after its passage, the public welfare requiring it.

/s/ Jack D. Mayfield
MEMBER OF THE COUNTY COUNCIL

RESOLUTION-TITLE-AUTHORITY TO ACCEPT OFFER OF PHILLIP

T. MANN AND WIFE, MARILYN M. MANN, AND JOHN DAVID LANE

AND WIFE, MARTHA V. LANE TO PURCHASE LOT W20 N¹/₂ OF 11,

BLOCK B, WARD 6, FORTS NO. 2 SUBDIVISION, REEVES TAX

#101-13-6, AS SHOWN IN PLAT BOOK 5, PAGE 15, IN THE

REGISTER'S OFFICE OF HAMILTON COUNTY, TENNESSEE IN THE

AMOUNT OF \$100.00.

BE IT RESOLVED, BY THE COUNTY COUNCIL OF HAMILTON COUNTY, TENNESSEE, IN SESSION ASSEMBLED:-

WHEREAS, Lot W20 N¹/₂ of 11, Block B, Ward 6, Forts No. 2 Subdivision, Reeves
Tax #101-13-6, as shown in Plat Book 5, Page 15, in the Register's Office of Hamilton
County, Tennessee was purchased by Hamilton County and the City of Chattanooga on account
of unpaid taxes; and

WHEREAS, said property has been appraised at a value of \$100.00; and

WHEREAS, The Mayor and Commissioners of the City of Chattanooga have approved an offer of \$100.00 from Phillip T. Mann and wife, Marilyn M. Mann, and John David Lane and wife, Martha V. Lane.

NOW, THEREFORE, BE IT RESOLVED, that the said offer of \$100.00 be approved and the County Judge be authorized to join in a quitclaim deed of conveyance in accordance with the terms of said offer, subject to the redemption laws of the State of Tennessee.

BE IT FURTHER RESOLVED, that Hamilton County and the City of Chattanooga is authorized to proceed with the closing of the transaction and the collection of the consideration and after paying the State its share of the taxes, court costs and expenses of the sale, disburse the balance pro rata, based on the tax rates between the City of Chattanooga and Hamilton County.

BE IT FURTHER RESOLVED, that this Resolution take effect from and after its passage, the public welfare requiring it.

• • •

/s/ Jack D. Mayfield
MEMBER OF THE COUNTY COUNCIL

RESOLUTION-TITLE-AUTHORITY TO ACCEPT OFFER OF JAKE JEFFERSON AND WIFE, MATTIE JEFFERSON TO PURCHASE LOT N30 OF E90 OF BLOCK 2, WARD 19, ROGERS ADDITION, REEVES TAX #156-3-15, AS SHOWN IN PLAT BOOK 6, PAGE 60, IN THE REGISTER'S OFFICE OF HAMILTON COUNTY, TENNESSEE IN THE AMOUNT OF \$750.00.

BE IT RESOLVED, BY THE COUNTY COUNCIL OF HAMILTON COUNTY, TENNESSEE, IN SESSION ASSEMBLED:-

WHEREAS, Lot N30 of E90 of Block 2, Ward 19, Rogers Addition, Reeves Tax

#156-3-15, as shown in Plat Book 6, Page 60, in the Register's Office of Hamilton County, Tennessee was purchased by Hamilton County and the City of Chattanooga on account of unpaid taxes; and

WHEREAS, said property has been appraised at a value of \$650.00; and WHEREAS, The Mayor and Commissioners of the City of Chattanooga have approved an offer of \$750.00 from Jake Jefferson and wife, Mattie Jefferson.

NOW, THEREFORE, BE IT RESOLVED, that the said offer of \$750.00 be approved and the County Judge be authorized to join in a quitclaim deed of conveyance in accordance with the terms of said offer, subject to the redemption laws of the State of Tennessee.

BE IT FURTHER RESOLVED, that Hamilton County and the City of Chattanooga is authorized to proceed with the closing of the transaction and the collection of the consideration and after paying the State its share of the taxes, court costs and expenses of the sale, disburse the balance pro rata, based on the tax rates between the City of Chattanooga and Hamilton County.

BE IT FURTHER RESOLVED, that this Resolution take effect from and after its passage, the public welfare requiring it.

230 Block 120

/s/ Jack D. Mayfield
MEMBER OF THE COUNTY COUNCIL

RESOLUTION-TITLE-AUTHORITY TO ACCEPT OFFER OF WILLIAM L. BURNS AND WIFE, DORIS K. BURNS TO PURCHASE LOT 22, BLOCK 5, WARD 15, BELVOIR PARK, REEVES TAX #97-1-6, AS SHOWN IN PLAT BOOK 8, PAGE 49, IN THE REGISTER'S OFFICE OF HAMILTON COUNTY, TENNESSEE IN THE AMOUNT OF \$200.00.

BE IT RESOLVED, BY THE COUNTY COUNCIL OF HAMILTON COUNTY, TENNESSEE, IN SESSION ASSEMBLED:-

WHEREAS, Lot 22, Block 5, Ward 15, Belvoir Park, Reeves Tax #97-1-6, as shown in Plat Book 8, Page 49, in the Register's Office of Hamilton County, Tennessee was purchased by Hamilton County and the City of Chattanooga on account of unpaid taxes; and

WHEREAS, said property has been appraised at a value of \$200.00; and WHEREAS, The Mayor and Commissioners of the City of Chattanooga have approved an offer of \$200.00 from William L. Burns and wife, Doris K. Burns.

NOW, THEREFORE, BE IT RESOLVED, that the said offer of \$200.00 be approved and the County Judge be authorized to join in a quitclaim deed of conveyance in accordance with the terms of said offer, subject to the redemption laws of the State of Tennessee.

BE IT FURTHER RESOLVED, that Hamilton County and the City of Chattanooga is authorized to proceed with the closing of the transaction and the collection of the consideration and after paying the State its share of the taxes, court costs and expenses of the sale, disburse the balance pro rata, based on the tax rates between the City of Chattanooga and Hamilton County.

BE IT FURTHER RESOLVED, that this Resolution take effect from and after its passage, the public welfare requiring it.

/s/ Jack D. Mayfield
MEMBER OF THE COUNTY COUNCIL

# <u>MARCH</u> <u>TERM</u> <u>1971</u>

RESOLUTION-TITLE-AUTHORITY TO ACCEPT OFFER OF LILLIAN MAE MULKEY TO PURCHASE LOT 20, ALLEN BROTHERS SUB OF PT. 10 AND 11, DESABLA HOME PLACE, REEVES TAX #160-1-3, AS SHOWN IN PLAT BOOK 5, PAGE 51, IN THE REGISTER'S OFFICE OF HAMILTON COUNTY, TENNESSEE IN THE AMOUNT OF \$100.00.

BE IT RESOLVED, BY THE COUNTY COUNCIL OF HAMILTON COUNTY, TENNESSEE, IN SESSION ASSEMBLED:-

WHEREAS, Lot 20, Allen Brothers Sub of Pt. 10 and 11, DeShabla Home Place,
Reeves Tax #160-1-3, as shown in Plat Book 5, Page 51, in the Register's Office of Hamilton County, Tennessee was purchased by Hamilton County and the City of Chattanooga on account of unpaid taxes; and

WHEREAS, said property has been appraised at a value of \$100.00; and WHEREAS, The Mayor and Commissioners of the City of Chattanooga have approved an offer of \$100.00 from Lillian Mae Mulkey.

NOW, THEREFORE, BE IT RESOLVED, that the said offer of \$100.00 be approved and the County Judge be authorized to join in a quitclaim deed of conveyance in accordance with the terms of said offer, subject to the redemption laws of the State of Tennessee.

BE IT FURTHER RESOLVED, that Hamilton County and the City of Chattanooga is authorized to proceed with the closing of the transaction and the collection of the consideration and after paying the State its share of the taxes, court costs and expenses of the sale, disburse the balance pro rata, based on the tax rates between the City of Chattanooga and Hamilton County.

BE IT FURTHER RESOLVED, that this Resolution take effect from and after its passage, the public welfare requiring it.

/s/ Jack D. Mayfield .
MEMBER OF THE COUNTY COUNCIL

RESOLUTION-TITLE-AUTHORITY TO ACCEPT OFFER OF HAROLD

E. SHRADER TO PURCHASE LOT 8, BLOCK 24, WARD 12,

SHERMAN PARK, REEVES TAX #8-18-3; AS SHOWN IN PLAT

BOOK 4, PAGE 30, IN THE REGISTER'S OFFICE OF HAMILTON

COUNTY, TENNESSEE IN THE AMOUNT OF \$200.00.

BE IT RESOLVED, BY THE COUNTY COUNCIL OF HAMILTON COUNTY, TENNESSEE, IN SESSION ASSEMBLED:-

WHEREAS, Lot 8, Block 24, Ward 12, Sherman Park, Reeves Tax #8-18-3, as shown in Plat Book 4, Page 30, in the Register's Office of Hamilton County, Tennessee was purchased by Hamilton County and the City of Chattanooga on account of unpaid taxes; and

WHEREAS, said property has been appraised at a value of \$200.00; and

WHEREAS, The Mayor and Commissioners of the City of Chattanooga have approved an offer of:\$200.00 from Harold E.Shrader.

NOW, THEREFORE, BE IT RESOLVED, that the said offer of \$200.00 be approved and the County Judge be authorized to join in a quitclaim deed of conveyance in accordance with the terms of said offer, subject to the redemption laws of the State of Tennessee.

, BE IT FURTHER RESOLVED, that Hamilton County and the City of Chattanooga is

authorized to proceed with the closing of the transaction and the collection of the consideration and after paying the State its share of the taxes, court costs and expenses of the sale, disburse the balance pro rata, based on the tax rates between the City of Chattanooga and Hamilton County.

BE IT FURTHER RESOLVED, that this Resolution take effect from and after its passage, the public welfare requiring it.

/s/ Jack D. Mayfield
MEMBER OF THE COUNTY COUNCIL

ON MOTION of Councilman Mayfield, seconded by Councilman Wilson, the foregoing six (6) Resolutions were unanimously Adopted on a Roll Call vote, with the following members of the County Council being present and voting "Aye": Councilman Long, Councilman Mayfield, Councilman Newell, Councilman Wilson and Judge Frost. Total present-5. Absent-0.

RESOLUTION-TITLE-ACCEPTING BID OF E. T. SCHAERER
TO FURNISH ALL OF LABOR AND MATERIAL TO REPAIR
PLASTER AT THE OOLTEWAH HIGH SCHOOL IN THE AMOUNT
OF \$527.40.

BE IT RESOLVED, BY THE COUNTY COUNCIL OF HAMILTON COUNTY, TENNESSEE, IN SESSION ASSEMBLED:-

WHEREAS, in response to public advertisement bids were received for the purchase of labor and material and,

WHEREAS, the bid of E. T. Schaerer was considered the lowest and best bid received.

NOW THEREFORE BE IT RESOLVED BY THE COUNTY COUNCIL OF HAMILTON COUNTY,

TENNESSEE IN SESSION ASSEMBLED: That the Purchasing Agent is hereby authorized to accept
the bid of E. T. Schaerer to furnish all labor and material to repair plaster at the

Ooltewah High School in the amount of \$527.40.

Same to be paid out of the County General Fund.

BE IT FURTHER RESOLVED: That this resolution take effect from and after its passage, the public welfare requiring it.

/s/ Luke Wilson
MEMBER OF THE COUNTY COUNCIL

ON MOTION of Councilman Wilson, seconded by Councilman Mayfield, the foregoing Resolution was unanimously Adopted on a Roll Call vote, with the following members of the County Council being present and voting "Aye": Councilman Long, Councilman Mayfield, Councilman Newell, Councilman Wilson and Judge Frost. Total present-5. Absent-0.

ON MOTION of Councilman Long, seconded by Councilman Wilson, that Mr. Tom

Prestwood be elected as a member of the Hamilton County Beer Board, filling the post

formerly occupied by Chief Ray Evatt, and that Judge Frost write the deceased's wife a

letter of appreciation for the service rendered on this Board. The foregoing Motion was

unanimously Adopted by Acclamation. Total present-5. Absent-0.

ON MOTION of Councilman Mayfield, seconded by Councilman Wilson, that the Reports of the various County Officials and County Institutions be accepted, treat same as read, approved, made a matter of record and filed. (FOR PHOTOSTATS SEE PAGES 135-153 The foregoing Motion was unanimously Adopted by Acclamation. Total present-5. Absent-0.

ON MOTION of Councilman Wilson, seconded by Councilman Mayfield, that the County Manager request that the Ooltewah-Georgetown Road from Highway #11 to the Mayhan Gap Road, and the Champion Road from Highway #58 to the Booker T. Washington State Park be improved under the Federal Secondary Road system. The foregoing Motion was unanimous ly Adopted by Acclamation. Total present-5. Absent-0.

ON MOTION of Councilman Mayfield, seconded by Judge Frost, the Meeting was adjourned.

.

and the second of the second of the second of the second of the second of the second of the second of the second of the second of the second of the second of the second of the second of the second of the second of the second of the second of the second of the second of the second of the second of the second of the second of the second of the second of the second of the second of the second of the second of the second of the second of the second of the second of the second of the second of the second of the second of the second of the second of the second of the second of the second of the second of the second of the second of the second of the second of the second of the second of the second of the second of the second of the second of the second of the second of the second of the second of the second of the second of the second of the second of the second of the second of the second of the second of the second of the second of the second of the second of the second of the second of the second of the second of the second of the second of the second of the second of the second of the second of the second of the second of the second of the second of the second of the second of the second of the second of the second of the second of the second of the second of the second of the second of the second of the second of the second of the second of the second of the second of the second of the second of the second of the second of the second of the second of the second of the second of the second of the second of the second of the second of the second of the second of the second of the second of the second of the second of the second of the second of the second of the second of the second of the second of the second of the second of the second of the second of the second of the second of the second of the second of the second of the second of the second of the second of the second of the second of the second of the second of the second of the second of the second of the second of the second of the second of the second o

and the company of the company of the company of the company of the company of the company of the company of the company of the company of the company of the company of the company of the company of the company of the company of the company of the company of the company of the company of the company of the company of the company of the company of the company of the company of the company of the company of the company of the company of the company of the company of the company of the company of the company of the company of the company of the company of the company of the company of the company of the company of the company of the company of the company of the company of the company of the company of the company of the company of the company of the company of the company of the company of the company of the company of the company of the company of the company of the company of the company of the company of the company of the company of the company of the company of the company of the company of the company of the company of the company of the company of the company of the company of the company of the company of the company of the company of the company of the company of the company of the company of the company of the company of the company of the company of the company of the company of the company of the company of the company of the company of the company of the company of the company of the company of the company of the company of the company of the company of the company of the company of the company of the company of the company of the company of the company of the company of the company of the company of the company of the company of the company of the company of the company of the company of the company of the company of the company of the company of the company of the company of the company of the company of the company of the company of the company of the company of the company of the company of the company of the company of the company of the company of the company of the company of the company of th

.

SHERIFF H. Q. Evatt OFFICE OF_ HAMILTON COUNTY, TENNESSEE FINANCIAL STATEMENT FOR MONTH OF November, _, 1970 9,589.40 Opening Cash Balance..... Receipts: 2,914.50 -Misdemeanor Costs..... County-568,00 Waiting on Courts..... Summoning Jurors..... State-Felony Costs..... 1,950.49 Criminal Court—Fees..... Criminal Court—Fees.
Criminal Court, Sessions Division—Fees. 699.57 1,926.39 6,053.54 Circuit Court—Fees..... Circuit Court, Sessions Division—Fees..... 531.57 735.00 812.00 Boarding City Prisoners..... Boarding Red Bank - White Oak Prisoners..... 37,500.00 Ex-Officio Allowance..... <u>1,514.50</u> Workhouse Cases,.... 170.40 59.28 Miscellancous Papers.
Miscellancous Papers.
Alcoholic Officer Salary
Liebility Danage to Potrol Car D. C. Murner 525.00 Damage to Potrol Car D.C. Murner 274.20 56,234,44 Total Receipts.. \$ 46,645,04 Total Available Cash..... Disbursements: <u>56,100.00</u> Salaries.. 240.00 2,980.83 Automobile Allowance..... Provisions..... 289.39 Automobile Repairs... 70.93 Gas and Oil.. Tires and Tubes..... 520,00 Telephonerand Telegraph Alcoholic Officer Solary 220.75 Office Expense

KKKNCKEXPENSE Crim. Intelligence Conference
Sanuation Expense. Suear-In of Employee!s 90.00 15.00 637.76 Returning Prisoners
Radio Service Court Coporter Fee 75.00 Other Expense (Specify Below)
Supremo Court Garnishaeat, \$ 61,294.87 Total Disbursements... \$ 14,649.83 Closing Cash Balance...... Accounts Payable (See Detail Attached)... Surplus or (Deficit)..... Sworn to and subscribed to before me, this the Sheriff day of

o N

## PAYROLL FOR: EMPLOYEES OF THE SHERIFF FOR THE MONTH OF NOVEMBER, 1970

		2 America 2 America 2
H. Q. Evatt	Sheriff	1,375.00
Frank Coulter	Chief Bookkeeper	635.00
Mary J. Schoolfield	Oo-Ordinator	450.00
Mary C. Sivley	Staff Secretary	510.00
Marguerite M. White	Ass't. Bookkeeper	535:00
Aubrey Haley	Utility Clerk	365.00
Robert O'Dell	Dispatcher	435.00
Judith K. Rigler	Dispatcher	435.00
Louise Twyman .	Dispatcher	485.00 535.00Harr
Grover C. Fuller	Chief Jailer	515.00
Harry Biblo	Jailer	515.00
Sammy L. Dave	Jailer Tailer	515.00
Robert L. Mowery	Jailer	500.00
Ralph Murphy	Jailer	500.00
Henry L. Patterson	Jailer	515.00
Wiley Perkinson	Jailer Jailer	515.00
Shelby Rogers	Jailer	515.00
Young M. Thomas	Jailer	500.00
Harley Stoe	Matron	365.00
Charlotte Bolden	Matron	365.00
	Matron	140.00
Mary Hunter Barbara J. Ward	Matron	140.00
Pauling Westbrooks	Matron	365.00
	Chief Deputy	875.00
Edward J. Russell	Ass't. Chief Deputy	605.00
A. L. McCullough Robert Cornish	Chief of Detectives	660.00
Thomas Beavers	Detective	570.00
Earl H. Gant	Detective	570.00
Stanley Lewis	Detective	570.00
Carl Locke	Detective	570.00
Wm. Landers	Detective	570.00
Wayne Mull	Detective	570.00
Oscar McMillian	Datective	570.00
S. M. Nelson	Detective	570.00
Wm. Robbs	Detective	570.00
Clarence Schroyer	Detective	570.00
Max Schorne	Detective	570.00
C. L. Westbrooks	Detoctive	570.00
John D. Holt	Captain	600.00
Roy Hale	Captain	600.00
Wm. Robinson	Captain	600.00
James Arrowood	Patrol Sergeant	570.00
Thomas Farmer	Patrol Sergeant	570.00
Chas. J. Shelton	Patrol Sergeant	570.00
Marion J. Wilkey	Patrol Sergeant	570.00
Robert F. Burkhart	Patrolman	535.00
Austin L. Burns	Patrolman	535.00
Daniel E. Collins	Patrolman	510.00
Homer Dawson	Patrolman	485.00
Robert Davis	Patrolman	535.00
Chas. A. Dent	Patrolman	510.00
Buford Duggan	Patrolman	70.90
Andrew J. Ellis	Patrolman	70.00
Dennis Huckabee	Patrolman .	535.00
Clyde Hullander	Patrolman	535.00
Max 7. Hilton	Patrolman	510.00
Sam James	Patrolman	535.00
Melvin K. Johnson	Patrolman	535.00
Thomas R. Johnson	Patrolman	535.00
Edward Kirkland	Patrolman	535.00
James O. Lane	Patrolman	535.00
Bobby J. Leamon	Patrolman	495.00
Bonald McCullough	Patrolman	535.00
Fletchor D. Miller	Patrolman	535.00

David Minnich R. L. Monger Patrolman Pred Paul Patrolman Patrolman Foster Phillips Patrolman Foster Phillips Patrolman Foster Phillips Patrolman Foster Phillips Patrolman Foster Phillips Patrolman Foster Phillips Patrolman Foster Phillips Patrolman Foster Phillips Patrolman Patrolman Patrolman Patrolman Fred Stafford Patrolman Foster Watherford Patrolman Fordy Smith Patrolman Foster Wather Patrolman Patrolman Patrolman Patrolman Patrolman Patrolman Patrolman Patrolman Foster Westfield Foster Westfield Foster Westfield Foster Westfield Foster Wather Foster Westfield Foster Wather Foster Westfield Foster Wather Foster Westfield Foster Wather Foster Westfield Foster Wather Foster Westfield Foster Westfield Foster Westfield Foster Wather Foster Westfield Foster Westfield Foster Wather Foster Westfield Foster Wather Foster Westfield Foster Wather Foster Westfield Foster Wather Foster Westfield Foster Wather Foster Westfield Foster Wather Foster Westfield Foster Wather Foster Wather Foster Wather Foster Wather Foster Wather Foster Wather Foster Wather Foster Wather Foster Wather Foster Wather Foster Wather Foster Wather Foster Wather Foster Wather Foster Wather Foster Wather Foster Wather Foster Wather Foster Wather Foster Wather Foster Wather Foster Wather Foster Wather Foster Wather Foster Wather Foster Wather Foster Wather Foster Wather Foster Wather Foster Wather Foster Wather Foster Wather Foster Wather Foster Wather Foster Wather Foster Wather Foster Wather Foster Wather Foster Wather Foster Wather Foster Wather Foster Wather Foster Wather Foster Wather Foster Wather Foster Wather Foster Wather Foster Wather Foster Wather Foster Wather Foster Wather Foster Wather Foster Wather Foster Wather Foster Wather Foster Wather Foster Wather Foster Wather Foster Wather Foster Wather Foster Wather Foster Wather Foster Wather Foster Wather Foster Wather Foster Wather Foster Wather Foster Wather Foster Wather Foster Wather Foster Wather Foster Wather Foster Wather Foster Wather Foster Wather Foster Wather Foster Wather Fost	35.00 35.00 35.00 35.00 35.00 35.00 35.00 35.00 35.00 35.00 35.00 35.00 35.00 35.00 35.00 35.00 35.00 35.00 35.00 35.00 35.00 35.00 35.00 35.00 35.00 35.00 35.00 35.00 35.00 35.00 35.00 35.00 35.00 35.00 35.00 35.00 35.00 35.00 35.00 35.00 35.00 35.00 35.00 35.00 35.00 35.00 35.00 35.00 35.00 35.00 35.00 35.00 35.00 35.00 35.00 35.00 35.00 35.00 35.00 35.00 35.00 35.00 35.00 35.00 35.00 35.00 35.00 35.00 35.00 35.00 35.00 35.00 35.00 35.00 35.00 35.00 35.00 35.00 35.00 35.00 35.00 35.00 35.00 35.00 35.00 35.00 35.00 35.00 35.00 35.00 35.00 35.00 35.00 35.00 35.00 35.00 35.00 35.00 35.00 35.00 35.00 35.00 35.00 35.00 35.00 35.00 35.00 35.00 35.00 35.00 35.00 35.00 35.00 35.00 35.00 35.00 35.00 35.00 35.00 35.00 35.00 35.00 35.00 35.00 35.00 35.00 36.00 36.00 36.00 36.00 36.00 36.00 36.00 36.00 36.00 36.00 36.00 36.00 36.00 36.00 36.00 36.00 36.00 36.00 36.00 36.00 36.00 36.00 36.00 36.00 36.00 36.00 36.00 36.00 36.00 36.00 36.00 36.00 36.00 36.00 36.00 36.00 36.00 36.00 36.00 36.00 36.00 36.00 36.00 36.00 36.00 36.00 36.00 36.00 36.00 36.00 36.00 36.00 36.00 36.00 36.00 36.00 36.00 36.00 36.00 36.00 36.00 36.00 36.00 36.00 36.00 36.00 36.00 36.00 36.00 36.00 36.00 36.00 36.00 36.00 36.00 36.00 36.00 36.00 36.00 36.00 36.00 36.00 36.00 36.00 36.00 36.00 36.00 36.00 36.00 36.00 36.00 36.00 36.00 36.00 36.00 36.00 36.00 36.00 36.00 36.00 36.00 36.00 36.00 36.00 36.00 36.00 36.00 36.00 36.00 36.00 36.00 36.00 36.00 36.00 36.00 36.00 36.00 36.00 36.00 36.00 36.00 36.00 36.00 36.00 36.00 36.00 36.00 36.00 36.00 36.00 36.00 36.00 36.00 36.00 36.00 36.00 36.00 36.00 36.00 36.00 36.00 36.00 36.00 36.00 36.00 36.00 36.00 36.00 36.00 36.00 36.00 36.00 36.00 36.00 36.00 36.00 36.00 36.00 36.00 36.00 36.00 36.00 36.00 36.00 36.00 36.00 36
David Minnich R. L. Monger Patrolman Pred Paul Patrolman Poster Phillips Patrolman Patrolman Patrolman Poster Phillips Patrolman Patrolman Patrolman Patrolman Patrolman Patrolman Patrolman Patrolman Patrolman Patrolman Patrolman Patrolman Patrolman Pred Stafford Patrolman Patrolman Pred Stafford Patrolman Patrolman Patrolman Patrolman Patrolman Patrolman Patrolman Patrolman Patrolman Patrolman Patrolman Patrolman Patrolman Patrolman Patrolman Patrolman Patrolman Patrolman Patrolman Patrolman Patrolman Patrolman Patrolman Patrolman Patrolman Patrolman Patrolman Patrolman Patrolman Patrolman Patrolman Patrolman Patrolman Patrolman Patrolman Patrolman Patrolman Patrolman Patrolman Patrolman Patrolman Patrolman Patrolman Patrolman Patrolman Patrolman Patrolman Patrolman Patrolman Patrolman Patrolman Patrolman Patrolman Patrolman Patrolman Patrolman Patrolman Patrolman Patrolman Patrolman Patrolman Patrolman Patrolman Patrolman Patrolman Patrolman Patrolman Patrolman Patrolman Patrolman Patrolman Patrolman Patrolman Patrolman Patrolman Patrolman Patrolman Patrolman Patrolman Patrolman Patrolman Patrolman Patrolman Patrolman Patrolman Patrolman Patrolman Patrolman Patrolman Patrolman Patrolman Patrolman Patrolman Patrolman Patrolman Patrolman Patrolman Patrolman Patrolman Patrolman Patrolman Patrolman Patrolman Patrolman Patrolman Patrolman Patrolman Patrolman Patrolman Patrolman Patrolman Patrolman Patrolman Patrolman Patrolman Patrolman Patrolman Patrolman Patrolman Patrolman Patrolman Patrolman Patrolman Patrolman Patrolman Patrolman Patrolman Patrolman Patrolman Patrolman Patrolman Patrolman Patrolman Patrolman Patrolman Patrolman Patrolman Patrolman Patrolman Patrolman Patrolman Patrolman Patrolman Patrolman Patrolman Patrolman Patrolman Patrolman Patrolman Patrolman Patrolman Patrolman Patrolman Patrolman Patrolman Patrolman Patrolman Patrolman Patrolman Patrolman Patrolman Patrolman Patrolman Patrolman Patrolman Patrolman Patrolman Patrolman Patrolman Patrolman Patrolman Patrolman Patrolman Patrolman Patrolman	35.00 35.00 35.00 35.00 35.00 35.00 35.00 35.00 35.00 35.00 510.00 535.00 535.00 535.00 535.00 535.00 535.00 535.00 535.00 535.00 535.00 535.00 535.00 535.00 535.00 535.00 535.00 535.00 535.00 535.00 535.00 535.00 535.00 535.00 535.00 535.00 535.00 535.00 535.00 535.00 535.00 535.00 535.00 535.00 535.00 535.00 535.00 535.00 535.00 535.00 535.00 535.00 535.00 535.00 535.00 535.00 535.00 535.00 535.00 535.00 535.00 535.00 535.00 535.00 535.00 535.00 535.00 535.00 535.00 535.00 535.00 535.00 535.00 535.00 535.00 535.00 535.00 535.00 535.00 535.00 535.00 535.00 535.00 535.00 535.00 535.00 535.00 535.00 535.00 535.00 535.00 535.00 535.00 535.00 535.00 535.00 535.00 535.00 535.00 535.00 535.00 535.00 535.00 535.00 535.00 535.00 535.00 535.00 535.00 535.00 535.00 535.00 535.00 535.00 535.00 535.00 535.00 535.00 535.00 535.00 535.00 535.00 535.00 535.00 535.00 535.00 535.00 535.00 535.00 535.00 535.00 535.00 535.00 535.00 535.00 535.00 535.00 535.00 535.00 535.00 535.00 535.00 535.00 535.00 535.00 535.00 535.00 535.00 535.00 535.00 535.00 535.00 535.00 535.00 535.00 535.00 535.00 535.00 535.00 535.00 535.00 535.00 535.00 535.00 535.00 535.00 535.00 535.00 535.00 535.00 535.00 535.00 535.00 535.00 535.00 535.00 535.00 535.00 535.00 535.00 535.00 535.00 535.00 535.00 535.00 535.00 535.00 535.00 535.00 535.00 535.00 535.00 535.00 535.00 535.00 535.00 535.00 535.00 535.00 535.00 535.00 535.00 535.00 535.00 535.00 535.00 535.00 535.00 535.00 535.00 535.00 535.00 535.00 535.00 535.00 535.00 535.00 535.00 535.00 535.00 535.00 535.00 535.00 535.00 535.00 535.00 535.00 535.00 535.00 535.00 535.00 535.00 535.00 535.00 535.00 535.00 535.00 535.00 535.00 535.00 535.00 535.00 535.00 535.00 535.00 535.00 535.00 535.00 535.00 535.00 535.00 535.00 535.00 535.00 535.00 535.00 535.00
David Minnich R. L. Monger Patrolman Pred Paul Patrolman Poster Phillips Patrolman Patrolman Poster Phillips Patrolman Poster Phillips Patrolman Poster Phillips Patrolman Poster Phillips Patrolman Poster Phillips Patrolman Patrolman Patrolman Pouglas Rutherford Patrolman Pred Stafford Patrolman Patrolman Patrolman Patrolman Patrolman Patrolman Patrolman Patrolman Patrolman Patrolman Patrolman Patrolman Patrolman Patrolman Patrolman Patrolman Patrolman Patrolman Patrolman Patrolman Patrolman Patrolman Patrolman Patrolman Patrolman Patrolman Patrolman Patrolman Patrolman Patrolman Patrolman Pohn White Patrolman Patrolman Patrolman Patrolman Pobn White Patrolman Patrolman Pobn White Patrolman Pocess Server Court Officer Claude Kersey Court Officer Claude Kersey Process Server Process Server Process Server Process Server Process Server Process Server Process Server Process Server Process Server Process Server Process Server Process Server Process Server Process Server Process Server Process Server Process Server Process Server Process Server Process Server Process Server Process Server Process Server Process Server Process Server Process Server Process Server Process Server Process Server Process Server Process Server Process Server Process Server Process Server Process Server Process Server Process Server Process Server Process Server Process Server Process Server Process Server Process Server Process Server Process Server Process Server Process Server Process Server Process Server Process Server Process Server Process Server Process Server Process Server Process Server Process Server Process Server Process Server Process Server Process Server Process Server Process Server Process Server Process Server Process Server Process Server Process Server Process Server Process Server Process Server Process Server Process Server Process Server Process Server Process Server Process Server Process Server Process Server Process Server Process Server	35.00 35.00 35.00 35.00 35.00 35.00 35.00 35.00 35.00 35.00 510.00 535.00 535.00 535.00 535.00 535.00 535.00 535.00 535.00 535.00 535.00 535.00 535.00 535.00 535.00 535.00 535.00 535.00 535.00 535.00 535.00 535.00 535.00 535.00 535.00 535.00 535.00 535.00 535.00 535.00 535.00 535.00 535.00 535.00 535.00 535.00 535.00 535.00 535.00 535.00 535.00 535.00 535.00 535.00 535.00 535.00 535.00 535.00 535.00 535.00 535.00 535.00 535.00 535.00 535.00 535.00 535.00 535.00 535.00 535.00 535.00 535.00 535.00 535.00 535.00 535.00 535.00 535.00 535.00 535.00 535.00 535.00 535.00 535.00 535.00 535.00 535.00 535.00 535.00 535.00 535.00 535.00 535.00 535.00 535.00 535.00 535.00 535.00 535.00 535.00 535.00 535.00 535.00 535.00 535.00 535.00 535.00 535.00 535.00 535.00 535.00 535.00 535.00 535.00 535.00 535.00 535.00 535.00 535.00 535.00 535.00 535.00 535.00 535.00 535.00 535.00 535.00 535.00 535.00 535.00 535.00 535.00 535.00 535.00 535.00 535.00 535.00 535.00 535.00 535.00 535.00 535.00 535.00 535.00 535.00 535.00 535.00 535.00 535.00 535.00 535.00 535.00 535.00 535.00 535.00 535.00 535.00 535.00 535.00 535.00 535.00 535.00 535.00 535.00 535.00 535.00 535.00 535.00 535.00 535.00 535.00 535.00 535.00 535.00 535.00 535.00 535.00 535.00 535.00 535.00 535.00 535.00 535.00 535.00 535.00 535.00 535.00 535.00 535.00 535.00 535.00 535.00 535.00 535.00 535.00 535.00 535.00 535.00 535.00 535.00 535.00 535.00 535.00 535.00 535.00 535.00 535.00 535.00 535.00 535.00 535.00 535.00 535.00 535.00 535.00 535.00 535.00 535.00 535.00 535.00 535.00 535.00 535.00 535.00 535.00 535.00 535.00 535.00 535.00 535.00 535.00 535.00 535.00 535.00 535.00 535.00 535.00 535.00 535.00 535.00 535.00 535.00 535.00 535.00 535.00 535.00 535.00 535.00 535.00 535.00 535.00 535.00 535.00 535.00 535.00 535.00 535.00
R. L. Monger Pared Paul Pated Paul Wm. E. Peace Patrolman Foster Phillips Patrolman Patrolman Patrolman Poster Phillips Patrolman Patrolman Patrolman Patrolman Patrolman Patrolman Patrolman Patrolman Patrolman Patrolman Patrolman Patrolman Patrolman Patrolman Patrolman Patrolman Patrolman Patrolman Patrolman Patrolman Patrolman Patrolman Patrolman Patrolman Patrolman Patrolman Patrolman Patrolman Patrolman Patrolman Patrolman Patrolman Patrolman Patrolman Patrolman Patrolman Patrolman Patrolman Patrolman Patrolman Patrolman Patrolman Patrolman Patrolman Patrolman Patrolman Patrolman Poe Bush Patrolman Patrolman Patrolman Patrolman Patrolman Poe Bush Patrolman Patrolman Patrolman Patrolman Patrolman Poe Bush Patrolman Patrolman Patrolman Patrolman Patrolman Patrolman Patrolman Patrolman Patrolman Patrolman Patrolman Patrolman Patrolman Patrolman Patrolman Patrolman Patrolman Patrolman Patrolman Patrolman Patrolman Patrolman Patrolman Patrolman Patrolman Patrolman Patrolman Patrolman Patrolman Patrolman Patrolman Patrolman Patrolman Patrolman Patrolman Patrolman Patrolman Patrolman Patrolman Patrolman Patrolman Patrolman Patrolman Patrolman Patrolman Patrolman Patrolman Patrolman Patrolman Patrolman Patrolman Patrolman Patrolman Patrolman Patrolman Patrolman Patrolman Patrolman Patrolman Patrolman Patrolman Patrolman Patrolman Patrolman Patrolman Patrolman Patrolman Patrolman Patrolman Patrolman Patrolman Patrolman Patrolman Patrolman Patrolman Patrolman Patrolman Patrolman Patrolman Patrolman Patrolman Patrolman Patrolman Patrolman Patrolman Patrolman Patrolman Patrolman Patrolman Patrolman Patrolman Patrolman Patrolman Patrolman Patrolman Patrolman Patrolman Patrolman Patrolman Patrolman Patrolman Patrolman Patrolman Patrolman Patrolman Patrolman Patrolman Patrolman Patrolman Patrolman Patrolman Patrolman Patrolman Patrolman Patrolman Patrolman Patrolman Patrolman Patrolman Patrolman Patrolman Patrolman Patrolman Patrolman Patrolman Patrolman Patrolman Patrolman Patrolman Patrolman Patrolman Patrolman Patrolman	35.00 35.00 35.00 35.00 35.00 35.00 35.00 35.00 35.00 35.00 35.00 35.00 35.00 35.00 35.00 35.00 35.00 35.00 35.00 35.00 35.00 35.00 35.00 35.00 35.00 35.00 35.00 35.00 35.00 35.00 35.00 35.00 35.00 35.00 35.00 35.00 35.00 35.00 35.00 35.00 35.00 35.00 35.00 35.00 35.00 35.00 35.00 35.00 35.00 35.00 35.00 35.00 35.00 35.00 35.00 35.00 35.00 35.00 35.00 35.00 35.00 35.00 35.00 35.00 35.00 35.00 35.00 35.00 35.00 35.00 35.00 35.00 35.00 35.00 35.00 35.00 35.00 35.00 35.00 35.00 35.00 35.00 35.00 35.00 35.00 35.00 35.00 35.00 35.00 35.00 35.00 35.00 35.00 35.00 35.00 35.00 35.00 35.00 35.00 35.00 35.00 35.00 35.00 35.00 35.00 35.00 35.00 35.00 35.00 35.00 35.00 35.00 35.00 35.00 35.00 35.00 35.00 35.00 35.00 35.00 35.00 35.00 35.00 35.00 35.00 35.00 35.00 35.00 35.00 35.00 35.00 35.00 35.00 35.00 35.00 35.00 35.00 35.00 35.00 35.00 35.00 35.00 35.00 35.00 35.00 35.00 35.00 35.00 35.00 35.00 35.00 35.00 35.00 35.00 35.00 35.00 35.00 35.00 35.00 35.00 35.00 35.00 35.00 35.00 35.00 35.00 35.00 35.00 35.00 35.00 35.00 35.00 35.00 35.00 35.00 35.00 35.00 35.00 35.00 35.00 35.00 35.00 35.00 35.00 35.00 35.00 35.00 35.00 35.00 35.00 35.00 35.00 35.00 35.00 35.00 35.00 35.00 35.00 35.00 35.00 35.00 35.00 35.00 35.00 35.00 35.00 35.00 35.00 35.00 35.00 35.00 35.00 35.00 35.00 35.00 35.00 35.00 35.00 35.00 35.00 35.00 35.00 35.00 35.00 35.00 35.00 35.00 35.00 35.00 35.00 35.00 35.00 35.00 35.00 35.00 35.00 35.00 35.00 35.00 35.00 35.00 35.00 35.00 35.00 35.00 35.00 35.00 35.00 35.00 35.00 35.00 35.00 35.00 35.00 35.00 35.00 35.00 35.00 35.00 35.00 35.00 35.00 35.00 35.00 35.00 35.00 35.00 35.00 35.00 35.00 35.00 35.00 35.00 35.00 35.00 35.00 35.00 35.00 35.00 35.00 35.00 35.00 35.00 35.00 35.00 35.00 35.00 35.00 35.00 35.00 35.00 35.00 35
Wm. E. Peace Patrolman  Froster Phillips Patrolman  Foster Phillips Patrolman  Fomas Ratledge Patrolman  Randall Rich Patrolman  Fouglas Rutherford Patrolman  Fred Stafford Patrolman  Fred Stafford Patrolman  Forady Smith Patrolman  J. Harvey Steele Patrolman  Milton Trotter Patrolman  Milton Trotter Patrolman  Willie Turner Patrolman  F. A. Wilson Patrolman  Jomes Wilken Patrolman  John White Patrolman  John White Patrolman  John White Patrolman  James Uardy Patrolman  Glenn Broyles Court Officer  Claude Kersey Court Officer  Claude Kersey Court Officer  Claude Kersey Process Server  Wm. F. Drow Process Server  Bryant Turner Process Server  Bryant Turner Process Server  Donald Allan Special Officer  Jack Bellew Special Officer	335.00 335.00 335.00 335.00 335.00 3495.00 3495.00 3510.00 3510.00 355.00 355.00 355.00 355.00 355.00 355.00 355.00 355.00 355.00 355.00 355.00 360.00 360.00 360.00 360.00 360.00 360.00 360.00 360.00 360.00 360.00 360.00 360.00 360.00 360.00 360.00 360.00 360.00 360.00 360.00 360.00 360.00 360.00 360.00 360.00 360.00 360.00 360.00 360.00 360.00 360.00 360.00 360.00 360.00 360.00 360.00 360.00 360.00 360.00 360.00 360.00 360.00 360.00 360.00 360.00 360.00 360.00 360.00 360.00 360.00 360.00 360.00 360.00 360.00 360.00 360.00 360.00 360.00 360.00 360.00 360.00 360.00 360.00 360.00 360.00 360.00 360.00 360.00 360.00 360.00 360.00 360.00 360.00 360.00 360.00 360.00 360.00 360.00 360.00 360.00 360.00 360.00 360.00 360.00 360.00 360.00 360.00 360.00 360.00 360.00 360.00 360.00 360.00 360.00 360.00 360.00 360.00 360.00 360.00 360.00 360.00 360.00 360.00 360.00 360.00 360.00 360.00 360.00 360.00 360.00 360.00 360.00 360.00 360.00 360.00 360.00 360.00 360.00 360.00 360.00 360.00 360.00 360.00 360.00 360.00 360.00 360.00 360.00 360.00 360.00 360.00 360.00 360.00 360.00 360.00 360.00 360.00 360.00 360.00 360.00 360.00 360.00 360.00 360.00 360.00 360.00 360.00 360.00 360.00 360.00 360.00 360.00 360.00 360.00 360.00 360.00 360.00 360.00 360.00 360.00 360.00 360.00 360.00 360.00 360.00 360.00 360.00 360.00 360.00 360.00 360.00 360.00 360.00 360.00 360.00 360.00 360.00 360.00 360.00 360.00 360.00 360.00 360.00 360.00 360.00 360.00 360.00 360.00 360.00 360.00 360.00 360.00 360.00 360.00 360.00 360.00 360.00 360.00 360.00 360.00 360.00 360.00 360.00 360.00 360.00 360.00 360.00 360.00 360.00 360.00 360.00 360.00 360.00 360.00 360.00 360.00 360.00 360.00 360.00 360.00 360.00 360.00 360.00 360.00 360.00 360.00 360.00 360.00 360.00 360.00 360.00 360.00 360.00 360.00 360.00 360.00 36
Ervin O. Partridge Patrolman  Foster Phillips Patrolman  Thomas Ratledge Patrolman  Randall Rich Patrolman  Douglas Rutherford Patrolman  Fred Stafford Patrolman  Thurman Stamps Patrolman  Grady Smith Patrolman  J. Harvey Steele Patrolman  Donald Thompson Patrolman  Milton Trotter Patrolman  Chester Westfield Patrolman  James Wilken Patrolman  F. A. Wilson Patrolman  John White Patrolman  Joe Bush Patrolman  James Lardy Patrolman  James Lardy Patrolman  Glenn Broyles Court Officer  Claude Kersey Court Officer  Claude Kersey Process Server  Wm. F. Drow Process Server  Bryant Turner Process Server  Donald Allen Special Officer  Jack Bellew Special Officer  Special Officer  Jack Bellew	335.00 335.00 335.00 350.00 310.00 350.00 350.00 350.00 350.00 350.00 350.00 350.00 350.00 350.00 350.00 350.00 350.00 350.00 350.00 350.00 350.00 350.00 350.00 350.00 350.00 350.00 350.00 350.00 350.00 350.00 350.00 350.00 350.00 350.00 350.00 350.00 350.00 350.00 350.00 350.00 350.00 350.00 350.00 350.00 350.00 350.00 350.00 350.00 350.00 350.00 350.00 350.00 350.00 350.00 350.00 350.00 350.00 350.00 350.00 350.00 350.00 350.00 350.00 350.00 350.00 350.00 350.00 350.00 350.00 350.00 350.00 350.00 350.00 350.00 350.00 350.00 350.00 350.00 350.00 350.00 350.00 350.00 350.00 350.00 350.00 350.00 350.00 350.00 350.00 350.00 350.00 350.00 350.00 350.00 350.00 350.00 350.00 350.00 350.00 350.00 350.00 350.00 350.00 350.00 350.00 350.00 350.00 350.00 350.00 350.00 350.00 350.00 350.00 350.00 350.00 350.00 350.00 350.00 350.00 350.00 350.00 350.00 350.00 350.00 350.00 350.00 350.00 350.00 350.00 350.00 350.00 350.00 350.00 350.00 350.00 350.00 350.00 350.00 350.00 350.00 350.00 350.00 350.00 350.00 350.00 350.00 350.00 350.00 350.00 350.00 350.00 350.00 350.00 350.00 350.00 350.00 350.00 350.00 350.00 350.00 350.00 350.00 350.00 350.00 350.00 350.00 350.00 350.00 350.00 350.00 350.00 350.00 350.00 350.00 350.00 350.00 350.00 350.00 350.00 350.00 350.00 350.00 350.00 350.00 350.00 350.00 350.00 350.00 350.00 350.00 350.00 350.00 350.00 350.00 350.00 350.00 350.00 350.00 350.00 350.00 350.00 350.00 350.00 350.00 350.00 350.00 350.00 350.00 350.00 350.00 350.00 350.00 350.00 350.00 350.00 350.00 350.00 350.00 350.00 350.00 350.00 350.00 350.00 350.00 350.00 350.00 350.00 350.00 350.00 350.00 350.00 350.00 350.00 350.00 350.00 350.00 350.00 350.00 350.00 350.00 350.00 350.00 350.00 350.00 350.00 350.00 350.00 350.00 350.00 350.00 350.00 350.00 350.00 350.00 350.00 350.00
Foster Phillips Patrolman Thomas Ratledge Randall Rich Patrolman Patrolman Patrolman Patrolman Fred Stafford Patrolman Patrolman Fred Stafford Patrolman Patrolman Grady Smith J. Harvey Steele Patrolman Patrolman Patrolman Patrolman Patrolman Patrolman Patrolman Patrolman Patrolman Patrolman Patrolman Patrolman Patrolman Patrolman Patrolman Patrolman James Wilken Patrolman Patrolman John White Patrolman John White Patrolman Joe Bush Patrolman Joe Bush Patrolman Jomes Hardy Court Officer Claude Kersey Court Officer Claude Kersey Process Server Wm. F. Drow Process Server Process Server Pryant Turner Process Server Process Server Ponald Allen W. Frank Clark Poecial Officer Special Officer	\$10.00 \$35.00 \$95.00 \$10.00 \$10.00 \$35.00 \$35.00 \$35.00 \$35.00 \$35.00 \$35.00 \$35.00 \$35.00 \$35.00 \$35.00 \$35.00 \$40.00 \$460.00 \$460.00
Thomas Ratledge Patrolman Randall Rich Patrolman Douglas Rutherford Patrolman Fred Stafford Patrolman Thurman Stamps Patrolman J. Harvey Steele Patrolman Donald Thompson Patrolman Milton Trotter Patrolman Willie Turner Patrolman James Wilken Patrolman John White Patrolman John White Patrolman Joe Bush Patrolman James Hardy Court Officer Claude Kersey Court Officer M. J. Dompsey Process Server Mm. F. Drew Process Server Donald Allen W. Frank Clark Jack Bellew Special Officer Special Officer Special Officer Jack Bellew Special Officer	535.00 510.00 510.00 535.00 535.00 535.00 535.00 535.00 535.00 525.00 70.00 535.00 140.00 210.00 535.00 460.00 460.00
Douglas Rutherford Patrolman Fred Stafford Patrolman France Stamps Patrolman France Stamps Patrolman France Stamps Patrolman France Stamps Patrolman France Stamps Patrolman J. Harvey Steele Patrolman Fred Stafford Patrolman Fred Stamps Patrolman Fred Stamps Patrolman Fred Stamps Patrolman Fred Stamps Patrolman Fred Stamps Patrolman Fred Stamps Patrolman Fred Stamps Fred Stamps Patrolman Fred Stamps Fred Stamps Fred Stamps Fred Stamps Fred Stamps Fred Stamps Fred Stamps Fred Stamps Fred Stamps Fred Stamps Fred Stamps Fred Stamps Fred Stamps Fred Stamps Fred Stamps Fred Stamps Fred Stamps Fred Stamps Fred Stamps Fred Stamps Fred Stamps Fred Stamps Fred Stamps Fred Stamps Fred Stamps Fred Stamps Fred Stamps Fred Stamps Fred Stamps Fred Stamps Fred Stamps Fred Stamps Fred Stamps Fred Stamps Fred Stamps Fred Stamps Fred Stamps Fred Stamps Fred Stamps Fred Stamps Fred Stamps Fred Stamps Fred Stamps Fred Stamps Fred Stamps Fred Stamps Fred Stamps Fred Stamps Fred Stamps Fred Stamps Fred Stamps Fred Stamps Fred Stamps Fred Stamps Fred Stamps Fred Stamps Fred Stamps Fred Stamps Fred Stamps Fred Stamps Fred Stamps Fred Stamps Fred Stamps Fred Stamps Fred Stamps Fred Stamps Fred Stamps Fred Stamps Fred Stamps Fred Stamps Fred Stamps Fred Stamps Fred Stamps Fred Stamps Fred Stamps Fred Stamps Fred Stamps Fred Stamps Fred Stamps Fred Stamps Fred Stamps Fred Stamps Fred Stamps Fred Stamps Fred Stamps Fred Stamps Fred Stamps Fred Stamps Fred Stamps Fred Stamps Fred Stamps Fred Stamps Fred Stamps Fred Stamps Fred Stamps Fred Stamps Fred Stamps Fred Stamps Fred Stamps Fred Stamps Fred Stamps Fred Stamps Fred Stamps Fred Stamps Fred Stamps Fred Stamps Fred Stamps Fred Stamps Fred Stamps Fred Stamps Fred Stamps Fred Stamps Fred Stamps Fred Stamps Fred Stamps Fred Stamps Fred Stamps Fred Stamps Fred Stamps Fred Stamps Fred Stamps Fred Stamps Fred Stamps Fred Stamps Fred Stamps Fred Stamps Fred Stamps Fred Stamps Fred Stamps Fred Stamps Fred Stamps Fred Stamps Fred Stamps Fred Stamps Fred Stamps Fred Stamps Fred Stamps Fred Stamps	495.00 510.00 510.00 535.00 535.00 535.00 535.00 535.00 535.00 525.00 140.00 210.00 535.00 535.00 460.00 460.00
Fred Stafford Fred Stafford Patrolman Fred Stafford Patrolman Patrolman Frady Smith J. Harvey Steele Patrolman Patrolman Patrolman Patrolman Patrolman Patrolman Patrolman Patrolman Patrolman Patrolman Patrolman Patrolman Patrolman Patrolman Patrolman Patrolman Patrolman Patrolman Patrolman Patrolman Patrolman Patrolman Patrolman Patrolman Patrolman Patrolman Patrolman Patrolman Patrolman Patrolman Court Officer Claude Kersey Patrolman Court Officer Claude Kersey Process Server Process Server Process Server Process Server Process Server Process Server Process Server Process Server Process Server Process Server Process Server Process Server Process Server Process Server Process Server Process Server Process Server Process Server Process Server Process Server Process Server Process Server Process Server Process Server Process Server Process Server Process Server Process Server Process Server Process Server Process Server Process Server Process Server Process Server Process Server Process Server Process Server Process Server Process Server Process Server Process Server Process Server Process Server Process Server Process Server Process Server Process Server Process Server Process Server Process Server Process Server Process Server Process Server Process Server Process Server Process Server Process Server Process Server Process Server Process Server Process Server Process Server Process Server Process Server Process Server Process Server Process Server Process Server Process Server Process Server Process Server Process Server Process Server Process Server Process Server Process Server Process Server Process Server Process Server Process Server	510.00 510.00 510.00 535.00 535.00 535.00 535.00 525.00 70.00 535.00 140.00 210.00 535.00 535.00 460.00 460.00
Thurman Stamps Patrolman Grady Smith Patrolman J. Harvey Steele Patrolman Donald Thompson Patrolman Milton Trotter Patrolman Willie Turner Patrolman Chester Westfield Patrolman James Wilken Patrolman John White Patrolman John White Patrolman Joe Bush Patrolman Joe Bush Patrolman Jomes Hardy Patrolman Glenn Broyles Court Officer Claude Kersey Court Officer Claude Kersey Process Server Wm. F. Drow Process Server Bryant Turner Process Server Donald Allen Special Officer Jack Bellew Special Officer	510.00 195.00 535.00 535.00 535.00 535.00 525.00 70.00 535.00 140.00 210.00 535.00 535.00 640.00 460.00
Grady Smith  J. Harvey Steele  Donald Thompson  Milton Trotter  Willie Turner  Chester Westfield  James Wilken  F. A. Wilson  John White  Bill Uren  Joe Bush  James Ilardy  Glenn Broyles  Claude Kersey  H. R. Jong  A. L. Dempsey  Wm. F. Draw  James G. Holder  Bryant Turner  Donald Allen  Jertolman  Patrolman  Patrolman  Patrolman  Fatrolman  Court Officer  Court Officer  Court Officer  Process Server  Process Server  Process Server  Process Server  Process Server  Donald Allen  W. Frank Clark  Jack Bellew  Special Officer  Special Officer  Special Officer	535.00 510.00 535.00 535.00 535.00 70.00 535.00 140.00 210.00 535.00 535.00 460.00 460.00
J. Harvey Steele  Donald Thompson  Milton Trotter  Willie Turner  Chester Westfield  James Wilken  F. A. Wilson  John White  Bill Uren  Joe Bush  James Hardy  Glenn Broyles  Claude Kersey  H. R. Long  A. L. Dempsey  Wm. F. Drew  James G. Holder  Bryant Turner  Donald Allen  Donald Bollew  Patrolman  Patrolman  Patrolman  Patrolman  Court Officer  Court Officer  Court Officer  Process Server  Process Server  Process Server  Process Server  Special Officer  Special Officer  Jack Bellew  Special Officer	510.00 535.00 535.00 535.00 525.00 70.00 535.00 140.00 210.00 535.00 535.00 460.00 460.00
Donald Thompson  Milton Trotter  Willie Turner  Chester Westfield  James Wilken  F. A. Wilson  John White  Bill Uren  Joe Bush  James Hardy  Glenn Broyles  Claude Kersey  H. R. Long  A. L. Dempsey  Wm. F. Draw  James G. Holder  Bryant Turner  Donald Allen  Milton Trotter  Patrolman  Patrolman  Patrolman  Patrolman  Court Officer  Court Officer  Court Officer  Process Server  Process Server  Process Server  Process Server  Process Server  Process Server  Special Officer  W. Frank Clark  Jack Ballew  Patrolman  Patrolman  Patrolman  Patrolman  Patrolman  Patrolman  Patrolman  Patrolman  Patrolman  Patrolman  Patrolman  Patrolman  Patrolman  Patrolman  Patrolman  Patrolman  Patrolman  Patrolman  Patrolman  Patrolman  Patrolman  Patrolman  Patrolman  Patrolman  Patrolman  Patrolman  Patrolman  Patrolman  Patrolman  Patrolman  Patrolman  Patrolman  Patrolman  Patrolman  Patrolman  Patrolman  Patrolman  Patrolman  Patrolman  Patrolman  Patrolman  Patrolman  Patrolman  Patrolman  Patrolman  Patrolman  Patrolman  Patrolman  Patrolman  Patrolman  Patrolman  Patrolman  Patrolman  Patrolman  Patrolman  Patrolman  Patrolman  Patrolman  Patrolman  Patrolman  Patrolman  Patrolman  Patrolman  Patrolman  Patrolman  Patrolman  Patrolman  Patrolman  Patrolman  Patrolman  Patrolman  Patrolman  Patrolman  Patrolman  Patrolman  Patrolman  Patrolman  Patrolman  Patrolman  Patrolman  Patrolman  Patrolman  Patrolman  Patrolman  Patrolman  Patrolman  Patrolman  Patrolman  Patrolman  Patrolman  Patrolman  Patrolman  Patrolman  Patrolman  Patrolman  Patrolman  Patrolman  Patrolman  Patrolman  Patrolman  Patrolman  Patrolman  Patrolman  Patrolman  Patrolman  Patrolman  Patrolman  Patrolman  Patrolman  Patrolman  Patrolman  Patrolman  Patrolman  Patrolman  Patrolman  Patrolman  Patrolman  Patrolman  Patrolman  Patrolman  Patrolman  Patrolman  Patrolman  Patrolman  Patrolman  Patrolman  Patrolman  Patrolman  Patrolman  Patrolman  Patrolman  Patrolman  Patrolman  Patrolman  Patrolman  Patrolman  Patrolman  Patrolman  Patrolman  Patrolman  Pa	535.00 535.00 535.00 70.00 535.00 140.00 210.00 535.00 535.00 535.00 460.00
Willie Turner Willie Turner Chester Westfield James Wilken F. A. Wilson John White Bill Uren Joe Bush James Hardy Glenn Broyles Claude Kersey H. R. Long A. L. Dempsey Wm. F. Drew James G. Holder Bryant Turner Donald Allen Willie Turner Patrolman Patrolman Patrolman Patrolman Patrolman Court Officer Court Officer Court Officer Process Server Process Server Process Server Server Donald Allen Special Officer Jack Bellew Special Officer	535.00 535.00 525.00 70.00 535.00 140.00 210.00 535.00 535.00 460.00 460.00
Chester Westfield Patrolman  James Wilken Patrolman  F. A. Wilson patrolman  John White Patrolman  Joe Bush Patrolman  James Hardy Patrolman  Glenn Broyles Court Officer  Claude Kersey Court Officer  Claude Kersey Process Server  Mm. F. Drew Process Server  James G. Holder Process Server  Bryant Turner Process Server  Donald Allen Special Officer  Jack Bellew Special Officer	535.00 535.00 70.00 535.00 140.00 210.00 535.00 535.00 535.00 460.00 460.00
James Wilken F. A. Wilson John White Bill Uren Joe Bush James Hardy Glenn Broyles Claude Kersey H. R. Jong A. L. Dempsey Wm. F. Drew James G. Holder Bryant Turner Donald Allen W. Frank Clark Jack Bellew Patrolman Patrolman Patrolman Court Officer Court Officer Court Officer Fatrolman Patrolman P	535.00 70.00 535.00 140.00 210.00 535.00 535.00 535.00 460.00 460.00
F. A. Wilson John White Bill Uren Joe Bush James Hardy Glenn Broyles Claude Kersey H. R. Long A. L. Dempsey Wm. F. Drew James G. Holder Bryant Turner Donald Allen W. Frank Clark Jack Bellew Patrolman Patrolman Court Officer Court Officer Court Officer Fatrolman Patrolman Patr	70.00 535.00 140.00 210.00 535.00 535.00 460.00 460.00
John White Patrolman Bill Uren Patrolman Joe Bush Patrolman James Hardy Patrolman Glenn Broyles Court Officer Claude Kersey Court Officer H. R. Jong Court Officer A. L. Dempsey Process Server Wm. F. Drew Process Server James G. Holder Process Server Donald Allen Special Officer W. Frank Clark Special Officer Jack Bellew Special Officer	535.00 140.00 210.00 535.00 535.00 460.00 460.00
Bill Uren  Joe Bush  James Hardy  Glenn Broyles  Claude Kersey  H. R. Long  A. L. Dempsey  Wm. F. Drew  James G. Holder  Bryant Turner  Donald Allen  W. Frank Clark  Jack Bellew  Patrolman  Patrolman  Patrolman  Court Officer  Court Officer  Court Officer  Fourt Officer  Court Officer  Server  Frocess Server  Process Server  Frocess Server  Special Officer  Special Officer  Special Officer	140.00 210.00 535.00 535.00 535.00 460.00 460.00
James Hardy Glenn Broyles Claude Kersey H. R. Hong Court Officer Court Officer Court Officer Court Officer Court Officer Court Officer Frocess Server Frocess Server Frocess Server Frocess Server Frocess Server Frocess Server Frocess Server Frocess Server Frocess Server Frocess Server Frocess Server Frocess Server Frocess Server Frocess Server Frocess Server Frocess Server Frocess Server Frocess Server Frocess Server Frocess Server Frocess Server Frocess Server Frocess Server Frocess Server Frocess Server Frocess Server Frocess Server Frocess Server Frocess Server Frocess Server Frocess Server Frocess Server Frocess Server Frocess Server Frocess Server Frocess Server Frocess Server Frocess Server Frocess Server Frocess Server Frocess Server Frocess Server Frocess Server Frocess Server Frocess Server Frocess Server Frocess Server Frocess Server Frocess Server Frocess Server Frocess Server Frocess Server Frocess Server Frocess Server Frocess Server Frocess Server Frocess Server Frocess Server Frocess Server Frocess Server Frocess Server Frocess Server Frocess Server Frocess Server Frocess Server Frocess Server Frocess Server Frocess Server Frocess Server Frocess Server Frocess Server Frocess Server Frocess Server Frocess Server Frocess Server Frocess Server Frocess Server Frocess Server Frocess Server Frocess Server Frocess Server Frocess Server Frocess Server Frocess Server	210.00 535.00 535.00 535.00 460.00 460.00
Glenn Broyles Claude Kersey Claude Kersey Court Officer Claude Kersey Court Officer Claude Kersey Court Officer Court Officer Court Officer Court Officer Court Officer Court Officer Court Officer Court Officer Court Officer Court Officer Court Officer Court Officer Court Officer Court Officer Court Officer Court Officer Court Officer Court Officer Court Officer Court Officer Court Officer Court Officer Court Officer Court Officer Court Officer Court Officer Court Officer Court Officer Court Officer Court Officer Court Officer Court Officer Court Officer Court Officer Court Officer Court Officer Court Officer Court Officer Court Officer Court Officer Court Officer Court Officer Court Officer Court Officer Court Officer Court Officer Court Officer Court Officer Court Officer Court Officer Court Officer Court Officer Court Officer Court Officer Court Officer Court Officer Court Officer Court Officer Court Officer Court Officer Court Officer Court Officer Court Officer Court Officer Court Officer Court Officer Court Officer Court Officer Court Officer Court Officer Court Officer Court Officer Court Officer Court Officer Court Officer Court Officer Court Officer Court Officer Court Officer Court Officer Court Officer Court Officer Court Officer Court Officer Court Officer Court Officer Court Officer Court Officer Court Officer Court Officer Court Officer Court Officer Court Officer Court Officer Court Officer Court Officer Court Officer Court Officer Court Officer Court Officer Court Officer Court Officer Court Officer Court Officer Court Officer Court Officer Court Officer Court Officer Court Officer Court Officer Court Officer Court Officer Court Officer Court Officer Court Officer Court Officer Court Officer Court Officer Court Officer Court Officer Court Officer Court Officer Court Officer Court Officer Court Officer Court Officer Court Officer Court Officer Court Officer Court Officer Court Officer Court Officer Court Officer Court Officer Court Officer Court Officer Court Officer Court Officer Court Officer Co	535.00 535.00 535.00 460.00 460.00
Claude Kersey Court Officer H. R. Hong Court Officer Court Officer Court Officer Process Server Frocess Server	535.00 535.00 460.00 460.00
H. R. Long Court Officer A. L. Dempsey Process Server Wm. F. Drew Process Server James G. Holder Process Server Bryant Turner Process Server Donald Allen Special Officer W. Frank Clark Special Officer Jack Bellew Special Officer	460.00 460.00 460.00
A. L. Dompsey  Wm. F. Drew  James G. Holder  Bryant Turner  Donald Allen  W. Frank Clark  Jack Bellew  Process Server  Process Server  Process Server  Server  Process Server  Process Server  Process Server  Server  Special Officer  Special Officer	460.00 460.00
James G. Holder Process Server  Bryant Turner Process Server  Donald Allen Special Officer  W. Frank Clark Special Officer  Jack Bellew Special Officer	460.00
Bryant Turner Process Server Donald Allen Special Officer W. Frank Clark Special Officer Jack Bellew Special Officer	
Donald Allen Special Officer W. Frank Clark Special Officer Jack Bellew Special Officer	460.00
W. Frank Clark Special Officer Jack Bellew Special Officer	70.00
Jack Ballew Special Officer	79.90
	70.00
Owen Burns Special Officer	70.00
Blake bullon	70.00 70.00
John R. Crawford Special Officer	70.00
Terry Carr Special Officer Wm. E. DoSha, Jr. Special Officer	70.00
Mitchell Durham Special Officer	70.00
W. H. Garner Special Officer	70.00
Wm. Graham Special Officer	70.00
Wallace Green Special Officer	35.00 70.00
Wm. A. Goodman Special Officer Special Officer	70.00
George Hixson Special Officer Special Officer  James T. Hudson Special Officer	79.00
R. W. Janaway Special Officer	70.00
Wayne Johnson Special Officer	70.00
John Lanham Special Officer	70.00
Kenneth Lee Special Officer	70.00 70.00
Mulvin Lovelady Special Officer Edward E. Robinson Special Officer	70.00
Edward E. Robinson Special Officer Leslie Satterfield Special Officer	79.00
Howard Shutters Special Officer	70.00
Luther Tilley Special Officer	70.00
A. J. Wilson Special Officer	70.00
Wm. Kay Special Officer (Janitor)	140.00 315.00
Robert Allen Special Officer (Janitor) John Allison Special Officer (Civil)	570.00
John Allison Special Officer (Civil) Harry Cooke Civil Officer	570.00
E. Jonah Harris Civil Officer	579.99
W. J. Moore Civil Officer	570.00
M. L. Prica Civil Officer	570.00
E. J. Solf Civil Officer	570.00
Shelton Swafford Civil Officer	570.00 570.00
Johnnie Wilhoite Civil Officer Harry Woddle, Sr. Civil Officer	570.00
Theodore Hyatte Civil Officer	570.00
Patrick C Hatfield Alcoholic Officer	520.00
56	5,620.00

OFFICE OF H. Q. Evett	, SHERIFF
HAMILTON COUNTY, TENNESS	010
FINANCIAL STATEMENT FOR MONTH OF December,	, 1970
Opening Cash Balance	<u>\$ 14,649.83</u>
Receipts:	h 000 ro
County—Misdemeanor Costs\$	4, 273.50
Waiting on Courts	1,184.00
Summoning Jurors	20 99/1 50
State—Felony Costs	20,884.50
Criminal Court—Fees	1,505.59
Criminal Court, Sessions Division—Fees.	573.79
Circuit Court—Fees	1,343.33
Circuit Court, Sessions Division—Fees	4,997.37
KKXXXXXXXXXXXXXXXXXXXXXXXXXXXXXXXXXXXX	s 230.50
Returning Prisoners	467.79
Boarding Federal Prisoners	1,000.00
Boarding City Prisoners	
Boarding Red Bank - White Oak Prisoners	298.50
Ex-Officio Allowance	37,500.00
Workhouse Cases	662.00
Serving Foreign Papers	<u> 185.50</u>
Serving Foreign Papers Miscellaneous Alcoholic Officers Salary	525.00
Pasc /U/Ck Warrent, McMinn. Co.	24.75
Atlanta Criu. Intell. Conference	8.49
Total Receipts	<u>\$ 75,764.61</u>
Total Available Cash	\$ 61,114.78
Disbursements:	
Salaries	56,059.28
Automobile Allowance	240.00
Provisions	2,896,73
Automobile Repairs	4,170,49
	29.14
Gas and Oil 研究研究研究型 Enforce School (2)	180.00
Karna Tabes	520.00
Office Expense	14.86
Office Expense	174-65
Sanitation Expense.	847.23
Returning Prisoners.	1.474.20
Radio Service Transfer & Tags for New Cars	46.00
Other Expense (Specify Below)	
Other Expense (Specify Below) Pa So J/Ck. Jarrant, JoMinn, Loraine Jones	24.75
Fleet Liebility Ins on Patrol Cars	3,368.53
Total Disbursements	\$ 70,039.86
Closing Cash Balance	\$ 8,925.08
Accounts Payable (See Detail Attached)	\$
Surplus or (Deficie)	
k/1	
Signed	Sheriff
Sworn to and subscribed to before me, this the	Sneriii
9 day of 9 2 19 7/	2
	med In Manage
	County Court Clerk
4 11	County Court Clerk

#### PAYROLL FOR: EMPLOYEE'S OF THE SHERIFF FOR THE MONTH OF DECEMBER, 1970

Fred Paul	Patrolman		535.00 535.00
Wm. E. Peace	Patrolman		428.06
Ervin O. Partridge	Patrolman Patrolman		535.00
Foster Phillips Thomas Ratledge	Patrolman		510.00
Randall Rich	Patrolman		410.22
Douglas Rutherford	Patrolman		495.00
Fred Stafford	Patrolman		510.00
Thurman Stamps	Patrolman		535.00
Grady Smith	Patrolman		495.00
J. Harvey Steels	Patrolman		535.00 267.50
Howard Shutters	Patrolman		510.00
Donald Thompson	Patrolman		535.00
Milton Trotter	Patrolman Patrolman		535.00
Willie Turner Chestor Wostfield	Patrolman		535.00
James Wilken	Patrolman		535.00
F. A. Wilson	Patrolman		535.00
John White	Patrolman		70.00
Bill Uren	Patrolman		535.00
Joe Bush	Patrolman		140.00
James Hardy	Patrolman		210.00
Glenn Broyles	Court Officer		535.00
Claude Kersey	Court Officer		535.00 535.00
H. R. Long	Court Officer Process Server	`	460.00
A. L. Dempsey	Process Server		460.00
Wm. F. Drew	Process Server	3	460.00
James G. Holder Bryant Turner	Process Server		460.00
Donald Allen	Special Officer		70.00
W. Frank Clark	Spacial Officer		70.00
Jack Ballew	Special Officer		70.00
James Brothers	Special Officer		70.00
Owen Burns	Special Officer		70.00
Blake Burton .	Special Officer		70.00
John R. Crawford	Special Officer		70.00
Terry Carr	Special Officer		. 70.00 70.00
Wm. E. DeSha, Jr.	Special Officer		70.00
Mitchell Durham	Special Officer Special Officer		70.00
W. H. Garner	Special Officer		70.00
Wallace Green Wm. A. Goodman	Spacial Officer		70.00
George Hiyson	Special Officer		70.00
James T. Hudson	Special Officer		70.00
R. W. Jonaway	Special Officer		70.00
Wayna Johnson	Special Officer		70.00
John Lanham	Special Officer		70.00
Kenneth Lee	Spectal Officer		70.00
Molvin Lovelady	Special Officer		79.09
Edward E. Robinson	Special Officer		70.00
Leslic Sattorfield	Special Officer		70.00 35.00
Howard Shutters	Special Officer		70.00
Luther Tilley	Special Officer Special Officer	(Janitor)	140.00
Wm. Kay Robert Allen	Special Officer	(Janitor)	315.00
John Allison	Civil Officer	(0000)	570.00
Harry Cocke	Civil Officer		570.00
E. Jonah Harris	Civil Officer		570.00
Theodore Hyatte	Civil Officer		570.00
W. J. Moore	Civil Officer		570.99
M. L. Price	Civil Officer		570.99
E. J. Salf	Civil Officer		570.00
Shelton Swafford	Civil Officer		570.00
Johnnie Wilhoite	Civil Officer		570.00
Harry Weddle, Sr.	Civil Officer		570.00
Pagrick C. Hatfield	Alcoholic Office	e X	530.00
			56,579.28

## PAYROLL FOR: EMPLOYEE'S OF THE SHERIFF FOR THE MONTH OF DECEMBER, 1970

H. O. Evatt	Sheriff	1,375.00 `
Frank Coulter	Chief Bookkeeper	635.00
Mary J. Schoolfield	Co-Ordinator '	450.00
Mary C. Sivley	Staff Secretary	510.00
Marguerite M. White	Ass't. Bookkeeper	535.00
Aubrey Haley	Utility Clerk	36 <b>5.</b> 00 435.00
Robert O'Dell	Dispatcher	435.00
Judith K. Rigler	Dispatcher Dispatcher	485.00
Louise Twyman Grover C. Fuller	Chief Jailer	535.00
Harry Bible	Jailer	515.00
Sammy L. Dave	Jailer	515.00
Robert L. Mowery	Jailer	515.00
Ralph Murphy	Jailer	500.00
Hemry L. Patterson	Jailer	500.00
Wiley Perkinson	Jailer	515.00 515.00
Shelby Rogers	Jailer Jailer	515.00
Young M. Thomas Harley Stoe	Jailer	500.00
Charlotte Bolden	Matron	365.00
Jewel Hardaway	Matron	365.00
Mary Hunter	Matron	. 140.00
Barbara J. Ward	Matron	140.00
Pauline Westbrooks	Matron	365.00
Edward J. Russell	Chief Deputy	875.00
A. L. McCullough	Ass't. Chicf Deptuy	605.00
Robert Cornish	Chi <b>@</b> f of Detectives Detective	660.00 570.00
Thomas Beavers . Earl H. Gant	Detective Detective	570.00
Stanley Lewis	Detective	570.00
Carl Locke	Detective	570.00
Wm. Landers	Detective	570.00
Wayne Mull	Dotective	570.00
Oscar McMillian	Detective	570.00
S. M. Nelson	Detective	570.00
Wm. Robbs	Detective Detective	570.00 570.00
Clarence Schroyer Max Schorne	Detective	570.00
C. L. Westbrooks	Detective	570.00
John D. Holt	Captain	600.00
Roy Hale	Captain	600.00
Wm. Robinson	Captain	600.00
James Arrowood	Patrol Sergeant	570.00
Thomas Farmer	Patrol Sergeant	570.00
Chas. J. Shelton Marion J. Wilkey	Patrol Sergeant Patrol Sergeant	570.00 - 570.00
Robert F. Burkhart	Patrolman	535.00
Austin L. Burns	Patrolman	535.00
Daniel E. Collins	Patrolman	510.00
Homer Dawson	Patrolman	485.00
Robert Davis	Patrolman	535.00
Chas. A. Dent	Patrolman	510.00
Buford Duggan	Patrolman	70.00
Andrew J. Ellis Dennis Huckaboe	Patrolman Patrolman	140.00 535.00
Clyde Hullander	Patrolman	535.00
Max V. Hilton	Patrolman	391.00
Sam James	Patrolman	535.00
Melvin K. Johnson	Patrolman	535.00
Thomas R. Johnson	Patrolman	535.00
Edward Kirkland	Patrolman	535.00
James O. Lane	Patrolman	535.00
Bobby J. Leamon Donald McCullough	Patrolman Patrolman	502.50 535.00
Flotcher D. Millor	Patrolman Patrolman	535.00
David Minnich	Patrolman	535.00
R. L. Monger	Patrolman	535.00

OFFICE OF H. Q. Evatt	, Sherifi	
HAMILTON COUNTY, TENNES	SSIDE	
FINANCIAL STATEMENT FOR MONTH OF October	, 19_70	<u>)                                    </u>
Opening Cash Balance		\$
Receipts:		
County—Misdemeanor Costs	\$ 3,326,25	
Waiting on Courts		
Summoning Jurors	0 120 25	
State—Felony Costs		
Criminal Court—Fees.	1,668.76	
Criminal Court, Sessions Division—Fees	594.27	
Circuit Court—Fees		
Circuit Court, Sessions Division—Fees		
CHARGO COMPONIES Soddy Daisy Prisoners		
Returning Prisoners		
Boarding Federal Prisoners		
Boarding City Prisoners		
Boarding Red Bank - White Oak Prisoners		
Ex-Officio Allowance		
Workhouse Cases		
Serving Foreign Papers Miscellaneous Speed, Warrant, Decherd, Tenn.		
Alcoholic Officer Salary	525 00	
Pass/Bad Ck. Warrant, McMinn, Co.	<u>525.00</u> _	
Total Receipts		\$60,692.77
Total Available Cash		
Disbursements:		
Salaries	56.907.50	
Automobile Allowance	240.00	
Provisions		
Automobile Repairs	<u>508.40</u>	
Gas and Oil	1.46	
Tires and Tubes	529.37	
TOPONOMY XXXVXXXXXXXXXXXXXXXXXXXXXXXXXXXXXXXXX		
Office Expense		
KNAMUNICANAMA Lisc. & Transfer on Patrol Car	9.50	
SEXHXIVAXXXXXXXXXXXXXXXXXXXXXXXXXXXXXXXXXX		
Returning Prisoners		
Radio Service	<u>835.63</u>	
Other Expense (Specify Below)	200.00	
Law Enforcement Train. School (2) Pass W/Ck./Warmant. McMinn. Co.	300.00	
	29.75	e60 0(n o-
Total DisbursementsClosing Cash Balance		\$69,267.05 \$ 9,589.40
Accounts Payable (See Detail Attached)		\$ 23JU7.4U
Surplus or (Deficit)		\$ \$_
TSINE 1/	15	φ <u></u>
Signed /	O. Cuat	Sheriff
Sworn to and subscribed to before me, this the		
13 agy of Le Cene 11 1971		
3 day of Jabane 1971	- Im Ka	en e te j.
0	Cou	nty Court Clerk
11.6 A.f.		

## FAYROLL FOR: EMPLOYEE'S OF THE SHERIFF FOR THE MONTH OF OCTOBER, 1970

			,375.00
H. Q. Evatt	Sheriff	· · · · · · · · · · · · · · · · · · ·	
Frank Coulter	Chief Bookkeeper		635.00
Mary J. Schoolfield	Co_Ordinator		450.00
Mary C. Sivley	Staff Secretary		510.00
Marguerite M. White	Ass't. Bookkeeper		535.00 365.00
Aubrey Haley	Utility Clerk Dispatcher		435.00
Robert O'Dell	Dispatcher		435.00
Judith K. Rigler	Dispatcher		485.00
Louise Twyman Grover C. Fuller	Chief Jailer		535.00
Harry Bible	Jailer		515.00
Sammy L. Dave	Jailer		515.00
Robert L. Mowery	Jailer		515.00
Ralph Murphy	Jailer		500.00
Kewis Phillips	Jailer		515.00
Henry L. Patterson	Jailer		485.00
Wiley Perkinson	Jailer		515.00
Shelby Rogers .	Jailer		515.00
Young M. Thomas	Jailer		515.00
Harley Stoc	Jaik r		500.00
Charlotte Bolden	Matron		365.00
Jewel Hardaway	'Matron		365.00
Mary Hunter	Matron		140.00
Barbara J. Ward	Matron		140.00
Pauline Westbrooks	Matron .		365.00
Edward J. Russell	Chief Deputy		875.00
A. L. McCullough	Ass't. Chief Deputy		605.00
Robert Cornish Thomas Beavers	Chief of Detectives Detective		660.00
Earl H. Gant	Detective		570.00 570.00
Stanley Lewis	Detective		570.00
Carl Locke	Detective		570.00
Wm. Landers	Detective		570.00
Wayne Mull	Detective		285.00
Oscar McMillian .	Detective		570.00
S. M. Nelson	Detective		570.00
Wm. Robbs	Detective		570.00
Clarencc Schroyer	Detective		570.00
Max Sehorne	Detective		570.00
C. L. Westbrooks	Detective		285.00
John D. Holt	Captain		,600.00
Buford Duggan	Captain		300.00
Roy Hale	Captain		600.00
Wm. Robinson	Captain		300.00
James Arrowood Thomas Farmer	Patrol Sergeant		285.00
Wm. A. Robinson	Patrol Sergeant Patrol Sergeant		570.00 285.00
Chas. J. Shelton	Patrol Sergeant		285.00
Marion J. Wilkey	Patrol Sergeant		570.00
Robert F. Burkhart	Patrolman		535.00
Austin L. Burns	Patrolman		510.00
James Arrowood	Patrolman		267.50
Daniel E. Collins	Patrolman		510.00
Homer Dawson	Patrolman		485.00
Robert Davis	Patrolman		535.00
Chas. A. Dent	Patrolman		510.00
Buford Duggan	Patrolman		267.50
Andrew J. Ellis	Patrolman		70.00
DennishHuckabee	Patrolman		535.00
Clyde Hullander Max V. Hilton	Patrolman Patrolman		5 <b>3</b> 5.00 510.00
Sam James	Patrolman		535.00
Melvin K. Johnson	Patrolman		535.00
Thomas R. Johnson	Patrolman		535.00
Edward Kirkland James O. Lane	Patrolman		535.00
Bobby J. Leamon	Patrolman		535.00
Donald McCullough	Patrolman Patrolman		<b>49</b> 5.00
	- acrondan		535.00

#### PAYROLL FOR+ EMPLOYEE'S OF THE SHERIFF FOR THE MONTH OF OCTOBER, 1970

A CONTRACT OF THE CONTRACT OF THE CONTRACT OF THE CONTRACT OF THE CONTRACT OF THE CONTRACT OF THE CONTRACT OF THE CONTRACT OF THE CONTRACT OF THE CONTRACT OF THE CONTRACT OF THE CONTRACT OF THE CONTRACT OF THE CONTRACT OF THE CONTRACT OF THE CONTRACT OF THE CONTRACT OF THE CONTRACT OF THE CONTRACT OF THE CONTRACT OF THE CONTRACT OF THE CONTRACT OF THE CONTRACT OF THE CONTRACT OF THE CONTRACT OF THE CONTRACT OF THE CONTRACT OF THE CONTRACT OF THE CONTRACT OF THE CONTRACT OF THE CONTRACT OF THE CONTRACT OF THE CONTRACT OF THE CONTRACT OF THE CONTRACT OF THE CONTRACT OF THE CONTRACT OF THE CONTRACT OF THE CONTRACT OF THE CONTRACT OF THE CONTRACT OF THE CONTRACT OF THE CONTRACT OF THE CONTRACT OF THE CONTRACT OF THE CONTRACT OF THE CONTRACT OF THE CONTRACT OF THE CONTRACT OF THE CONTRACT OF THE CONTRACT OF THE CONTRACT OF THE CONTRACT OF THE CONTRACT OF THE CONTRACT OF THE CONTRACT OF THE CONTRACT OF THE CONTRACT OF THE CONTRACT OF THE CONTRACT OF THE CONTRACT OF THE CONTRACT OF THE CONTRACT OF THE CONTRACT OF THE CONTRACT OF THE CONTRACT OF THE CONTRACT OF THE CONTRACT OF THE CONTRACT OF THE CONTRACT OF THE CONTRACT OF THE CONTRACT OF THE CONTRACT OF THE CONTRACT OF THE CONTRACT OF THE CONTRACT OF THE CONTRACT OF THE CONTRACT OF THE CONTRACT OF THE CONTRACT OF THE CONTRACT OF THE CONTRACT OF THE CONTRACT OF THE CONTRACT OF THE CONTRACT OF THE CONTRACT OF THE CONTRACT OF THE CONTRACT OF THE CONTRACT OF THE CONTRACT OF THE CONTRACT OF THE CONTRACT OF THE CONTRACT OF THE CONTRACT OF THE CONTRACT OF THE CONTRACT OF THE CONTRACT OF THE CONTRACT OF THE CONTRACT OF THE CONTRACT OF THE CONTRACT OF THE CONTRACT OF THE CONTRACT OF THE CONTRACT OF THE CONTRACT OF THE CONTRACT OF THE CONTRACT OF THE CONTRACT OF THE CONTRACT OF THE CONTRACT OF THE CONTRACT OF THE CONTRACT OF THE CONTRACT OF THE CONTRACT OF THE CONTRACT OF THE CONTRACT OF THE CONTRACT OF THE CONTRACT OF THE CONTRACT OF THE CONTRACT OF THE CONTRACT OF THE CONTRACT OF THE CONTRACT OF THE CONTRACT OF THE CONTRACT OF THE CONTRACT OF THE CONTRACT OF THE CONTRACT OF

Fletcher D. Miller	Patrolman	535.00
David Minnich	Patrolman	535.00
R. L. Monger	Patrolman ,	535.00
Wayne H. Mull	Patrolman	267.50
Fred Paul	Patrolman	535.00
Wm. E. Peace	Patrolman	535.00
Ervin O: Partridge	Patrolman	535.00
Foster Phillips	Patrolman	535.00
Thomas Ratledge	Patrolman	510.00
	Patrolman	535.00
Randall Rich		495.00
Douglas Rutherford	Patrolman	
Fred Stafford	Patrolman	510.00
Thurman Stamps	Patrolman	510.00
Chas. J. Shelton	Patrolman	267.50
Grady Smith .	Patrolman	495.00
J. Harvey Steele	Patrolman	535.00
Donald Thompson	Patrolman	510.00
Milton Trotter	Patrolman	535.00
Willie Turner	Patrolman	535.00
C. L. Westbrooks	Patrolman	267.50
Chester Westfield	Patrolman ·	535.00
James Wilken	Patrolman	535.00
F. A. Wilson	Patrolman	515.00
John White .	Patrolman	70.00
Bill Uren	Patrolman	535.00
Joe Bush	Patrolman	140.00
James Hardy	Patrolman	210.00
Glann Broyles	Court Officer	535.00
Claude Kersey	Court Officer	535.00
H. R. Long	Court Officer	535.00
	Process Server	460.00
A. L. Dempsey		
Wm. F. Drew	Process Server	160.00
James G. Holder	Process Server	460.00
Bryant Turner	Process Server	460.00
Donald Allen	Special Officer	70.00
W. Frank Clark	Special Officer	70.00
Jack Ballew	Special Officer	70.00
Owen Burns	Special Officor	70.00
Blake Burton	Special Officer	79.00
John R. Crawford	Special Officer	79.00
Terry Carr	Special Officer	35.00
Wm. E. DeSha, Jr.	Special Officer	70.00
Mitchell Durham	Special Officer	70.00
W. H. Garner	Special Officer	70.00
Wm. Graham	Special Officer	70.000
Wm. A. Goodman	Special Officer	70.00
George Himson	Special Officer	70.00
James T. Hudson	Special Officer	70.00
R. W. Janaway	Special Officer	70.00
Wayne Johnson	Special Officer	70.00
John Lanham	Special Officer	70.00
Kenneth Lee	Special Officer	
Melvin Lovelady	_	70.00
	Special Officer	70.00
Edward E. Robinson	Special Officer	79.00
Leslie Satterfield	Special Officer	70.00
Howard Shutters	phecial Officer	79.00
Luther Tilley	Special Officer	70.00
A. J. Wilson	Special Officer	70.00
Wm. Kay	Special Officer (Janitor)	140.00
Robert Allen	Special Officer (Janitor)	315.00
John Allison	Special Officer (Civil)	570.00
Harry Cooks	Civil Officer	570.00
E. Jonah Harris	Civil Officer	570.00
W. J. Moore	Civil Officer	570.00
M. L. Price	Civil Officer	570.00
E. J. Self	Civil Officer	570.00
Shelton Swafford	Civil Officer	570.00
The second second second second second second second second second second second second second second second second second second second second second second second second second second second second second second second second second second second second second second second second second second second second second second second second second second second second second second second second second second second second second second second second second second second second second second second second second second second second second second second second second second second second second second second second second second second second second second second second second second second second second second second second second second second second second second second second second second second second second second second second second second second second second second second second second second second second second second second second second second second second second second second second second second second second second second second second second second second second second second second second second second second second second second second second second second second second second second second second second second second second second second second second second second second second second second second second second second second second second second second second second second second second second second second second second second second second second second second second second second second second second second second second second second second second second second second second second second second second second second second second second second second second second second second second second second second second second second second second second second second second second second second second second second second second second second second second second second second second second second second second second second second second second second second second second second second secon	- pa - 24 2.	

PAYROLL FOR: EMPLOYEE'S OF THE SHERIFF FOR THE MONTH OF OCTOBER, 1970

Johnnie Wilhoite Theodore Hyatte Harry Weddle, Sr. Patrick Hatfield Civil Officer Civil Officer Civil Officer Alcoholic Officer 570.00 570.00 570.00 520.00

\$ 57.427.50

REPORT OF DAVID M. RAMSEY, COUNTY COURT CLERK
FOR THE MONTH OF February , 1979
FEES, COMMISSIONS AND DISBURSEMENTS
David M. Ramsey       \$ 1,375.00         Estil Varner       840.00         Joseph Tocco       740.00         Mary Ella Foster       575.00         Donald Hixson       640.00         Everett Schaerer       640.00         Edna Wiseman       550.00         Frances Marlowe       550.00         Theresa Stanley       550.00         Minnie H. Wade       525.00         Kittie B. Wallace       525.00         Carolyn Williams       50.00         Ruth E. Schmid       525.00         Barbara Adams       525.00         Exie Osborne       525.00         Ray Fisher       525.00         Walter Newman       525.00         T. Gordon Baker       640.00         Carolyn Baggett       525.00         Dorothy Bowling       525.00         Lilyan M. Lucas       550.00         Betty Sutherland       525.00         Gwendolyn Fletcher       475.00
TOTAL REGULARS \$13,925.00
OMVIDD DYCDUDGEMENTS.
OTHER DISBURSEMENTS:
Auto Expense 250.00
Extra Auto Clerks 3556.23
Change for title booth 500.00
Probate fee refund 14.75
Dinner training meet 40.86
TOTAL OTHER \$ 4,361.84
TOTAL DISBURSEMENTS \$ 18,286.84
Fees and Commissions for Feb ,1970 \$ 31,276.59 Previously Reported Fees \$ 406.24
TOTAL \$ 31,682.83
less disbursements 18,286.84
,
TOTAL EXCESS FEES
This is to certify that this is a true and correct report of the receipts and disbursements for this period.
DAVID M. RAMSEY - COUNTY COURT CLERK

ű

#### LUMANE EDUCATIONAL SOCIETY, INC. CHILDREN'S DEPARTMENT JANUARY, 1971

	38
Number of New Cases Investigated	12
Number of New Cases Investigated	50
rotal Number of Cases Investigated	
	700
Number of Children Involved in Old Cases	37
Number of Children Involved in New Cases	137
Total Number of Children involved	
Number of Hen and Women Involved in New Cases	53
Number of Hen and Women Involved in New Cases  Number of Hen and Women Involved in Old Cases	14 67
Number of Hen and Homen Involved in Old Cases	67
TOTAL NUMBEL OF THE STATE	6
Total Number of Warnings Issued	U
	3
Total Number of Cases in Court	
Doliof presentation	37
Total Number of Families Given Emergency Relief	
assisting 102 Children and 45 hadres	
Total Number of Referrals	11
Total Number of Referrals	
NATURE OF NEW CASES	
	ু হা
Destitute Circumstances	
, , , , , , , , , , , , , , , , , , ,	- (
Alleged Child Neglect	
Public Drunkness	- :
Dublic Drunkness	

# CHILDREN'S DEPARTMENT ANNUAL 1970

Number of New Cases Investigated	374 106 480
Number of Children Involved in New Cases	
Number of Men and Women Involved in New Cases	
Total Number of Warnings Issued	36
Total Number of Cases in Court	$\epsilon$ ,
Total Number of Families Given Emergency Reliefassisting 1078 Children and 527 Adults.	388
Total Number of Referrals	209
MATURE OF NEW CASES	
Investigation for Outside Agency	16
Drunk and Disorderly	6
Destitute Circumstances	305
Alleged Non-support and Neglect	
Alleged Children Left Unattended	ą.
Alleged Child Aluse	
Child Reglect	e,
Alleged Child Reglect	
Alleged Contributing	
Ungovernable Child	
Fileged Child Neglect and Disorderly Conduct	e . 2
Assault on a liner economication and a seconomical economical	
$1080~\mathrm{GeV}$ . The $100~\mathrm{mass}$ is a second constant of the second constant of the $100~\mathrm{mass}$ .	
Alendoned or Lost Child	ė.
Alloyed Shild Neglect (not founded)	
Unrescable Whipping	, ]

PAGE 2 Nother Placed in Jail for Passing Bad Checks Child Abuse -

#### HUMANE EDUCATIONAL SOCIETY, INC. ANIMAL DEPARTMENT SERVICE REPORT COUNTY DIVISION ANNUAL, 1970

Number	of Animals in Shelter and Pound January 1, 1970	7
Number	of Animals Received During the Year Tot	al 6,456
Number	of Animals Destroyed	5,300
Number	of Animals Released to Owner	489
Number	of Animals Adopted	630
Number	of Animals Placed	38
Number	of Animals in Shelter and Pound December 31, 1970 - Tot	al 6,463
Number	of Dogs Handled During the Year	4,096
Number	of Cats. Handled During the Year	2,328
Number (squi	of Other Animals Handled During the Year rrels, rabbits, etc.) Tot	39 al 6,463
Number	of Ambulance Calls	2,439
Number	of Police Calls	38
Number	of Night Calls	75
Number	of Injured Calls	112
Number	of Miles Driven by Trucks	50,308

Respectfully submitted,

Othur J. Chadwick Arthur L. Chadwick Superintendent

#### HUMANE EDUCATIONAL SOCIETY, INC. ANIMAL DEPARTMENT SERVICE REPORT COUNTY DIVISION JANUARY, 1971

Number of New Cases Investigated 8
Number of Animals Involved 9
Number of Animals in Normal Condition, Released to Owners 3
Number of Animals in Normal Condition, Released to Shelter and Des.4
Number of Animals in Shelter and Pound January 1, 1971 6
Number of Animals Received During the Month398 Total $4\overline{04}$
Number of Animals Destroyed305
Number of Animals Placed in Homes 66
Number of Animals Released to Owner 19
Number of Animals in Shelter and Pound January 31, 1971 ——————————————————————————————————
Total Number of Cats handled During the Month107
Total Number of Dogs Handled During the Month296
Total Number of Other Animals Handled During the Month 1 (1 cow) Total $\frac{1}{404}$
Total Number of Ambulance Calls156
Total Number of Police Calls
Total Number of Injured Calls
Total Number of Night Calls9
Total Number of Miles Driven by Trucks 3,623

Respectfully submitted,

Orthur of Chaduich Arthur L. Chadwick Superintendent

OFFICE OF REGISTER HAMILTON COUNTY, TENNESSEE

FEE REPORT FOR JANUARY 1971

Balance on hand January 1st

\$17,442.89

Fees collected for January:
Recording fees \$8,376.75
State fees ___573.50

8,950.25 \$26,393.14

Total collected

Disbursements:

Salaries:
R. H. Thurman
Eetty Thiggen
Sarah DeFriese Evelyn Stoner

\$840.00 700.00 650.00 600.00

Betty Friederichsen Carm Fegram Gail Stiles

515.00 440.00 440.00

Dorothy Brammer Janet Conyers

1375.00 405.00 5965.00

Postmaster

5.48 9.99

Central Motor Express

Total Disbursements Balance January 31, 1971

5,980.47 \$20,412.67

I certify that the foregoing is a true report for the month of January 1971.

Subjective me this 3rd day of February 1971.

on Emplies Dec. 11, 1971

A TON CO

H. Q. Evatt OFFICE OF_ HAMILTON COUNTY, TENNESSEE September FINANCIAL STATEMENT FOR MONTH OF____ <u>, 19 70 </u> 11,578.52 Opening Cash Balance.... Receipts: s 2,562.50 -Misdemeanor Costs. County-Waiting on Courts..... 672.00 108.50 4,837.50 'Summoning Jurors.... State—Felony Costs... <u>304.93</u> Criminal Court—Fees. 676,17 1,590,06 Criminal Court, Sessions Division-Circuit Court—Fees......Circuit Court, Sessions Division-5,893.13 525.00 XXXXX Alcoholic Officer Salary 359.82 1,454.00 Returning Prisoners..... Boarding XXXXXXXIII Boarding XXXXIII Boarding XXXIII Boarding XXXIII Boarding XXIII arding City Prisoners..... Boarding Red Bank - White Oak Prisoners.... 79.25 260,00 37,500.00 Ex-Officio Allowance... 835.00 Workhouse Cases. Serving Foreign Papers... Miscellaneous.. \$ 57,824.36 Total Receipts. \$ 69,402.88 Total Available Cash... Disbursements: 55,127.77 Salaries. 240.00 2,467.99 Automobile Allowance.... Provisions..... 4,363.43 Automobile Repairs 6.35 ਅਮਲਾਨਾਨਾਨਾਨਾਨ Employee's Deputy Bonds የመውርአንኛ አንጽኛ ያቸው Alcoholic Officer Salary 2,875.00 520.00 134.17 19.80 449.57 Returning Prisoners..... 3,797.92 116.00 250_00 50.00 70,418.00 Total Disbursements.. 1,015.12 Closing Cash Balance. Accounts Payable (See Detail Attached)..... Surplus or (Deficit)..... Signed Sheriff Sworn to and subscribed to before me, this the

## PAYROLL FOR: EMPLOYEE'S OF THE SHERIFF DOR THE MONTH OF SEPTEMBER, 1970

		1 275 00
H. Q. Evatt	Sheriff	1,375.00 635.00
Frank Coulter	Chief Bookkeeper	450.00
Mary J. Schoolfield	Co-Ordinator	510.00
Mary C. Sivley	Staff Secretary	535.00
Marguerite M. White	Ass't. Bookkeeper	365.00
Aubrey Haley	Utility Clerk Utility Clerk	65.44
Donna Russell	Dispatcher	217.50
Robert O'Dell	Dispatcher	435.00
Judith Rigler Lester Shell, Jr.	Dispatcher	130.50
Louise Twyman	Dispatcher	485.00
Grover C. Fuller	Chief Jailer	535.00
Harry Bible	Jailer	515.00
Sammy L. Dave	Jailer	515.00
Robert L. Mowery	Jailer	515.00
Ralph Murphy	Jailer	500.00
Lewis Phillips	Jailer	515.00
Henry L. Patterson	Jailer	485.00
Wiley Perkinson	Jailer	515.00
Shalby Rogers	Jailer	515.00
Young M. Thomas	Jailor	515.00
Harley Stos	Jailer	500.00 365.00
Charlotte Bolden	Matron	365.00,
Jewel Hardaway	Matron Matron	140.00
Mary Hunter Marion M. Kirkland	Matron	24.33
Pauline Westbrooks	Matron	365.00
Edward J. Russell	Chief Deputy	875.00
A. L. McCullough	Ass't. Chief )	605.00
Robert Cornish	Chief of Detectives	660.00
Thomas Beavers	Dotective	570.00
Earl H. Gant	Detective	570.00
Stanley Lewis	Detective	570.00
Carl Locke	Detective	570.00
Wm. Landers	Detective	570.00
Oscar McMillian	Detectivo	570.00
S. M. Nelson	Datectiva	570.00
Wm. Robbs	Detective	570.00
Clarence Schroyer	Dotective	570.00
C. L. Westbrooks	Detective	285.00
John D. Holt	Captain	500.00
Buford Duggan	Captain	600.00
Roy Hale Thomas Farmer	Captain Patrol Gargoont	600.00 570.00
Wm. A. Robinson	Patrol Sergeant Patrol Sergeant	570.00
Marion J. Wilkey	Patrol Sergeant	570.00
Robert F. Burkhart	Patrolman	535.00
Austin L. Burns	Patrolman	510.00
Jamas Arrowood	Patrolman	535.00
Daniel E. Collins	Patrolman	510.00
James Copo	Patrolman	267.50
Homer Dowson	Patrolman	242.50
Robert Davis	Patrolman	535.00
Chas A. Dent	Patrolman	510.00
Andrew J. Ellis	Patrolman	70.00
Donnis Huckabse	Patrolman	535.90
Clydo Hullander	Patrolman	535.00
Max V. Hilton	Patrolman	502.50
Sam James	Patrolman	535.00
Melvin K. Johnson	Patrolman	535.00
Thomas R. Johnson	Patrolman	535.00
Edward Lirkland	Patrolman	535.00
James C. Land Bobby J. Leamon	Patrolman Patrolman	535.00 495.00
Donald McCullough	Patrolman Patrolman	495.00 535.00
Flatchar D. Millar	Patrolman	
The second second second second second second second second second second second second second second second second second second second second second second second second second second second second second second second second second second second second second second second second second second second second second second second second second second second second second second second second second second second second second second second second second second second second second second second second second second second second second second second second second second second second second second second second second second second second second second second second second second second second second second second second second second second second second second second second second second second second second second second second second second second second second second second second second second second second second second second second second second second second second second second second second second second second second second second second second second second second second second second second second second second second second second second second second second second second second second second second second second second second second second second second second second second second second second second second second second second second second second second second second second second second second second second second second second second second second second second second second second second second second second second second second second second second second second second second second second second second second second second second second second second second second second second second second second second second second second second second second second second second second second second second second second second second second second second second second second second second second second second second second second second second second second second second second second second secon	+ GCT/MGT	535.00

and the second second

i.,

PARTOLI FOR		
PAYROLL FOR+ EMPLOYEES OF THE SHERIFF FO	OR THE MONTH OF SEPTEMBER, 1970	*
Divid Minnich	Patrolman .	\$ 535,00
R. L. Monger	Patrolman	535.00
Wayne H. Mull	Patrolman	535.00 535.00
Fred Paul	Patrolman Patrolman	535.00
Wm. E. Peace	Patrolman	535.00
Ervin O. Partridge Foster Phillips	Patrolman	535.00
Thomas Ratledge	Patrolman	495.00
Randall Rich	Patrolman	535.00
Fred Stafford	Patrolman	510.00 510.00
Thurman Stamps	Patrolman Patrolman	535.00
Chas. J. Shelton	Patrolman	495.00
Grady Smith Calvin Sivley	Patrolman	247.50
J/ Harvey Steele	Pagrolman	535.00
Donald Thompson	· Patrolman	510.00
Milton Trotter	Patrolman	535.00
Willie Turner	Patrolman	535.00 267.50
C. L. Westbrooks	Patrolman Patrolman	535.00
Chester Westfield James Wilken	Patrolman Patrolman	535.00
F. A. Wilson	Patrolman	515.00
John White	Patrolman	70.00
Bill Uren	Patrolman	522.50
Joe Bush .	Patrolman	140.00 · 210.00
James Hardy	Patrolman Court Officer	535.00
Gienn Broylos Claude Kersey	Court Officer	535.00
H. R. Long	Court Officer	535.00
A. L. Dempsey	Process Server	460.00
Wm. F. Drew	Process Server	460.00
James G. Holder	Process Server	460.00 460.00
Bryant Turner	Process Server Special Officer	70.00
Donald Allen W. Frank Clark	Special Officer	70.00
Owen Burns	Special Officer	70.00
John R. Crawford	Spacial Officer	70.00
Wm. E. DeSha, Jr.	Special Officer	70.00
Mitchell Durham	Special Officer	70.00 70.00
W. H. Garner	Special Officer Special Officer	70.00
Wm. Graham Wm. A. Goodman	Special Officer	70.00
George Hixson	Special Officer	70.00
James T. Hudson	Special Officer	35.00
R. W. Janaway	Special Officer	70.00
Wayne Johnson	Special Officer	70.00 70.00
John Lanham Kenneth Lee	Special Officer Special Officer	70.00
Melvin Lovelady	Special Officer	70.00
Edward E. Robinson	Special Officer	70.00
Leslie Satterfield	Special Officer	70.00
Howard Shutters	Special Officer	70.00
Luther Tilley	Special Officer Special Officer	70.00 70.00
A. J. Wilson W. M. Kay	Special Officer (Janitor)	140.00
w. m. Ray Robert Allen	Special Officer (Janitor)	315.00
John Allison	Special Officer(Civil)	570.00
Harry Cooke	Civil Officer	570.00
E. Joanh Harris	Civil Officer	570.00
W. J. Moore	Civil Officer	570.00 570.00
M. L. Prico	Civil Officer Civil Officer	570.00
E. J. Self Shelton Swafford	Civil Officer	570.00
Johnnig Wilhoite	Civil Officer	570.00
Theodore Hyatte	Civil Officer	570.00
Patrick Hatfield	Alcoholic Officer	520.00
		55,647.77

#### <u>M A R C H T E R M 1 9 7 1</u>

STATE OF TENNESSEE )

WEDNESDAY, MARCH 17, 1971

COUNTY OF HAMILTON )

BE IT REMEMBERED, That on this the 17th day of March, 1971, a Regular Meeting of the County Council was begun and held at the Court House in the City of Chattanooga, when the following proceedings were had, to-wit:

Present and presiding, the Honorable Chester L. Frost, Chairman.

The County Court Clerk called the Roll of the County Council and the following, constituting a Quorum, answered to their names: Councilman Long, Councilman Mayfield, Councilman Newell, Councilman Wilson and Judge Frost. Total present-5. Absent-0.

The Invocation was given by Reverend Melvin Dobson, who was County Chaplain for the day.

ON MOTION of Councilman Mayfield, seconded by Councilman Wilson, to dispense with the reading of the Minutes of the previous meeting, treat same as read, approved, made a matter of record and filed. The foregoing Motion was unanimously Adopted by Acclamation. Total present-5. Absent-0.

A Proclamation Declaring the Week of March 15-21 as National Demolay Week in Chattanooga was issued by Judge Chester L. Frost.

ON MOTION of Councilman Long, seconded by Councilman Wilson, to delay any action on Resolution to Rezone #137 ( C. K. McNabb) for sixty (60) days. The foregoing Motion was unanimously Adopted by Acclamation. Total present-5. Absent-0.

RESOLUTION-TITLE-TO AMEND COUNTY GENERAL FUND BUDGET BY ADDING THE FOLLOWING: MISCELLANEOUS APPROPRIATION IN THE AMOUNT OF \$170.19, UNCLAIMED CHECKVOIDED JUNE 30, 1970 R. P. SCOTT CONSTRUCTION COMPANY.

BE IT RESOLVED, BY THE COUNTY COUNCIL OF HAMILTON COUNTY, TENNESSEE, IN SESSION ASSEMBLED:-

WHEREAS, Check Number 29450 issued to R. P. Scott Construction Company for \$170.19, by the Clerk and Master's Office was outstanding for more than one year, was voided by depositing funds with the Trustee on June 30, 1970.

WHEREAS, The Clerk and Master now indicates that this amount has been legally claimed by R. P. Scott Construction Company.

NOW, THEREFORE, BE IT RESOLVED, BY THE COUNTY COUNCIL OF HAMILTON COUNTY, TENNESSEE, IN SESSION ASSEMBLED: That the County General Fund is amended by adding the following: Miscellaneous Appropriations in the amount of \$170.19 payable to R. P. Scott Construction Company.

BE IT FURTHER RESOLVED, that this Resolution take effect from and after its passage, the public welfare requiring it.

Programme and the second

/s/ Luke Wilson
MEMBER OF THE COUNTY COUNCIL

#### <u>MARCH TERM 1971</u>

ON MOTION of Councilman Wilson, seconded by Councilman Mayfield, the foregoing Resolution was unanimously Adopted on a Roll Call vote, with the following members of the Council being present and voting "Aye": Councilman Long, Councilman Mayfield Councilman Newell, Councilman Wilson and Judge Frost. Total present-5. Absent-0.

RESOLUTION-TITLE-TO DECLARE JENKINS LANE A DISTRICT ROAD.

BE IT RESOLVED, BY THE COUNTY COUNCIL OF HAMILTON COUNTY, TENNESSEE, IN SESSION ASSEMBLED:-

THAT, Jenkins Lane extending from Retro Hughes Road in a southwesterly and northwesterly direction 0.15 of a mile, be declared a district road 5th Class.

The above named road is in the 3rd Civil District, in Bakewell, on Soddy #3 Quadrangle, has a 40' R/W and is an old chert road.

BE IT FURTHER RESOLVED, That this Resolution take effect from and after its passage, the public welfare requiring it.

/s/ Luke Wilson

EDGEFIELD COURT,
RESOLUTION-TITLE-TO DECLARE MIDFIELD DRIVE, BROOKSIDE
DRIVE, EDGEFIELD DRIVE DALEFIELD LANE AND GLENFIELD
LANE DISTRICT ROADS 2ND CLASS.

BE IT RESOLVED, BY THE COUNTY COUNCIL OF HAMILTON COUNTY, TENNESSEE, IN SESSION ASSEMBLED:-

THAT, Midfield Drive extending from the end of the present district road at the north line of Lot #9 or #20 in a northerly direction 0.07 of a mile to Edgefield Drive; that Brookside Drive extending from the end of the present district road at the north line of Lot #20 in a northerly direction 0.09 of a mile to Edgefield Drive; that Edgefield Drive extending from Standifer Gap Road in a northerly and easterly direction 0.54 of a mile to a turn-around; that Edgefield Court extending from Edgefield Drive in a southerly direction 0.05 of a mile to a turn-around; that Dalefield Lane extending from Edgefield Drive in an easterly and northerly direction 0.19 of a mile to Edgefield Drive; and that Glenfield Lane extending from Edgefield Drive in an easterly direction 0.12 of a mile to Midfield Drive, be declared district roads 2nd Class.

The above named roads a re in the 2nd Civil District of Hamilton County, in Midfield Acres Subdivision, have a 50' R/W, a 4" stone base (except 2 or 3 short segments of soil-cement base), a 2" plant mix pavement with asphalt curbs and were built by Lonas Brothers Construction Company for the developer: Mr. Clyde Roy.

Be It Further Resolved, That this Resolution take effect from and after its passage, the public welfare requiring it.

/s/ Luke Wilson
MEMBER OF THE COUNTY COUNCIL

RESOLUTION-TITLE-TO DECLARE ECHO GLEN DRIVE, JULIANA LANE AND VALERIE LANE DISTRICT ROADS.

BE IT RESOLVED, BY THE COUNTY COUNCIL OF HAMILTON COUNTY, TENNESSEE, IN SESSION ASSEMBLED: -

#### MARCH TERM 1971

THAT, Echo Glen Drive extending from Boy Scout Drive in a southerly direction 0.23 of a mile to a turn-around; that <u>Juliana Lane</u> extending from Echo Glen Drive in an easterly direction 0.04 of a mile to a temporary turn-around; and that <u>Valerie Lane</u> extending from Echo Glen Drive in a westerly direction 0.04 of a mile to a turn-around, be declared district roads 2nd Class.

The above named roads are in the 3rd Civil District, in Echo Glen Subdivision, a 50' R/W on Echo Glen Drive and Juliana Lane and a 40' R/W on Valerie Lane, a 6" stone base, a 2" plant mix pavement with asphalt curbs and were built by Thomas Brothers Construction Company for the developers: Bobby Dixon & John Sutton.

BE IT FURTHER RESOLVED, That this Resolution take effect from and after its passage, the public welfare requiring it.

/s/ Luke Wilson
MEMBER OF THE COUNTY COUNCIL

ON MOTION of Councilman Wilson, seconded by Councilman Mayfield, the Three (3) foregoing Resolutions were unanimously Adopted by Acclamation. Total present-5. Absent-D.

RESOLUTION-TITLE-AUTHORITY TO ACCEPT OFFER OF C. W. RANDOLPH, JR. TO PURCHASE LOTS 2 AND 6, BLOCK N. DEL RAY PARK, AS SHOWN IN PLAT BOOK 11, PAGE 15, IN THE REGISTER'S OFFICE OF HAMILTON COUNTY, TENNESSEE, IN THE AMOUNT OF \$272.52.

BE IT RESOLVED, BY THE COUNTY COUNCIL OF HAMILTON COUNTY, TENNESSEE, IN SESSION ASSEMBLED:-

WHEREAS, Lots 2 and 6, Block N. Del Ray Park, as shown in Plat Book 11, Page 15, in the Register's Office of Hamilton County, Tennessee was purchased by Hamilton County and The Town of East Ridge on account of unpaid taxes; and

WHEREAS, said property has been appraised at a value of \$250.00.

NOW, THEREFORE, BE IT RESOLVED, that the said offer of \$272.52 be approved and the County Judge be authorized to join in a quitclaim deed of conveyance in accordance with the terms of said offer, subject to the redemption laws of the State of Tennessee.

BE IT FURTHER RESOLVED, that Hamilton County and The Town of East Ridge is authorized to proceed with the closing of the transaction and the collection of the consideration and after paying the State its share of the taxes, court costs and expenses of the sale, disburse the balance pro rata, based on the tax rates between the Town of East Ridge and Hamilton County.

BE IT FURTHER RESOLVED, that this Resolution take effect from and after its passage, the public welfare requiring it.

/s/ Jack D. Mayfield
MEMBER OF THE COUNTY COUNCIL

RESOLUTION-TITLE-AUTHORITY TO ACCEPT OFFER OF JOHNNY E. HARDEN AND WIFE, MARY M. TO PURCHASE PT. N.E. OF 1/2 OF N.W. 1/4 OF SECTION 12, T2, R4, 30' X 150' MORE OR LESS, REEVES TAX #3246-1-15D IN THE AMOUNT OF \$50.00.

BE IT RESOLVED, BY THE COUNTY COUNCIL OF HAMILTON COUNTY, TENNESSEE, IN SESSION ASSEMBLED: -

#### $\underline{M} \underline{A} \underline{R} \underline{C} \underline{H} \underline{T} \underline{E} \underline{R} \underline{M} \underline{1} \underline{9} \underline{7} \underline{1}$

WHEREAS, Pt. N.E. of ¼ of N.W. ¼ of Section 12, T2, R4, 30' x 150' more or less, Reeves Tax #3246-1-15D was purchased by Hamilton County on account of unpaid taxes; and

WHEREAS, said property has been appraised at a value of \$50.00; and WHEREAS, Hamilton County has received an offer of \$50.00 from Johnny E. Harden and wife, Mary M.

NOW, THEREFORE, BE IT RESOLVED, that the said offer of \$50.00 be approved and the County Judge be authorized to execute a quitclaim deed of conveyance in accordance with the terms of said offer, subject to the redemption laws of the State of Tennessee.

BE IT FURTHER RESOLVED, that the County Judge is authorized to proceed with the closing of the transaction and the collection of the consideration and after paying the state its share of the taxes, court costs and expenses of the sale, disburse the balance pro rata, based on the tax rate of Hamilton County.

BE IT FURTHER RESOLVED, that this Resolution take effect from and after its passage, the public welfare requiring it.

/s/ Jack D. Mayfield
MEMBER OF THE COUNTY COUNCIL

RESOLUTION-TITLE-AUTHORITY TO ACCEPT OFFER OF CHARLES NORMAN BRADLEY AND WIFE, FRANCES W. BRADLEY TO PURCHASE LOT 6, BLOCK 15, WARD 12, CAGLES 2ND ADDITION, REEVES TAX #12-21-5, AS SHOWN IN PLAT BOOK 4, PAGE 22, IN THE REGISTER'S OFFICE OF HAMILTON COUNTY, TENNESSEE IN THE AMOUNT OF \$100.00.

BE IT RESOLVED, BY THE COUNTY COUNCIL OF HAMILTON COUNTY, TENNESSEE, IN SESSION ASSEMBLED:-

WHEREAS, Lot 6, Block 15, Ward 12, Cagles 2nd Addition, Reeves Tax #12-21-5, as shown in Plat Book 4, Page 22, in the Register's Office of Hamilton County, Tennessee was purchased by Hamilton County and the City of Chattanooga on account of unpaid taxes; and

WHEREAS, said property has been appraised at a value of \$100.00; and WHEREAS, The Mayor and Commissioners of the City of Chattanooga have approved an offer of \$100.00 from Charles Norman Bradley and wife, Frances W. Bradley.

NOW, THEREFORE, BE IT RESOLVED, that the said offer of \$100.00 be approved and the County Judge be authorized to join in a quitclaim deed of conveyance in accordance with the terms of said offer, subject to the redemption laws of the State of Tennessee.

BE IT FURTHER RESOLVED, that Hamilton County and the City of Chattanooga is authorized to proceed with the closing of the transaction and the collection of the consideration and after paying the State its share of the taxes, court costs and expenses of the sale, disburse the balance pro rata, based on the tax rates between the City of Chattanooga and Hamilton County.

BE IT FURTHER RESOLVED, that this Resolution take effect from and after its passage, the public welfare requiring it.

/s/ Jack D. Mayfield
MEMBER OF THE COUNTY COUNCIL

#### <u>M A R C H T E R M 1 9 7 1</u>

RESOLUTION-TITLE-AUTHORITY TO ACCEPT OFFER OF MRS. ALEEN HAYES TO PURCHASE SOUTH 7 OF LOT 3, BLOCK 1, OAK PARK, AS SHOWN IN PLAT BOOK 9, PAGE 19 IN THE REGISTER'S OFFICE OF HAMILTON COUNTY, TENNESSEE IN THE AMOUNT OF \$375.00.

BE IT RESOLVED, BY THE COUNTY COUNCIL OF HAMILTON COUNTY, TENNESSEE, IN SESSION ASSEMBLED:-

WHEREAS, South of Lot 3, Block 1, Oak Park, as shown in Plat Book 9, Page 19 in the Register's Office of Hamilton County, Tennessee was purchased by Hamilton County and The Town of East Ridge on account of unpaid taxes; and

WHEREAS, said property has been appraised at a value of \$300.00.

NOW, THEREFORE, BE IT RESOLVED, that the said offer of \$375.00 be approved and the County Judge be authorized to join in a quit claim deed of conveyance in accordance with the terms of said offer, subject to the redemption laws of the State of Tennessee.

BE IT FURTHER RESOLVED, that Hamilton County and The Town of East Ridge is authorized to proceed with the closing of the transaction and the collection of the consideration and after paying the State its share of the taxes, court costs and expenses of the sale, disburse the balance pro rata, based on the tax rates between The Town of East Ridge and Hamilton County.

BE IT FURTHER RESOLVED, that this Resolution take effect from and after its passage, the public welfare requiring it.

/s/ Jack D. Mayfield
MEMBER OF THE COUNTY COUNCIL

RESOLUTION-TITLE-AUTHORITY TO ACCEPT OFFER OF ALLIE TAYLOR TO PURCHASE SOUTH 25' OF LOT 3, LOT 6 AND LOT 7, BLOCK O, DEL RAY PARK, AS SHOWN IN PLAT BOOK 11, PAGE 15 IN THE REGISTER'S OFFICE OF HAMILTON COUNTY, TENNESSEE IN THE AMOUNT OF \$278.63.

BE IT RESOLVED, BY THE COUNTY COUNCIL OF HAMILTON COUNTY, TENNESSEE, IN SESSION ASSEMBLED:-

WHEREAS, South 25' of Lot 3, Lot 6 and Lot 7, Block O, Del Ray Park, as shown in Plat Book 11, Page 15 in the Register's Office of Hamilton County, Tennessee was purchased by Hamilton County and The Town of East Ridge on account of unpaid taxes; and

WHEREAS, said property has been appraised at a value of \$250.00.

NOW, THEREFORE, BE IT RESOLVED, that the said offer of \$278.63 be approved and the County Judge be authorized to join in a quit claim deed of conveyance in accordance with the terms of said offer, subject to the redemption laws of the State of Tennessee.

BE IT FURTHER RESOLVED, that Hamilton County and The Town of East Ridge is authorized to proceed with the closing of the transaction and the collection of the consideration and after paying the State its share of the taxes, court costs and expenses of the sale, disburse the balance pro rata, based on the tax rates between The Town of East Ridge and Hamilton County.

BE IT FURTHER RESOLVED, that this Resolution take effect from and after its passage, the public welfare requiring it.

/s/ Jack D. Mayfield
MEMBER OF THE COUNTY COUNCIL

#### <u>M A R C H</u> <u>T E R M</u> <u>1 9 7 1</u>

RESOLUTION-TITLE-AUTHORITY TO ACCEPT OFFER OF DAVID BOLILES TO PURCHASE LOT 3, BLOCK M, AND LOT 4, BLOCK G, DEL RAY PARK, AS SHOWN IN PLAT BOOK 11, PAGE 15, IN THE REGISTER'S OFFICE OF HAMILTON COUNTY, TENNESSEE, IN THE AMOUNT OF \$816.00.

WHEREAS, Lot 3, Block M, and Lot 4, Block G, Del Ray Park, as shown in Plat Book 11, Page 15 in the Register's Office of Hamilton County, Tennessee was purchased by Hamilton County and The Town of East Ridge on account of unpaid taxes; and

WHEREAS, said property has been appraised at a value of \$600.00.

NOW, THEREFORE, BE IT RESOLVED, that the said offer of \$816.00 be approved and the County Judge be authorized to join in a quitclaim deed of conveyance in accordance with the terms of said offer, subject to the redemption laws of the State of Tennessee.

BE IT FURTHER RESOLVED, that Hamilton County and The Town of East Ridge is authorized to proceed with the closing of the transaction and the collection of the consideration and after paying the State its share of the taxes, court costs and espenses of the sale, disburse the balance pro rata, based on the tax rates between the Town of East Ridge and Hamilton County.

BE IT FURTHER RESOLVED, that this Resolution take effect from and after its passage, the public welfare requiring it.

/s/ Jack D. Mayfield
MEMBER OF THE COUNTY COUNCIL

ON MOTION of Councilman Mayfield, seconded by Councilman Long, the following six (6) Resolutions were unanimously Adopted on a Roll Call vote, with the following members of the County Council being present and voting "Aye": Councilman Long, Councilman Mayfield, Councilman Newell, Councilman Wilson and Judge Frost. Total present-5. Absent-0.

RESOLUTION-TITLE-ACCEPTING BID OF PARKER-WARREN CHRYSLER-PLYMOUTH INC. FOR 2 POLICE CARS FOR THE SHERIFF'S DEPARTMENT IN THE AMOUNT OF \$5,685.18.

BE IT RESOLVED, BY THE COUNTY COUNCIL OF HAMILTON COUNTY, TENNESSEE, IN SESSION ASSEMBLED:-

WHEREAS in response to public advertisement bids were received for the purchase of 2 police cars and,

WHEREAS, the bid of Parker-Warren was considered the lowest and best bid received.

NOW THEREFORE BE IT RESOLVED BY THE COUNTY COUNCIL OF HAMILTON COUNTY,
TENNESSEE IN SESSION ASSMEBLED: That the Purchasing Agent is hereby authorized to accept
the bid of Parker-Warren for 2 police cars in the amount of \$5,685.18.

Same to be paid out of the County General Fund.

BE IT FURTHUR RESOLVED: That this resolution take effect from and after its passage, the public welfare requiring it.

/s/ Luke Wilson
MEMBER OF THE COUNTY COUNCIL

#### $\underline{M} \underline{A} \underline{R} \underline{C} \underline{H} \underline{T} \underline{E} \underline{R} \underline{M} \underline{1} \underline{9} \underline{7} \underline{1}$

ON MOTION of Councilman Wilson, seconded by Councilman Long, the foregoing Resolution was unanimously Adopted on a Roll Call vote, with the following members of the Council being present and voting "Aye": Councilman Long, Councilman Mayfield Councilman Newell, Councilman Wilson and Judge Frost. Total present-5. Absent-0.

RESOLUTION-TITLE-TO AMEND THE COUNTY GENERAL FUND BUDGET BY ADDING THE FOLLOWING: MISCELLANEOUS APPROPRIATION IN THE AMOUNT OF \$124.00, TAX REFUND.

BE IT RESOLVED, BY THE COUNTY COUNCIL OF HAMILTON COUNTY, TENNESSEE, IN SESSION ASSEMBLED:-

WHEREAS, Lot 28 & Pt. Blk. 6, Tiftonia No. 1 Irreg. Cummings Highway, Tax Number 3315-14-8 was sold for Back Taxes; and

WHEREAS, the lot was later found to be double assessed; and

WHEREAS, the Clerk and Master has refunded Mrs. Agnes Wall the purchase price of said lot; and

WHEREAS, Mrs. Wall has paid taxes in the amount of \$124.00 on the lot.

NOW, THEREFORE, BE IT RESOLVED, BY THE COUNTY COUNCIL OF HAMILTON COUNTY,
TENNESSEE, IN SESSION ASSEMBLED: That the County General Fund is amended by adding the
following: Miscellaneous Appropriation in the amount of \$124.00 payable to Mrs. Agnes
Wall.

BE IT FURTHER RESOLVED, that this Resolution take effect from and after its passage, the public welfare requiring it.

/s/ Bob Long
MEMBER OF THE COUNTY COUNCIL

ON MOTION of Councilman Long, seconded by Councilman Mayfield, the foregoing Resolution was unanimously Adopted on a Roll Call vote, with the following members of the County Council being present and voting "Aye": Councilman Long, Councilman Mayfield, Councilman Newell, Councilman Wilson and Judge Frost. Total present-5. Absent-0.

ON MOTION of Councilman Mayfield, seconded by Councilman Wilson, that the Reports of the various County Officials and County Institutions be accepted, treat same as read, approved, made a matter of record and filed. The foregoing Motion was unanimously Adopted by Acclamation. Total present-5. Absent-0. (FOR PHOTOSTATS SEE PAGES 163 THROUGH 172)

ON MOTION of Councilman Wilson, seconded by Councilman Mayfield, authorizing the County Manager and County Engineer to restore a small Road-side Park at Ryall Springs as a place for picnic tables and recreation area. The foregoing Motion was unanimously Adopted by Acclamation. Total present-5. Absent-0.

TOM PRESTWOOD	
OATH	the second second second second second second second second second second second second second second second second second second second second second second second second second second second second second second second second second second second second second second second second second second second second second second second second second second second second second second second second second second second second second second second second second second second second second second second second second second second second second second second second second second second second second second second second second second second second second second second second second second second second second second second second second second second second second second second second second second second second second second second second second second second second second second second second second second second second second second second second second second second second second second second second second second second second second second second second second second second second second second second second second second second second second second second second second second second second second second second second second second second second second second second second second second second second second second second second second second second second second second second second second second second second second second second second second second second second second second second second second second second second second second second second second second second second second second second second second second second second second second second second second second second second second second second second second second second second second second second second second second second second second second second second second second second second second second second second second second second second second second second second second second second second second second second second second second second secon
MEMBER OF BEER BOARD	
OATH OF MEMBER OF BI	EER BOARD
STATE OF TENNESSEE )	
COUNTY OF HAMILTON )	
I, Tom Prestwood, do solemnly swear that I	will administer the duties as a
Member of the Beer Board of Hamilton County, Tennessee	e, to which I have been appointed
and which I am about to assume, without respect of per	rsons and will faithfully and im-
partially perform the duties incumbent upon me to the	best of my skill and ability, So
Help Me God.	•
Help Me God.	/s/ Tom Prestwood
	<u> </u>
	<u> </u>
Sworn and Subscribed to before me	<u> </u>
Sworn and Subscribed to before me  this the 19th day of March 19 71.	<u> </u>
Sworn and Subscribed to before me  this the 19th day of March 19 71.  /s/ Chester L. Frost COUNTY JUDGE	
Sworn and Subscribed to before me  this the 19th day of March 19 71.	ALC. A.
Sworn and Subscribed to before me  this the 19th day of March 19 71.  /s/ Chester L. Frost  COUNTY JUDGE	ALC. A.
Sworn and Subscribed to before me  this the 19th day of March 19_71.  /s/ Chester L. Frost  COUNTY JUDGE  ON MOTION of Councilman Mayfield, seconded	ALC. A.
Sworn and Subscribed to before me  this the 19th day of March 19_71.  /s/ Chester L. Frost  COUNTY JUDGE  ON MOTION of Councilman Mayfield, seconded	ALC. A.

### OFFICE OF CRIMINAL COURT CLERK HAMILTON COUNTY CLYDE M. SANDERS, CLERK March 4, 1971

TO: HONORABLE CHESTER L. FROST, COUNTY JUDGE, HAMILTON COUNTY, TENNESSEE

REPORT OF CLERK'S FEES COLLECTED AND DISBURSED BY THE OFFICE OF THE CRIMINAL COURT CLERK AND OFFICE OF CLERK OF THE COURT OF GENERAL SESSIONS, CRIMINAL DIVISION:

FROM: February 1, 1971 THRU: February 28, 1971

Reference is made to the cash receipts in the records of both offices, which show in detail each item of collection and the

same are hereby made a part	of this report.	
RECEIPTS:	CRIMINAL COURT	SESSIONS COURT
Balance of Fees on hand as of Feb. 1, 1971	\$ 4,820.91	<pre>\$ None</pre>
Receipts for Feb. 1971	3,409.50	5,362.45
Excess Fees from Court of General Sessions	1,239.23	
TOT ALS:	<b>\$</b> 9,469.64	\$ 5,362.45
DISBURSEMENTS: Salaries:		
Clyde M. Sanders, Clerk	<b>\$</b> 1,375.00	
Leon Haley, Jr.	875.00	
Edna M. Camp	675.00	
Benton H. Pitts	550.00	
Sara M. Caperton	550.00	
Charles E. Crowe	550.00	
James P. Turner	575.00	
B. Gary Harris	550.00	
Walter A. Goldston	550.00	
Gifford L. Fuller	500.00	
Chas. H. Sutherland		725.00
Chas. H. McArthur		625.00
Floyd Wiggins		550,00
Daniel Seebeck		550.00
William L. Knowlen		550.00
Thomas Hopkins		550.00
Other:		
Railway Express Agency	23.70	
Am. Nat. Bank & Trust Co.		
Printing Check Book_	9.02	
TOTALS:	\$ 6,782.72	\$ <u>3,550</u> .00
BALANCE OF FEES AS OF Feb. 28, 1971	\$ <u>2,686.92</u> .	\$ 1,812.45
TE OF TENNESSEE) NTY OF HAMILTON) Clyde M. Sanders, Clerk of t minal Division, Court of Gen	he Criminal Court as eral Sessions, of s	nd Clerk of the

County, do hereby certify the foregoing to be a true and correct report of the Clerk's Fees collected and disbursed by me as such Clerk for: period from February 1, 1971 through February 28, 1971.

CHIMINAL COURT CLERK

Sworn and subscribed to before me

this 4th day of March,

My commission expires: Notary Public 8-13

******(1)

ROBERT M. SUMMITT, JUDGE

DAVID TOM WALKER, JUDGE

#### Circuit Court of Hamilton County

CHATTANOOGA, TENNESSEE 37402

LUCILE HIXSON, CLERK

(I)

TO THE HONORABLE CHESTER FROST, JUDGE HAMILTON COUNTY, TENNESSEE

Receipts for February, 1971 Balance Forwarded		\$ 17,198.06 10,163.35 27,361.41
DISBURSEMENTS:		
R. E. A. Express	7.60	
Addressograph-Multigraph Co.	18.20	
Bostitch	5.66	
Abe Shavin - Ace Hardware	14.41	
International Equipment	69.50	
R. E. A. Express	7.60	
T. H. Payne Co.	5.00	
Jo Ann Abercrombie	575.00	
Judith Brown	500.00	
Anna Crawford	500.00	
Carolyn Crowe	450.00	
Hannah Hale	525.00	
Phoebe Hamilton	575.00	
Bettye Held	575.00	
Lucile Hixson	1,375.00	
Judith Howard	725.00	
Mary Howard	500.00	
Gertrude Hunnicutt	725.00	
Vera Hutson	575.00	
Margie McGuffee	675.00	
Virginia Moses	450.00	
Pamela Rinbley	475.00	
Anne Rose	675.00	
Donald Sneed	250.00	
Joan Talley	450.00	
Keren Teague	450.00	
Paula Thompson	500.00	
Lois Whaley	525.00	
Louise Worley	500.00	
	12,677.97	21 (02 11
EXCESS	• • • • • •	14,683.44
L, LUCILE HIXSON, Clerk of the	Circuit Court	and General Sessions
Court hereby certify that the	foregoing is a	true and correct copy
of the receipts and disburseme	nts of Circuit	Court and Excess Fees

of the receipts and disburse from General Sessions Court.

LUCILE HIXSON, CLERK

Sworn to and subscribed before me this ______ day of March, 1971.

OFFICE OF REGISTER HAMILTON COUNTY, TENNESSEE FEE REPORT FOR FEBRUARY 1971

Balance on hand February 1st

\$20,412.67

Fees collected for February:
Recording fees \$8,
State fees

Total collected

8,817.50

TOTAL RECEIPTS

29,230.17 .

Disbursements:

Salaries:	
R. H. Thurman	\$ 840.00
Betty Thigpen	700.00
Sarah DeFriese	650.00
Evelyn Stoner	600.00
Betty Friederichsen	515.00
Carm Pegram	440.00
Gail Stiles	440.00
Janet Conyers	405.00
Dorothy Brammer	1375.00
	5965.00
Postmaster	1, 52

TOTAL DISBURSEMENTS

5,977.53

Balance February 28, 1971 \$23,252.64

8.01

I certify that the foregoing is a true report for the Month of February 1971.

Darothy P. Brammer

Sworn to and subscribed before me this 3rd day of March 1971.

Kopi-King Printing

My Commission Expuss Doc. 11, 1971

SHERIFF OFFICE OF E. Q. Evett HAMILTON COUNTY, TENNESSEE FINANCIAL STATEMENT FOR MONTH OF_ February _, 19_71_ \$ 3,576,02 Opening Cash Balance..... Receipts: \$ 2,850.50 County--Misdemeanor Costs. Waiting on Courts. Summoning Jurors. 10,341.25 -Felony Costs. State-1,262.87 Criminal Court—Fees..... Criminal Court, Sessions Division—Fees.... Circuit Court—Fees..... 5,719.30 1,065.00 867.75 Returning Prisoners.... Boarding Federal Prisoners... Boarding City Prisoners...... Boarding Red Bank - White Oak Prisoners..... 37,500.00 Ex-Officio Allowance 647**.**00 Workhouse Cases.... 164.60 Serving Foreign Papers.

Miscellaneous Alcoholic Co.

Activity 3/30 arey at from 505.00 45.78 \$67,570.54 Total Receipts..... \$69,990,52 Total Available Cash... **Disbursements:** <u>55,455.00</u> 240.00 247.40 Automobile Repairs. Gas and Oil..... Tires and Tubes. Telephone and Telegraph Alcololic College 36 any Office Expense Kitchen Expense... 153.00 Sanitation Expense.. Returning Prisoners Radio Service..... Other Expense (Specify Below) 75.00 Total Disbursements
Closing Cash Balance
Accounts Payable (See Detail Attached)
Surplus or (Deficit) 081, 31 869.82 Signed.... Sworn to and subscribed to before me, this the

#### PAYROLS FOR: EXPLOYES'S OF THE SHIPLEF FOR THE MOUTH OF FEBRUARY, 1971

H. G. Evatt From Soulter Hery 7. Schoolfield Hery 7. Schoolfield Hery 7. Schoolfield Hery 7. Schoolfield Hery 7. Schoolfield Hery 7. Schoolfield Hery 7. Schoolfield Hery 7. Schoolfield Herry 8. Fuller Herry 8. Dave Robert L. Movery	Sheriff	ĝ	1,375.00
Freid: Coulter	Chief Bookkeeper		635.00
Mary 7. Schoolfield	Co-Ordinator		450.00 510.00
lancerite V. Thite	Asott Bookkeeser		510.00 535.00 365.00
Luorey Saloy	Utility Clerk		365.00
Rehert O'Dell	Dispatcher		435.00
Judith M. Righer	Mispatoner Mispatoner		435.00 485.00
Grever C. Fuller	Dispatcher		535.00
Harry Bible	Jailer		535.00 515.00 257.50
Sammy L. Dave Rebert L. Movery Relah Murphy	Coilor Gailer		
_dobent_b_ konary "talah larahy	Failer		00000000000000000000000000000000000000
Heavy L. Patterson	Jeiler		500.00
Wiley Porkinson Shelhy Rogers	Joiler		515.00
Shoung Rogers	Tailer Toiler		535.00
Loung . Thomas Marley Stoe	Cailer		525.00
Charlette Boldon	latron		365.00
	Matron Matron		755.00 140.00
Brains T. Card	Latron		
Fauline Westbrooks	Matron		365.00 875.00
Edward 7. juncell	Chief Daputy		975.90
A. p. Wodullough Bobort Cormick	Assis Calea Tebusy		665.00 660.00
The savers	Dotective		570.00 570.00
E orl H. Wast	Detective		<i>5</i> 70.00
Stanley Levis	Matron Chief Deputy Ascit Chief Deputy Chief of Detectives Detective Detective Detective Detective		570.00 570.00
Caerl Medilliada	Detective		770.00
S	Detective Detective		310.00
7.3. Re 193	Detoctive		570.00 570.00
Clarerec Schroyer	Detective		570.00
Men Schorte Morer Shutters	Detective		£70.00
3. I. 1955 PRO PR	Detective		570.00
John D. Welt .	Detective Detective Detective Detective Detective Detective Detective Detective Detective Remarking Captain Captain Captain Patrol Jarmeant Fothel Sergeant Pothel Sergeant Pothel Sergeant Pothel Sergeant Pothel Sergeant		600.00 600.00
Nov Vila	- 56		600.00
74. 707110011 Jules Altorof 1.0400 Far of	Patrol Zargeart		570.60
1 30 30 0 202 02	Firmol Sergeint		576.00
ging. T. Skelten Lawier T. Thlier To get T. Dwithert Anethr T. Trees	Patrol Sermonat		570.00 570.00
The second of the second	Patrolian		570.00 595.00
THE OFFICE OF THE PARTY OF THE PARTY OF THE PARTY OF THE PARTY OF THE PARTY OF THE PARTY OF THE PARTY OF THE PARTY OF THE PARTY OF THE PARTY OF THE PARTY OF THE PARTY OF THE PARTY OF THE PARTY OF THE PARTY OF THE PARTY OF THE PARTY OF THE PARTY OF THE PARTY OF THE PARTY OF THE PARTY OF THE PARTY OF THE PARTY OF THE PARTY OF THE PARTY OF THE PARTY OF THE PARTY OF THE PARTY OF THE PARTY OF THE PARTY OF THE PARTY OF THE PARTY OF THE PARTY OF THE PARTY OF THE PARTY OF THE PARTY OF THE PARTY OF THE PARTY OF THE PARTY OF THE PARTY OF THE PARTY OF THE PARTY OF THE PARTY OF THE PARTY OF THE PARTY OF THE PARTY OF THE PARTY OF THE PARTY OF THE PARTY OF THE PARTY OF THE PARTY OF THE PARTY OF THE PARTY OF THE PARTY OF THE PARTY OF THE PARTY OF THE PARTY OF THE PARTY OF THE PARTY OF THE PARTY OF THE PARTY OF THE PARTY OF THE PARTY OF THE PARTY OF THE PARTY OF THE PARTY OF THE PARTY OF THE PARTY OF THE PARTY OF THE PARTY OF THE PARTY OF THE PARTY OF THE PARTY OF THE PARTY OF THE PARTY OF THE PARTY OF THE PARTY OF THE PARTY OF THE PARTY OF THE PARTY OF THE PARTY OF THE PARTY OF THE PARTY OF THE PARTY OF THE PARTY OF THE PARTY OF THE PARTY OF THE PARTY OF THE PARTY OF THE PARTY OF THE PARTY OF THE PARTY OF THE PARTY OF THE PARTY OF THE PARTY OF THE PARTY OF THE PARTY OF THE PARTY OF THE PARTY OF THE PARTY OF THE PARTY OF THE PARTY OF THE PARTY OF THE PARTY OF THE PARTY OF THE PARTY OF THE PARTY OF THE PARTY OF THE PARTY OF THE PARTY OF THE PARTY OF THE PARTY OF THE PARTY OF THE PARTY OF THE PARTY OF THE PARTY OF THE PARTY OF THE PARTY OF THE PARTY OF THE PARTY OF THE PARTY OF THE PARTY OF THE PARTY OF THE PARTY OF THE PARTY OF THE PARTY OF THE PARTY OF THE PARTY OF THE PARTY OF THE PARTY OF THE PARTY OF THE PARTY OF THE PARTY OF THE PARTY OF THE PARTY OF THE PARTY OF THE PARTY OF THE PARTY OF THE PARTY OF THE PARTY OF THE PARTY OF THE PARTY OF THE PARTY OF THE PARTY OF THE PARTY OF THE PARTY OF THE PARTY OF THE PARTY OF THE PARTY OF THE PARTY OF THE PARTY OF THE PARTY OF THE PARTY OF THE PARTY OF THE PARTY OF THE PARTY OF THE	- 40 CT 60 LIN 60 B 67		\$75.00 \$10.00
Ornania. Gollasa	Patrolon Fatrolon		1000
Falson Dattook Report Datto	rachos.cu Poimolosu		6.6.00
3 : 7 )0773	Estro: orn		27.50
31 : T OTTO Tinge, I, There	Turnology Lotrology		
7.00	rustol da Taltol da		
S. TO SEE SEE SEE SEE SEE SEE SEE SEE SEE SE	ริยังระดีโนลนี		535.00
July to the Total State	Start and the start of the start of the start of the start of the start of the start of the start of the start of the start of the start of the start of the start of the start of the start of the start of the start of the start of the start of the start of the start of the start of the start of the start of the start of the start of the start of the start of the start of the start of the start of the start of the start of the start of the start of the start of the start of the start of the start of the start of the start of the start of the start of the start of the start of the start of the start of the start of the start of the start of the start of the start of the start of the start of the start of the start of the start of the start of the start of the start of the start of the start of the start of the start of the start of the start of the start of the start of the start of the start of the start of the start of the start of the start of the start of the start of the start of the start of the start of the start of the start of the start of the start of the start of the start of the start of the start of the start of the start of the start of the start of the start of the start of the start of the start of the start of the start of the start of the start of the start of the start of the start of the start of the start of the start of the start of the start of the start of the start of the start of the start of the start of the start of the start of the start of the start of the start of the start of the start of the start of the start of the start of the start of the start of the start of the start of the start of the start of the start of the start of the start of the start of the start of the start of the start of the start of the start of the start of the start of the start of the start of the start of the start of the start of the start of the start of the start of the start of the start of the start of the start of the start of the start of the start of the start of the start of the start of the star		
ger T. Tillon	letroluci. Letrolet Regionales		الله الله الله الله الله الله الله الله
	10 Miles 1 Miles 1 Miles 1 Miles 1 Miles 1 Miles 1 Miles 1 Miles 1 Miles 1 Miles 1 Miles 1 Miles 1 Miles 1 Miles 1 Miles 1 Miles 1 Miles 1 Miles 1 Miles 1 Miles 1 Miles 1 Miles 1 Miles 1 Miles 1 Miles 1 Miles 1 Miles 1 Miles 1 Miles 1 Miles 1 Miles 1 Miles 1 Miles 1 Miles 1 Miles 1 Miles 1 Miles 1 Miles 1 Miles 1 Miles 1 Miles 1 Miles 1 Miles 1 Miles 1 Miles 1 Miles 1 Miles 1 Miles 1 Miles 1 Miles 1 Miles 1 Miles 1 Miles 1 Miles 1 Miles 1 Miles 1 Miles 1 Miles 1 Miles 1 Miles 1 Miles 1 Miles 1 Miles 1 Miles 1 Miles 1 Miles 1 Miles 1 Miles 1 Miles 1 Miles 1 Miles 1 Miles 1 Miles 1 Miles 1 Miles 1 Miles 1 Miles 1 Miles 1 Miles 1 Miles 1 Miles 1 Miles 1 Miles 1 Miles 1 Miles 1 Miles 1 Miles 1 Miles 1 Miles 1 Miles 1 Miles 1 Miles 1 Miles 1 Miles 1 Miles 1 Miles 1 Miles 1 Miles 1 Miles 1 Miles 1 Miles 1 Miles 1 Miles 1 Miles 1 Miles 1 Miles 1 Miles 1 Miles 1 Miles 1 Miles 1 Miles 1 Miles 1 Miles 1 Miles 1 Miles 1 Miles 1 Miles 1 Miles 1 Miles 1 Miles 1 Miles 1 Miles 1 Miles 1 Miles 1 Miles 1 Miles 1 Miles 1 Miles 1 Miles 1 Miles 1 Miles 1 Miles 1 Miles 1 Miles 1 Miles 1 Miles 1 Miles 1 Miles 1 Miles 1 Miles 1 Miles 1 Miles 1 Miles 1 Miles 1 Miles 1 Miles 1 Miles 1 Miles 1 Miles 1 Miles 1 Miles 1 Miles 1 Miles 1 Miles 1 Miles 1 Miles 1 Miles 1 Miles 1 Miles 1 Miles 1 Miles 1 Miles 1 Miles 1 Miles 1 Miles 1 Miles 1 Miles 1 Miles 1 Miles 1 Miles 1 Miles 1 Miles 1 Miles 1 Miles 1 Miles 1 Miles 1 Miles 1 Miles 1 Miles 1 Miles 1 Miles 1 Miles 1 Miles 1 Miles 1 Miles 1 Miles 1 Miles 1 Miles 1 Miles 1 Miles 1 Miles 1 Miles 1 Miles 1 Miles 1 Miles 1 Miles 1 Miles 1 Miles 1 Miles 1 Miles 1 Miles 1 Miles 1 Miles 1 Miles 1 Miles 1 Miles 1 Miles 1 Miles 1 Miles 1 Miles 1 Miles 1 Miles 1 Miles 1 Miles 1 Miles 1 Miles 1 Miles 1 Miles 1 Miles 1 Miles 1 Miles 1 Miles 1 Miles 1 Miles 1 Miles 1 Miles 1 Miles 1 Miles 1 Miles 1 Miles 1 Miles 1 Miles 1 Miles 1 Miles 1 Miles 1 Miles 1 Miles 1 Miles 1 Miles 1 Miles 1 Miles 1 Miles 1 Miles 1 Miles 1 Miles 1 Miles 1 Miles 1 Miles 1 Miles 1 Miles 1 Miles 1 Miles 1 Miles 1 Miles 1 Miles 1 Mil		60. 50
Page 168 . Tallandor	<u> </u>		£.5.99
Low T. Tildea  Town T. Tildea  The The T. Telepea  The The T. Telepea  The The T. Low  Town T. Low  Town T. Low  The The T. Low  The The T. Low  The The T. Low  The T. Low  The T. Low  The T. Low  The T. Low  The T. Low  The T. Low  The T. Low  The T. Low  The T. Low  The T. Low  The T. Low  The T. Low  The T. Low  The T. Low  The T. Low  The T. Low  The T. Low  The T. Low  The T. Low  The T. Low  The T. Low  The T. Low  The T. Low  The T. Low  The T. Low  The T. Low  The T. Low  The T. Low  The T. Low  The T. Low  The T. Low  The T. Low  The T. Low  The T. Low  The T. Low  The T. Low  The T. Low  The T. Low  The T. Low  The T. Low  The T. Low  The T. Low  The T. Low  The T. Low  The T. Low  The T. Low  The T. Low  The T. Low  The T. Low  The T. Low  The T. Low  The T. Low  The T. Low  The T. Low  The T. Low  The T. Low  The T. Low  The T. Low  The T. Low  The T. Low  The T. Low  The T. Low  The T. Low  The T. Low  The T. Low  The T. Low  The T. Low  The T. Low  The T. Low  The T. Low  The T. Low  The T. Low  The T. Low  The T. Low  The T. Low  The T. Low  The T. Low  The T. Low  The T. Low  The T. Low  The T. Low  The T. Low  The T. Low  The T. Low  The T. Low  The T. Low  The T. Low  The T. Low  The T. Low  The T. Low  The T. Low  The T. Low  The T. Low  The T. Low  The T. Low  The T. Low  The T. Low  The T. Low  The T. Low  The T. Low  The T. Low  The T. Low  The T. Low  The T. Low  The T. Low  The T. Low  The T. Low  The T. Low  The T. Low  The T. Low  The T. Low  The T. Low  The T. Low  The T. Low  The T. Low  The T. Low  The T. Low  The T. Low  The T. Low  The T. Low  The T. Low  The T. Low  The T. Low  The T. Low  The T. Low  The T. Low  The T. Low  The T. Low  The T. Low  The T. Low  The T. Low  The T. Low  The T. Low  The T. Low  The T. Low  The T. Low  The T. Low  The T. Low  The T. Low  The T. Low  The T. Low  The T. Low  The T. Low  The T. Low  The T. Low  The T. Low  The T. Low  The T. Low  The T. Low  The T. Low  The T. Low  The T. Low  The T. Low  The T. Low  The T. Low  The T. Low  The T. Low  T	Patro Long		
	ිකරු දින්නේක්ට රාජ් වා - බවුව ලෝක්ක්ට රාජ් වා		210.00
the profit is a finite of	Patrati		3.7.50
95 Als Legal Los A	The the paper of the second		5.7.00
Transport of the state of the state of the state of the state of the state of the state of the state of the state of the state of the state of the state of the state of the state of the state of the state of the state of the state of the state of the state of the state of the state of the state of the state of the state of the state of the state of the state of the state of the state of the state of the state of the state of the state of the state of the state of the state of the state of the state of the state of the state of the state of the state of the state of the state of the state of the state of the state of the state of the state of the state of the state of the state of the state of the state of the state of the state of the state of the state of the state of the state of the state of the state of the state of the state of the state of the state of the state of the state of the state of the state of the state of the state of the state of the state of the state of the state of the state of the state of the state of the state of the state of the state of the state of the state of the state of the state of the state of the state of the state of the state of the state of the state of the state of the state of the state of the state of the state of the state of the state of the state of the state of the state of the state of the state of the state of the state of the state of the state of the state of the state of the state of the state of the state of the state of the state of the state of the state of the state of the state of the state of the state of the state of the state of the state of the state of the state of the state of the state of the state of the state of the state of the state of the state of the state of the state of the state of the state of the state of the state of the state of the state of the state of the state of the state of the state of the state of the state of the state of the state of the state of the state of the state of the state of the state of the state of the state of the s	Potrolina		504.00 500
#####################################	201120100 20112010000000000000000000000		
	The fire and the second		#0# 00 #0# 00 #1# 00
14. 3. Tunos Try 10 0. Iorda 100 Torator Iuliana Tunos Jubilono	roteolos Zaseolos		#0#.00
್ಷಾಗಳಾಗಿ ಎಂದು ಪ್ರತಿಕೃತ್ತಿಗಳು ಎಂದು ಪ್ರತಿಕೃತ್ತಿ ಪ್ರಶಿಕ್ಷಿಕ್ಕಿಗಳು ಎಂದು			575.30 575.30
417   118   1641704   12   404401   144471   14	- Primaro Paras. - Primaro Lara		510.70
78:01:76:71 70:48:	Potrol ma		2000
orther atherfort	Potrol can		10000
Mrun sternor	Retrolasa		May 14 € 2 47

#### TAYROLL FOR: ELELOYETS OF THE SHEDITT FOR THE MONTH OF FEBRUARY, 1971

mal cll	Patrolman	535.00
Thurnen Staups	Patrolman Patrolman	535 00
J. Harvey Steele	Patrolman Patrolman	510.00
Denald The upson	Patrolman Patrolman	535.00 510.00 535.00
Milton Trot er	Patrolman	535.00
Willie Furner Chester Westfield	Fatrolman	535.00
Chesser Cestricate	Patrolman	535.00 535.00
James Wilken F. A. Wilson	Patrolman	595.00
John White	Patrolman	70.00
Bill Uren	Patrolnan	535.00
Joe Bush	Patrolman	140.00
Jaces Hardy	Patrolman	270.00
Glenn Broyles	Court Officer	525.00
Claude mersey	Court Officer	535.00
H. R. Long	Court Officer	5.00 5.05.00 460.00
A. I. Dempsey	Frecess Somver	460.00
In. F. Drew	Frocess Scrver	460.00
James G. Holder	Process Server	460.00
Bryant Muraer	Process Server	460.00
Donald Allen	Special Officer	70.00
Jack Baller	Special Officer	70.00
James Prothers	Special Officer	70.00 70.00
Owen Burns	Special Officer	70.00
Bleke Surton	Special Officer	70.00
J. Frenk Clark	Special Officer Special Officer	70.00
John A. Crawford	Special Officer	70.00
Terry Carr Un. E. Des ha, Jr.	Special Officer	70.00
Mitchell Durham	Special Officer	70.00
i. H. Garner	Special Officer	70.00
Tollage Green	Special Officer	70.00
Unllace Green'	Special Officer	70.00
deorge Minon	apacina Office:	70.00
Jagas G. Wudson	Special Officer	70.00
H. V. Janesay	Special Officer	70.00
Corne Tobason	Special Officer	70.90
Marey W. Maley	Special Officer	35.00
Johr Lanhan .	Special Officer	70.00
Kenneth Lee	Special Officer	70.00
Molv'n Lovelady	Phachel Officer	70.00
Binari 4. Totiasoa	Special Officer	70.00
L eslie Sat orfield	g ectal Officer	70.90
Oliver T. Struction	Special Castoon	35.00
Luther Miller	Special Officer	70.00 140.00
Ja Cy	Special Officer(Janison)	%9.39 ₹°5.00
Gohert All.	కొండడిని టెక్కి ఆ <b>జ</b> (గొండుకుండా) చేశాక కండాకుండా	570.00
Tohe Allipon	රා අදුරු පිනිස්සසන ටා අර්ග පිනිස්සසන	-70.00 -70.00
Harry Jooks	of vil Officer	570.00
3. Joseph Adriete	Oshes Ossason NAME OFFICE	570.00
minae e e minaire	3.44 A&STWOR	570.00
i. J. Price	ปัญษัญ Granos	570.00
B. F. Self	Strik Cilian	570.00
in I to a Stattoma	Citil Officer	570.00
John J. C. C. C. Co.	7: vat 2253 07	570.00
a dry resile, 3r.	03 44 Offices:	F70.00
	Sulp-Motelli,	55,755.00 500.00
Patriok C. Notfiold	Alcoholic Officer	500.00
	അവര്ക്കി	& EE 6.75

OFFICE OFH	. Q. Evatt	, SHERIFF	
HAMILTON CO	OUNTY, TENNESS	वान	
FINANCIAL STATEMENT FOR MONTH OF	Januar	y, 1971	-
Opening Cash Balance			\$ <b>8,</b> 925.08
Receipts:		h ach ro	
County—Misdemeanor Costs		\$ 4,094.50 544.00	
Waiting on Courts		1,629.00	
Summoning Jurors		8,575.50	
State—Felony Costs		1,234.76	
Criminal Court—Fees		743.44	
Criminal Court, Sessions Division—Fees		2,241.69	
Circuit Court—Fees		7:7.73	
Circuit Court, Sessions Division—Fees	***************************************	5,600,00	
Chancery Court Fees 1		761.93	
Returning Prisoners		940.00	
Boarding Federal Prisoners		1,108.00	
Boarding City Prisoners		136_50	
Boarding Red Bank - White Oak Prisoners Ex-Officio Allowance	***************************************	37,500.00	
Workhouse Cases		461.50	
Serving Foreign Papers		84.00	
wasswassas Sicrol Str. Fricore	70.0	76 25	
Misellancous Signal Tan. Fricone		156.00	
Dange to Entrol Cur by I ta Alcoholic Officer Salery	Sm; vn	I, 020.30 535.00-	
Total Receipts		252.00	\$ 72,310.10
Total Available Cash			\$ 63,985.02
Disbursements:		55.017.36	
Salaries		240.00	
Automobile Allowance		4 675 67	
Provisions		2 184 68	
Automobile Repairs		272.74	
Gas and Oil		1.30/1.25	
Tires and Tubes	CESONA TABLEST	520 00	
Office Expense		1,05,88	
Kitchen Expense			
Sanitation Expense			
Returning Prisoners		1,101.27	
Radio Service			
Other Expense (Specify Below)			
Two Defectives to Importic B	011001, 19: 02:		
ent to one or the order of the second	201 11000	16.25	0.00
Total Disbursements			\$ 6 , 9 6 7 , 9 12
Closing Cash Balance			<u>\$ 3,576.02</u>
Accounts Payable (See Detail Attached)	See-6		\$
Surplus or (Deficit)	/	1/1	\$
Q	gned/	Carre	
5.	gireu	0. 100	Sheriff
Sworn to and subscribed to before me, this	the	3 30	
	•		
day of March 19	71 //	, V., 2	1 2
	LID	wed fill 1	( de ladding
		, , , , , , , , , , , , , , , , , , ,	unty Court Clerk
<b>₩</b> ₩₩		.00	and court ofers
		12 7 91	71343 24

•

••

** . . . . . . . . .

#### PAYROLL FOR: EMPLOYEE'S OF THE SHERIFF FOR THE MONTH OF JANUARY, 1971

TT O STOCKE	Chamil 60		д	7. 077 00
H. Q. Evatt Frank Coulter	Sheriff		\$	1,375.00
	Chief Bookkeeper			635.00
Mary J. Schoolfield		•		450.00
Mary C. Sivley Marguerite M. White	Staff Secretary			510.00
Aubrey Haley	Assit. Bookkeeper			535.00
Robert O'Dell	Utility Clerk			365.00
Judith K. Rigler	Dispatcher			435.00
	Dispatcher			435.00
Louise Twyman	Dispatcher			485.00
Grover C. Fuller	Chief Jailer			535.00
Harry Bible Sammy L. Dave	Jailer Tailer			515.00
Robert L. Movery	Jailer			515.00
Ralph Murphy	Jailer			515.00
	Jailer			500.00
Henry L. Patterson Wiley Perkinson	Jailer			500.00
	Jailer . Tailer			515.00
	Jailer			515.00
Young M. Thomas	Jailer .			515.00 515.00
Harley Stoe	Jailer Hatron			272.00
Charlotte Bolden	Matron			365.00
Jewel Hardaway				365.00 140.00
Mary Hunter Barbar a J. Ward	Matron			140.00
	Hatron			140.00
Fauline Mestbrooks Eduard J. Hussell	Matron Chi of Deputy			365.00 875:00
	Chief Deputy Assit. Chief Deputy			
A. L. McCullough	Chief of Detectives			605.00 660.00
Robert Cornish	Datective			
Thomas Beavers Earl H. Gant				570.00 570.00
Stanley Lewis	Detective			
Carl Locke	Detective Detective			570.00
Wm. Landers	Detective			570.00 380.00
Mayne Mull	Detective			342.00
	Detective			
Oscar McMillian S. M. Welson	Detective			570.00 570.00
Na. Rebbs	Detective			570.00
Charence Schroyer	Detective			570.00
Max Sehorne	Detective			570.00
C. L. Westbrooks	Detective			570.00
John D. Holt	Captain			600.00
Noy Hale	Captain			600.00
Vi. Robinson	Captain			600.00
Jenes Arroycod	Patrol Sergeant			570.00
no os Farmer	Patrol Gergeant			570.00 570.00
Chas. J. Shelton	Patrol Sergeant			570.00 570.00
Marton J. Wilkey	Patrol Sergeant			770.00
Mobert F. Aurichart	Patro: man			535.00
Austin L. Burns	Patrolman Patrolman			535.00 510.00
Daniel E. Collins	Patrolisan			485.00
Howar Dowson Acbert David				407.UU
Omas. A. Burt	Patroluan Patroluan			535.00 523.50
-vrord Duggara	Patrolman			20.00
	Patrolman			70.00 140.00
Andrew J. Ellis Decais yackabee	Patrolan			£95.00
Clyde Hullander	Patrolman			535.00 535.00 119.00
Lax V. Milton	Patrolian			110 00
inga 7. millon ion Janes	Patrolaan			525.00
win M. Johnson	Potrolman			481.48
The me ". Johnson	Patroluen			525.00
id	Patrolinan			524 00
Jales (. Lane	Patrolman			535.00 535.00 510.00
Sobby J. Leamon	Petrolnan			510.00
Jonald LeCullough	Patroluan			525 00
Fletcher D. Millor	Patrolman			555.00
Dovad Marmach	Patrolaga			525 00
M. a. Longer	Patrolas			575.00
Fred Paul	Patrolaan			10000000000000000000000000000000000000
Ma. 3. reace	Fatrolina			535.00
fryin G. Partridge	Patrolman			535.00
Foster Phillips	Patrolean			535.00
Thomas Patledge	Patrolman			535.00 510.00
	Patrolman			124.88
Douglas Rutherford	Patrolman			495.00
Fred Stafford	Patrolman			522.50
Thurman Stamps	Patrolman			535.00
				J J J . O O

Payroll For:								
EMPLOYES'S OF	mug	SHERIFF	FOR	មានវិទ	MOMTH	CF.	JANUARY,	1971

		LICE OF
Grady Smith	Patrolman \$	495.00
J. Harvey Steele	Patroluan	535.00
Howard Shutters	Patrolman .	535.00 510.00
Donald Thompson	Patrolman	510.00
Milton Protter	Patrolman	535.00 535.00 535.00 535.00
Willie Turner	Patrolman	535.00
Chester estfield	Patrolman	535.00
Jales Wilken	Patrolman	535.00
F. A. Wilson	Fatrolman	535.00
John White	Patrolman	70.00
Bill Uren	Patrolma n	<i>5</i> 35 <b>.</b> 00
Joe Bush	Patrolman	140.00
James Hardy	Patrolman	210.00
Glenn Proyles	Court Officer	535.00
Claude Aersey	Court Officer	535.00
A. R. Long	Court Officer	535.00
A. L. Dempsey	Process Server	535.00 460.00
To P Trev	Process Server	460.00
James G. Holder	Process Gerver	460.00
Bryant Turner	Process Server	460.00
Donald Allen	Special Officer	70.00
Jack Ballew	Special Officer	70.00
	Special Officer	70.00
Comes Brothers	Special Officer	70.00
Oven Burns	Special Officer	70.00
Blake Burton W. Frank Clark	Special Officer	70.00
		70.00
John R. Grawford	Special Officer Special Officer	70.00
Terry Carr	Special Officer	70.00
Wm. E. DeSha, Jr.	Special Officer	70.00
Aitchell Durhau		70.00
H. H. Garner	Special Off icer Special Officer	70.00
Wallace Green		70.00
Wm. A. Goodman	Special Officer	70.00
George Mixson	Special Officer	70.00
James T. Hudson	Special Officer	70.00 70.00
R. 7. Janaway	Special Officer	
Mayne Johnson	Special Officer	70.00
John Lanhan	Special Officer	70.00
Henneth Lee	Special Officer	70.00
Melvin Lovelady	Special Officer	70.00
Edward E. Robinson	Special Officer	70.00
Leslie Satterfield	Special Officer	70.00
Luthe · Tilley	Special Officer	70.00
Wn. Acy	Special Officer (Janitor)	140.00
Robert Allen	Special Officer (Famitor)	31.5.00
John Allison	Civil Officer	570.00 570.00
Farry Cooke	Caval Officer	570.00
H. Jonah Harris	Civil Officer	570.00
Theodore Hyatte	Civil Officer	570.00
W. J. Moore	Civil Officer	570.00
H. L. Price	Civil Officer	570.00
D. F. Self	Civil Officer	570.00
Shelton Swafford	C ivil Officer	570.00
Johnnie lilbeite	Clvil Officer	570.00 570.00
Harry Moddle, Sr.	Civil Officer	570.00
. Con 19 12 12 12 12 12 12 12 12 12 12 12 12 12	Sub motal	55 817 36
Tentralor Tetficald	Alcoholic Office	520.00
Patrick Hatfield	Motel De v 2011	55,037,36

#### APRIL TERM 1971

STATE OF TENNESSEE )
COUNTY OF HAMILTON )

WEDNESDAY, APRIL 7, 1971

BE IT REMEMBERED, That on this the 7th day of April, 1971, a Regular Meeting of the County Council was begun and held at the Courthouse in the City of Chattanooga, when the following proceedings were had, to-wit:-

Present and presiding, the Honorable Chester L. Frost, Chairman.

The County Court Clerk called the Roll of the County Council and the following, constituting a Quorum, answered to their names: Councilman Long, Councilman Mayfield, Councilman Newell, Councilman Wilson and Judge Frost. Total present-5. Absent-0.

The invocation was given by Reverend Claude Quillen, Pastor of the Daisy United
Methodist Church, who was County Chaplain for the day.

ON MOTION of Councilman Mayfield, seconded by Councilman Wilson, to dispense with the reading of the Minutes of the previous meeting, treat same as read, approved, made a matter of record and filed. The foregoing Motion was unanimously Adopted by Acclamation. Total present-5. Absent-0.

ON MOTION of Councilman Newell, seconded by Councilman Wilson, to accept the resignations of County Manager Raymond L. Proctor and County Maintenance Supervisor Stewart M. Crowe effective April 20, 1971. The foregoing Motion was Adopted on a Roll Call vote, with the members of the County Council voting as follows: Councilman Long, "Aye"; Councilman Mayfield, "Aye", with deep regret; Councilman Newell, "Aye"; Councilman Wilson, "Aye"; Judge Frost, "Nay". Total "Aye" votes-4. Total "Nay" votes-1.

April 7, 1971

Judge Chester L. Frost and Members of the County Council

Please accept my resignation as County Manager effective April 20, 1971.

/s/ R. L. Proctor

Raymond L. Proctor

April 7, 1971

Judge Chester L. Frost and Members of the County Council

Please accept my resignation as County Maintenance

Supervisor effective April 20, 1971.

/s/ Stewart M. Crowe

Stewart M. Crowe

#### <u>APRIL TERM 1971</u>

RESOLUTION-TITLE-REZONING FROM AGRICULTURAL DISTRICT TO URBAN RESIDENTIAL DISTRICT A TRACT OF LAND BEING THE NORTHWEST 91' OF LOTS 3, 4, 5, AND ALL OF LOTS 26 & 27 OF CHATTANOOGA GARDEN FARMS. (TAX PARCEL 1650-15-5). THIS TRACT IS LOCATED SOME 450' NORTHWEST OF HALE ROAD, FRONTS 819.04' ON THE SOUTH LINE OF CRABTREE ROAD, FRONTS 534' ON THE EAST LINE OF CRABTREE ROAD, AND EXTENDS SOUTHEASTWARDLY FOR 751', THENCE NORTHEASTWARDLY FOR 860.8' TO THE SOUTH LINE OF CRABTREE ROAD, THE POINT OF BEGINNING.

BE IT RESOLVED, BY THE COUNTY COUNCIL OF HAMILTON COUNTY, TENNESSEE, IN SESSION ASSEMBLED:-

WHEREAS, The American Home Builders, Inc., by Mr. Fred J. Osborne, President petitioned The Chattanooga-Hamilton County Regional Planning Commission to rezone a tract of land located Northwest of Hale Road and South and East lines of Crabtree Road, and said Planning Commission after hearing recommended that said petition be approved; and

WHEREAS, Mr. Osborne requested that the County Council consider said petition and notice has been published in a newspaper in general circulation in Hamilton County that the County Council would hold a public hearing on April 7, 1971, concerning the passage of this Resolution, as required by law, and such hearing having been held.

NOW, THEREFORE, BE IT RESOLVED, BY THE COUNTY COUNCIL OF HAMILTON COUNTY, TENNESSEE, IN SESSION ASSEMBLED: That the Zoning Resolution of Hamilton County be amended to rezone from Agricultural District to Urban Residential District a tract of land being the Northwest 91' of Lots 3, 4, 5 and all of Lots 26 & 27 of Chattanooga Garden Farms. (Tax Parcel 1650-15-5). This tract is located some 450' Northwest of Hale Road, fronts \$19.04' on the South line of Crabtree Road, fronts 534' on the East line of Crabtree Road, and extends Southeastwardly for 751', thence Northeastwardly for 860.8' to the South line of Crabtree Road, the point of beginning.

BE IT FURTHER RESOLVED, that this Resolution take effect from and after its passage, the public welfare requiring it.

/s/ Luke Wilson
MEMBER OF THE COUNTY COUNCIL

ON MOTION of Councilman Wilson, seconded by Councilman Long, the foregoing Resolution was unanimously Adopted by Acclamation. Total present-5. Absent-0.

RESOLUTION-TITLE-ACCEPTING BID OF OWNBEY SHEET METAL COMPANY FOR TWO AIR-CONDITIONERS TO BE INSTALLED IN THE AMOUNT OF \$5675.00. ONE 5-TON UNIT FOR MRS. HIXSON'S OFFICE IN THE AMOUNT OF \$2275.00 AND ONE 7½-TON UNIT FOR MR. NOBLE'S OFFICE, IN THE AMOUNT OF \$3400.00.

BE IT RESOLVED, BY THE COUNTY COUNCIL OF HAMILTON COUNTY, TENNESSEE, IN SESSION ASSEMBLED:-

WHEREAS, the bid of Ownbey Sheet Metal Company was considered the lowest and best bid received.

NOW THEREFORE BE IT RESOLVED BY THE COUNTY COUNCIL OF HAMILTON COUNTY,
TENNESSEE IN SESSION ASSEMBLED: That the Purchasing Agent is hereby authorized to

#### -APRIL TERM 1971

accept the bid of Ownbey Sheet Metal Company for two air conditioners in the amount of \$5675.00.

Same to be paid out of the County General Fund.

BE IT FURTHER RESOLVED: That this resolution take effect from and after its passage, the public welfare requiring it.

/s/ Luke Wilson
MEMBER OF THE COUNTY COUNCIL

ON MOTION of Councilman Wilson, seconded by Councilman Long, the foregoing following
Resolution was unanimously Adopted on a Roll Call vote, with the/members of the County
Council being present and voting "Aye": Councilman Long, Councilman Mayfield, Councilman
Newell, Councilman Wilson and Judge Frost. Total present-5. Absent-0.

RESOLUTION-TITLE-REZONING FROM RURAL RESIDENTIAL AND AGRICULTURAL DISTRICTS TO LOCAL BUSINESS DISTRICT THE FOLLOWING TRACTS OF LAND BEING A PART OF THE SOUTHEAST QUARTER OF SECTION 11, TOWNSHIP 2, RANGE 5, WEST OF THE BASIS LINE OCOEE DISTRICT:

- 1. THIS TRACT IS LOCATED 437.5' NORTH OF THE NORTH LINE OF CUMMINGS HIGHWAY, FRONTS 210' ON THE WEST LINE OF I-24 RIGHT-OF-WAY, THENCE CONTINUES ALONG THE FREEWAY FENCE IN A NORTHEASTWARDLY DIRECTION FOR 105', THENCE WESTWARDLY ALONG THE NORTHERN LINE OF THE SOUTHEAST QUARTER OF SECTION 11 FOR 270', THENCE SOUTHWARDLY ALONG THE EASTERN LINE OF THE FARMER TRACT FOR 300', THENCE EASTWARDLY FOR 180' TO THE WESTERN LINE, TAX PARCEL 3314-8-11 OF THE I-24 RIGHT-OF-WAY, THE POINT OF BEGINNING.
- 2. THIS TRACT IS LOCATED AT THE NORTHWEST INTERSECTION OF CUMMINGS HIGHWAY AND I-24, FRONTS 30' ON THE I-24 RIGHT-OF-WAY, AND EXTENDS WESTWARDLY 40', THENCE EXTENDS SOUTHWARDLY FOR 30' TO THE CUMMINGS HIGHWAY AND I-24 INTERESECTION, THUS FORMING A TRIANGULAR PARCEL OF LAND, TAX PARCEL 3314-8-10.

BE IT RESOLVED, BY THE COUNTY COUNCIL OF HAMILTON COUNTY, TENNESSEE, IN SESSION ASSEMBLED: -

WHEREAS, Mr. & Mrs. Alfred J. Samples petitioned The Chattanooga- Hamilton County Regional Planning Commission to rezone two tracts of land, one located on the North line of Cummings Highway and the other located at the Northwest intersection of Cummings Highway and I-24, and said Planning Commission after hearing recommended that said petition be denied for the first tract and approved for the second tract; and

WHEREAS, Mr. & Mrs. Samples requested that the County Council consider said petition and notice has been published in a newspaper in general circulation in Hamilton County that the County Council would hold a public hearing on April 7, 1971, concerning the passage of this Resolution, as required by law, and such hearing having been held.

NOW, THEREFORE, BE IT RESOLVED, BY THE COUNTY COUNCIL OF HAMILTON COUNTY,
TENNESSEE, IN SESSION ASSEMBLED: That the Zoning Resolution of Hamilton County be amended to rezone from Rural Residential and Agricultural Districts to Local Business District the following tracts of land being a part of the Southeast Quarter of the Southeast
Quarter of Section 11, Township 2, Range 5, West of the Basis Line Ocoee District.

1. This tract is located 437.5' North of the North line of Cummings Highway,

fronts 210' on the West line of I-24 right-of-way, thence continues along the freeway fence in a Northeastwardly direction for 105', thence Westwardly along the Northern line of the Southeast Quarter of the Southeast Quarter of Section 11 for 270', thence Southwardly along the Eastern line of the Farmer tract for 300', thence Eastwardly for 180' to the Western line, Tax Parcel 3314-8-11 of the I-24 right-of-way, the point of beginning.

2. This tract is located at the Northwest intersection of Cummings Highway and I-24, fronts 30' on the I-24 right-of-way, and extends Westwardly 40', thence extends Southwardly for 30' to the Cummings Highway and I-24 intersection, thus forming a triangular parcel of land, Tax Parcel 3314-8-10.

BE IT FURTHER RESOLVED, that this Resolution take effect from and after its passage, the public welfare requiring it.

/s/ Frank Newell
MEMBER OF THE COUNTY COUNCIL

ON MOTION of Councilman Newell, seconded by Councilman Long, the foregoing Resolution was unanimously Adopted by Acclamation. Total present-5. Absent-0.

RESOLUTION-TITLE-REZONING FROM AGRICULTURAL DISTRICT
TO URBAN RESIDENTIAL DISTRICT A TRACT OF LAND BEING
A PART OF THE SOUTHWEST QUARTER OF SECTION 19, TOWNSHIP 5,
NORTH OR 1 SOUTH, RANGE 2, WEST OF THE BASIS LINE IN THE
OCOEE DISTRICT. THIS TRACT IS LOCATED SOME 579' NORTH OF
THE TENNESSEE-GEORGIA STATE LINE, FRONTS 227' ON THE WEST
LINE OF GRAYSVILLE ROAD AND EXTENDS SOUTHWESTWARDLY FOR
268' TO NEIGHBORHOOD ROAD, FRONTS 200' ON THE EAST LINE OF
NEIGHBORHOOD ROAD AND EXTENDS NORTHEASTWARDLY FOR 150',
THENCE SOUTHWARDLY 33', THENCE NORTHEASTWARDLY FOR 224' TO
GRAYSVILLE ROAD, THE POINT OF BEGINNING. TAX PARCEL 32924-4.

BE IT RESOLVED, BY THE COUNTY COUNCIL OF HAMILTON COUNTY, TENNESSEE, IN SESSION ASSEMBLED:-

WHEREAS, Mr. & Mrs. Thomas M. Love petitioned The Chattanooga-Hamilton County
Regional Planning Commission to rezone a tract of land located on Graysville Road and
Neighborhood Road, and said Planning Commission after hearing recommended that said petition be approved; and

WHEREAS, Mr. & Mrs. Love requested that the County Council consider said petition and notice has been published in a newspaper in general circulation in Hamilton County that the County Council would hold a public hearing on April 7, 1971, concerning the passage of this Resolution, as required by law, and such hearing having been held.

NOW, THEREFORE, BE IT RESOLVED, BY THE COUNTY COUNCIL OF HAMILTON COUNTY,
TENNESSEE, IN SESSION ASSEMBLED: That the Zoning Resolution of Hamilton County be amended to rezone from Agricultural District to Urban Residential District a tract of land being a part of the Southwest Quarter of Section 19, Township 5, North or 1 South, Range 2, West of the Basis line in the Ocoee District. This tract is located some 579' North of the Tennessee-Georgia State Line, fronts 227' on the West line of Graysville Road and extends Southwestwardly for 268' to Neighborhood Road, fronts 200' on the East line of Neighborhood Road, and extends Northeastwardly for 150', thence Southwardly 33', thence Northeastwardly for 224' to Graysville Road, the point of beginning. Tax Parcel 3292-4-4.

#### APRIL TERM 1971

BE IT FURTHER RESOLVED, that this Resolution take effect from and after its passage, the public welfare requiring it.

/s/ Bob Long

ON MOTION of Councilman Long, seconded by Councilman Wilson, the foregoing Resolution was unanimously DENIED by Acclamation. Total present-5. Absent-0.

RESOLUTION-TITLE-REZONING FROM AGRICULTURAL TO RURAL RESIDENTIAL DISTRICT A TRACT OF LAND BEING THE EAST OF THE SE QUARTER OF SECTION 3, RANGE 3, WEST, FRACTIONAL TOWNSHIP 5 NORTH. THIS TRACT IS LOCATED SOME 1850' SE OF HIGHWAY 58, BEING 340' NORTH OF AND PARALLEL WITH HARRISON-OOLTEWAH ROAD FOR 310' TO THE DIVIDING LINE OF SECTION 3 & 10, THENCE EASTWARDLY ALONG SAID SECTION LINE FOR 1050' TO THE EASTERN LINE OF SECTION 3, THENCE NORTHEASTWARDLY ALONG THE EASTERN LINE OF SECTION 3 FOR 2640' THENCE NORTHWESTWARDLY FOR 1320', THENCE SOUTHWESTWARDLY FOR SOME 2500' TO A POINT 340' NORTH OF THE C/L OF HARRISON-OOLTEWAH ROAD, THE POINT OF BEGINNING.

BE IT RESOLVED, BY THE COUNTY COUNCIL OF HAMILTON COUNTY, TENNESSEE, IN SESSION ASSEMBLED:-

WHEREAS, Messrs. Terry Wall and Martin McNabb petitioned The ChattanoogaHamilton County Regional Planning Commission to rezone a tract of land located Southeast
of Highway 58 and parallel with Harrison-Ooltewah Road, and said Planning Commission
after hearing recommended that said petition be approved; and

WHEREAS, Messrs. Wall and McNabb requested that the County Council consider said petition and notice has been published in a newspaper in general circulation in Hamilton County that the County Council would hold a public hearing on April 7, 1971, concerning the passage of this Resolution, as required by law, and such hearing having been held.

NOW, THEREFORE, BE IT RESOLVED, BY THE COUNTY COUNCIL OF HAMILTON COUNTY,
TENNESSEE, IN SESSION ASSEMBLED: That the Zoning Resolution of Hamilton County be amended to rezone from Agricultural District to Rural Residential District a tract of land being the East 1/2 of the Southeast Quarter of Section 3, Range 3 West, Fractional Township 5 North. This tract is located some 1850' Southeast of Highway #58, being 340' North of and parallel with Harrison-Ooltewah Road for 310' to the dividing line of Sections 3 & 10, thence Eastwardly along said Section line for 1050' to the Eastern line of Section 3, thence Northeastwardly along the Eastern line of Section 3 for 2640', thence Northewestwardly for 1320', thence Southwestwardly for some 2500' to a point 340' North of the center line of Harrison-Ooltewah Road, the point of beginning.

BE IT FURTHER RESOLVED, that this Resolution take effect from and after its passage, the public welfare requiring it.

/s/ Bob Long
MEMBER OF THE COUNTY COUNCIL

ON MOTION of Councilman Long, seconded by Councilman Mayfield, the foregoing Resolution was unanimously Adopted by Acclamation. Total present-5. Absent-0.

#### <u>APRIL TERM 1971</u>

RESOLUTION-TITLE-REZONING FROM AGRICULTURAL DISTRICT TO URBAN RESIDENTIAL DISTRICT A TRACT OF LAND BEING IN THE NORTHWEST 4 OF SECTION 23, TOWNSHIP 6, NORTH 2 SOUTH, RANGE 3, WEST OF THE BASIS LINE OCOEE DISTRICT. THIS TRACT IS LOCATED SOME 1280' SOUTH OF THE SOUTH LINE OF PANAVISTA LANE, BEING 190' EAST OF AND PARALLEL WITH CONCORD ROAD FOR 220' AND EXTENDS SOUTHEASTWARDLY BETWEEN PARALLEL LINES FOR 800'.

BE IT RESOLVED, BY THE COUNTY COUNCIL OF HAMILTON COUNTY, TENNESSEE, IN SESSION ASSEMBLED:-

WHEREAS, Mr. Charles E. Bailey, Jr. petitioned The Chattanooga-Hamilton County
Regional Planning Commission to rezone a tract of land located on the South line of Panavista Lane and parallel with Concord Road, and said Planning Commission after hearing
recommended that said petition be approved; and

WHEREAS, Mr. Bailey requested that the County Council consider said petition and notice has been published in a newspaper in general circulation in Hamilton County that the County Council would hold a public hearing on April 7; 1971, concerning the passage of this Resolution, as required by law, and such hearing having been held.

NOW, THEREFORE, BE IT RESOLVED, BY THE COUNTY COUNCIL OF HAMILTON COUNTY,

TENNESSEE, IN SESSION ASSEMBLED: That the Zoning Resolution of Hamilton County be amended to rezone from Agricultural District to Urban Residential District a tract of land being in the Northwest 4 of Section 23, Township 6, North 2 South, Range 3, West of the Basis line Ocoee District. This tract is located some 1280' South of the South line of Panavista Lane, being 190' East of and parallel with Concord Road for 220' and extends Southeastwardly between parallel lines for 800'.

BE IT FURTHER RESOLVED, that this Resolution take effect from and after its passage, the public welfare requiring it.

/s/ Bob Long MEMBER OF THE COUNTY COUNCIL

ON MOTION of Councilman Long, seconded by Councilman Mayfield, the foregoing Resolution was unanimously Adopted by Acclamation. Total present-5. Absent-0.

RESOLUTION-TITLE-REZONING FROM AGRICULTURAL AND RURAL RESIDENTIAL DISTRICTS TO URBAN RESIDENTIAL DISTRICT A TRACT OF LAND BEING A PART OF LOT 6, WENDY HILLS SUB-DIVISION AND SOME UNDEVELOPED LAND SOUTH OF CHARWOOD ESTATES. THIS TRACT IS LOCATED EAST OF WILDER ROAD, FRONTS SOME 230' ON THE NORTH LINE OF GRUBB ROAD, SOME 100' ON REALIGNED WILDER ROAD, THENCE EXTENDS NORTH-EASTWARDLY ALONG THE REAR LOT LINES OF LOTS 1 THRU 6, WENDY HILLS SUBDIVISION FOR 680', THENCE EASTWARDLY ALONG THE SOUTH LINE OF CHARWOOD ESTATES AND ITS DIRECT EXTENSION FOR SOME 1130', THENCE SOUTHEASTWARDLY 275' TO A POINT, THENCE SOUTHWESTWARDLY 287 TO A POINT, THENCE SOUTHEASTWARDLY FOR 60°, THENCE SOUTHEASTWARDLY FOR 400' TO THE NORTHWEST CORNER OF THE J. C. GOSHORN TRACT, THENCE SOUTHWESTWARDLY ALONG THE WESTERN LINE OF SAID GOSHORN TRACT FOR 200', THENCE NORTHWESTWARDLY ALONG THE H. H. PETTY TRACT FOR 180', THENCE SOUTHWESTWARDLY FOR 439.5', THENCE NORTHWESTWARDLY 415', THENCE NORTHWARDLY 195' TO A POINT, THENCE SOUTHWESTWARDLY FOR 350', THENCE NORTHWESTWARDLY FOR 325', TO THE EAST LINE OF THURMAN LANE, THENCE NORTHWESTWARDLY 30.5° CROSSING THURMAN LANE, THENCE NORTHEASTWARDLY 107 ALONG THE SOUTH LINE OF THURMAN LOT, THENCE NORTHWESTWARDLY 107', THENCE SOUTHWESTWARDLY FOR 107', THENCE NORTHWESTWARDLY FOR 65', THENCE SOUTHWESTWARDLY FOR SOME 560' TO THE NORTH LINE OF GRUBB ROAD, THE POINT OF BEGINNING.

#### APRIL TERM 1971

BE IT RESOLVED, BY THE COUNTY COUNCIL OF HAMILTON COUNTY, TENNESSEE, IN SESSION ASSEMBLED:-

WHEREAS, Mr. John Sutton, Jr. petitioned The Chattanooga-Hamilton County
Regional Planning Commission to rezone a tract of land located East of Wilder Road and
fronts on the North line of Grubb Road, and said Planning Commission after hearing recommended that said petition be approved; and

WHEREAS, Mr. Sutton requested that the County Council consider said petition and notice has been published in a newspaper in general circulation in Hamilton County that the County Council would hold a public hearing on April 7, 1971, concerning the passage of this Resolution, as required by law, and such hearing having been held.

NOW, THEREFORE, BE IT RESOLVED, BY THE COUNTY COUNCIL OF HAMILTON COUNTY, TENNESSEE, IN SESSION ASSEMBLED: That the Zoning Resolution of Hamilton County be amended to rezone from Agricultural and Rural Residential Districts to Urban Residential District a tract of land being a part of Lot 6, Wendy Hills Subdivision and some undeveloped land South of Charwood Estates. This tract is located East of Wilder Road, fronts some 230' on the North line of Grubb Road, some 100' on realigned Wilder Road, thence extends Northeastwardly along the rear lot lines of Lots 1 thru 6, Wendy Hills Subdivision for 680', thence Eastwardly along the South line of Charwood Estates and its direct extension for some 1130', thence Southeastwardly 275' to a point, thence Southwestwardly 287' to a point, thence Southeastwardly for 60', thence Southeastwardly for 400' to the Northwest corner of the J. C. Goshorn tract, thence Southwestwardly along the Western line of said Goshorn tract for 200', thence Northwestwardly along the H. H. Petty tract for 180', thence Southwestwardly for 439.5', thence Northwestwardly 415', thence Northwardly 195' to a point, thence Southwestwardly for 350', thence Northwestwardly for 325' to the East line of Thurman Lane, thence Northwestwardly 30.5' crossing Thurman Lane, thence Northeastwardly 107' along the South line of Thurman lot, thence Northwestwardly 107', thence Southwestwardly for 107', thence Northwestwardly for 65', thence Southwestwardly for some 560' to the North line of Grubb Road, the point of beginning.

BE IT FURTHER RESOLVED, that this Resolution take effect from and after its passage, the public welfare requiring it.

/s/ Bob Long
MEMBER OF THE COUNTY COUNCIL

ON MOTION of Councilman Long, seconded by Councilman Mayfield, the foregoing Resolution was unanimously Adopted by Acclamation. Total present-5. Absent-0.

Judge Chester Frost announced that the Budget Hearings will be started on June 1, 2, 3 and 4th of 1971, for the new fiscal year beginning July 1, 1971.

RESOLUTION-TITLE-ACCEPTING THE BID OF RALPH MILLER AND BENNIE WICKS FOR THE SALE OF OBSOLETE EQUIPMENT LOCATED AT THE WHITE OAK SHOP IN THE AMOUNT OF \$834.00.

BE IT RESOLVED, BY THE COUNTY COUNCIL OF HAMILTON COUNTY, TENNESSEE, IN SESSION ASSEMBLED:-

WHEREAS, in response to public advertisement bids were received for the sale of equipment and,

WHEREAS, the bid of Ralph Miller and Bennie Wicks was considered the knighest received as follows:

Ralph Miller - 1 - 1959 Chevrolet 4 dr. sedan	\$37.00
	*
Bennie Wicks - 1 - 1958 Dodge Dump	285.00
1 - 1958 Dodge Dump	285.00
1 - 1957 Ford Dump	85.00
1 - 1954 Int. Cab & Chassis	65.00
7 - Chain Saws	77.00

NOW THEREFORE BE IT RESOLVED BY THE COUNTY COUNCIL OF HAMILTON COUNTY, TENNESSEE IN SESSION ASSEMBLED: That the Purchasing Agent is hereby authorized to accept the bid of Ralph Miller and Bennie Wicks for the sale of equipment in the amount of \$834.00.

BE IT FURTHER RESOLVED: That this resolution take effect from and after its passage, the public welfare requiring it.

/s/ Bob Long
MEMBER OF THE COUNTY COUNCIL

ON MOTION of Councilman Long, seconded by Councilman Wilson, the foregoing Resolution was unanimously Adopted on a Roll Call vote, with the following members of the Council being present and voting "Aye": Councilman Long, Councilman Mayfield Councilman Newell, Councilman Wilson and Judge Frost. Total present-5. Absent-0.

ON MOTION of Councilman Long, seconded by Councilman Wilson, to delay for 30 days any action on the Bid of Power Equipment Company for Highway Equipment. The foregoing Motion was unanimously Adopted by Acclamation. Total present-5. Absent-0.

ON MOTION of Councilman Long, seconded by Councilman Wilson, and on Roll Call vote it was voted to accept the bid of B. F. Jones Carpet Company for carpet for the Courthouse in the amount of \$5,445.00. The Purchasing Department had recommended the bid of Arthur Paty in the amount of \$7,535.00 inasmuch as he had presented samples which met or exceeded specifications. Mr. Jones failed to submit a sample until the matter was presented in open Council Meeting. The foregoing Motion was Adopted on a Roll Call vote, with the members of the County Council voting as follows: Councilman Long, "Aye"; Councilman Mayfield, "Aye"; Councilman Newell, "Aye"; Councilman Wilson, "Aye"; Judge Frost, "Nay". Total "Aye" votes-4. Total "Nay" votes-1.

ON MOTION of Councilman Mayfield, seconded by Councilman Wilson, that the Reports of the various County Officials and County Institutions be Accepted, treat same as read, approved, made a matter of record and filed. The foregoing Motion was unanimously Adopted by Acclamation. Total present-5. Absent-0. (FOR PHOTOSTATS SEE PAGES 181-A THROUGH 181-H).

RESOLUTION-TITLE-AUTHORITY TO GRANT TWENTY-FIVE THOUSAND DOLLARS (\$25,000.00) MAXIMUM EXEMPTION FROM TAXES ON THE PROPERTY OF MARION C. YOUNG IN ACCORDANCE WITH TENNESSEE CODE ANNOTATED 67-509 WITH AMENDMENTS ADDING EXEMPTIONS TO DISABLED VETERANS.

COUNTY

Historiagna Holsicational Society, Err.
212 North Highland Park Avenue
Ty 1971 and Educate For March February 71

TROOMS Office Trian United Fund	RECAPITULATION		LAST MONTH	TOTAL TO DATE	YEARLY BUDGET	estimate This month
	Cash Bolence or Deficit, Beginning of Period		3,154,46	2,418,62		4.031.09
Appropriation from Critical Fund  TOTAL INCOME  8,660.97 13,636.96 9,666.  BUPENISPERISE  4,629.88 9,605.87 4,200.  Con Edians or botion, find of Period  4,031.09 4,031.09 5,465.  INCORPERIATIONS  1,333.33 2,666.66 16,000.00 1,333.  APPROXIMATIONS  1,333.33 2,666.66 16,000.00 1,333.  ORIGINATIONS  1,333.33 2,666.66 16,000.00 1,333.  ORIGINATIONS  20,000.00 24.  Remarked Carrier  44.00 184.00 184.00 180.00 24.  Remarked Carrier  44.00 184.00 184.00 1,000.00 26.  Remarked First Firsts  112.50 142.50 1,200.00 98.  Remarked First Firsts  227.18 230.18 135.00 4.931.  ELISTICAL ACCINCY INCOME  8,660.97 13,636.96 51,135.00 9,666.  United Find Affection  COMAN FORM COMEN STATE STATE STATE STATE STATE STATE STATE STATE STATE STATE STATE STATE STATE STATE STATE STATE STATE STATE STATE STATE STATE STATE STATE STATE STATE STATE STATE STATE STATE STATE STATE STATE STATE STATE STATE STATE STATE STATE STATE STATE STATE STATE STATE STATE STATE STATE STATE STATE STATE STATE STATE STATE STATE STATE STATE STATE STATE STATE STATE STATE STATE STATE STATE STATE STATE STATE STATE STATE STATE STATE STATE STATE STATE STATE STATE STATE STATE STATE STATE STATE STATE STATE STATE STATE STATE STATE STATE STATE STATE STATE STATE STATE STATE STATE STATE STATE STATE STATE STATE STATE STATE STATE STATE STATE STATE STATE STATE STATE STATE STATE STATE STATE STATE STATE STATE STATE STATE STATE STATE STATE STATE STATE STATE STATE STATE STATE STATE STATE STATE STATE STATE STATE STATE STATE STATE STATE STATE STATE STATE STATE STATE STATE STATE STATE STATE STATE STATE STATE STATE STATE STATE STATE STATE STATE STATE STATE STATE STATE STATE STATE STATE STATE STATE STATE STATE STATE STATE STATE STATE STATE STATE STATE STATE STATE STATE STATE STATE STATE STATE STATE STATE STATE STATE STATE STATE STATE STATE STATE STATE STATE STATE STATE STATE STATE STATE STATE STATE STATE STATE STATE STATE STATE STATE STATE STATE STATE STATE STATE STATE STATE STATE STATE STATE STATE STATE STATE STATE STATE STATE STATE STATE STATE STATE STATE STATE STATE STATE STATE STATE	Income Other Than United Fund		5,506.51	11,219,34	51,135,00	5.635.33
TOTAL INCOME  8,660.97 13,636.96 9.665.  EMPRISHMENT  Coff Defense or Dollar, End of Puriod 4,031.09 4,031.09 5,465.  ENCERTS  APPROPRIATIONS  1,2333.33 2,666.66 16,000.00 1,333.  OTHER INCOME  Deg Top Selbo 3,559.00 7,611.50 29,000.00 3,920.  Soldar Derid 2,230.50 383.50 2,000.00 260.  Allend Accord 44.00 184.00 1,800.00 24.  Allend From Gibra of Endad 2,271.18 230.18 135.00 98.  Richelineaus and Endand 2,271.18 230.18 135.00 98.  Endand Gibra Gibra Gibra State State State State State State State State State State State State State State State State State State State State State State State State State State State State State State State State State State State State State State State State State State State State State State State State State State State State State State State State State State State State State State State State State State State State State State State State State State State State State State State State State State State State State State State State State State State State State State State State State State State State State State State State State State State State State State State State State State State State State State State State State State State State State State State State State State State State State State State State State State State State State State State State State State State State State State State State State State State State State State State State State State State State State State State State State State State State State State State State State State State State State State State State State State State State State State State State State State State State State State State State State State State State State State State State State State State State State State State State State State State State State State State State State State State State State State State State State State State State State State State State State State State State State State State State State State State State State State State State State State State State State State State State S	Appropriation from United Fund					
DEPENDENCES   4,629.88   9,605.87   4,200.			8,660.97	13,636.96		9,666.42
Cost   Delicate or Bolich, End of Poriod						
DECEMBED   1,333.33   2,666.66   16,000.00   1,333.						
DECEMBED   1,333.33   2,666.66   16,000.00   1,333.						
Section of Berkin, and of Period   4,031.09   4,031.09   5,465.	EXPENDITURES		4.629.88	9.605.87		4.200.95
### PROCESS   1,333.33   2,666.66   16,000.00   1,333.    OFFIRE INCOMS   1,333.33   2,666.66   16,000.00   1,333.   OFFIRE INCOMS   3,559.00   7,611.50   29,000.00   3,920.   Stabler Cared   230.50   383.50   3,000.00   260.   Animaly Adapted   44.00   184.00   1,800.00   24.   Reunal Ress   112.50   142.50   1,200.00   98.   Manufacturation and Related   227,18   230.18   135.00     Effects Office Care   3,154.46   2,418.62   4,031.   SUSTRIVAL_ACCINCY INCOMS   8,660.97   13,636.96   51,135.00   9.666.   United Food Affection   Chart   10748   10748   10748   10748   10748   10748   10748   10748   10748   10748   10748   10748   10748   10748   10748   10748   10748   10748   10748   10748   10748   10748   10748   10748   10748   10748   10748   10748   10748   10748   10748   10748   10748   10748   10748   10748   10748   10748   10748   10748   10748   10748   10748   10748   10748   10748   10748   10748   10748   10748   10748   10748   10748   10748   10748   10748   10748   10748   10748   10748   10748   10748   10748   10748   10748   10748   10748   10748   10748   10748   10748   10748   10748   10748   10748   10748   10748   10748   10748   10748   10748   10748   10748   10748   10748   10748   10748   10748   10748   10748   10748   10748   10748   10748   10748   10748   10748   10748   10748   10748   10748   10748   10748   10748   10748   10748   10748   10748   10748   10748   10748   10748   10748   10748   10748   10748   10748   10748   10748   10748   10748   10748   10748   10748   10748   10748   10748   10748   10748   10748   10748   10748   10748   10748   10748   10748   10748   10748   10748   10748   10748   10748   10748   10748   10748   10748   10748   10748   10748   10748   10748   10748   10748   10748   10748   10748   10748   10748   10748   10748   10748   10748   10748   10748   10748   10748   10748   10748   10748   10748   10748   10748   10748   10748   10748   10748   10748   10748   10748   10748   10748   10748   10748   10748   10748   10748   10748   10748	Cash Balanco or Bolicit, End of Portod					5,465.47
1,333.33   2,666.66   16,000.00   1,333.		·				
ORIGIN INCOME					25.000.00	9 222 22
Dep Top Subs   3,559,00   7,611.50   29,000.00   3,920	APPROPRIATIONS		1,333.33	2,666.66	16,000.00	1,333.33
Dep Top Subs   3,559,00   7,611.50   29,000.00   3,920						
Design Residue   3,559,00   7,611.50   29,000.00   3,920						
Design Residue   3,559,00   7,611.50   29,000.00   3,920						
Dep Top Subs   3,559,00   7,611.50   29,000.00   3,920			L			
Statler Court   Address   Address   Address   Address   Address   Address   Address   Address   Address   Address   Address   Address   Address   Address   Address   Address   Address   Address   Address   Address   Address   Address   Address   Address   Address   Address   Address   Address   Address   Address   Address   Address   Address   Address   Address   Address   Address   Address   Address   Address   Address   Address   Address   Address   Address   Address   Address   Address   Address   Address   Address   Address   Address   Address   Address   Address   Address   Address   Address   Address   Address   Address   Address   Address   Address   Address   Address   Address   Address   Address   Address   Address   Address   Address   Address   Address   Address   Address   Address   Address   Address   Address   Address   Address   Address   Address   Address   Address   Address   Address   Address   Address   Address   Address   Address   Address   Address   Address   Address   Address   Address   Address   Address   Address   Address   Address   Address   Address   Address   Address   Address   Address   Address   Address   Address   Address   Address   Address   Address   Address   Address   Address   Address   Address   Address   Address   Address   Address   Address   Address   Address   Address   Address   Address   Address   Address   Address   Address   Address   Address   Address   Address   Address   Address   Address   Address   Address   Address   Address   Address   Address   Address   Address   Address   Address   Address   Address   Address   Address   Address   Address   Address   Address   Address   Address   Address   Address   Address   Address   Address   Address   Address   Address   Address   Address   Address   Address   Address   Address   Address   Address   Address   Address   Address   Address   Address   Address   Address   Address   Address   Address   Address   Address   Address   Address   Address   Address   Address   Address   Address   Address   Address   Address						
Attents Adapted					000.00م 29	3,920.00
Resemble   Resemble   Resemble   Resemble   Resemble   Resemble   Resemble   Resemble   Resemble   Resemble   Resemble   Resemble   Resemble   Resemble   Resemble   Resemble   Resemble   Resemble   Resemble   Resemble   Resemble   Resemble   Resemble   Resemble   Resemble   Resemble   Resemble   Resemble   Resemble   Resemble   Resemble   Resemble   Resemble   Resemble   Resemble   Resemble   Resemble   Resemble   Resemble   Resemble   Resemble   Resemble   Resemble   Resemble   Resemble   Resemble   Resemble   Resemble   Resemble   Resemble   Resemble   Resemble   Resemble   Resemble   Resemble   Resemble   Resemble   Resemble   Resemble   Resemble   Resemble   Resemble   Resemble   Resemble   Resemble   Resemble   Resemble   Resemble   Resemble   Resemble   Resemble   Resemble   Resemble   Resemble   Resemble   Resemble   Resemble   Resemble   Resemble   Resemble   Resemble   Resemble   Resemble   Resemble   Resemble   Resemble   Resemble   Resemble   Resemble   Resemble   Resemble   Resemble   Resemble   Resemble   Resemble   Resemble   Resemble   Resemble   Resemble   Resemble   Resemble   Resemble   Resemble   Resemble   Resemble   Resemble   Resemble   Resemble   Resemble   Resemble   Resemble   Resemble   Resemble   Resemble   Resemble   Resemble   Resemble   Resemble   Resemble   Resemble   Resemble   Resemble   Resemble   Resemble   Resemble   Resemble   Resemble   Resemble   Resemble   Resemble   Resemble   Resemble   Resemble   Resemble   Resemble   Resemble   Resemble   Resemble   Resemble   Resemble   Resemble   Resemble   Resemble   Resemble   Resemble   Resemble   Resemble   Resemble   Resemble   Resemble   Resemble   Resemble   Resemble   Resemble   Resemble   Resemble   Resemble   Resemble   Resemble   Resemble   Resemble   Resemble   Resemble   Resemble   Resemble   Resemble   Resemble   Resemble   Resemble   Resemble   Resemble   Resemble   Resemble   Resemble   Resemble   Resemble   Resemble   Resemble   Resemble   Resemble   Resemble   Resemble   Resemble   Resemble   Resemble   Resemble						260.00
### ##################################						
### CF Period   Substitute   Substitute   Substitute   Substitute   Substitute   Substitute   Substitute   Substitute   Substitute   Substitute   Substitute   Substitute   Substitute   Substitute   Substitute   Substitute   Substitute   Substitute   Substitute   Substitute   Substitute   Substitute   Substitute   Substitute   Substitute   Substitute   Substitute   Substitute   Substitute   Substitute   Substitute   Substitute   Substitute   Substitute   Substitute   Substitute   Substitute   Substitute   Substitute   Substitute   Substitute   Substitute   Substitute   Substitute   Substitute   Substitute   Substitute   Substitute   Substitute   Substitute   Substitute   Substitute   Substitute   Substitute   Substitute   Substitute   Substitute   Substitute   Substitute   Substitute   Substitute   Substitute   Substitute   Substitute   Substitute   Substitute   Substitute   Substitute   Substitute   Substitute   Substitute   Substitute   Substitute   Substitute   Substitute   Substitute   Substitute   Substitute   Substitute   Substitute   Substitute   Substitute   Substitute   Substitute   Substitute   Substitute   Substitute   Substitute   Substitute   Substitute   Substitute   Substitute   Substitute   Substitute   Substitute   Substitute   Substitute   Substitute   Substitute   Substitute   Substitute   Substitute   Substitute   Substitute   Substitute   Substitute   Substitute   Substitute   Substitute   Substitute   Substitute   Substitute   Substitute   Substitute   Substitute   Substitute   Substitute   Substitute   Substitute   Substitute   Substitute   Substitute   Substitute   Substitute   Substitute   Substitute   Substitute   Substitute   Substitute   Substitute   Substitute   Substitute   Substitute   Substitute   Substitute   Substitute   Substitute   Substitute   Substitute   Substitute   Substitute   Substitute   Substitute   Substitute   Substitute   Substitute   Substitute   Substitute   Substitute   Substitute   Substitute   Substitute   Substitute   Substitute   Substitute   Substitute   Su						
SUBTORAL - ACENCY INCOME						
United Fund Affection  CRAND COTAL RECEIPTS  8,660.97 13,636.96 51,135.00  TAGE RESTRICTION  Regular Yeas of \$ 2.00 Each 1,778 3,556.00 7,608.05 29,000.00 2,000.  Replacement Year 9 50 Each 6 3.00 3.50 5.  Complications Year 9 5.  Affecting Teps  TOTAL YAGS 1,793	Bafanto Piret of Pariod		3,154.46	2,418.62		4,031.09
Record Record Record Record Record Record Record Record Record Record Record Record Record Record Record Record Record Record Record Record Record Record Record Record Record Record Record Record Record Record Record Record Record Record Record Record Record Record Record Record Record Record Record Record Record Record Record Record Record Record Record Record Record Record Record Record Record Record Record Record Record Record Record Record Record Record Record Record Record Record Record Record Record Record Record Record Record Record Record Record Record Record Record Record Record Record Record Record Record Record Record Record Record Record Record Record Record Record Record Record Record Record Record Record Record Record Record Record Record Record Record Record Record Record Record Record Record Record Record Record Record Record Record Record Record Record Record Record Record Record Record Record Record Record Record Record Record Record Record Record Record Record Record Record Record Record Record Record Record Record Record Record Record Record Record Record Record Record Record Record Record Record Record Record Record Record Record Record Record Record Record Record Record Record Record Record Record Record Record Record Record Record Record Record Record Record Record Record Record Record Record Record Record Record Record Record Record Record Record Record Record Record Record Record Record Record Record Record Record Record Record Record Record Record Record Record Record Record Record Record Record Record Record Record Record Record Record Record Record Record Record Record Record Record Record Record Record Record Record Record Record Record Record Record Record Record Record Record Record Record Record Record Record Record Record Record Record Record Record Record Record Record Record Record Record Record Record Record Record Record Record Record Record Record Record Record Record Record Record Record Record Record Record Record Record Record Record Record Record Record Record Record	SUB-TOTAL - AGENCY INCOME		8,660,97	13,636.96	51,135.00	9,656.42
Record Record Record Record Record Record Record Record Record Record Record Record Record Record Record Record Record Record Record Record Record Record Record Record Record Record Record Record Record Record Record Record Record Record Record Record Record Record Record Record Record Record Record Record Record Record Record Record Record Record Record Record Record Record Record Record Record Record Record Record Record Record Record Record Record Record Record Record Record Record Record Record Record Record Record Record Record Record Record Record Record Record Record Record Record Record Record Record Record Record Record Record Record Record Record Record Record Record Record Record Record Record Record Record Record Record Record Record Record Record Record Record Record Record Record Record Record Record Record Record Record Record Record Record Record Record Record Record Record Record Record Record Record Record Record Record Record Record Record Record Record Record Record Record Record Record Record Record Record Record Record Record Record Record Record Record Record Record Record Record Record Record Record Record Record Record Record Record Record Record Record Record Record Record Record Record Record Record Record Record Record Record Record Record Record Record Record Record Record Record Record Record Record Record Record Record Record Record Record Record Record Record Record Record Record Record Record Record Record Record Record Record Record Record Record Record Record Record Record Record Record Record Record Record Record Record Record Record Record Record Record Record Record Record Record Record Record Record Record Record Record Record Record Record Record Record Record Record Record Record Record Record Record Record Record Record Record Record Record Record Record Record Record Record Record Record Record Record Record Record Record Record Record Record Record Record Record Record Record Record Record Record Record Record Record Record Record Record Record Record Record Record						
Record Record Record Record Record Record Record Record Record Record Record Record Record Record Record Record Record Record Record Record Record Record Record Record Record Record Record Record Record Record Record Record Record Record Record Record Record Record Record Record Record Record Record Record Record Record Record Record Record Record Record Record Record Record Record Record Record Record Record Record Record Record Record Record Record Record Record Record Record Record Record Record Record Record Record Record Record Record Record Record Record Record Record Record Record Record Record Record Record Record Record Record Record Record Record Record Record Record Record Record Record Record Record Record Record Record Record Record Record Record Record Record Record Record Record Record Record Record Record Record Record Record Record Record Record Record Record Record Record Record Record Record Record Record Record Record Record Record Record Record Record Record Record Record Record Record Record Record Record Record Record Record Record Record Record Record Record Record Record Record Record Record Record Record Record Record Record Record Record Record Record Record Record Record Record Record Record Record Record Record Record Record Record Record Record Record Record Record Record Record Record Record Record Record Record Record Record Record Record Record Record Record Record Record Record Record Record Record Record Record Record Record Record Record Record Record Record Record Record Record Record Record Record Record Record Record Record Record Record Record Record Record Record Record Record Record Record Record Record Record Record Record Record Record Record Record Record Record Record Record Record Record Record Record Record Record Record Record Record Record Record Record Record Record Record Record Record Record Record Record Record Record Record Record Record Record Record Record Record Record Record Record Record Record Record Record Record Record Record Record Record Record						
TAG RESTRIPTION  Pagular Yags of \$ 2,00 Eech 1,778 3,556.00 7,608.05 29,000.06 2,000.  Replacement Tags of \$ .50 Eech 6 3.00 3.50 5.  Carrellmentary Yags 9  Mining Yags 1080/ YAGS 1,793			0 660 07	12 626 06	E1 12E 00	
Regular Yaga et \$ 2.00 Eech	GRAND YOYAL RECEIPIS		8,060.97	13,030.90	31,133.00	}
Regular Yaga et \$ 2.00 Eech						<u> </u>
Regular Yays of \$ 2.00 Each				ļ		
Regular Yaga et \$ 2.00 Eech						Annual and annual annual annual annual annual annual annual annual annual annual annual annual annual annual a
Replacement Togo of 6		1 220	2 556 00	7 (00 06	20 000 00	2 000 60
Controlled   Fig.				7,606,00		
Minding Tago 107601 VACS 1,793			3,00	3.50		5.00
107AL V.C3 1.793	Configuration (CC)	9				
		1 702			Commence of the commence of the commence	24/2024 2-44/2024
	CALLO TENDO DE LA COMPANION DE LA COMPANION DE LA COMPANION DE LA COMPANION DE LA COMPANION DE LA COMPANION DE LA COMPANION DE LA COMPANION DE LA COMPANION DE LA COMPANION DE LA COMPANION DE LA COMPANION DE LA COMPANION DE LA COMPANION DE LA COMPANION DE LA COMPANION DE LA COMPANION DE LA COMPANION DE LA COMPANION DE LA COMPANION DE LA COMPANION DE LA COMPANION DE LA COMPANION DE LA COMPANION DE LA COMPANION DE LA COMPANION DE LA COMPANION DE LA COMPANION DE LA COMPANION DE LA COMPANION DE LA COMPANION DE LA COMPANION DE LA COMPANION DE LA COMPANION DE LA COMPANION DE LA COMPANION DE LA COMPANION DE LA COMPANION DE LA COMPANION DE LA COMPANION DE LA COMPANION DE LA COMPANION DE LA COMPANION DE LA COMPANION DE LA COMPANION DE LA COMPANION DE LA COMPANION DE LA COMPANION DE LA COMPANION DE LA COMPANION DE LA COMPANION DE LA COMPANION DE LA COMPANION DE LA COMPANION DE LA COMPANION DE LA COMPANION DE LA COMPANION DE LA COMPANION DE LA COMPANION DE LA COMPANION DE LA COMPANION DE LA COMPANION DE LA COMPANION DE LA COMPANION DE LA COMPANION DE LA COMPANION DE LA COMPANION DE LA COMPANION DE LA COMPANION DE LA COMPANION DE LA COMPANION DE LA COMPANION DE LA COMPANION DE LA COMPANION DE LA COMPANION DE LA COMPANION DE LA COMPANION DE LA COMPANION DE LA COMPANION DE LA COMPANION DE LA COMPANION DE LA COMPANION DE LA COMPANION DE LA COMPANION DE LA COMPANION DE LA COMPANION DE LA COMPANION DE LA COMPANION DE LA COMPANION DE LA COMPANION DE LA COMPANION DE LA COMPANION DE LA COMPANION DE LA COMPANION DE LA COMPANION DE LA COMPANION DE LA COMPANION DE LA COMPANION DE LA COMPANION DE LA COMPANION DE LA COMPANION DE LA COMPANION DE LA COMPANION DE LA COMPANION DE LA COMPANION DE LA COMPANION DE LA COMPANION DE LA COMPANION DE LA COMPANION DE LA COMPANION DE LA COMPANION DE LA COMPANION DE LA COMPANION DE LA COMPANION DE LA COMPANION DE LA COMPANION DE LA COMPANION DE LA COMPANION DE LA COMPANION DE LA COMPANION DE LA COMPANION DE LA COMPANION DE LA COMPANION DE LA COMPANION DE LA COMPANION DE LA COMPANION DE LA COMPANION DE	1,195				TO THE PERSONAL PROPERTY OF THE PERSONAL PROPERTY OF THE PERSONAL PROPERTY OF THE PERSONAL PROPERTY OF THE PERSONAL PROPERTY OF THE PERSONAL PROPERTY OF THE PERSONAL PROPERTY OF THE PERSONAL PROPERTY OF THE PERSONAL PROPERTY OF THE PERSONAL PROPERTY OF THE PERSONAL PROPERTY OF THE PERSONAL PROPERTY OF THE PERSONAL PROPERTY OF THE PERSONAL PROPERTY OF THE PERSONAL PROPERTY OF THE PERSONAL PROPERTY OF THE PERSONAL PROPERTY OF THE PERSONAL PROPERTY OF THE PERSONAL PROPERTY OF THE PERSONAL PROPERTY OF THE PERSONAL PROPERTY OF THE PERSONAL PROPERTY OF THE PERSONAL PROPERTY OF THE PERSONAL PROPERTY OF THE PERSONAL PROPERTY OF THE PERSONAL PROPERTY OF THE PERSONAL PROPERTY OF THE PERSONAL PROPERTY OF THE PERSONAL PROPERTY OF THE PERSONAL PROPERTY OF THE PERSONAL PROPERTY OF THE PERSONAL PROPERTY OF THE PERSONAL PROPERTY OF THE PERSONAL PROPERTY OF THE PERSONAL PROPERTY OF THE PERSONAL PROPERTY OF THE PERSONAL PROPERTY OF THE PERSONAL PROPERTY OF THE PERSONAL PROPERTY OF THE PERSONAL PROPERTY OF THE PERSONAL PROPERTY OF THE PERSONAL PROPERTY OF THE PERSONAL PROPERTY OF THE PERSONAL PROPERTY OF THE PERSONAL PROPERTY OF THE PERSONAL PROPERTY OF THE PERSONAL PROPERTY OF THE PERSONAL PROPERTY OF THE PERSONAL PROPERTY OF THE PERSONAL PROPERTY OF THE PERSONAL PROPERTY OF THE PERSONAL PROPERTY OF THE PERSONAL PROPERTY OF THE PERSONAL PROPERTY OF THE PERSONAL PROPERTY OF THE PERSONAL PROPERTY OF THE PERSONAL PROPERTY OF THE PERSONAL PROPERTY OF THE PERSONAL PROPERTY OF THE PERSONAL PROPERTY OF THE PERSONAL PROPERTY OF THE PERSONAL PROPERTY OF THE PERSONAL PROPERTY OF THE PERSONAL PROPERTY OF THE PERSONAL PROPERTY OF THE PERSONAL PROPERTY OF THE PERSONAL PROPERTY OF THE PERSONAL PROPERTY OF THE PERSONAL PROPERTY OF THE PERSONAL PROPERTY OF THE PERSONAL PROPERTY OF THE PERSONAL PROPERTY OF THE PERSONAL PROPERTY OF THE PERSONAL PROPERTY OF THE PERSONAL PROPERTY OF THE PERSONAL PROPERTY OF THE PERSONAL PROPERTY OF THE PERSONAL PROPERTY OF THE PERSONAL PROPERTY OF THE PERSONAL PROPERTY OF THE PERSONAL PROPERTY OF THE PERSONAL PROPE
	the second state ( September 2 September 2 September 2 September 2 September 2 September 2 September 2 September 2 September 2 September 2 September 2 September 2 September 2 September 2 September 2 September 2 September 2 September 2 September 2 September 2 September 2 September 2 September 2 September 2 September 2 September 2 September 2 September 2 September 2 September 2 September 2 September 2 September 2 September 2 September 2 September 2 September 2 September 2 September 2 September 2 September 2 September 2 September 2 September 2 September 2 September 2 September 2 September 2 September 2 September 2 September 2 September 2 September 2 September 2 September 2 September 2 September 2 September 2 September 2 September 2 September 2 September 2 September 2 September 2 September 2 September 2 September 2 September 2 September 2 September 2 September 2 September 2 September 2 September 2 September 2 September 2 September 2 September 2 September 2 September 2 September 2 September 2 September 2 September 2 September 2 September 2 September 2 September 2 September 2 September 2 September 2 September 2 September 2 September 2 September 2 September 2 September 2 September 2 September 2 September 2 September 2 September 2 September 2 September 2 September 2 September 2 September 2 September 2 September 2 September 2 September 2 September 2 September 2 September 2 September 2 September 2 September 2 September 2 September 2 September 2 September 2 September 2 September 2 September 2 September 2 September 2 September 2 September 2 September 2 September 2 September 2 September 2 September 2 September 2 September 2 September 2 September 2 September 2 September 2 September 2 September 2 September 2 September 2 September 2 September 2 September 2 September 2 September 2 September 2 September 2 September 2 September 2 September 2 September 2 September 2 September 2 September 2 September 2 September 2 September 2 September 2 September 2 September 2 September 2 September 2 September 2 September 2 September 2 September 2				· · · · · · · · · · · · · · · · · · ·	grande (f. 1994) george despuisers entering (film of the 1994)
					1	-: #1: (A(###################################
	is the process and the selection will be \$754 by the process of the selection which is a selection of the selection of the selection of the selection of the selection of the selection of the selection of the selection of the selection of the selection of the selection of the selection of the selection of the selection of the selection of the selection of the selection of the selection of the selection of the selection of the selection of the selection of the selection of the selection of the selection of the selection of the selection of the selection of the selection of the selection of the selection of the selection of the selection of the selection of the selection of the selection of the selection of the selection of the selection of the selection of the selection of the selection of the selection of the selection of the selection of the selection of the selection of the selection of the selection of the selection of the selection of the selection of the selection of the selection of the selection of the selection of the selection of the selection of the selection of the selection of the selection of the selection of the selection of the selection of the selection of the selection of the selection of the selection of the selection of the selection of the selection of the selection of the selection of the selection of the selection of the selection of the selection of the selection of the selection of the selection of the selection of the selection of the selection of the selection of the selection of the selection of the selection of the selection of the selection of the selection of the selection of the selection of the selection of the selection of the selection of the selection of the selection of the selection of the selection of the selection of the selection of the selection of the selection of the selection of the selection of the selection of the selection of the selection of the selection of the selection of the selection of the selection of the selection of the selection of the selection of the se				distribution of the second second	ER ALL DIS MICHAEL PROPERTY OF THE SAME
	Constituting growth descripting assumed (17 of the Constituting to the constitution of the Constitution of the Constitution of the Constitution of the Constitution of the Constitution of the Constitution of the Constitution of the Constitution of the Constitution of the Constitution of the Constitution of the Constitution of the Constitution of the Constitution of the Constitution of the Constitution of the Constitution of the Constitution of the Constitution of the Constitution of the Constitution of the Constitution of the Constitution of the Constitution of the Constitution of the Constitution of the Constitution of the Constitution of the Constitution of the Constitution of the Constitution of the Constitution of the Constitution of the Constitution of the Constitution of the Constitution of the Constitution of the Constitution of the Constitution of the Constitution of the Constitution of the Constitution of the Constitution of the Constitution of the Constitution of the Constitution of the Constitution of the Constitution of the Constitution of the Constitution of the Constitution of the Constitution of the Constitution of the Constitution of the Constitution of the Constitution of the Constitution of the Constitution of the Constitution of the Constitution of the Constitution of the Constitution of the Constitution of the Constitution of the Constitution of the Constitution of the Constitution of the Constitution of the Constitution of the Constitution of the Constitution of the Constitution of the Constitution of the Constitution of the Constitution of the Constitution of the Constitution of the Constitution of the Constitution of the Constitution of the Constitution of the Constitution of the Constitution of the Constitution of the Constitution of the Constitution of the Constitution of the Constitution of the Constitution of the Constitution of the Constitution of the Constitution of the Constitution of the Constitution of the Constitution of the Constitution of the Constitution of the Constitution of					n and the second second second second second second second second second second second second second second second second second second second second second second second second second second second second second second second second second second second second second second second second second second second second second second second second second second second second second second second second second second second second second second second second second second second second second second second second second second second second second second second second second second second second second second second second second second second second second second second second second second second second second second second second second second second second second second second second second second second second second second second second second second second second second second second second second second second second second second second second second second second second second second second second second second second second second second second second second second second second second second second second second second second second second second second second second second second second second second second second second second second second second second second second second second second second second second second second second second second second second second second second second second second second second second second second second second second second second second second second second second second second second second second second second second second second second second second second second second second second second second second second second second second second second second second second second second second second second second second second second second second second second second second second second second second second second second second second second second second second second second second second second second second second second second second second second second second
	and applied the state of the state of the state of the state of the state of the state of the state of the state of the state of the state of the state of the state of the state of the state of the state of the state of the state of the state of the state of the state of the state of the state of the state of the state of the state of the state of the state of the state of the state of the state of the state of the state of the state of the state of the state of the state of the state of the state of the state of the state of the state of the state of the state of the state of the state of the state of the state of the state of the state of the state of the state of the state of the state of the state of the state of the state of the state of the state of the state of the state of the state of the state of the state of the state of the state of the state of the state of the state of the state of the state of the state of the state of the state of the state of the state of the state of the state of the state of the state of the state of the state of the state of the state of the state of the state of the state of the state of the state of the state of the state of the state of the state of the state of the state of the state of the state of the state of the state of the state of the state of the state of the state of the state of the state of the state of the state of the state of the state of the state of the state of the state of the state of the state of the state of the state of the state of the state of the state of the state of the state of the state of the state of the state of the state of the state of the state of the state of the state of the state of the state of the state of the state of the state of the state of the state of the state of the state of the state of the state of the state of the state of the state of the state of the state of the state of the state of the state of the state of the state of the state of the state of the state of the state of the state of the state of the state of the st				· · · · · · · · · · · · · · · · · · ·	, <u>No. 1 (100)</u>
	Company of the Company of the Company of the Company of the Company of the Company of the Company of the Company of the Company of the Company of the Company of the Company of the Company of the Company of the Company of the Company of the Company of the Company of the Company of the Company of the Company of the Company of the Company of the Company of the Company of the Company of the Company of the Company of the Company of the Company of the Company of the Company of the Company of the Company of the Company of the Company of the Company of the Company of the Company of the Company of the Company of the Company of the Company of the Company of the Company of the Company of the Company of the Company of the Company of the Company of the Company of the Company of the Company of the Company of the Company of the Company of the Company of the Company of the Company of the Company of the Company of the Company of the Company of the Company of the Company of the Company of the Company of the Company of the Company of the Company of the Company of the Company of the Company of the Company of the Company of the Company of the Company of the Company of the Company of the Company of the Company of the Company of the Company of the Company of the Company of the Company of the Company of the Company of the Company of the Company of the Company of the Company of the Company of the Company of the Company of the Company of the Company of the Company of the Company of the Company of the Company of the Company of the Company of the Company of the Company of the Company of the Company of the Company of the Company of the Company of the Company of the Company of the Company of the Company of the Company of the Company of the Company of the Company of the Company of the Company of the Company of the Company of the Company of the Company of the Company of the Company of the Company of the Company of the Company of the Company of the Company of the Company of the Company of the Company of the Company of the Company of the Compan				, i	rancon maghining manager and tare
	to the same time to the same time to the same time to the same time to the same time to the same time to the same time time to the same time time time time time time time ti				1	· Anthropenhaumannan production
45 April 10 April 10 April 10 April 10 April 10 April 10 April 10 April 10 April 10 April 10 April 10 April 10 April 10 April 10 April 10 April 10 April 10 April 10 April 10 April 10 April 10 April 10 April 10 April 10 April 10 April 10 April 10 April 10 April 10 April 10 April 10 April 10 April 10 April 10 April 10 April 10 April 10 April 10 April 10 April 10 April 10 April 10 April 10 April 10 April 10 April 10 April 10 April 10 April 10 April 10 April 10 April 10 April 10 April 10 April 10 April 10 April 10 April 10 April 10 April 10 April 10 April 10 April 10 April 10 April 10 April 10 April 10 April 10 April 10 April 10 April 10 April 10 April 10 April 10 April 10 April 10 April 10 April 10 April 10 April 10 April 10 April 10 April 10 April 10 April 10 April 10 April 10 April 10 April 10 April 10 April 10 April 10 April 10 April 10 April 10 April 10 April 10 April 10 April 10 April 10 April 10 April 10 April 10 April 10 April 10 April 10 April 10 April 10 April 10 April 10 April 10 April 10 April 10 April 10 April 10 April 10 April 10 April 10 April 10 April 10 April 10 April 10 April 10 April 10 April 10 April 10 April 10 April 10 April 10 April 10 April 10 April 10 April 10 April 10 April 10 April 10 April 10 April 10 April 10 April 10 April 10 April 10 April 10 April 10 April 10 April 10 April 10 April 10 April 10 April 10 April 10 April 10 April 10 April 10 April 10 April 10 April 10 April 10 April 10 April 10 April 10 April 10 April 10 April 10 April 10 April 10 April 10 April 10 April 10 April 10 April 10 April 10 April 10 April 10 April 10 April 10 April 10 April 10 April 10 April 10 April 10 April 10 April 10 April 10 April 10 April 10 April 10 April 10 April 10 April 10 April 10 April 10 April 10 April 10 April 10 April 10 April 10 April 10 April 10 April 10 April 10 April 10 April 10 April 10 April 10 April 10 April 10 April 10 April 10 April 10 April 10 April 10 April 10 April 10 April 10 April 10 April 10 April 10 April 10 April 10 April 10 April 10 April 10 April 10 April 10 April 10 April 10	The second second second second second second second second second second second second second second second second second second second second second second second second second second second second second second second second second second second second second second second second second second second second second second second second second second second second second second second second second second second second second second second second second second second second second second second second second second second second second second second second second second second second second second second second second second second second second second second second second second second second second second second second second second second second second second second second second second second second second second second second second second second second second second second second second second second second second second second second second second second second second second second second second second second second second second second second second second second second second second second second second second second second second second second second second second second second second second second second second second second second second second second second second second second second second second second second second second second second second second second second second second second second second second second second second second second second second second second second second second second second second second second second second second second second second second second second second second second second second second second second second second second second second second second second second second second second second second second second second second second second second second second second second second second second second second second second second second second second second second second second second second second second second second second second second second second secon				Separate service (1909)	
COLUMN TO SERVICE STATE OF THE PROPERTY OF THE PROPERTY OF THE PROPERTY OF THE PROPERTY OF THE PROPERTY OF THE PROPERTY OF THE PROPERTY OF THE PROPERTY OF THE PROPERTY OF THE PROPERTY OF THE PROPERTY OF THE PROPERTY OF THE PROPERTY OF THE PROPERTY OF THE PROPERTY OF THE PROPERTY OF THE PROPERTY OF THE PROPERTY OF THE PROPERTY OF THE PROPERTY OF THE PROPERTY OF THE PROPERTY OF THE PROPERTY OF THE PROPERTY OF THE PROPERTY OF THE PROPERTY OF THE PROPERTY OF THE PROPERTY OF THE PROPERTY OF THE PROPERTY OF THE PROPERTY OF THE PROPERTY OF THE PROPERTY OF THE PROPERTY OF THE PROPERTY OF THE PROPERTY OF THE PROPERTY OF THE PROPERTY OF THE PROPERTY OF THE PROPERTY OF THE PROPERTY OF THE PROPERTY OF THE PROPERTY OF THE PROPERTY OF THE PROPERTY OF THE PROPERTY OF THE PROPERTY OF THE PROPERTY OF THE PROPERTY OF THE PROPERTY OF THE PROPERTY OF THE PROPERTY OF THE PROPERTY OF THE PROPERTY OF THE PROPERTY OF THE PROPERTY OF THE PROPERTY OF THE PROPERTY OF THE PROPERTY OF THE PROPERTY OF THE PROPERTY OF THE PROPERTY OF THE PROPERTY OF THE PROPERTY OF THE PROPERTY OF THE PROPERTY OF THE PROPERTY OF THE PROPERTY OF THE PROPERTY OF THE PROPERTY OF THE PROPERTY OF THE PROPERTY OF THE PROPERTY OF THE PROPERTY OF THE PROPERTY OF THE PROPERTY OF THE PROPERTY OF THE PROPERTY OF THE PROPERTY OF THE PROPERTY OF THE PROPERTY OF THE PROPERTY OF THE PROPERTY OF THE PROPERTY OF THE PROPERTY OF THE PROPERTY OF THE PROPERTY OF THE PROPERTY OF THE PROPERTY OF THE PROPERTY OF THE PROPERTY OF THE PROPERTY OF THE PROPERTY OF THE PROPERTY OF THE PROPERTY OF THE PROPERTY OF THE PROPERTY OF THE PROPERTY OF THE PROPERTY OF THE PROPERTY OF THE PROPERTY OF THE PROPERTY OF THE PROPERTY OF THE PROPERTY OF THE PROPERTY OF THE PROPERTY OF THE PROPERTY OF THE PROPERTY OF THE PROPERTY OF THE PROPERTY OF THE PROPERTY OF THE PROPERTY OF THE PROPERTY OF THE PROPERTY OF THE PROPERTY OF THE PROPERTY OF THE PROPERTY OF THE PROPERTY OF THE PROPERTY OF THE PROPERTY OF THE PROPERTY OF THE PROPERTY OF THE PROPERTY OF THE PROPERTY OF THE PROPERTY OF THE PROPERTY OF THE	No commence of the control of the control of the control of the control of the control of the control of the control of the control of the control of the control of the control of the control of the control of the control of the control of the control of the control of the control of the control of the control of the control of the control of the control of the control of the control of the control of the control of the control of the control of the control of the control of the control of the control of the control of the control of the control of the control of the control of the control of the control of the control of the control of the control of the control of the control of the control of the control of the control of the control of the control of the control of the control of the control of the control of the control of the control of the control of the control of the control of the control of the control of the control of the control of the control of the control of the control of the control of the control of the control of the control of the control of the control of the control of the control of the control of the control of the control of the control of the control of the control of the control of the control of the control of the control of the control of the control of the control of the control of the control of the control of the control of the control of the control of the control of the control of the control of the control of the control of the control of the control of the control of the control of the control of the control of the control of the control of the control of the control of the control of the control of the control of the control of the control of the control of the control of the control of the control of the control of the control of the control of the control of the control of the control of the control of the control of the control of the control of the control of the control of the control of the control of the control of the control of the control of the control of the co					
	Constitution of present the second second second second second second second second second second second second second second second second second second second second second second second second second second second second second second second second second second second second second second second second second second second second second second second second second second second second second second second second second second second second second second second second second second second second second second second second second second second second second second second second second second second second second second second second second second second second second second second second second second second second second second second second second second second second second second second second second second second second second second second second second second second second second second second second second second second second second second second second second second second second second second second second second second second second second second second second second second second second second second second second second second second second second second second second second second second second second second second second second second second second second second second second second second second second second second second second second second second second second second second second second second second second second second second second second second second second second second second second second second second second second second second second second second second second second second second second second second second second second second second second second second second second second second second second second second second second second second second second second second second second second second second second second second second second second second second second second second second second second second second second second second second second second second second second se				e appropriate the material cards	The selection committee increase a 197
	Waterly or Caragement And Color to 10 To 10 To 10 To 10 To 10 To 10 To 10 To 10 To 10 To 10 To 10 To 10 To 10 To 10 To 10 To 10 To 10 To 10 To 10 To 10 To 10 To 10 To 10 To 10 To 10 To 10 To 10 To 10 To 10 To 10 To 10 To 10 To 10 To 10 To 10 To 10 To 10 To 10 To 10 To 10 To 10 To 10 To 10 To 10 To 10 To 10 To 10 To 10 To 10 To 10 To 10 To 10 To 10 To 10 To 10 To 10 To 10 To 10 To 10 To 10 To 10 To 10 To 10 To 10 To 10 To 10 To 10 To 10 To 10 To 10 To 10 To 10 To 10 To 10 To 10 To 10 To 10 To 10 To 10 To 10 To 10 To 10 To 10 To 10 To 10 To 10 To 10 To 10 To 10 To 10 To 10 To 10 To 10 To 10 To 10 To 10 To 10 To 10 To 10 To 10 To 10 To 10 To 10 To 10 To 10 To 10 To 10 To 10 To 10 To 10 To 10 To 10 To 10 To 10 To 10 To 10 To 10 To 10 To 10 To 10 To 10 To 10 To 10 To 10 To 10 To 10 To 10 To 10 To 10 To 10 To 10 To 10 To 10 To 10 To 10 To 10 To 10 To 10 To 10 To 10 To 10 To 10 To 10 To 10 To 10 To 10 To 10 To 10 To 10 To 10 To 10 To 10 To 10 To 10 To 10 To 10 To 10 To 10 To 10 To 10 To 10 To 10 To 10 To 10 To 10 To 10 To 10 To 10 To 10 To 10 To 10 To 10 To 10 To 10 To 10 To 10 To 10 To 10 To 10 To 10 To 10 To 10 To 10 To 10 To 10 To 10 To 10 To 10 To 10 To 10 To 10 To 10 To 10 To 10 To 10 To 10 To 10 To 10 To 10 To 10 To 10 To 10 To 10 To 10 To 10 To 10 To 10 To 10 To 10 To 10 To 10 To 10 To 10 To 10 To 10 To 10 To 10 To 10 To 10 To 10 To 10 To 10 To 10 To 10 To 10 To 10 To 10 To 10 To 10 To 10 To 10 To 10 To 10 To 10 To 10 To 10 To 10 To 10 To 10 To 10 To 10 To 10 To 10 To 10 To 10 To 10 To 10 To 10 To 10 To 10 To 10 To 10 To 10 To 10 To 10 To 10 To 10 To 10 To 10 To 10 To 10 To 10 To 10 To 10 To 10 To 10 To 10 To 10 To 10 To 10 To 10 To 10 To 10 To 10 To 10 To 10 To 10 To 10 To 10 To 10 To 10 To 10 To 10 To 10 To 10 To 10 To 10 To 10 To 10 To 10 To 10 To 10 To 10 To 10 To 10 To 10 To 10 To 10 To 10 To 10 To 10 To 10 To 10 To 10 To 10 To 10 To 10 To 10 To 10 To 10 To 10 To 10 To 10 To 10 To 10 To 10 To 10 To 10 To 10 To 10 To 10 To 10 To 10 To 10 To 10 To 10 To 10 To 10 To 10 To 10 To 10 To 10 To 10 To 10 To 10 To 1				9 9	( ±1000 <del>000000000000000000000000000000000</del>
The beautiful state of the control of the control of the control of the control of the control of the control of the control of the control of the control of the control of the control of the control of the control of the control of the control of the control of the control of the control of the control of the control of the control of the control of the control of the control of the control of the control of the control of the control of the control of the control of the control of the control of the control of the control of the control of the control of the control of the control of the control of the control of the control of the control of the control of the control of the control of the control of the control of the control of the control of the control of the control of the control of the control of the control of the control of the control of the control of the control of the control of the control of the control of the control of the control of the control of the control of the control of the control of the control of the control of the control of the control of the control of the control of the control of the control of the control of the control of the control of the control of the control of the control of the control of the control of the control of the control of the control of the control of the control of the control of the control of the control of the control of the control of the control of the control of the control of the control of the control of the control of the control of the control of the control of the control of the control of the control of the control of the control of the control of the control of the control of the control of the control of the control of the control of the control of the control of the control of the control of the control of the control of the control of the control of the control of the control of the control of the control of the control of the control of the control of the control of the control of the control of the control of the control of the control o	NAME OF THE PARTY OF THE PARTY OF THE PARTY OF THE PARTY OF THE PARTY OF THE PARTY OF THE PARTY OF THE PARTY OF THE PARTY OF THE PARTY OF THE PARTY OF THE PARTY OF THE PARTY OF THE PARTY OF THE PARTY OF THE PARTY OF THE PARTY OF THE PARTY OF THE PARTY OF THE PARTY OF THE PARTY OF THE PARTY OF THE PARTY OF THE PARTY OF THE PARTY OF THE PARTY OF THE PARTY OF THE PARTY OF THE PARTY OF THE PARTY OF THE PARTY OF THE PARTY OF THE PARTY OF THE PARTY OF THE PARTY OF THE PARTY OF THE PARTY OF THE PARTY OF THE PARTY OF THE PARTY OF THE PARTY OF THE PARTY OF THE PARTY OF THE PARTY OF THE PARTY OF THE PARTY OF THE PARTY OF THE PARTY OF THE PARTY OF THE PARTY OF THE PARTY OF THE PARTY OF THE PARTY OF THE PARTY OF THE PARTY OF THE PARTY OF THE PARTY OF THE PARTY OF THE PARTY OF THE PARTY OF THE PARTY OF THE PARTY OF THE PARTY OF THE PARTY OF THE PARTY OF THE PARTY OF THE PARTY OF THE PARTY OF THE PARTY OF THE PARTY OF THE PARTY OF THE PARTY OF THE PARTY OF THE PARTY OF THE PARTY OF THE PARTY OF THE PARTY OF THE PARTY OF THE PARTY OF THE PARTY OF THE PARTY OF THE PARTY OF THE PARTY OF THE PARTY OF THE PARTY OF THE PARTY OF THE PARTY OF THE PARTY OF THE PARTY OF THE PARTY OF THE PARTY OF THE PARTY OF THE PARTY OF THE PARTY OF THE PARTY OF THE PARTY OF THE PARTY OF THE PARTY OF THE PARTY OF THE PARTY OF THE PARTY OF THE PARTY OF THE PARTY OF THE PARTY OF THE PARTY OF THE PARTY OF THE PARTY OF THE PARTY OF THE PARTY OF THE PARTY OF THE PARTY OF THE PARTY OF THE PARTY OF THE PARTY OF THE PARTY OF THE PARTY OF THE PARTY OF THE PARTY OF THE PARTY OF THE PARTY OF THE PARTY OF THE PARTY OF THE PARTY OF THE PARTY OF THE PARTY OF THE PARTY OF THE PARTY OF THE PARTY OF THE PARTY OF THE PARTY OF THE PARTY OF THE PARTY OF THE PARTY OF THE PARTY OF THE PARTY OF THE PARTY OF THE PARTY OF THE PARTY OF THE PARTY OF THE PARTY OF THE PARTY OF THE PARTY OF THE PARTY OF THE PARTY OF THE PARTY OF THE PARTY OF THE PARTY OF THE PARTY OF THE PARTY OF THE PARTY OF THE PARTY OF THE PARTY OF THE PARTY OF THE PARTY OF THE PARTY OF THE PARTY OF THE PARTY				n commencer of the second second second second second second second second second second second second second second second second second second second second second second second second second second second second second second second second second second second second second second second second second second second second second second second second second second second second second second second second second second second second second second second second second second second second second second second second second second second second second second second second second second second second second second second second second second second second second second second second second second second second second second second second second second second second second second second second second second second second second second second second second second second second second second second second second second second second second second second second second second second second second second second second second second second second second second second second second second second second second second second second second second second second second second second second second second second second second second second second second second second second second second second second second second second second second second second second second second second second second second second second second second second second second second second second second second second second second second second second second second second second second second second second second second second second second second second second second second second second second second second second second second second second second second second second second second second second second second second second second second second second second second second second second second second second second second second second second second second second second second second second second second second second second second second second second seco	Sant Call and Tay on the san of the san the san the san the san the san the san the san the san the san the san the san the san the san the san the san the san the san the san the san the san the san the san the san the san the san the san the san the san the san the san the san the san the san the san the san the san the san the san the san the san the san the san the san the san the san the san the san the san the san the san the san the san the san the san the san the san the san the san the san the san the san the san the san the san the san the san the san the san the san the san the san the san the san the san the san the san the san the san the san the san the san the san the san the san the san the san the san the san the san the san the san the san the san the san the san the san the san the san the san the san the san the san the san the san the san the san the san the san the san the san the san the san the san the san the san the san the san the san the san the san the san the san the san the san the san the san the san the san the san the san the san the san the san the san the san the san the san the san the san the san the san the san the san the san the san the san the san the san the san the san the san the san the san the san the san the san the san the san the san the san the san the san the san the san the san the san the san the san the san the san the san the san the san the san the san the san the san the san the san the san the san the san the san the san the san the san the san the san the san the san the san the san the san the san the san the san the san the san the san the san the san the san the san the san the san the san the san the san the san the san the san the san the san the san the san the san the san the san the san the san the san the san the san the san the san the san the san the san the san the san the san the san the san the san the san the san the san the san the san the san the san the san the san the san the san the san the san the san the san the san the san the sa
					A STREET WAS A STREET WAS STREET STREET	HARMAN CONSTRUCTION OF THE COLD
			-		A STATE OF THE PARTY OF THE PARTY OF THE PARTY OF THE PARTY OF THE PARTY OF THE PARTY OF THE PARTY OF THE PARTY OF THE PARTY OF THE PARTY OF THE PARTY OF THE PARTY OF THE PARTY OF THE PARTY OF THE PARTY OF THE PARTY OF T	el A service de l'acceptant promptes del mes person del Millor de l'acceptant de l'acceptant de l'acceptant de l'acceptant de l'acceptant de l'acceptant de l'acceptant de l'acceptant de l'acceptant de l'acceptant de l'acceptant de l'acceptant de l'acceptant de l'acceptant de l'acceptant de l'acceptant de l'acceptant de l'acceptant de l'acceptant de l'acceptant de l'acceptant de l'acceptant de l'acceptant de l'acceptant de l'acceptant de l'acceptant de l'acceptant de l'acceptant de l'acceptant de l'acceptant de l'acceptant de l'acceptant de l'acceptant de l'acceptant de l'acceptant de l'acceptant de l'acceptant de l'acceptant de l'acceptant de l'acceptant de l'acceptant de l'acceptant de l'acceptant de l'acceptant de l'acceptant de l'acceptant de l'acceptant de l'acceptant de l'acceptant de l'acceptant de l'acceptant de l'acceptant de l'acceptant de l'acceptant de l'acceptant de l'acceptant de l'acceptant de l'acceptant de l'acceptant de l'acceptant de l'acceptant de l'acceptant de l'acceptant de l'acceptant de l'acceptant de l'acceptant de l'acceptant de l'acceptant de l'acceptant de l'acceptant de l'acceptant de l'acceptant de l'acceptant de l'acceptant de l'acceptant de l'acceptant de l'acceptant de l'acceptant de l'acceptant de l'acceptant de l'acceptant de l'acceptant de l'acceptant de l'acceptant de l'acceptant de l'acceptant de l'acceptant de l'acceptant de l'acceptant de l'acceptant de l'acceptant de l'acceptant de l'acceptant de l'acceptant de l'acceptant de l'acceptant de l'acceptant de l'acceptant de l'acceptant de l'acceptant de l'acceptant de l'acceptant de l'acceptant de l'acceptant de l'acceptant de l'acceptant de l'acceptant de l'acceptant de l'acceptant de l'acceptant de l'acceptant de l'acceptant de l'acceptant de l'acceptant de l'acceptant de l'acceptant de l'acceptant de l'acceptant de l'acceptant de l'acceptant de l'acceptant de l'acceptant de l'acceptant de l'acceptant de l'acceptant de l'acceptant de l'acceptant de l'acceptant de l'acceptant de l'acceptant de l'acceptant de l'acceptant d

The state of

	*			
COUNTY - PAGE 2	:			DUDGE .
DIC YOSEKIMIS	ACTUAL YERS MONTH	ACTUAL EARC OT	YEARLY YO DAIR	Budget The House
ealacies genevates				
rofossional Salaries	3,362.00	6,129,44	40,560.00	3,362.00
lottrement Fund	45.08		1,000.00	
TOTAL	3,407.08	6.219.60	41,560,00	3,407.08
	.,			
SERVICE AND SUPPLIES		41,99	270.00	12.00
Foisphone and Yeingraph	25.45	184.87	800.00	70.00
Printing and Stationary	6,68	13.36	55.00	6.68
Periago	, VANO	3.0.0.20	50.00	
Other Office Supplies	8.80	23,24	350.00	
Auto Expenso	230.35	391.79	2,100,00	
Truck Expanse TOTAL	271.28	655.25		359.68.
FIXED CHARGES				
Electricity	21.31 93.44	44.52	250.00	
NGG)		198.40	375.00	32-00-
Teles	174.82	826.14	1,600.00	
Încurcaco	346.88	575.79	1,700.00	
National Dues			25.00	
Shelter and Pound	109.12	128.69	975.00	
Goneral Euponea	20,68	27,36	300.00	100 00
LATOT	766.25	1,800.90	5,225,00	429.00
REPAIRS AND REPLACEMENTS				
Ropolis to Funciálitaça and Equipment	149,58	267.74	125_00	
New Equipment		ļ	600.00	
Ropairs to Datidiag			1,000.00	
Contracts	5.19	10.38	200.00	5.19
Audit THAX			280.00	
Total	154.77	278,12	2,205.00	5.19
				and and the state of the state of the state of the state of the state of the state of the state of the state of the state of the state of the state of the state of the state of the state of the state of the state of the state of the state of the state of the state of the state of the state of the state of the state of the state of the state of the state of the state of the state of the state of the state of the state of the state of the state of the state of the state of the state of the state of the state of the state of the state of the state of the state of the state of the state of the state of the state of the state of the state of the state of the state of the state of the state of the state of the state of the state of the state of the state of the state of the state of the state of the state of the state of the state of the state of the state of the state of the state of the state of the state of the state of the state of the state of the state of the state of the state of the state of the state of the state of the state of the state of the state of the state of the state of the state of the state of the state of the state of the state of the state of the state of the state of the state of the state of the state of the state of the state of the state of the state of the state of the state of the state of the state of the state of the state of the state of the state of the state of the state of the state of the state of the state of the state of the state of the state of the state of the state of the state of the state of the state of the state of the state of the state of the state of the state of the state of the state of the state of the state of the state of the state of the state of the state of the state of the state of the state of the state of the state of the state of the state of the state of the state of the state of the state of the state of the state of the state of the state of the state of the state of the state of the state of the state of the state of the state of the state of the state
PUBLICITY AND EDUCATION			200.00	
Trevel cuil Convertion				
MAYERIAL DELIGE				
Foliof to Short-Time Cases				
Other Felia!				
OTHER SUPPLIES AND EXPENDITURES				
Supplies Purchastd for Roselo		615.75	6,6,00	
Men's Tax! Uniforms	30,50	36.25	225.00	
GRAND TOTAL DISBURSTMENTS	4,629.88	9,605.87	53,656.0	0: 4,200.9

# HUMANE EDUCATIONAL SOCIETY, INC. COUNTY DIVISION ANIMAL DEPARTMENT SERVICE REPORT FEBRUARY, 1971

Number of New Cases Investigated
Number of Animals Involved
Number of Animals in Normal Condition, Released to Owners
Number of Animals in Normal Condition, Released to Shelter and Dest.
Number of Animals Died, Heads sent to Health Dept. & Peport Negative
Number of Animals in Shelter and Pound February 1, 1971
Number of Animals Received During the Month Total 138
Number of Animals Destroyed
Number of Animals Placed in Lomes 34
Sumber of Animals Released to Owner
Number of Animals in Shelter and Pound February 28, 1971 Total Total
Cotal Number of Cats Handled During the Month
Potal Namber of Dogs Handled During the Month
Total Number of Other Animals Handled During the Fonth Total.
Votal Nucleur of Ambulance Calls
'otal Nerber of Police Calls
foted Number of Injured Calls overweensemble contract of the contract of the contract of the contract of the contract of the contract of the contract of the contract of the contract of the contract of the contract of the contract of the contract of the contract of the contract of the contract of the contract of the contract of the contract of the contract of the contract of the contract of the contract of the contract of the contract of the contract of the contract of the contract of the contract of the contract of the contract of the contract of the contract of the contract of the contract of the contract of the contract of the contract of the contract of the contract of the contract of the contract of the contract of the contract of the contract of the contract of the contract of the contract of the contract of the contract of the contract of the contract of the contract of the contract of the contract of the contract of the contract of the contract of the contract of the contract of the contract of the contract of the contract of the contract of the contract of the contract of the contract of the contract of the contract of the contract of the contract of the contract of the contract of the contract of the contract of the contract of the contract of the contract of the contract of the contract of the contract of the contract of the contract of the contract of the contract of the contract of the contract of the contract of the contract of the contract of the contract of the contract of the contract of the contract of the contract of the contract of the contract of the contract of the contract of the contract of the contract of the contract of the contract of the contract of the contract of the contract of the contract of the contract of the contract of the contract of the contract of the contract of the contract of the contract of the contract of the contract of the contract of the contract of the contract of the contract of the contract of the contract of the contract of the contract of the contract of the c
found Switch of Might Calls

Respectively of items,

Author M. Charles of a partition to Contain the Contains of the Contains of the Contains of the Contains of the Contains of the Contains of the Contains of the Contains of the Contains of the Contains of the Contains of the Contains of the Contains of the Contains of the Contains of the Contains of the Contains of the Contains of the Contains of the Contains of the Contains of the Contains of the Contains of the Contains of the Contains of the Contains of the Contains of the Contains of the Contains of the Contains of the Contains of the Contains of the Contains of the Contains of the Contains of the Contains of the Contains of the Contains of the Contains of the Contains of the Contains of the Contains of the Contains of the Contains of the Contains of the Contains of the Contains of the Contains of the Contains of the Contains of the Contains of the Contains of the Contains of the Contains of the Contains of the Contains of the Contains of the Contains of the Contains of the Contains of the Contains of the Contains of the Contains of the Contains of the Contains of the Contains of the Contains of the Contains of the Contains of the Contains of the Contains of the Contains of the Contains of the Contains of the Contains of the Contains of the Contains of the Contains of the Contains of the Contains of the Contains of the Contains of the Contains of the Contains of the Contains of the Contains of the Contains of the Contains of the Contains of the Contains of the Contains of the Contains of the Contains of the Contains of the Contains of the Contains of the Contains of the Contains of the Contains of the Contains of the Contains of the Contains of the Contains of the Contains of the Contains of the Contains of the Contains of the Contains of the Contains of the Contains of the Contains of the Contains of the Contains of the Contains of the Contains of the Contains of the Contains of the Contains of the Contains of the Contains of the Contains of the Contains of the Contains of the Contai

## COUNTY DIVISION Humane Educational Society, Inc.

212 NORTH HIGHLAND PARK AVENUE 19 70 and Estimate For January December 19 71

RECAPITULATION	LAST	TOTAL	YPARLY	F0711.17
	MONTH	TO DATE	BUDGET	ESTIMATE THIS MONTH
Cash Balance or Deffett, Deginaling of Period	4,887,61	3,459,92		2,418,62
Income Other Than United Fund	1.736.81	41,641.35		3,683.33
Appropriation from United Fund				
TOTAL INCOME	6,624,42	45,101.27	36,395.00	6,101.95
EXPENDITURES	A THE ON			
Cash Balanco or Politaby End of Period	2,203.60	42,682.65		3,611.42
descripted by the second second second second second second second second second second second second second second second second second second second second second second second second second second second second second second second second second second second second second second second second second second second second second second second second second second second second second second second second second second second second second second second second second second second second second second second second second second second second second second second second second second second second second second second second second second second second second second second second second second second second second second second second second second second second second second second second second second second second second second second second second second second second second second second second second second second second second second second second second second second second second second second second second second second second second second second second second second second second second second second second second second second second second second second second second second second second second second second second second second second second second second second second second second second second second second second second second second second second second second second second second second second second second second second second second second second second second second second second second second second second second second second second second second second second second second second second second second second second second second second second second second second second second second second second second second second second second second second second second second second second second second second second second second second second second second second second second second second second second second second second second second second second second second second second second secon	2,418.62	2,418.62		2,490.53
RECEIPTS				
AFPPROPRIATIONS				
Hamilton County	1,333.33	16,000.00	16,000,00	1.333.33
OTHER INCOME				
Dog Tag Sales	46 60	30 605 60	36 005	
Shalter Board	46.50	20,695.00	16,000.00	2,000.00
Animals Adopted	122.00	2,754.50		
Pound Feas	122.00		1,820.00	125.00
Miscellaneous and Refunds	12,48	412.00 133.35	75.00	
Palance litted of Period		3,459.92	75,00	2 470 62
SUBTOTAL - AGENCY INCOME	2/00/102	3,433.32		2,418.62
				-
H.O. J. Co., J. All.				C. Market of second distance of the
United Fund Allocation GRAND TOTAL RECEIPTS				****
CRARD FOIAL RICEIPIS	6,624.42	45,101,27	36,395.00	6,101.95
		T. Section of the section of the section of the section of the section of the section of the section of the section of the section of the section of the section of the section of the section of the section of the section of the section of the section of the section of the section of the section of the section of the section of the section of the section of the section of the section of the section of the section of the section of the section of the section of the section of the section of the section of the section of the section of the section of the section of the section of the section of the section of the section of the section of the section of the section of the section of the section of the section of the section of the section of the section of the section of the section of the section of the section of the section of the section of the section of the section of the section of the section of the section of the section of the section of the section of the section of the section of the section of the section of the section of the section of the section of the section of the section of the section of the section of the section of the section of the section of the section of the section of the section of the section of the section of the section of the section of the section of the section of the section of the section of the section of the section of the section of the section of the section of the section of the section of the section of the section of the section of the section of the section of the section of the section of the section of the section of the section of the section of the section of the section of the section of the section of the section of the section of the section of the section of the section of the section of the section of the section of the section of the section of the section of the section of the section of the section of the section of the section of the section of the section of the section of the section of the section of the section of the section of the section of the sec		
			a Cambridge Alle State de companya per per per per per per per per per per	
TAG DESCRIPTION			A SAME PERSONAL STATE STATE OF THE SAME AS A SAME OF	COMPONENT COMPANY COMPANY COMPANY COMPANY COMPANY COMPANY COMPANY COMPANY COMPANY COMPANY COMPANY COMPANY COMPANY COMPANY COMPANY COMPANY COMPANY COMPANY COMPANY COMPANY COMPANY COMPANY COMPANY COMPANY COMPANY COMPANY COMPANY COMPANY COMPANY COMPANY COMPANY COMPANY COMPANY COMPANY COMPANY COMPANY COMPANY COMPANY COMPANY COMPANY COMPANY COMPANY COMPANY COMPANY COMPANY COMPANY COMPANY COMPANY COMPANY COMPANY COMPANY COMPANY COMPANY COMPANY COMPANY COMPANY COMPANY COMPANY COMPANY COMPANY COMPANY COMPANY COMPANY COMPANY COMPANY COMPANY COMPANY COMPANY COMPANY COMPANY COMPANY COMPANY COMPANY COMPANY COMPANY COMPANY COMPANY COMPANY COMPANY COMPANY COMPANY COMPANY COMPANY COMPANY COMPANY COMPANY COMPANY COMPANY COMPANY COMPANY COMPANY COMPANY COMPANY COMPANY COMPANY COMPANY COMPANY COMPANY COMPANY COMPANY COMPANY COMPANY COMPANY COMPANY COMPANY COMPANY COMPANY COMPANY COMPANY COMPANY COMPANY COMPANY COMPANY COMPANY COMPANY COMPANY COMPANY COMPANY COMPANY COMPANY COMPANY COMPANY COMPANY COMPANY COMPANY COMPANY COMPANY COMPANY COMPANY COMPANY COMPANY COMPANY COMPANY COMPANY COMPANY COMPANY COMPANY COMPANY COMPANY COMPANY COMPANY COMPANY COMPANY COMPANY COMPANY COMPANY COMPANY COMPANY COMPANY COMPANY COMPANY COMPANY COMPANY COMPANY COMPANY COMPANY COMPANY COMPANY COMPANY COMPANY COMPANY COMPANY COMPANY COMPANY COMPANY COMPANY COMPANY COMPANY COMPANY COMPANY COMPANY COMPANY COMPANY COMPANY COMPANY COMPANY COMPANY COMPANY COMPANY COMPANY COMPANY COMPANY COMPANY COMPANY COMPANY COMPANY COMPANY COMPANY COMPANY COMPANY COMPANY COMPANY COMPANY COMPANY COMPANY COMPANY COMPANY COMPANY COMPANY COMPANY COMPANY COMPANY COMPANY COMPANY COMPANY COMPANY COMPANY COMPANY COMPANY COMPANY COMPANY COMPANY COMPANY COMPANY COMPANY COMPANY COMPANY COMPANY COMPANY COMPANY COMPANY COMPANY COMPANY COMPANY COMPANY COMPANY COMPANY COMPANY COMPANY COMPANY COMPANY COMPANY COMPANY COMPANY COMPANY COMPANY COMPANY COMPANY COMPANY COMPANY COMPANY COMPANY COMPANY COMPANY COMPANY COMPANY COMPANY COMPANY COMPANY COMPANY COMPANY COMPANY COMPANY COMPANY COMP
Rogeler Togs et 9 2,00 Berth 10,306		20,612.00		a Create Calculus Arrangement season arra
Papietticami Togs of \$ ,50 Bodi 166		83.00	· M ( · M A A A M M M M M M M M M M M M M M M	CONTRACTOR OF THE PERSON OF THE PERSON OF THE PERSON OF THE PERSON OF THE PERSON OF THE PERSON OF THE PERSON OF THE PERSON OF THE PERSON OF THE PERSON OF THE PERSON OF THE PERSON OF THE PERSON OF THE PERSON OF THE PERSON OF THE PERSON OF THE PERSON OF THE PERSON OF THE PERSON OF THE PERSON OF THE PERSON OF THE PERSON OF THE PERSON OF THE PERSON OF THE PERSON OF THE PERSON OF THE PERSON OF THE PERSON OF THE PERSON OF THE PERSON OF THE PERSON OF THE PERSON OF THE PERSON OF THE PERSON OF THE PERSON OF THE PERSON OF THE PERSON OF THE PERSON OF THE PERSON OF THE PERSON OF THE PERSON OF THE PERSON OF THE PERSON OF THE PERSON OF THE PERSON OF THE PERSON OF THE PERSON OF THE PERSON OF THE PERSON OF THE PERSON OF THE PERSON OF THE PERSON OF THE PERSON OF THE PERSON OF THE PERSON OF THE PERSON OF THE PERSON OF THE PERSON OF THE PERSON OF THE PERSON OF THE PERSON OF THE PERSON OF THE PERSON OF THE PERSON OF THE PERSON OF THE PERSON OF THE PERSON OF THE PERSON OF THE PERSON OF THE PERSON OF THE PERSON OF THE PERSON OF THE PERSON OF THE PERSON OF THE PERSON OF THE PERSON OF THE PERSON OF THE PERSON OF THE PERSON OF THE PERSON OF THE PERSON OF THE PERSON OF THE PERSON OF THE PERSON OF THE PERSON OF THE PERSON OF THE PERSON OF THE PERSON OF THE PERSON OF THE PERSON OF THE PERSON OF THE PERSON OF THE PERSON OF THE PERSON OF THE PERSON OF THE PERSON OF THE PERSON OF THE PERSON OF THE PERSON OF THE PERSON OF THE PERSON OF THE PERSON OF THE PERSON OF THE PERSON OF THE PERSON OF THE PERSON OF THE PERSON OF THE PERSON OF THE PERSON OF THE PERSON OF THE PERSON OF THE PERSON OF THE PERSON OF THE PERSON OF THE PERSON OF THE PERSON OF THE PERSON OF THE PERSON OF THE PERSON OF THE PERSON OF THE PERSON OF THE PERSON OF THE PERSON OF THE PERSON OF THE PERSON OF THE PERSON OF THE PERSON OF THE PERSON OF THE PERSON OF THE PERSON OF THE PERSON OF THE PERSON OF THE PERSON OF THE PERSON OF THE PERSON OF THE PERSON OF THE PERSON OF THE PERSON OF THE PERSON OF THE PERSON OF THE PERSON OF THE PERSON OF THE PERSON OF THE PERSON OF THE PERSON OF TH
Serplinentary Tops 82		03.00		E
Michig Taps 130 (Sold in City by Mistake)			CHICARCONA MICEICA CHARLES CO AND	
107AL 7AGS 10,684		20,695.00	CANADA SESTE SUCAS DE DOSMO	**************************************
			Company and a Company of Company of Company of Company of Company of Company of Company of Company of Company of Company of Company of Company of Company of Company of Company of Company of Company of Company of Company of Company of Company of Company of Company of Company of Company of Company of Company of Company of Company of Company of Company of Company of Company of Company of Company of Company of Company of Company of Company of Company of Company of Company of Company of Company of Company of Company of Company of Company of Company of Company of Company of Company of Company of Company of Company of Company of Company of Company of Company of Company of Company of Company of Company of Company of Company of Company of Company of Company of Company of Company of Company of Company of Company of Company of Company of Company of Company of Company of Company of Company of Company of Company of Company of Company of Company of Company of Company of Company of Company of Company of Company of Company of Company of Company of Company of Company of Company of Company of Company of Company of Company of Company of Company of Company of Company of Company of Company of Company of Company of Company of Company of Company of Company of Company of Company of Company of Company of Company of Company of Company of Company of Company of Company of Company of Company of Company of Company of Company of Company of Company of Company of Company of Company of Company of Company of Company of Company of Company of Company of Company of Company of Company of Company of Company of Company of Company of Company of Company of Company of Company of Company of Company of Company of Company of Company of Company of Company of Company of Company of Company of Company of Company of Company of Company of Company of Company of Company of Company of Company of Company of Company of Company of Company of Company of Company of Company of Company of Company of Company of Company of Company of Company of Company of Company of Company	
			THE REAL PROPERTY OF THE PERSON NAMED IN COLUMN TWO IS NOT THE PERSON NAMED IN COLUMN TWO IS NOT THE PERSON NAMED IN COLUMN TWO IS NOT THE PERSON NAMED IN COLUMN TWO IS NOT THE PERSON NAMED IN COLUMN TWO IS NOT THE PERSON NAMED IN COLUMN TWO IS NOT THE PERSON NAMED IN COLUMN TWO IS NOT THE PERSON NAMED IN COLUMN TWO IS NOT THE PERSON NAMED IN COLUMN TWO IS NOT THE PERSON NAMED IN COLUMN TWO IS NOT THE PERSON NAMED IN COLUMN TWO IS NOT THE PERSON NAMED IN COLUMN TWO IS NOT THE PERSON NAMED IN COLUMN TWO IS NOT THE PERSON NAMED IN COLUMN TWO IS NOT THE PERSON NAMED IN COLUMN TWO IS NOT THE PERSON NAMED IN COLUMN TWO IS NOT THE PERSON NAMED IN COLUMN TWO IS NOT THE PERSON NAMED IN COLUMN TWO IS NOT THE PERSON NAMED IN COLUMN TWO IS NOT THE PERSON NAMED IN COLUMN TWO IS NOT THE PERSON NAMED IN COLUMN TWO IS NOT THE PERSON NAMED IN COLUMN TWO IS NOT THE PERSON NAMED IN COLUMN TWO IS NOT THE PERSON NAMED IN COLUMN TWO IS NOT THE PERSON NAMED IN COLUMN TWO IS NOT THE PERSON NAMED IN COLUMN TWO IS NOT THE PERSON NAMED IN COLUMN TWO IS NOT THE PERSON NAMED IN COLUMN TWO IS NOT THE PERSON NAMED IN COLUMN TWO IS NOT THE PERSON NAMED IN COLUMN TWO IS NOT THE PERSON NAMED IN COLUMN TWO IS NOT THE PERSON NAMED IN COLUMN TWO IS NOT THE PERSON NAMED IN COLUMN TWO IS NOT THE PERSON NAMED IN COLUMN TWO IS NOT THE PERSON NAMED IN COLUMN TWO IS NOT THE PERSON NAMED IN COLUMN TWO IS NOT THE PERSON NAMED IN COLUMN TWO IS NOT THE PERSON NAMED IN COLUMN TWO IS NOT THE PERSON NAMED IN COLUMN TWO IS NOT THE PERSON NAMED IN COLUMN TWO IS NOT THE PERSON NAMED IN COLUMN TWO IS NOT THE PERSON NAMED IN COLUMN TWO IS NOT THE PERSON NAMED IN COLUMN TWO IS NOT THE PERSON NAMED IN COLUMN TWO IS NOT THE PERSON NAMED IN COLUMN TWO IS NOT THE PERSON NAMED IN COLUMN TWO IS NOT THE PERSON NAMED IN TRANSPORT NAMED IN THE PERSON NAMED IN THE PERSON NAMED IN THE PERSON NAMED IN THE PERSON NAMED IN THE PERSON NAMED IN THE PERSON NAMED IN THE PERSON NAMED IN THE PERSON NAMED IN THE PERSON NAMED IN THE PERSON NAMED IN THE PERSON NAMED IN THE PERSON NAMED I	File - C ED G N/R majorimacylogica (C)
			Comment of the Comment of the Comment of the	n of the second second second in the
				* SMAN SECTION OF COMMON AND PROPERTY OF THE REAL PROPERTY OF THE REAL PROPERTY OF THE PROPERTY OF THE PROPERTY OF THE PROPERTY OF THE PROPERTY OF THE PROPERTY OF THE PROPERTY OF THE PROPERTY OF THE PROPERTY OF THE PROPERTY OF THE PROPERTY OF THE PROPERTY OF THE PROPERTY OF THE PROPERTY OF THE PROPERTY OF THE PROPERTY OF THE PROPERTY OF THE PROPERTY OF THE PROPERTY OF THE PROPERTY OF THE PROPERTY OF THE PROPERTY OF THE PROPERTY OF THE PROPERTY OF THE PROPERTY OF THE PROPERTY OF THE PROPERTY OF THE PROPERTY OF THE PROPERTY OF THE PROPERTY OF THE PROPERTY OF THE PROPERTY OF THE PROPERTY OF THE PROPERTY OF THE PROPERTY OF THE PROPERTY OF THE PROPERTY OF THE PROPERTY OF THE PROPERTY OF THE PROPERTY OF THE PROPERTY OF THE PROPERTY OF THE PROPERTY OF THE PROPERTY OF THE PROPERTY OF THE PROPERTY OF THE PROPERTY OF THE PROPERTY OF THE PROPERTY OF THE PROPERTY OF THE PROPERTY OF THE PROPERTY OF THE PROPERTY OF THE PROPERTY OF THE PROPERTY OF THE PROPERTY OF THE PROPERTY OF THE PROPERTY OF THE PROPERTY OF THE PROPERTY OF THE PROPERTY OF THE PROPERTY OF THE PROPERTY OF THE PROPERTY OF THE PROPERTY OF THE PROPERTY OF THE PROPERTY OF THE PROPERTY OF THE PROPERTY OF THE PROPERTY OF THE PROPERTY OF THE PROPERTY OF THE PROPERTY OF THE PROPERTY OF THE PROPERTY OF THE PROPERTY OF THE PROPERTY OF THE PROPERTY OF THE PROPERTY OF THE PROPERTY OF THE PROPERTY OF THE PROPERTY OF THE PROPERTY OF THE PROPERTY OF THE PROPERTY OF THE PROPERTY OF THE PROPERTY OF THE PROPERTY OF THE PROPERTY OF THE PROPERTY OF THE PROPERTY OF THE PROPERTY OF THE PROPERTY OF THE PROPERTY OF THE PROPERTY OF THE PROPERTY OF THE PROPERTY OF THE PROPERTY OF THE PROPERTY OF THE PROPERTY OF THE PROPERTY OF THE PROPERTY OF THE PROPERTY OF THE PROPERTY OF THE PROPERTY OF THE PROPERTY OF THE PROPERTY OF THE PROPERTY OF THE PROPERTY OF THE PROPERTY OF THE PROPERTY OF THE PROPERTY OF THE PROPERTY OF THE PROPERTY OF THE PROPERTY OF THE PROPERTY OF THE PROPERTY OF THE PROPERTY OF THE PROPERTY OF THE PROPERTY OF THE PROPERTY OF THE PROPERTY OF THE PROPERTY OF THE PROPERT
				and the second second second second second second second second second second second second second second second second second second second second second second second second second second second second second second second second second second second second second second second second second second second second second second second second second second second second second second second second second second second second second second second second second second second second second second second second second second second second second second second second second second second second second second second second second second second second second second second second second second second second second second second second second second second second second second second second second second second second second second second second second second second second second second second second second second second second second second second second second second second second second second second second second second second second second second second second second second second second second second second second second second second second second second second second second second second second second second second second second second second second second second second second second second second second second second second second second second second second second second second second second second second second second second second second second second second second second second second second second second second second second second second second second second second second second second second second second second second second second second second second second second second second second second second second second second second second second second second second second second second second second second second second second second second second second second second second second second second second second second second second second second second second second second second second second second second s
C. (1) 20 (1) 20 (2) 20 (2) 20 (2) 20 (2) 20 (2) 20 (2) 20 (2) 20 (2) 20 (2) 20 (2) 20 (2) 20 (2) 20 (2) 20 (2				
				W. (8. 19. 19. 19. 19. 19. 19. 19. 19. 19. 19
				of the concession of the concession of
			-	Service of the Control of the Action Control of the Action Control of the Action Control of the Action Control of the Action Control of the Action Control of the Action Control of the Action Control of the Action Control of the Action Control of the Action Control of the Action Control of the Action Control of the Action Control of the Action Control of the Action Control of the Action Control of the Action Control of the Action Control of the Action Control of the Action Control of the Action Control of the Action Control of the Action Control of the Action Control of the Action Control of the Action Control of the Action Control of the Action Control of the Action Control of the Action Control of the Action Control of the Action Control of the Action Control of the Action Control of the Action Control of the Action Control of the Action Control of the Action Control of the Action Control of the Action Control of the Action Control of the Action Control of the Action Control of the Action Control of the Action Control of the Action Control of the Action Control of the Action Control of the Action Control of the Action Control of the Action Control of the Action Control of the Action Control of the Action Control of the Action Control of the Action Control of the Action Control of the Action Control of the Action Control of the Action Control of the Action Control of the Action Control of the Action Control of the Action Control of the Action Control of the Action Control of the Action Control of the Action Control of the Action Control of the Action Control of the Action Control of the Action Control of the Action Control of the Action Control of the Action Control of the Action Control of the Action Control of the Action Control of the Action Control of the Action Control of the Action Control of the Action Control of the Action Control of the Action Control of the Action Control of the Action Control of the Action Control of the Action Control of the Action Control of the Action Control of the Action Control
				eum includes extended to a
				MESTER OF MINING A PROPERTY OF
				the case of Section 19, Asymmetrical Section 2017
Tark Control regions with the State Control regions and the Control regions and the Control regions and the Control regions and the Control regions and the Control regions and the Control regions and the Control regions and the Control regions and the Control regions and the Control regions and the Control regions and the Control regions and the Control regions and the Control regions and the Control regions and the Control regions and the Control regions and the Control regions and the Control regions and the Control regions and the Control regions and the Control regions and the Control regions and the Control regions and the Control regions and the Control regions and the Control regions and the Control regions and the Control regions and the Control regions and the Control regions and the Control regions and the Control regions and the Control regions and the Control regions and the Control regions and the Control regions and the Control regions and the Control regions and the Control regions and the Control regions and the Control regions and the Control regions and the Control regions and the Control regions and the Control regions and the Control regions and the Control regions and the Control regions and the Control regions and the Control regions and the Control regions and the Control regions and the Control regions and the Control regions and the Control regions and the Control regions and the Control regions and the Control regions and the Control regions and the Control regions and the Control regions and the Control regions and the Control regions and the Control regions and the Control regions and the Control regions are control regions and the Control regions and the Control regions and the Control regions and the Control regions and the Control regions and the Control regions and the Control regions and the Control regions and the Control regions and the Control regions and the Control regions and the Control regions and the Control regions and the Control regions and the Control regions and th			CAMPAGNIC BARRES AND COMPAGNICAL COMPAGNICAL COMPAGNICAL COMPAGNICAL COMPAGNICAL COMPAGNICAL COMPAGNICAL COMPAGNICAL COMPAGNICAL COMPAGNICAL COMPAGNICAL COMPAGNICAL COMPAGNICAL COMPAGNICAL COMPAGNICAL COMPAGNICAL COMPAGNICAL COMPAGNICAL COMPAGNICAL COMPAGNICAL COMPAGNICAL COMPAGNICAL COMPAGNICAL COMPAGNICAL COMPAGNICAL COMPAGNICAL COMPAGNICAL COMPAGNICAL COMPAGNICAL COMPAGNICAL COMPAGNICAL COMPAGNICAL COMPAGNICAL COMPAGNICAL COMPAGNICAL COMPAGNICAL COMPAGNICAL COMPAGNICAL COMPAGNICAL COMPAGNICAL COMPAGNICAL COMPAGNICAL COMPAGNICAL COMPAGNICAL COMPAGNICAL COMPAGNICAL COMPAGNICAL COMPAGNICAL COMPAGNICAL COMPAGNICAL COMPAGNICAL COMPAGNICAL COMPAGNICAL COMPAGNICAL COMPAGNICAL COMPAGNICAL COMPAGNICAL COMPAGNICAL COMPAGNICAL COMPAGNICAL COMPAGNICAL COMPAGNICAL COMPAGNICAL COMPAGNICAL COMPAGNICAL COMPAGNICAL COMPAGNICAL COMPAGNICAL COMPAGNICAL COMPAGNICAL COMPAGNICAL COMPAGNICAL COMPAGNICAL COMPAGNICAL COMPAGNICAL COMPAGNICAL COMPAGNICAL COMPAGNICAL COMPAGNICAL COMPAGNICAL COMPAGNICAL COMPAGNICAL COMPAGNICAL COMPAGNICAL COMPAGNICAL COMPAGNICAL COMPAGNICAL COMPAGNICAL COMPAGNICAL COMPAGNICAL COMPAGNICAL COMPAGNICAL COMPAGNICAL COMPAGNICAL COMPAGNICAL COMPAGNICAL COMPAGNICAL COMPAGNICAL COMPAGNICAL COMPAGNICAL COMPAGNICAL COMPAGNICAL COMPAGNICAL COMPAGNICAL COMPAGNICAL COMPAGNICAL COMPAGNICAL COMPAGNICAL COMPAGNICAL COMPAGNICAL COMPAGNICAL COMPAGNICAL COMPAGNICAL COMPAGNICAL COMPAGNICAL COMPAGNICAL COMPAGNICAL COMPAGNICAL COMPAGNICAL COMPAGNICAL COMPAGNICAL COMPAGNICAL COMPAGNICAL COMPAGNICAL COMPAGNICAL COMPAGNICAL COMPAGNICAL COMPAGNICAL COMPAGNICAL COMPAGNICAL COMPAGNICAL COMPAGNICAL COMPAGNICAL COMPAGNICAL COMPAGNICAL COMPAGNICAL COMPAGNICAL COMPAGNICAL COMPAGNICAL COMPAGNICAL COMPAGNICAL COMPAGNICAL COMPAGNICAL COMPAGNICAL COMPAGNICAL COMPAGNICAL COMPAGNICAL COMPAGNICAL COMPAGNICAL COMPAGNICAL COMPAGNICAL COMPAGNICAL COMPAGNICAL COMPAGNICAL COMPAGNICAL COMPAGNICAL COMPAGNICAL COMPAGNICAL COMPAGNICAL COMPAGNICAL COMPAGNICAL COMPAGNICAL COMPAGNICAL COMPAGNICAL COMPAGNICAL COMPAGNICAL COMPAGNICAL COMPAGNICAL COMPAGNIC	

•

.

				The same of the same of the same of the same of the same of the same of the same of the same of the same of the same of the same of the same of the same of the same of the same of the same of the same of the same of the same of the same of the same of the same of the same of the same of the same of the same of the same of the same of the same of the same of the same of the same of the same of the same of the same of the same of the same of the same of the same of the same of the same of the same of the same of the same of the same of the same of the same of the same of the same of the same of the same of the same of the same of the same of the same of the same of the same of the same of the same of the same of the same of the same of the same of the same of the same of the same of the same of the same of the same of the same of the same of the same of the same of the same of the same of the same of the same of the same of the same of the same of the same of the same of the same of the same of the same of the same of the same of the same of the same of the same of the same of the same of the same of the same of the same of the same of the same of the same of the same of the same of the same of the same of the same of the same of the same of the same of the same of the same of the same of the same of the same of the same of the same of the same of the same of the same of the same of the same of the same of the same of the same of the same of the same of the same of the same of the same of the same of the same of the same of the same of the same of the same of the same of the same of the same of the same of the same of the same of the same of the same of the same of the same of the same of the same of the same of the same of the same of the same of the same of the same of the same of the same of the same of the same of the same of the same of the same of the same of the same of the same of the same of the same of the same of the same of the same of the same of the same of the same of the same of the same of the sa
DISTURCEMENTS	ACTUAL	ACTUAL .	YEARY	EUDGET
	Wils MCNIII	10 5M3	vo sate	THE MORE
SALARIES AND WAGES				
Professional Salaries	3.745.73	30.048.57	25,950,00	1,750.0
Milesest Fond	41.55			41.5
TOTAL		30_982_49		1,791.5
SERVICE AND SUPPLIES				
Telophosa ced Telegroph	21.18		125.00	22.0
Priming and Malionary	19.38		500.00	18.0
Postago	6,68	52.03	50.00	6.6
Other Office Supplies		28.77		12.0
Arrio Expenso		338.75	125.00	40.0
Ruck Expans	66,72		1,200.00	120.0
TOTAL	113,96	3,301.00	2,175.00	218.6
FIXED CHARGES				
Electricity	18.28	249.78	120.00	19.0
Heat		364.68		100.0
	179.85	1,447.72		95.0
	712.02		200.00	185.0
(nurenco	0 20	1,525.92	200.00	163.0
National Dues	9.28	22.26	2 222 22	35
Cholter and Pound	70.39			35.0
Gonoral Expenso	21.57		1,500.00	12.0
TOTAL	299.37	4,832.08	4,955.00	446.0
REPAIRS AND REPLACEMENTS				
Repairs to Furnishings and Equipment		71.72	500.00	
New Equipment		1,157.69	1,500.00	
Repairs to Building		1.555.88		1.27
Controls	5-19	196.29		
udit XX		278.25		AT THE PARTY OF THE PARTY OF THE PARTY OF THE PARTY OF THE PARTY OF THE PARTY OF THE PARTY OF THE PARTY OF THE PARTY OF THE PARTY OF THE PARTY OF THE PARTY OF THE PARTY OF THE PARTY OF THE PARTY OF THE PARTY OF THE PARTY OF THE PARTY OF THE PARTY OF THE PARTY OF THE PARTY OF THE PARTY OF THE PARTY OF THE PARTY OF THE PARTY OF THE PARTY OF THE PARTY OF THE PARTY OF THE PARTY OF THE PARTY OF THE PARTY OF THE PARTY OF THE PARTY OF THE PARTY OF THE PARTY OF THE PARTY OF THE PARTY OF THE PARTY OF THE PARTY OF THE PARTY OF THE PARTY OF THE PARTY OF THE PARTY OF THE PARTY OF THE PARTY OF THE PARTY OF THE PARTY OF THE PARTY OF THE PARTY OF THE PARTY OF THE PARTY OF THE PARTY OF THE PARTY OF THE PARTY OF THE PARTY OF THE PARTY OF THE PARTY OF THE PARTY OF THE PARTY OF THE PARTY OF THE PARTY OF THE PARTY OF THE PARTY OF THE PARTY OF THE PARTY OF THE PARTY OF THE PARTY OF THE PARTY OF THE PARTY OF THE PARTY OF THE PARTY OF THE PARTY OF THE PARTY OF THE PARTY OF THE PARTY OF THE PARTY OF THE PARTY OF THE PARTY OF THE PARTY OF THE PARTY OF THE PARTY OF THE PARTY OF THE PARTY OF THE PARTY OF THE PARTY OF THE PARTY OF THE PARTY OF THE PARTY OF THE PARTY OF THE PARTY OF THE PARTY OF THE PARTY OF THE PARTY OF THE PARTY OF THE PARTY OF THE PARTY OF THE PARTY OF THE PARTY OF THE PARTY OF THE PARTY OF THE PARTY OF THE PARTY OF THE PARTY OF THE PARTY OF THE PARTY OF THE PARTY OF THE PARTY OF THE PARTY OF THE PARTY OF THE PARTY OF THE PARTY OF THE PARTY OF THE PARTY OF THE PARTY OF THE PARTY OF THE PARTY OF THE PARTY OF THE PARTY OF THE PARTY OF THE PARTY OF THE PARTY OF THE PARTY OF THE PARTY OF THE PARTY OF THE PARTY OF THE PARTY OF THE PARTY OF THE PARTY OF THE PARTY OF THE PARTY OF THE PARTY OF THE PARTY OF THE PARTY OF THE PARTY OF THE PARTY OF THE PARTY OF THE PARTY OF THE PARTY OF THE PARTY OF THE PARTY OF THE PARTY OF THE PARTY OF THE PARTY OF THE PARTY OF THE PARTY OF THE PARTY OF THE PARTY OF THE PARTY OF THE PARTY OF THE PARTY OF THE PARTY OF THE PARTY OF THE PARTY OF THE PARTY OF THE PARTY OF THE PARTY OF THE PARTY OF TH
Total	5,19		2.,875.00	5.7
The law (a) and a second of the space of the second of the second of the second of the second of the second of the second of the second of the second of the second of the second of the second of the second of the second of the second of the second of the second of the second of the second of the second of the second of the second of the second of the second of the second of the second of the second of the second of the second of the second of the second of the second of the second of the second of the second of the second of the second of the second of the second of the second of the second of the second of the second of the second of the second of the second of the second of the second of the second of the second of the second of the second of the second of the second of the second of the second of the second of the second of the second of the second of the second of the second of the second of the second of the second of the second of the second of the second of the second of the second of the second of the second of the second of the second of the second of the second of the second of the second of the second of the second of the second of the second of the second of the second of the second of the second of the second of the second of the second of the second of the second of the second of the second of the second of the second of the second of the second of the second of the second of the second of the second of the second of the second of the second of the second of the second of the second of the second of the second of the second of the second of the second of the second of the second of the second of the second of the second of the second of the second of the second of the second of the second of the second of the second of the second of the second of the second of the second of the second of the second of the second of the second of the second of the second of the second of the second of the second of the second of the second of the second of the second of the second of the second of the second of the			Complete from the Control of the Control of the Control of the Control of the Control of the Control of the Control of the Control of the Control of the Control of the Control of the Control of the Control of the Control of the Control of the Control of the Control of the Control of the Control of the Control of the Control of the Control of the Control of the Control of the Control of the Control of the Control of the Control of the Control of the Control of the Control of the Control of the Control of the Control of the Control of the Control of the Control of the Control of the Control of the Control of the Control of the Control of the Control of the Control of the Control of the Control of the Control of the Control of the Control of the Control of the Control of the Control of the Control of the Control of the Control of the Control of the Control of the Control of the Control of the Control of the Control of the Control of the Control of the Control of the Control of the Control of the Control of the Control of the Control of the Control of the Control of the Control of the Control of the Control of the Control of the Control of the Control of the Control of the Control of the Control of the Control of the Control of the Control of the Control of the Control of the Control of the Control of the Control of the Control of the Control of the Control of the Control of the Control of the Control of the Control of the Control of the Control of the Control of the Control of the Control of the Control of the Control of the Control of the Control of the Control of the Control of the Control of the Control of the Control of the Control of the Control of the Control of the Control of the Control of the Control of the Control of the Control of the Control of the Control of the Control of the Control of the Control of the Control of the Control of the Control of the Control of the Control of the Control of the Control of the Control of the Control of the Control of the Control of the Control of the Control of the Con	10 dan end lakekudi dikilini repisi istoto
PUBLICITY AND EDUCATION				minus servendensk den bestehense et und servendensk mygen anderes vom El
Travel and Conversion		148.40	e permenung den personan personan per St. jaren 1ek	a de Agua (graef Allifen 1989 à l'annagagaraum y plan.
Total		148.40	energyalan (p. 100), p. 100 e.	er en en skalpetrekopekopeko o bi-
MATERIAL RELEF			Service Services (Services)	once on <del>anatorio della della de</del>
Rollof to Short-Mino Cocco				and / The belleting and the column of the column of the column of the column of the column of the column of the column of the column of the column of the column of the column of the column of the column of the column of the column of the column of the column of the column of the column of the column of the column of the column of the column of the column of the column of the column of the column of the column of the column of the column of the column of the column of the column of the column of the column of the column of the column of the column of the column of the column of the column of the column of the column of the column of the column of the column of the column of the column of the column of the column of the column of the column of the column of the column of the column of the column of the column of the column of the column of the column of the column of the column of the column of the column of the column of the column of the column of the column of the column of the column of the column of the column of the column of the column of the column of the column of the column of the column of the column of the column of the column of the column of the column of the column of the column of the column of the column of the column of the column of the column of the column of the column of the column of the column of the column of the column of the column of the column of the column of the column of the column of the column of the column of the column of the column of the column of the column of the column of the column of the column of the column of the column of the column of the column of the column of the column of the column of the column of the column of the column of the column of the column of the column of the column of the column of the column of the column of the column of the column of the column of the column of the column of the column of the column of the column of the column of the column of the column of the column of the column of the column of the column of the column of the column of the co
Ghan Baltaf				5040 11 ABA 200 (10 900) 1000
				HAN STREET, MANUAL STREET, STREET, STREET, STREET, STREET, STREET, STREET, STREET, STREET, STREET, STREET, STREET, STREET, STREET, STREET, STREET, STREET, STREET, STREET, STREET, STREET, STREET, STREET, STREET, STREET, STREET, STREET, STREET, STREET, STREET, STREET, STREET, STREET, STREET, STREET, STREET, STREET, STREET, STREET, STREET, STREET, STREET, STREET, STREET, STREET, STREET, STREET, STREET, STREET, STREET, STREET, STREET, STREET, STREET, STREET, STREET, STREET, STREET, STREET, STREET, STREET, STREET, STREET, STREET, STREET, STREET, STREET, STREET, STREET, STREET, STREET, STREET, STREET, STREET, STREET, STREET, STREET, STREET, STREET, STREET, STREET, STREET, STREET, STREET, STREET, STREET, STREET, STREET, STREET, STREET, STREET, STREET, STREET, STREET, STREET, STREET, STREET, STREET, STREET, STREET, STREET, STREET, STREET, STREET, STREET, STREET, STREET, STREET, STREET, STREET, STREET, STREET, STREET, STREET, STREET, STREET, STREET, STREET, STREET, STREET, STREET, STREET, STREET, STREET, STREET, STREET, STREET, STREET, STREET, STREET, STREET, STREET, STREET, STREET, STREET, STREET, STREET, STREET, STREET, STREET, STREET, STREET, STREET, STREET, STREET, STREET, STREET, STREET, STREET, STREET, STREET, STREET, STREET, STREET, STREET, STREET, STREET, STREET, STREET, STREET, STREET, STREET, STREET, STREET, STREET, STREET, STREET, STREET, STREET, STREET, STREET, STREET, STREET, STREET, STREET, STREET, STREET, STREET, STREET, STREET, STREET, STREET, STREET, STREET, STREET, STREET, STREET, STREET, STREET, STREET, STREET, STREET, STREET, STREET, STREET, STREET, STREET, STREET, STREET, STREET, STREET, STREET, STREET, STREET, STREET, STREET, STREET, STREET, STREET, STREET, STREET, STREET, STREET, STREET, STREET, STREET, STREET, STREET, STREET, STREET, STREET, STREET, STREET, STREET, STREET, STREET, STREET, STREET, STREET, STREET, STREET, STREET, STREET, STREET, STREET, STREET, STREET, STREET, STREET, STREET, STREET, STREET, STREET, STREET, STREET, STREET, STREET, STREET, STREET, STREET, STREET, STREET, STREET, STR
			emperatura che se ottata tera	Accesses the Property of the Con-
OTHER SUPPLIES AND EXPENDITURES			1	*** 5 ****
Supplies Parchased for Resale				1,130,00
TOTAL			d	130.00
Men's Uniforms		358.85	we year attriction of the set	granded sea of the following. I
Total		158.65	A STATE OF THE PROPERTY OF THE PARTY SEE	<b>೪ುಕ್</b> .ಪ.ರ⊪ತಿ ತಾರಕವು . ಶ
as of the manufacture of the section of the section of the section of the section of the section of the section of the section of the section of the section of the section of the section of the section of the section of the section of the section of the section of the section of the section of the section of the section of the section of the section of the section of the section of the section of the section of the section of the section of the section of the section of the section of the section of the section of the section of the section of the section of the section of the section of the section of the section of the section of the section of the section of the section of the section of the section of the section of the section of the section of the section of the section of the section of the section of the section of the section of the section of the section of the section of the section of the section of the section of the section of the section of the section of the section of the section of the section of the section of the section of the section of the section of the section of the section of the section of the section of the section of the section of the section of the section of the section of the section of the section of the section of the section of the section of the section of the section of the section of the section of the section of the section of the section of the section of the section of the section of the section of the section of the section of the section of the section of the section of the section of the section of the section of the section of the section of the section of the section of the section of the section of the section of the section of the section of the section of the section of the section of the section of the section of the section of the section of the section of the section of the section of the section of the section of the section of the section of the section of the section of the section of the section of the section of the section of the section of the section			e Marabarrarandi intra a cult affect cu	TAME OF PRESENCE SHOWING ST

いっかいか かいけいかい なかけん かなき はちない かいしんも ちんかかいしゅい

# HUMANE EDUCATIONAL SOCIETY, INC. COUNTY DIVISION ANIMAL DEPARTMENT SERVICE REPORT DECEMBER, 1970

Number of New Cases Investigated5
Number of Animals Involved commencements 5
Number of Animals in Normal Condition, Released to Owners 3
Number of Animals in Normal Condition, Released to Shelter and Dest. 2
Number of Animals in Shelter and Pound December 1, 1970
Number of Animals Received During the Month
Number of Animals Destroyed
Number of Animals Placed in Homes 96
Number of Animals Released to Owner 29
Number of Animals in Shelter and Pound December 31, 1970 TOTAL 502
Total Number of Cats Handled During the Month
Total Lumber of Dogs Handled During the Month345
Total Number of Other Animals Handled During the Month TOTAL $\frac{3}{502}$
Total Dualer of Ambulance Calls
Total Number of Police Calls
Cotel Number of Injured Calls
Total Number of Night Calls
Total Number of Hiles Driven by Trucks 3587

Respectfully submitted,

Arthur L. Chadwick Superintendent

### OFFICE OF CRIMINAL COURT CLERK HAMILTON COUNTY CLYDE M. SANDERS, CLERK April 5, 1971

TO: HONORABLE CHESTER L. FROST, COUNTY JUDGE, HAMILTON COUNTY, TENNESSEE

REPORT OF CLERK'S FEES COLLECTED AND DISBURSED BY THE OFFICE OF THE CRIMINAL COURT CLERK AND OFFICE OF CLERK OF THE COURT OF GENERAL SESSIONS, CRIMINAL DIVISION:

THRU: March 31, 1971 FROM: March 1, 1971

Reference is made to the cash receipts in the records of both offices, which show in detail each item of collection and the same are hereby made a part of this report.

RECEIPTS:	CRIMINAL COURT	SESSIONS COURT
Balance of Fees on hand as of March 1, 1971	\$2,686.92	\$None
Receipts for March, 1971	9,613.99	6,371.23
Excess Fees from Court of General Sessions	1,812.45	
TOT ALS:	\$_14,113.36_	\$6,371.23
DISBURSEMENTS: Salaries:		
Clyde M. Sanders, Clerk	<b>\$</b> 1,375.00	
Leon Haley, Jr.	875.00	
Edna M. Camp	675.00	
Benton H. Pitts	550,00	
Sara M. Caperton	550.00	
Charles E. Crowe	550.00	
James P. Turner	575.00	
B. Gary Harris	550 <b>.</b> 00	
Walter A. Golston	550.00_	
Gifford L. Fuller	500.00	
Chas. H. Sutherland		<del>725.00</del>
Chas. H. McArthur		625.00
Floyd E. Wiggins		550.00
Daniel Seebeck		550.00
Wm. I. Knowlen		550,00
Thomas E. Hopkins		550,00
Other:		
Railway Express Agency	23.70	
Clerk's Travel Expense	<u>81.62</u>	
TOTALS:	6,855.32	\$ 3,550.00
BALANCE OF FEES		

Codea

I, Clyde M. Sanders, Clerk of the Criminal Court and Clerk of the Criminal Division, Court of General Sessions, of said State and County, do hereby certify the foregoing to be a true and torrow report of the Clerk's Fees collected and disbursed by me as such Clerk for: period from March 1, 1971 through March 31, 1971.

CRIMINAL COURT CLERK

Sworn and subscribed to before me this5th day of April,

Notary Public

(James) My commission expires: 8 73

1

#### REPORT OF DAVID M. RAMSEY, COUNTY COURT CLERK.

FOR THE MONTH OF ______, 1971

#### FEES, COMMISSIONS AND DISBURSEMENTS.

David M. Ramsey		\$ 1,375.00
Estil Varner		840.00
Joseph Tocco		740.00
Mary Ella Foster		575.00
Donald Hixson		640.00
Everett Schaerer		640.00
Edna Wiseman		550.00
Frances Marlowe		550.00
Theresa Stanley		550.00
Minnie H. Wade		525.00
Kittie B. Wallace		525.00
Carolyn Williams		550.00
Ruth E. Schmid		525.00
Barbara Adams		525.00
Exie Osborne		525.00
Ray Fisher		525.00
Walter Newman		525.00
T. Gordon Baker		640.00
Carolyn Baggett		525.00
Dorothy Bowling		525.00
Lilyan M. Lucas		550.00
Betty Sutherland		525.00
Gwendolyn Fletcher		475.00
	TOTAL REGULARS	\$13,925.00

#### OTHER DISBURSEMENTS:

Extra Auto Clerks \$ 10,654.03 Cash for extra change 1,000.00 Auto Expense 250.00

TOTAL OTHER	\$ 11,904.03
TOTAL DISBURSEMENTS	\$ 25,829.03
Fees and Commissions for March, 1971 Previously Reported Fees Total	\$ 50,130.91 13,395.99 63,526.90
LESS DISBURSEMENTS	\$ 25,829.03
TOTAL EXCESS FEES	\$ 37,697.87

This is to certify that this is a true and correct report of the receipts and disbursements for this period.

DAVID M. RAMSEY - COUNTY COURT CLERK

#### <u>APRIL TERM 1971</u>

WHEREAS, Marion C. Young is a disabled U. S. Army veteran, having sustained severe injuries resulting in the loss of use of both legs; and

WHEREAS, Tennessee Code 67-509 provides that such disabled veterans may have a tax exemption on real property up to and including the value of \$25,000.00;

NOW, THEREFORE, BE IT RESOLVED by the Hamilton County Council in session assembled that Marion C. Young be and hereby is granted a real estate exemption of \$25,000.00 on his residence located in Hamilton County, Tennessee, at 429 Frawley Road; Reeves Plan #342-1-3A.

This Resolution is to take effect upon its passage, the public welfare requiring it.

/s/ Bob Long
MEMBER OF THE COUNTY COUNCIL

ON MOTION of Councilman Long, seconded by Councilman Mayfield, the foregoing Resolution was unanimously Adopted on a Roll Call vote, with the following members of the County Council being present and voting "Aye": Councilman Long, Councilman Mayfield, Councilman Newell, Councilman Wilson and Judge Frost. Total present-5. Absent-0.

ON MOTION of Councilman Mayfield, seconded by Judge Frost, the Meeting was adjourned.

•

CHAIRMAN

#### <u>A P R I L</u> <u>I E R M</u> <u>1 9 7 1</u>

STATE OF TENNESSEE )

WEDNESDAY, APRIL 21, 1971

COUNTY OF HAMILTON )

BE IT REMEMBERED, That on this the 21st day of April, 1971, a Regular Meeting of the County Council was begun and held at the Courthouse, in the city of Chattanooga, when the following proceedings were had, to-wit:-

Present and presiding, the Honorable Chester L. Frost, Chairman.

The County Court Clerk called the Roll of the County Council and the following, constituting a Quorum, answered to their names: Councilman Long, Councilman Mayfield, Councilman Newell, Councilman Wilson and Judge Frost. Total present-5. Absent-0.

The Invocation was given by Reverend Edwin L. Worstall, Pastor of the Lookout Valley Presbyterian Church, who was County Chaplain for the day.

ON MOTION of Councilman Mayfield, seconded by Councilman Wilson, to dispense with the reading of the Minutes of the previous meeting, treat same as read, approved, made a matter of record and filed. The foregoing Motion was unanimously Adopted by Acclamation. Total present-5. Absent-0.

ON MOTION of Councilman Newell, seconded by Councilman Mayfield, to delay until May 5, 1971 any action on a proposal to change Precinct Boundaries in the City of Chattanooga and the Town of East Ridge, and other changes in a number of places. The foregoing Motion was unanimously Adopted by Acclamation. Total present-5. Absent-0.

RESOLUTION-TITLE-CLOSURE AND ABANDONMENT OF THE FOLLOWING UNOPENED AND UNNAMED STREETS BEING IN THE GRUBB SUBDIVISION:

1. THIS 40' STREET BEGINS 35' EAST OF THE EAST LINE OF U. S. HIGHWAY 27 AT A POINT IN THE SOUTHERN LINE OF GRUBB ROAD (ABANDONED BY COUNTY COUNCIL APRIL 18, 1956) AND EXTENDS SOUTHWARDLY FOR SOME 950' (CENTER LINE MEASUREMENT).

2. THIS 40' STREET BEGINS SOME 1170' EAST OF U. S. 27 ON THE SOUTH LINE OF GRUBB ROAD (ABANDONED) AND EXTENDS WEST-WARDLY SOME 560' TO THE EAST LINE OF ITEM 1.

BE IT FURTHER RESOLVED, BY THE COUNTY COUNCIL OF HAMILTON COUNTY, TENNESSEE, IN SESSION ASSEMBLED:-

WHEREAS, Mr. Robert Varner and Others petitioned The Chattanooga-Hamilton County
Regional Planning Commission to close and abandon two streets on the East line of U. S.
Highway 27 and South line of Grubb Road, and said Planning Commission after hearing
recommended that said petition be approved; and

WHEREAS, Mr. Varner and Others requested that the County Council consider said petition and notice has been published in a newspaper in general circulation in Hamilton County that the County Council would hold a public hearing on April 21, 1971, concerning the passage of this Resolution, as required by law, and such hearing having been held.

NOW, THEREFORE, BE IT RESOLVED, BY THE COUNTY COUNCIL OF HAMILTON COUNTY,
TENNESSEE, IN SESSION ASSEMBLED: That the closure and abandonment of the following unopened and unnamed streets being in the Grubb Subdivision be approved:

1. This 40' street begins 35' East of the East line of U. S. Highway 27 at a

#### APRIL TERM 1971

point in the Southern line of Grubb Road(abandoned by County Council April 18, 1956) and extends Southwardly for some 950' (center line measurement).

2. This 40' street beings some 1170' East of U. S. 27 on the South line of Grubb Road (abandoned) and extends Westwardly some 560' to the East line of Item 1.

BE IT FURTHER RESOLVED, that this Resolution take effect from and after its passage, the public welfare requiring it.

/s/ Jack D. Mayfield
MEMBER OF THE COUNTY COUNCIL

ON MOTION of Councilman Mayfield, seconded by Councilman Long, the foregoing Resolution was unanimously Adopted by Acclamation. Total present-5. Absent-0.

ON MOTION of Judge Frost, seconded by Councilman Mayfield, to acknowledge receipt of and to consider the Health Department Budget for 1971-1972, in the amount of \$611,280.00. The foregoing Motion was unanimously Adopted by Acclamation. Total present-5. Absent-0.

RESOLUTION-TITLE-ACCEPTING THE PROPOSAL OF THE BURROUGHS CORPORATION FOR A CHECK SIGNING MACHINE IN THE AMOUNT OF \$2,112.75.

BE IT RESOLVED, BY THE COUNTY COUNCIL OF HAMILTON COUNTY, TENNESSEE, IN SESSION ASSEMBLED:

WHEREAS, The Burroughs Corporation has submitted a proposal to furnish a check signing machine needed in the Accounts and Budgets Department at a net trade in cost of \$2,112.75.

NOW, THEREFORE, BE IT RESOLVED, BY THE COUNTY COUNCIL OF HAMILTON COUNTY,
TENNESSEE, IN SESSION ASSEMBLED: That the Purchasing Agent be authorized to accept the
proposal of The Burroughs Corporation to furnish check signer for \$2,112.75.

on an experience of the second

BE IT FURTHER RESOLVED, that this Resolution take effect from and after its passage, the public welfare requiring it.

/s/ Chester L. Frost
MEMBER OF THE COUNTY COUNCIL

ON MOTION of Judge Frost, seconded by Councilman Wilson, the foregoing Resolution was unanimously Adopted on a Roll Call vote with the following members of the County Council being present and voting "Aye": Councilman Long, Councilman Mayfield, Councilman Newell, Councilman Wilson and Judge Frost. Total present-5. Absent-0.

RESOLUTION-TITLE-RATIFYING AND APPROVING HOUSE BILL NO. 185, CHAPTER NO. 55, PRIVATE ACTS OF 1971.

BE IT RESOLVED, BY THE COUNTY COUNCIL OF HAMILTON COUNTY, TENNESSEE, IN SESSION ASSEMBLED:-

House Bill No. 185, Chapter No. 55, Private Acts of 1971 of the State of
Tennessee, is hereby ratified and approved in accordance with the Tennessee Constitution
as amended, and with the Statutes, and the County Judge is directed to certify the action
hereon to the Secretary of State.

#### APRIL TERM 1971

BE IT FURTHER RESOLVED, That this Resolution take effect from and after its passage, the public welfare requiring it. (FOR PHOTOSTAT OF BILL SEE PAGE 184-A)

/s/ Jack D. Mayfield
MEMBER OF THE COUNTY COUNCIL

ON MOTION of Councilman Mayfield, seconded by Councilman Wilson, the foregoing Resolution was unanimously Adopted on a Roll Call vote, with the following members of the County Council being present and voting "Aye": Councilman Long, Councilman Mayfield Councilman Newell, Councilman Wilson and Judge Frost. Total present-5. Absent-0.

RESOLUTION-TITLE-RATIFYING AND APPROVING HOUSE BILL NO. 202, CHAPTER NO. 53, PRIVATE ACTS OF 1971.

BE IT RESOLVED, BY THE COUNTY COUNCIL OF HAMILTON COUNTY, TENNESSEE, IN SESSION ASSEMBLED:-

House Bill No. 202, Chapter No. 53, Private Acts of 1971 of the State of Tennessee, is hereby ratified and approved in accordance with the Tennessee Constitution as amended, and with the Statutes, and the County Judge is directed to certify the action hereon to the Secretary of State.

BE IT FURTHER RESOLVED, That this Resolution take effect from and after its passage, the public welfare requiring it. (FOR PHOTOSTAT OF BILL SEE PAGE 184-E)

/s/ Luke Wilson
MEMBER OF THE COUNTY COUNCIL

ON MOTION of Councilman Wilson, seconded by Councilman Mayfield, the foregoing Resolution was unanimously Adopted on a Roll Call vote, with the following members of the County Council being present and voting "Aye": Councilman Long, Councilman Mayfield Councilman Newell, Councilman Wilson and Judge Frost. Total present*5. Absent-0.

RESOLUTION-TITLE-TO AMEND THE COUNTY GENERAL FUND BUDGET BY ADDING THE FOLLOWING: MISCELLANEOUS APPROPRIATIONS IN THE AMOUNT OF \$6.90.

BE IT RESOLVED, BY THE COUNTY COUNCIL OF HAMILTON COUNTY, TENNESSEE, IN SESSION ASSEMBLED:-

WHEREAS, The NW  $\frac{1}{4}$  of NE  $\frac{1}{4}$  of Sec. 28-4-2, 40 Acres Tax #3196-2-4 was sold for back taxes; and

WHEREAS, the parcel was later found to be double assessed; and
WHEREAS, the Clerk and Master has refunded Jesse Dan Brewer the purchase price

WHEREAS, Mr. Brewer has paid recording fees of \$6.90 on the deed.

of said lot; and

NOW, THEREFORE, BE IT RESOLVED BY THE COUNTY COUNCIL OF HAMILTON COUNTY, TENNESSEE, IN SESSION ASSEMBLED: That the County General Fund Budget is amended by adding the following: Miscellaneous Appropriations in the amount of \$6.90 payable to Jesse Dan Brewer.

BE IT FURTHER RESOLVED, that this Resolution take effect from and after its



#### STATE OF TENNESSEE SECRETARY OF STATE

NASHVILLE, TENNESSEE 37219

SHIRLEY HASSLER '
EXECUTIVE ASSISTANT
CAPITOL BLOG, 741-2650

DECRETARY OF STATE CAPITOL BLOG. 741-2816

JOE C. CARR

CORPORATIONS CI-101 CENTRAL SERVICE BLDG, 741-2286 ELECTIONS, CAPITOL BLDG. 741-2650 TRADEMARK SECTION CAPITOL BLOG. UNIFORM COMMERCIAL CODE CI-101 CENTRAL SERVICE BLDG, 741-3276

Secretary of State First Floor - State Capitol Nashville, Tennessee 37219

Dear Sir:

The Q County Council, County, met on Hamilton April 21 197

considered House 185 XXX
of the 87th General Assembly. and XXXXXX. Chapter No. 55,

> This Act was approved una unanimously No action taken

> > Sincerely,

RMMXXXRXEXXXXXX Judge

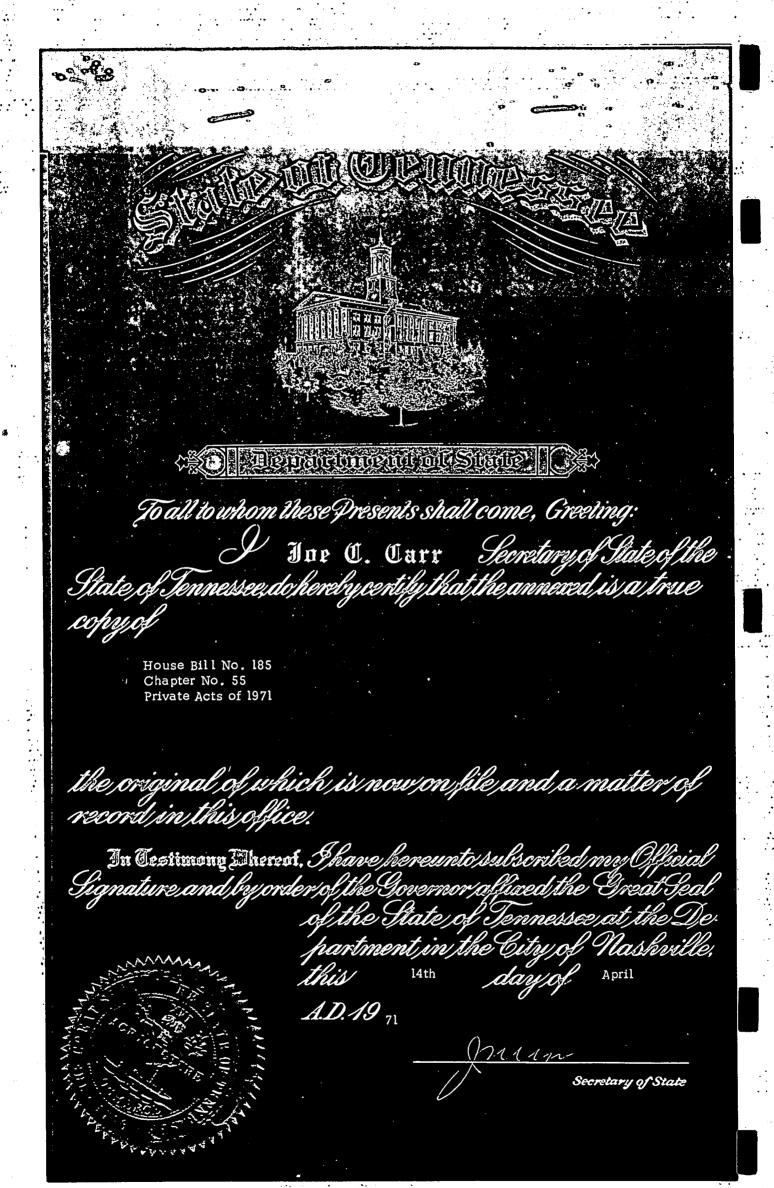
Hamilton

County

April 22, 1971

Date

A form was heretofore forwarded to you showing that we had approved this legislation. However, through error it was listed as House Bill No. 85, Chapter 55. This corrected form is sent in to show that the Hamilton County Council approved unanimously House Bill No. 185, Chapter 55 of the 87th General Assembly.



Private Chapter No. 55

HOUSE BILL NO. 185

By Holcomb, DeFriese, Copeland, Carter, Engstrom, Davis

· Substituted for: Senate Bill No. 175

By Oehmig, Albright

AN ACT to amend Chapter 294 of the Private Acts of 1951, as amended by Chapter 276 of the Private Acts of 1953, by Chapter 238 of the Private Acts of 1963, and by Chapter 90 of the Private Acts of 1967, relative to the number of jurors to be impaneled for use by the said Courts of Hamilton County.

BE IT ENACTED BY THE GENERAL ASSEMBLY OF THE STATE OF TENNESSEE:

SECTION 1. Section 1 of Chapter 294 of the Private Acts of 1951, as amended, by Chapter 276 of the Private Acts of 1953, by Chapter 238 of the Private Acts of 1963, and by Chapter 90 of the Private Acts of 1967, is amended by deleting the section in its entirety and by substituting in lieu thereof the following:

"The jurors shall be selected alternately by Judges of the Circuit and Criminal Courts, beginning with the Judge of Division I of the Circuit Court and followed thereafter by the other Circuit Judges in numerical order of the Divisions thereof, followed by the Judges of the Criminal Courts in numerical order of the Divisions thereof; each Judge to select said jurors for one (1) term of the Court. Through emergency or by mutual interchange agreement or by request of the Judge designated, the jurors may be selected by any other Judge of the Circuit or Criminal Court. The Judge shall select a panel of ninety-six (96) qualified jurors who may be required to serve for two (2) weeks. This panel shall be divided into eight (8) juries, designated by number,

and each juror shall be designated by name and by number, beginning with one (1) through ninety-six

SECTION 2. This act shall take effect on becoming a law, the public welfare requiring it.

PASSED: April 8, 1971

Speaker of the house of representatives

SPEAKER OF THE SENATE

APPROVED:

april 12, 1971

Theafield Oleum GOVERNOR



## STATE OF TENNESSEE SECRETARY OF STATE NASHVILLE, TENNESSEE 37219

JOE C. CARR SEGRETARY OF STATE CAPITOL BLDG. 741-2816

SHIRLEY HASSLER ** EXECUTIVE ASSISTANT CAPITOL BLDG, 741-2650 CORPORATIONS
CI-IOI CENTRAL SERVICE BLDG, 741-2286
ELECTIONS, CAPITOL BLDG, 741-2650
TRADEMARK SECTION
CAPITOL BLDG, 741-2817
UNIFORM GOMMERCIAL CODE
CI-IOI CENTRAL SERVICE BLDG, 741-3276

Secretary of State First Floor - State Capitol Nashville, Tennessee 37219

Dear Sir:

The County County, met on

Hamilton County, met on

April 21, 19 71, and

considered House No. 202 AXXXXXXChapter No. 53

of the 87th General Assembly.

This Act was approved <u>unanimo</u>usly This Act was not approved No action taken

Sincerely,

Hamilton County

April 22, 1971 Date



### CO State Course Company Company

To all to whom these Presents shall come, Greeting:

Inv V. Varr . Secretary of State of the State of Tennessee, do herely certify that the annexed is a true copy of

HOUSE BILL NO. 202

CHAPTER NO. 53

PRIVATE ACTS OF 1971

87th GENERAL ASSEMBLY

the original of which is now on file and a matter of record in this office.

In Testimony Thereof. Thave hereunto subscribed my Official Signature and by order of the Governor affixed the Great Seal of the State of Tennessee at the Department in the City of Nashville,

this 14th day of April

1.D. 1971

Secretary of State

PRIVATE CHAPTER NO. 53.
HOUSE BILL NO. 202

By Holcomb, DeFriese, Copeland, Edgar, Davis

Substituted for: Senate Bill No. 432

By Oehmig, Albright

AN ACT to amend Chapter 188 of the Private Acts of 1949, as amended, by Chapter 14 of the Private Acts of 1959, relative to the compensation of election officials of Hamilton County.

BE IT ENACTED BY THE GENERAL ASSEMBLY OF THE STATE OF TENNESSEE:

SECTION 1. Section 3 of Chapter 188 of the Private Acts of 1949, as amended, by Section 1 of Chapter 14 of the Private Acts of 1959, is hereby amended by deleting from the section the words and figure, "Ten dollars (\$10.00)" and by substituting in lieu thereof the following words and figure:

Fifteen dollars (\$15.00)

SECTION 2. This Act shall have no effect unless the same shall have been approved by two-thirds (2/3) vote of the County Council of Hamilton County on or before the next regular meeting occurring more than thirty (30) days after its approval by the Governor. Its approval or non-approval shall be proclaimed by the presiding officer of the County Council, and shall be certified by him to the Secretary of State.

SECTION 3. For the purpose of approving or rejecting the provisions of this Act, as provided in Section 3, it shall be effective upon becoming a law, the public welfare requiring it.

PASSED: April 7, 1971

SPEAKER OF THE HOUSE OF REPRESENTATIVES

SPEAKER OF THE SENATE

APPROVED:

april 8, 1971

Trenfiell Dec

### <u>APRIL TERM 1971</u>

passage, the public welfare requiring it.

/s/ Luke Wilson
MEMBER OF THE COUNTY COUNCIL

ON MOTION of Councilman Wilson, seconded by Councilman Mayfield, the foregoing Resolution was unanimously Adopted on a Roll Call vote, with the following members of the County Council being present and voting "Aye": Councilman Long, Councilman Mayfield, Councilman Newell, Councilman Wilson and Judge Frost. Total present-5. Absent-0.

RESOLUTION-TITLE-AUTHORITY FOR COUNTY JUDGE IN
CONSIDERATION OF \$1.00 TO SIGN QUIT CLAIM DEED
CONVEYING TO THE TOWN OF LOOKOUT MOUNTAIN, TENNESSEE LOT 8, BLOCK 3, L. M. LAND COMPANY ADDITION
AS RECORDED IN PLAT BOOK 3, PAGE 32 IN THE REGISTER'S OFFICE OF HAMILTON COUNTY, TENNESSEE.

BE IT RESOLVED, BY THE COUNTY COUNCIL OF HAMILTON COUNTY, TENNESSEE, IN SESSION ASSEMBLED:-

That the County Judge in and for Hamilton County, Tennessee, be and hereby is authorized to sell, convey and quitclaim unto the Town of Lookout Mountain, Tennessee, for the sole consideration of one dollar (1.00) Lot 8, Block 3, L. M. Land Company Addition as recorded in Plat Book 3, Page 32 in the Register's Office of Hamilton County, Tennessee.

BE IT FURTHER RESOLVED, That this Resolution take effect from and after its passage, the public welfare requiring it.

/s/ Luke Wilson MEMBER OF THE COUNTY COUNCIL

ON MOTION of Councilman Wilson, seconded by Councilman Mayfield, the foregoing Resolution was unanimously Adopted on a Roll Call vote, with the following members of the County Council being present and voting "Aye": Councilman Long, Councilman Mayfield, Councilman Newell, Councilman Wilson and Judge Frost. Total present-5. Absent-0.

RESOLUTION-TITLE-AUTHORITY TO ACCEPT OFFER OF REED L. BACON AND WIFE, BESSIE W. TO PURCHASE PT. SE 25 OF SW 25 SEC. 9 T2-R3, REEVES NO. 3249-24-1 IN THE AMOUNT OF \$200.00.

BE IT RESOLVED, BY THE COUNTY COUNCIL OF HAMILTON COUNTY, TENNESSEE, IN SESSION ASSEMBLED:-

The state of the state of the state of the state of the state of the state of the state of the state of the state of the state of the state of the state of the state of the state of the state of the state of the state of the state of the state of the state of the state of the state of the state of the state of the state of the state of the state of the state of the state of the state of the state of the state of the state of the state of the state of the state of the state of the state of the state of the state of the state of the state of the state of the state of the state of the state of the state of the state of the state of the state of the state of the state of the state of the state of the state of the state of the state of the state of the state of the state of the state of the state of the state of the state of the state of the state of the state of the state of the state of the state of the state of the state of the state of the state of the state of the state of the state of the state of the state of the state of the state of the state of the state of the state of the state of the state of the state of the state of the state of the state of the state of the state of the state of the state of the state of the state of the state of the state of the state of the state of the state of the state of the state of the state of the state of the state of the state of the state of the state of the state of the state of the state of the state of the state of the state of the state of the state of the state of the state of the state of the state of the state of the state of the state of the state of the state of the state of the state of the state of the state of the state of the state of the state of the state of the state of the state of the state of the state of the state of the state of the state of the state of the state of the state of the state of the state of the state of the state of the state of the state of the state of the state of the state of the state of the state of the state of the state of the s

WHEREAS, Pt. SE 25 of SW 25 Sec. 9 T2-R3, Reeves No. 3249-24-1 was purchased by Hamilton County on account of unpaid taxes; and

WHEREAS, said property has been appraised at a value of \$50.00; and WHEREAS, Hamilton County has received an offer of \$50.00 from Reed L. Bacon and wife, Bessie W.

NOW, THEREFORE, BE IT RESOLVED, that the said offer of \$50.00 be approved and the County Judge be authorized to execute a quit claim deed of conveyance in accordance with the terms of said offer, subject to the Redemption Laws of the State of Tennessee.

BE IT FURTHER RESOLVED, that the County Judge is authorized to proceed with the closing of the transaction and the collection of the consideration and after paying the

#### APRIL TERM 1971

State its share of the taxes, court costs and expenses of the sale, disburse the balance pro rata, based on the tax rate of Hamilton County.

BE IT FURTHER RESOLVED, that this Resolution take effect from and after its passage, the public welfare requiring it.

/s/ Jack D. Mayfield
MEMBER OF THE COUNTY COUNCIL

ON MOTION of Councilman Mayfield, seconded by Councilman Long, the foregoing Resolution was unanimously Adopted on a Roll Call vote, the following members of the County Council being present and voting "Aye": Councilman Long, Councilman Mayfield, Councilman Newell, Councilman Wilson and Judge Frost: Total present-5. Absent-0.

RESOLUTION-TITLE-AUTHORITY TO ACCEPT OFFER OF GEORGE
A. HASSLER TO PURCHASE N 15' OF LOT 1, BLOCK P, DEL
RAY PARK, REEVES NO. 318-8-16 IN THE AMOUNT OF \$50.00.

BE IT RESOLVED, BY THE COUNTY COUNCIL OF HAMILTON COUNTY, TENNESSEE, IN SESSION ASSEMBLED:-

WHEREAS, N. 15' of Lot 1, Block P, Del Ray Park, Reeves No. 318-8-16 was purchased by Hamilton County and The Town of East Ridge on account of unpaid taxes; and WHEREAS, said property has been appraised at a value of \$50.00.

NOW, THEREFORE, BE IT RESOLVED, that the said offer of \$50.00 be approved and the County Judge be authorized to join in a quit claim deed of conveyance in accordance with the terms of said offer, subject to the redemption laws of the State of Tennessee.

BE IT FURTHER RESOLVED, that Hamilton County and The Town of East Ridge is authorized to proceed with the closing of the transaction and the collection of the consideration and after paying the State its share of the taxes, court costs and expenses of the sale, disburse the balance pro rata, based on the tax rates between The Town of East Ridge and Hamilton County.

BE IT FURTHER RESOLVED, that this Resolution take effect from and after its passage, the public welfare requiring it.

/s/ Jack D. Mayfield
MEMBER OF THE COUNTY COUNCIL

ON MOTION of Councilman Mayfield, seconded by Councilman Long, the foregoing Resolution was unanimously Adopted on a Roll Call vote, with the following members of the Council being present and voting "Aye": Councilman Long, Councilman Mayfield, Councilman Newell, Councilman Wilson and Judge Frost. Total present-5. Absent-0.

RESOLUTION-TITLE-AUTHORIZING COUNTY JUDGE TO EXERCISE CERTAIN OPTIONS FOR RIGHT-OF-WAY ON EAST BRAINERD ROAD.

BE IT RESOLVED, BY THE COUNTY COUNCIL OF HAMILTON COUNTY, TENNESSEE, IN SESSION ASSEMBLED:-

WHEREAS, certain right-of-way is needed for the improvement of East Brainerd Road; and

WHEREAS, certain property owners have signed options to sell said right-of-way

#### <u>APRIL TERM 13971</u>

to Hamilton County.

NOW, THEREFORE, BE IT RESOLVED, BY THE COUNTY COUNCIL OF HAMILTON COUNTY, TENNESSEE, IN SESSION ASSEMBLED: That the County Judge is authorized to purchase and secure deeds for certain right-of-way on East Brainerd Road as per attached list in the amount of \$3,460.00 same to be paid out of Capital Outlay Fund.

BE IT FURTHER RESOLVED, That this Resolution take effect from and after its passage, the public welfare requiring it.

> /s/ Luke Wilson MEMBER OF THE COUNTY COUNCIL

OPTIONS SIGNED

Tract #1-A Mrs. Matie W.Wilson

3,000 square feet of land

\$300.00

EAST BRAINERD ROAD A CONTROL OF THE SAME AND

5 trees

200.00 \$500.00

OPTIONS SIGNED

Tract #1-B Mrs. Matie W. Wilson

14;800 square feet of land \$1,000.00

EAST BRAINERD ROAD

OPTIONS SIGNED

earth of the control of the control of the control of the control of the control of the control of the control of the control of the control of the control of the control of the control of the control of the control of the control of the control of the control of the control of the control of the control of the control of the control of the control of the control of the control of the control of the control of the control of the control of the control of the control of the control of the control of the control of the control of the control of the control of the control of the control of the control of the control of the control of the control of the control of the control of the control of the control of the control of the control of the control of the control of the control of the control of the control of the control of the control of the control of the control of the control of the control of the control of the control of the control of the control of the control of the control of the control of the control of the control of the control of the control of the control of the control of the control of the control of the control of the control of the control of the control of the control of the control of the control of the control of the control of the control of the control of the control of the control of the control of the control of the control of the control of the control of the control of the control of the control of the control of the control of the control of the control of the control of the control of the control of the control of the control of the control of the control of the control of the control of the control of the control of the control of the control of the control of the control of the control of the control of the control of the control of the control of the control of the control of the control of the control of the control of the control of the control of the control of the control of the control of the control of the control of the control of the control of the control of the control Tract #2 MAG. Mrs. T. J. McKinney

3,600 square feet of land

\$360.00

4 large trees

 $(\mathcal{C}_{\mathcal{A}}, \mathcal{A}_{\mathcal{A}}, \mathcal{$ 

200.00

2 small trees

100.00

OPTIONS SIGNED

Tract #4

R. L. Wilson and wife

10,000 square feet of land

\$1,300.00

ON MOTION of Councilman Wilson, seconded by Councilman Mayfield, the foregoing Resolution was unanimously Adopted on a Roll Call vote, with the following members being present and voting "Aye": Councilman Long, Councilman Mayfield, Councilman Newell, Councilman Wilson and Judge Frost. Total present-5. Absent-0.

#### <u>APRIL TERM 1971</u>

RESOLUTION-TITLE-TO DECLARE HIXSON SPRINGS ROAD A DISTRICT ROAD.

BE IT RESOLVED, BY THE COUNTY COUNCIL OF HAMILTON COUNTY, TENNESSEE, IN SESSION ASSEMBLED:-

THAT, Hixson Springs Road leading from the end of the present district road at Hixson Springs in a northwesterly direction 0.85 of a mile to the beginning of a private development, be declared a district road 5th Class.

The above named road is in the 3rd Civil District, on Signal Mountain, on Fairmount #3 Quadrangle and is an old chert road that has been maintained by Hamilton County.

BE IT FURTHER RESOLVED, That this Resolution take effect from and after its passage, the public welfare requiring it.

/s/ Luke Wilson
MEMBER OF THE COUNTY COUNCIL

్ చాడు. ఎం. మీ మూ కుమ్మా కార్యా సమయాలు

ON MOTION of Councilman Wilson, seconded by Councilman Mayfield, the foregoing Resolution was unanimously Adopted by Acclamation. Total present-5. Absent-0.

RESOLUTION-TITLE-ACCEPTING BID OF GULF OIL COMPANY FOR APPROXIMATELY 65,000 GALLONS OF PREMIUM GASOLINE FOR THE GAS STATION AND SILVERDALE SHOP IN THE AMOUNT OF \$.1279. BID TO BE FOR A THREE MONTHS SUPPLY 4-26-71 THRU 7-26-71.

BE IT RESOLVED, BY THE COUNTY COUNCIL OF HAMILTON COUNTY, TENNESSEE, IN SESSION ASSEMBLED: -

WHEREAS, in response to public advertisement bids were received for the purchase of gasoline and,

WHEREAS, the bid of Gulf Oil Company was considered the lowest and best bid received.

NOW THEREFORE BE IT RESOLVED BY THE COUNTY COUNCIL OF HAMILTON COUNTY,

TENNESSEE IN SESSION ASSEMBLED: That the Purchasing Agent is hereby authorized to

accept the bid of Gulf Oil Company for approximately 65,000 gallons of Premium Gasoline
in the amount of \$.1279 per gallon.

Same to be paid out of the County General Fund.

BE IT FURTHER RESOLVED: That this resolution take effect from and after its passage, the public welfare requiring it.

/s/ Jack D. Mayfield
MEMBER OF THE COUNTY COUNCIL

ON MOTION of Councilman Mayfield, seconded by Councilman Wilson, the foregoing Resolution was unanimously Adopted on a Roll Call vote, with the following members of the County Council being present and voting "Aye": Councilman Long, Councilman Mayfield, Councilman Newell, Councilman Wilson and Judge Frost. Total present-5. Absent-0.

Report of Robert W. Summar, Clerk & Master of the Chancery
Court of Hamilton County, Tennessee, of Fees and Costs collected
in this Office for October, 1970.

Balance brought forward from September, 1970 \$ 567.28 Clerk & Masters Fees collected in October, 1970 \$ 9,432.42 \$ 9,999.70

#### Less Credits:

Robert W. Summar, Clerk & Master	\$1,375.00	
Edna R. Joyce	790.00	
Jane W. Lynch	450.00	
Christine C. Bigley	430.00	
Ruth W. Cravens	450.00	
Florence G. Crabtree	630.00	
Mary Ann Harding .	540.00	
Lucile C. Rader	550.00	
Frances B. Ladd	525.00	
Betty Sue Bell	425.00	
Joyce P. Bradford	<u> 140.00</u>	
Lucille F. Kocks	410.00	
Barbara Ruth Austin	400.00	
Jewell P. Roark	400.00	
Averilee Welch	725.00	8,540.00

Oct. 1, 1970, Ck. # 1612 to REA for costs in Transcript Causes # 42987 & 43273 16.85 Oct. 6, 1970, Ck. # 1640 to Postmaster Moore 30.00 Oct. 14, 1970, Ck. # 1669 to Rex Publishing Co. 3.00 Oct. 14, 1970, Ck. # 1688 to Cooper's Office Supply Co. 1.40 Oct. 23, 1970, Ck. # 1724 to REA for costs in Transcript Cause # 42888 8.68 Oct. 27, 1970, Ck. # 1740 to I.B.M. Corp. 15.75 Oct. 28, 1970, Ck. # 1766 to Xerox Corp. 175.00 8,790.68

Balance due Hamilton County, October, 1970 -----\$ 1,209.02

I hereby certify that the foregoing is a true report for the above Department for the period ending October 31, 1970.

Robert W. Summar, Clerk & Master

Poles of Summer

Report of Robert W. Summar, Clerk & Master of the Chancery Court of Hamilton County, Tennessee, of Fees and Costs collected in this office for November, 1970.

Balance brought forward from October, 1970 Clerk & Masters Fees collected in November, 1970		\$ 1,209.02 10,340.65 \$11,549.67
Less Credits:		
Robert W. Summar, Clerk & Master       \$1,375.00         Edna R. Joyce       790.00         Jane W. Lynch       450.00         Christine C. Bigley       430.00         Ruth W. Cravens       450.00         Florence G. Crabtree       630.00         Mary Ann Harding       540.00         Lucile C. Rader       550.00         Frances B. Ladd       525.00         Betty Sue Bell       425.00         Joyce P. Bradford       440.00         Lucille F. Kocks       410.00         Barbara Ruth Austin       400.00         Jewell P. Roark       400.00         Averilee Welch       725.00	8,540 <b>.</b> 00	
Nov. 2, 1970, Ck. # 1791 to Unique Cleaners Nov. 6, 1970, Ck. # 1831 to T. H. Payne Co. Nov. 13, 1970, Ck. # 1884 to Joe Timberlake for refund on adoption Nov. 17, 1970, Ck. # 1927 to REA for costs in Transcript Causes # 42872, 43031 & 39558 Nov. 18, 1970, Ck. # 1937 to Dorothy Brammer, Reg Nov. 20, 1970, Ck. # 1942 to Airlines for Clerk & Masters Expense Nov. 24, 1970, Ck. # 1960 to REA for costs in	36.00	0 (0)
Transcript Cause # 43295	8.58	8,624.71

Balance due Hamilton County, November, 1970-----\$ 2,924.96

I hereby certify that the foregoing is a true report for the above Department for the period ending November 30, 1970.

Robert W. Summar, Clerk & Master

Robert J. Summer

Report of Robert W. Summar, Clerk & Master of the Chancery Court of Hamilton County, Tennessee, of Fees and Costs collected to this office for December, 1970.

n n 1070		\$ 2,924.96
Balance brought forward from November, 1970		6,857.53
Clerk & Masters Fees collected in December, 1970		\$ 9,782.49
		4 / 3   0 = 0 = 1
Less Credits:		
Robert W. Summar, Clerk & Master \$1,375.00		
700 00		
Halla III Object		
170 00		
Tettori W. Oldvorio		
11111 111111111111111111111111111111111		
HUCLEC OF IMMOS		
Frances B. Ladd 525.00		
Betty Sue Bell		
Joyce P. Bradford		
Lucille F. Kocks 410.00		
Barbara Ruth Austin	•	
Jewell P. Roark	9 050 00	
Averilee Welch 725.00	8,050.00	
Dec. 4, 1970, Ck. # 2034 to Robt. W. Summar,	6 00	
Expenses to Clerk's Meeting	6.00	
Dec. 8, 1970, Coopers Office Supply # 2060	1.23	
Dec. 9, 1970, Ck. # 2061 to Nat'l. Conference	٥ ٥٢	
Uniform Rules (Dues)	2.25	
Dec. 14, 1970, Ck. # 2097 to REA for costs in	0 (0	
Transcript cause #.41523	8.68	
Dec. 14, 1970, Ck. # 2098 to Airlines for trip to		
Knoxville	32.00	
Dec. 15, 1970, Ck. # 2107 to Frank Moore, Postmaster	30.00	
Dec. 15, 1970, Ck. # 2108 to R. W. Summar for Expenses	6.00	
Dec. 15, 1970, Ck. # 2109 to R. W. Summar, Clerk's Bues	10.00	
Dec. 15. 1970. Ck. # 2110 to East Tenn. C & M Associati	ton 5.00	
Dec. 16. 1970. Ck. # 2114 to Zerox Corporation	176.07	
Dec. 17. 1970. Ck. # 2117 to R. W. Summar, (Commission)	902.50	
Dec. 18, 1970, Ck. # 2131 to G. G. Payne for refund		
on adoption	10.00	
Dec. 21, 1970, Ck. # 2139 to Arrow Transfer & Storage		
Company	17.68	
Dec. 22, 1970, Ck. # 2141 to Witt, Gaither, Abernathy,		
etc. for refund on court costs	38.44	
Dec. 22, 1970, Ck. # 2142 to REA for costs in		
Transcript cause # 43043	8.68	
Dec. 28, 1970, Ck. # 2175 to County Court Clerk for		
Notary application	6.25	
Dec. 29, 1970, Ck. # 2181 to American General Agency	10.00	
Dec. 30, 1970, Ck. # 2190 to Karen Brock for		
temporary help	150.00	
Dec. 30, 1970, Ck. # 2191 to Equilease Corporation	15.33	9,486.11
Balance due Hamilton County, December, 1970		<b></b> \$ <b>296.</b> 38

I hereby certify that the foregoing is a true report for the above Department for the period ending December 31, 1970.

Robert W. Summar, Clerk & Master

REPORT OF ROBERT W. SUMMAR, CLERK & MASTER OF THE CHANCERY COURT OF HAMILTON COUNTY, TENNESSEE, OF FEES AND COSTS COLLECTED IN THIS OFFICE FOR JANUARY 31, 1971.

Balance brought forward from December, 1970 Clerk & Masters Fees collected in January, 1971	\$	296.38 9044.59
Less Credits:		9340.97
Robert W. Summar, Clerk & Master       \$1,375.00         Christine C. Bigley       500.00         Ruth W. Gravens       525.00         Florence G. Crabtree       600.00         Mary Ann Harding       600.00         Lucile C. Rader       610.00         Frances B. Ladd       750.00         Betty Sue Bell       500.00         Joyce P. Bradford       540.00         Lucille F. Kocks       575.00         Barbara Ruth Austin       500.00         Jewell P. Roark       500.00         Averilee Welch       725.00	8,300.00	
Jan. 7, 1971, Ck. #2258 to Dorothy Brammer Jan. 7, 1971, Ck. #2259 to Chatta. Rubber Stamp & Stencil Works for Notary Seal Jan. 7, 1971, Ck. #2261 to Hamilton National Bank Jan. 13, 1971, Ck. #2287 to REA for costs in Transcripts Jan. 14, 1971, Ck. #2305 to Stewart Jenkins (Atty's fee in Cause #43102)	15.20 9.25 1.40 8.68 250.00	8584.53
	\$	756 山山

Balance due Hamilton County, January, 1971

\$756.44

I hereby certify that the foregoing is a true report for the above Department for the period ending January 31, 1971.

Robert W. Summar, Clerk & Master

D. C. & M.

REPORT OF ROBERT W. SUMMAR, CLERK & MASTER OF THE CHANCERY COURT OF HAMILTON COUNTY, TENNESSEE, OF FEES AND COSTS COLLECTED IN THIS OFFICE FOR FEBRUARY 28, 1971.

Balance due Hamilton County, February, 1971

\$3,023.10

I hereby certify that the foregoing is a true report for the above Department for the period ending February 28, 1971.

Robert W. Summar, Clerk & Master

1 p.c. & M.

REPORT OF ROBERT W. SUMMAR, CLERK & MASTER OF THE CHANCERY. COURT OF HAMILTON COUNTY, TENNESSEE, OF FEES AND COSTS COLLECTED IN THIS OFFICE FOR MARCH 31, 1971.

Balance brought forward from February, 1971

Clerk & Masters' Fees collected in March, 1971

3,023.10

8,384.14

\$ 11,407.24

## LESS CREDITS:

Robert W. Summar, Clerk & Master Christine C. Bigley /Ruth W. Cravens Florence G. Crabtree \$1,375.00 680.00 525.00 600.00 Mary Ann Harding
Lucile C. Rader
Frances B. Ladd
Betty Sue Bell
Joyce P. Bradford
Lucille F. Kocks 600.00 610.00 750.00 500.00 540.00 575.00 500.00 Barbara Ruth Austin Jewell P. Roark Averilee Welch 500.00 8,480.00 725.00

March 1, 1971, Ck.#2567 to Shepard's Citations
March 2, 1971, Ck.#2568 to Postmaster Moore
30.00
3, 1971, Ck.#2572 to State of Tenn. for
subscription to Daily Service.
150.00
March 4, 1971, Ck.#2576 to REA for transcript
costs in Cause#43478
8.68
March 9, 1971, Ck.#2598 to REA for transcript
costs in Cause #31588
8.68
March 22, 1971, Ck.#2637 to Xerox Corporation
175.00

8,896.36

Balance due Hamilton County, March 31, 1971

2,510.88

I hereby certify that the foregoing is a true report for the above Department for the period ending March 31, 1971.

Robert W. Summar, Clerk & Master

#### PAYROLL FOR: EMPLOYEE'S OF THE SHERIFF FOR THE MONTH OF MARCH 1971

1,375.00 H. Q. Evatt
Frank Coulter
Mary J. Schoolfield
Mary C. Sivley
Marguerite M. White
Aubrey Haley
Hobert O'Dell
Judith K. Rigler Sheriff Chief Bookkeeper 450.00 510.00 Co-Ordinator Staff Secretary Assit. Bookkeeper Utility Clerk Dispatcher 535.00 365.00 435.00 435.00 485.00 535.00 515.00 Judith K. Rigler Louise Twyman Grover C. Fuller Harry Bible Robert L. Mowery Dispatcher Dispatcher ChieftJailer Jailer 515.00 Jailer Robert L. Mowery
Ralph Murphy
Henry L. Patterson
Wiley Perkinson
Shelby Rogers
Young M. Thomas
Harley Stoe
Charlotte Bolden
Level Hardaway 500.00 Jailer 500.00 Jailer 515.00 515.00 Jailer Jailer Jailer 515.00 Jailer 365.00 365.00 Matron Jewel Hardaway Matron 140.00 Mary Hunter Matron 70.00 365.00 Barbara J. Ward Pauline Westbrooks Matron Matron Edward J. Russell
A. T. McCullough
Robert Cornish.
Thomas Beavers
Earl H. Gant
Stanley Lewis
Carl Locke Chief Deputy
Assit Chief Deputy
Chief of Detectives
Detective 875.00 605.00 660.DO 570.00 570.00 Detective 570.00 570.00 Detective Carl Locke Detective Oscar McMillian
S. M. Nelson
Wil. Robbs 570.00 Detective Detective Detective 570.00 70.00 570.00 Clarence Schroyer Detective 570.00 570.00 Max Sehorne Detective Howard Shutters
C. L. Jestbrooks
John ). Holt
Roy Hale
Wai. Robinson
James Arrowood Detective Detective 570.00 600.00 Captain Captain 600.00 Captain Patrol Sergeant 70.00 Themas Farmer
Ches. J. Shelton
Harien J. Wilkey
Robert F. Burkhart
Austin L. Curks
Daniel E. Collins Patrol Sergeant Patrol Sergeant 70.00 Patrol Sergeant 70.00 Patrolman Patrol nan 5.00 Patrolman 195.00 Houer Dawson Patrolman Moder Davis
Robert Davis
Salmy Dave
Chas. A. Dent
Suford Duscan
Andrew J. Ellis
Dennis Huckabée Patrolnan 5.00 5.00 Patrolman 7.50 Patrolnan Patrolman 140.00 Patrolman 535.00 535.00 Patrolpan Clyde Hullandor Patrolan Wan V. Milton
Sam James
Melvin M. Johnson
Th mas V. Johnson
Edward Firkland 00 Fatrolman Patrolman Patrolman Patrolman Patrolman James C. Lene
Jobby J. Leanon
Marchall A. Lutes
Jonald Accullough
Flotcher D. Aller
David Admich Patrolman Patrolman Patrolman Patrolman Patroluan Patroluan l. 4. Longer Frod Egul Va. 3. Poace Patrolman **Fatrol**man Patroluan Ervin C. Partridge Foster Phillips tho as Rotledge Handell Rich Douglas Rutherford 535.00 535.00 510.00 505.00 Patrolaan Fatrolman fetrolcan 505.00 510.00 535.00 535.00 Patrolman Fatroluan Fred Staffor? Patrolaan Hurnan Stamps Patrolman 35.00 Patroluan J. Harvey Steels

### PAYROLL FOR: EXPLOYEE'S OF THE SHERIFF FOR THE MONTH OF MARCH, 1971

	Taken I was	510.00
	Patrolman	210.00
Milton Trotter	Patrolman	. 222.00
Willie Turner	Patrolman	535.00
Chester Westfield	<b>P</b> atrolman	535.00 535.00 535.00 535.00 535.00
James Wilken	Patrolman	535.00
F. A. Wilson	Patrolman	535.00
John White	Patrolman	70.00
F. A. Wilson John White Bill Uren	Patrolman	535.00 140.00
Joe Bush	Patrolman	140.00
James Hardy	Patrolman	210.00
Glenn Broyles	Court Officer	535.00 535.00 535.00
Claude hersey	Court Officer	. 535 <b>.</b> 00
H. R. Long	Court Officer	<i>5</i> 35 <b>.</b> 00
A. L. Dempsey	Frocess Server	460.00
Wm. F. Drew	Process Server	460.00
James G. Holder	Process Server	460.00
Bryant Turner	Process Server	460.00
Donald Allen	Special Officer	70.00
Donald Allen	Special Officer	70.00
Jack Ballew	Special Officer	70.00
James Brothers	Special Officer	70.00
Owen Burns	Special Officer	70.00
Blake Burton	Special Officer	70.00
W. Frank Clark	opecial Officer	70.00
John R. Crawford	Special Officer	70.00
Terry Carr	Special Officer	70.00
Wm. E. DeSha, Jr.	Special Officer	
Mitchell Durham	Special Officer	70.00
W. H. Garner	Special Officer	70.00
Wallace Green	Special Officer	70.00
Mm. A. Goodman	Special Officer	70.00
George Hixson	Special Officer	70.00
James ". Hudson	Special Officer	70.00
R. W. Janaway	Special Officer	70.00
Wayne Johnson	Special Officer	70.00
Karey W. Kaley	Special Officer	70.00
John Lanhau	Special Officer	70.00
Kenneth Lee	Special Officer	70.00
Melvin Lovelady	Special Officer	70.00
Edward E. Robinson	Special Officer	70.00
Leslie Satterfield	Special Officer	70.00
Oliver T. Standifer	Special Officer	70.00
Luther Tilley	Special Officer	70.00
Wm. Kay	* Special Officer (Janitor)	140.00
Mobert Allen	Special Officer (Janitor)	315 <b>.</b> 00
John Allison	S ecial Officer (Civil)	570.00
Harry Cooke	Civil Officer	<i>5</i> 70 <b>.</b> 00
E. Jonah Harris	Civil Officer	570.00
Theodore Hyatte	Civil Officer	570.00
	Civil Officer	570.00
W. J. Moore	Civil Officer	570.CO
E. J. Self	Civil Officer	570.00
E'. Dell	Civil Officer	570.00
Shelton Swafford	Civil Officer	570.00 570.00 570.00
Johnnie wilhoite	Civil Officer	570.00
Harry Weddle, Sr.	Sub-Total	<u>55,150.90</u>
Dudos 1 3 3 - 1 2 - 1 2		520.00
Patrick Hatfield	Alcoholic Officer Total	\$ 55,670.90
	THOUSE THE PROPERTY OF THE PROPERTY OF THE PROPERTY OF THE PROPERTY OF THE PROPERTY OF THE PROPERTY OF THE PROPERTY OF THE PROPERTY OF THE PROPERTY OF THE PROPERTY OF THE PROPERTY OF THE PROPERTY OF THE PROPERTY OF THE PROPERTY OF THE PROPERTY OF THE PROPERTY OF THE PROPERTY OF THE PROPERTY OF THE PROPERTY OF THE PROPERTY OF THE PROPERTY OF THE PROPERTY OF THE PROPERTY OF THE PROPERTY OF THE PROPERTY OF THE PROPERTY OF THE PROPERTY OF THE PROPERTY OF THE PROPERTY OF THE PROPERTY OF THE PROPERTY OF THE PROPERTY OF THE PROPERTY OF THE PROPERTY OF THE PROPERTY OF THE PROPERTY OF THE PROPERTY OF THE PROPERTY OF THE PROPERTY OF THE PROPERTY OF THE PROPERTY OF THE PROPERTY OF THE PROPERTY OF THE PROPERTY OF THE PROPERTY OF THE PROPERTY OF THE PROPERTY OF THE PROPERTY OF THE PROPERTY OF THE PROPERTY OF THE PROPERTY OF THE PROPERTY OF THE PROPERTY OF THE PROPERTY OF THE PROPERTY OF THE PROPERTY OF THE PROPERTY OF THE PROPERTY OF THE PROPERTY OF THE PROPERTY OF THE PROPERTY OF THE PROPERTY OF THE PROPERTY OF THE PROPERTY OF THE PROPERTY OF THE PROPERTY OF THE PROPERTY OF THE PROPERTY OF THE PROPERTY OF THE PROPERTY OF THE PROPERTY OF THE PROPERTY OF THE PROPERTY OF THE PROPERTY OF THE PROPERTY OF THE PROPERTY OF THE PROPERTY OF THE PROPERTY OF THE PROPERTY OF THE PROPERTY OF THE PROPERTY OF THE PROPERTY OF THE PROPERTY OF THE PROPERTY OF THE PROPERTY OF THE PROPERTY OF THE PROPERTY OF THE PROPERTY OF THE PROPERTY OF THE PROPERTY OF THE PROPERTY OF THE PROPERTY OF THE PROPERTY OF THE PROPERTY OF THE PROPERTY OF THE PROPERTY OF THE PROPERTY OF THE PROPERTY OF THE PROPERTY OF THE PROPERTY OF THE PROPERTY OF THE PROPERTY OF THE PROPERTY OF THE PROPERTY OF THE PROPERTY OF THE PROPERTY OF THE PROPERTY OF THE PROPERTY OF THE PROPERTY OF THE PROPERTY OF THE PROPERTY OF THE PROPERTY OF THE PROPERTY OF THE PROPERTY OF THE PROPERTY OF THE PROPERTY OF THE PROPERTY OF THE PROPERTY OF THE PROPERTY OF THE PROPERTY OF THE PROPERTY OF THE PROPERTY OF THE PROPERTY OF THE PROPERTY OF THE PROPERTY OF THE PROPERTY OF THE PROPERTY OF THE PRO	<u> </u>

.

OFFICE OF H. Q. Evatt	, SHERIFF
0.11.01	
HAMILTON COUNTY, TENNES	SIND
FINANCIAL STATEMENT FOR MONTH OF March	, 1971
I II WILL OF THE DITTE DATE OF THE PARTY OF THE PARTY OF THE PARTY OF THE PARTY OF THE PARTY OF THE PARTY OF THE PARTY OF THE PARTY OF THE PARTY OF THE PARTY OF THE PARTY OF THE PARTY OF THE PARTY OF THE PARTY OF THE PARTY OF THE PARTY OF THE PARTY OF THE PARTY OF THE PARTY OF THE PARTY OF THE PARTY OF THE PARTY OF THE PARTY OF THE PARTY OF THE PARTY OF THE PARTY OF THE PARTY OF THE PARTY OF THE PARTY OF THE PARTY OF THE PARTY OF THE PARTY OF THE PARTY OF THE PARTY OF THE PARTY OF THE PARTY OF THE PARTY OF THE PARTY OF THE PARTY OF THE PARTY OF THE PARTY OF THE PARTY OF THE PARTY OF THE PARTY OF THE PARTY OF THE PARTY OF THE PARTY OF THE PARTY OF THE PARTY OF THE PARTY OF THE PARTY OF THE PARTY OF THE PARTY OF THE PARTY OF THE PARTY OF THE PARTY OF THE PARTY OF THE PARTY OF THE PARTY OF THE PARTY OF THE PARTY OF THE PARTY OF THE PARTY OF THE PARTY OF THE PARTY OF THE PARTY OF THE PARTY OF THE PARTY OF THE PARTY OF THE PARTY OF THE PARTY OF THE PARTY OF THE PARTY OF THE PARTY OF THE PARTY OF THE PARTY OF THE PARTY OF THE PARTY OF THE PARTY OF THE PARTY OF THE PARTY OF THE PARTY OF THE PARTY OF THE PARTY OF THE PARTY OF THE PARTY OF THE PARTY OF THE PARTY OF THE PARTY OF THE PARTY OF THE PARTY OF THE PARTY OF THE PARTY OF THE PARTY OF THE PARTY OF THE PARTY OF THE PARTY OF THE PARTY OF THE PARTY OF THE PARTY OF THE PARTY OF THE PARTY OF THE PARTY OF THE PARTY OF THE PARTY OF THE PARTY OF THE PARTY OF THE PARTY OF THE PARTY OF THE PARTY OF THE PARTY OF THE PARTY OF THE PARTY OF THE PARTY OF THE PARTY OF THE PARTY OF THE PARTY OF THE PARTY OF THE PARTY OF THE PARTY OF THE PARTY OF THE PARTY OF THE PARTY OF THE PARTY OF THE PARTY OF THE PARTY OF THE PARTY OF THE PARTY OF THE PARTY OF THE PARTY OF THE PARTY OF THE PARTY OF THE PARTY OF THE PARTY OF THE PARTY OF THE PARTY OF THE PARTY OF THE PARTY OF THE PARTY OF THE PARTY OF THE PARTY OF THE PARTY OF THE PARTY OF THE PARTY OF THE PARTY OF THE PARTY OF THE PARTY OF THE PARTY OF THE PARTY OF THE PARTY OF THE PARTY OF THE PARTY OF THE PARTY OF THE PARTY OF THE PARTY OF	
Opening Cash Balance	<u>\$ 869.82</u>
Opening Cuan Durancon	
Receipts:	
CountyMisdemeanor Costs	\$ 3,138.00
Waiting on Courts	
Boarding XSON NOW WOOD ARMY A. V. O. I.	
State—Felony Costs	0 701 70
Criminal Court—Fees.	
Criminal Court, Sessions Division—Fees	589.39
Circuit Court—Fees.	1,828,58
Circuit Court, Sessions Division—Fees	
Charlery Court Sessions Division—rees	170.25
Returning Prisoners	3,878,70
Boarding Federal Prisoners.	592.50
Boarding Kitx Prisoners. Tenn. Rehabilitation.	91.50
Boarding Red Bank - White Oak Prisoners	133.75
Ex-Officio Allowance	
Workhouse Cases	77 × 11 × 0
Serving Foreign Papers	525.00
Supreme Ct. Garnishment, Elmer D. Kanmer	188.78
Refund on overpayment on Tags & Title	2.00
Total Receipts	
Total Available Cash.	
Total Available Casil	φου
Disbursements:	
Salaries.	55,150.90
Automobile Allowance	240.00
Provisions	7,888.95
Automobile Repairs	346.18
Gas and Oil.	23.60
Tires and Tubes	5.18
TelephonevandxTelegraphyAlcoholic Officer Salary	
Office Expense	11.36
Kitchen Expense	
Sanitation Expense	
Returning Prisoners.	1,482,15
Radio Service Sewing Ma chine Recair	6.76
Other Expense (Specify Below)	<u>~</u>
Tags & mitle Transfer	38.50
Subreme Ct. Garnishment, Elmer D. Kaller	179.78
Total Disbursements	\$65,893 <b>.</b> 36
Closing Cash Balance	\$ 659.02
Accounts Payable (See Detail Attached)	\$
Surplus or (Deficit) self (2)	\$
Signed /	( and
	Sheriff
Sworn to and subscribed to before me, this the	
2 - Blekton Line was	
day of	. //
	rock by . Lauren
	<del></del>
ויפועורו	County Court Clerk
111 4 4 14	<b>,</b>

#### OFFICE OF REGISTER

#### HAMILTON COUNTY, TENNESSEE

FEE REPORT FOR MARCH 1971

Balance on hand March 1st

\$ 23,252.64

Fees collected for March: Recording fees State fees

\$10,202.75 713.00

Total collected

10,915.75

TOTAL RECEIPTS

\$ \$ 34,168.39

Disbursements:

 Salaries:
 R. H. Thurman
 \$840.00

 Betty Thigpen
 700.00

 Sarah DeFriese
 650.00

 Evelyn Stoner
 600.00

 Betty Friederichsen
 515.00

 Carm Pegram
 440.00

 Gail Stiles
 440.00

 Janet Conyers
 405.00

 Dorothy Brammer
 1375.00

5965.00

4.52

Postmaster

TOTAL DISBURSEMENTS

5,969.52

Balance March 31, 1971

\$28,198.87

I certify that the foregoing is, a true report for the month of March 1971.

Darothy P. Brammer

Sworm to and subscribed before me this 5th day of April 1971

My Commission Empires Dec. 11, 1971

DAVID TOM WALKER, JUDGE

# Circuit Court of Hamilton County

CHATTANOOGA, TENNESSEE 37402

LUCILE HIXSON. CLERK

TO THE HONORABLE CHESTER FROST, JUDGE HAMILTON COUNTY, TENNESSEE

\$18,049.72 <u>14,683.44</u> 32,733.16 Receipts for March, 1971 Balance Forwarded DT SBURSEMENTS:

ROBERT M. SUMMITT, JUDGE

DISBURSEMENTS:	
T. H. Payne Co., American Bank - Checks	4.50 25.02
T. H. Payne Co.	29.00
Burroughs Corp.	34.95
Xerox Corp.	500.00
Xerox Corp.	28.30
R. E. A. Express	8.80
Royal Typewriter Co.	13.00
R. A. Express	7.60
Jo Ann Abercrombie	575.00
Judith Brown	500.00
Anna Crawford	500.00
Carolyn Crowe	450.00
Hannah Hale	525.00
Phoebe Hamilton	575.00
Bettye Held	575.00
Lucile Hixson	1,375.00
Judith Howard	725.00
Gertrude Hunnicutt	725.00
Vera Hutson	575.00
Margie McGuffee	675.00
Virginia Moses	450.00
Pamela Ringley	475.00
Anne Rose	675.00
Donald Sneed	250.00
Joan Talley	450.00
Karen Teague	450.00
Paula Thompson	500.00
Lois Whaley	525.00
Louise, Worley	500.00
A Comment of the Comment of the Comment of the Comment of the Comment of the Comment of the Comment of the Comment of the Comment of the Comment of the Comment of the Comment of the Comment of the Comment of the Comment of the Comment of the Comment of the Comment of the Comment of the Comment of the Comment of the Comment of the Comment of the Comment of the Comment of the Comment of the Comment of the Comment of the Comment of the Comment of the Comment of the Comment of the Comment of the Comment of the Comment of the Comment of the Comment of the Comment of the Comment of the Comment of the Comment of the Comment of the Comment of the Comment of the Comment of the Comment of the Comment of the Comment of the Comment of the Comment of the Comment of the Comment of the Comment of the Comment of the Comment of the Comment of the Comment of the Comment of the Comment of the Comment of the Comment of the Comment of the Comment of the Comment of the Comment of the Comment of the Comment of the Comment of the Comment of the Comment of the Comment of the Comment of the Comment of the Comment of the Comment of the Comment of the Comment of the Comment of the Comment of the Comment of the Comment of the Comment of the Comment of the Comment of the Comment of the Comment of the Comment of the Comment of the Comment of the Comment of the Comment of the Comment of the Comment of the Comment of the Comment of the Comment of the Comment of the Comment of the Comment of the Comment of the Comment of the Comment of the Comment of the Comment of the Comment of the Comment of the Comment of the Comment of the Comment of the Comment of the Comment of the Comment of the Comment of the Comment of the Comment of the Comment of the Comment of the Comment of the Comment of the Comment of the Comment of the Comment of the Comment of the Comment of the Comment of the Comment of the Comment of the Comment of the Comment of the Comment of the Comment of the Comment of the Comment of the Comment of the Comment of the Comment of the Comm	12,701.17

20,031.99

Sworn to and subscribed before LUCILE HIXSON, CLERK
me this / t/, day of April, 1971.

D.C.

JOE N. HUNTER, JUDGE

DAVID TOM WALKER, JUDGE

# Circuit Court of Hamilton County

CHATTANOOGA, TENNESSEE 37402

LUCILE HIXSON, CLERK

REPORT OF LUCILE HIXSON, CIRCUUT COURT CLERK, FOR EXCESS FEES FOR THE PERIOD BEGINNING SEPTEMBER1, 1970 AND ENDING MARCH 31, 1971

BALANCE FORWARDED			\$21,649.64
RECEIPTS:			
OCTOBER, 1970 NOVEMBER, 1970	16,498.74 17,395.35 16,373.76 16,949.94 16,235.84 17,198.06 18,049.72	TOTAL	118,701.41
DISBURSEMENTS:			
SEPTEMBER, 1970 OCTOBER, 1970 NOVEMBER, 1970 DECEMBER, 1970 JANUARY, 1971 FFBRUARY, 1971 MARCH, 1971	34,588.12 16,020.19 14,077.16 14,709.18 15,545.27 12,677.97 12,701.17	TOTA L	120,319.06
EXCESS			
I, LUCILE HIXSON, Clerk of Circui		General Se	ssions Court

hereby certify that the foregoing is a true and correct copy of the receipts and disbursements of Circuit Court and Excess Fees from General Sessions Court for the period of September 1, 1970 to April 1, 1971.

Lucie Dispon Clerk, CIRCUIT COURT & GENRAL SESSIONS COURT

Sworn to and Subscribed before me this 1111 day of April, 1971.

# W. R. (BILL) NOBLES, TRUSTEE

HAMILTON COUNTY, TENNESSEE

ROOM 110 COURT HOUSE
CHATTANOOGA, TENNESSEE 37402

REPORT FOR MONTH OF March 196 71 Trustee's Office DEPARTMENT. OPENING BALANCE 77,933 39 21,584 53 TAX-LEVY 1% Commission 11,908 41 2% Commission DOD0DODO DODODO GENERAL RECEIPTS DETAIL ON BACK TOTAL - CREDITS 111,426 33 6,798 00 WARRANTS PAID — DETAIL ON BACK — 217 COMMISSION ON TAX COLLECTIONS 16 COMMISSION ON GENERAL RECEIPTS MISC. — DEBITS -TOTAL DEBITS NET CLOSING BALANCE 104,628 33 Trustee's Investment Fund 350,000 00 Interest on Trustee's Investment Fund 2,968 75 that the foregoing is a true report for the above stated Department for the Month of . 19**Ø**/_ W. R. Nobles, Trustee, Hamilton County, Tennessee

. . .

RECEIPTS DETAIL		
W. R. Nobles	1,575	00
Katherine Holland	. 870	00
Mary Eldridge	675	00
Dorothy Smith	575	
DISBURSEMENTS DETAIL Tot Murphy	575	00
Martha Donahue	575	00
Helen DeVore	525	
Elnora Anderson	425	00
Martha Gardenhire	400.	00
Sue Reed	200	00
Pam Robertson	400	00
Southeastern Salvage Co.	3	00
	6,798	00

The state of the state of the state of the state of the state of the state of the state of the state of the state of the state of the state of the state of the state of the state of the state of the state of the state of the state of the state of the state of the state of the state of the state of the state of the state of the state of the state of the state of the state of the state of the state of the state of the state of the state of the state of the state of the state of the state of the state of the state of the state of the state of the state of the state of the state of the state of the state of the state of the state of the state of the state of the state of the state of the state of the state of the state of the state of the state of the state of the state of the state of the state of the state of the state of the state of the state of the state of the state of the state of the state of the state of the state of the state of the state of the state of the state of the state of the state of the state of the state of the state of the state of the state of the state of the state of the state of the state of the state of the state of the state of the state of the state of the state of the state of the state of the state of the state of the state of the state of the state of the state of the state of the state of the state of the state of the state of the state of the state of the state of the state of the state of the state of the state of the state of the state of the state of the state of the state of the state of the state of the state of the state of the state of the state of the state of the state of the state of the state of the state of the state of the state of the state of the state of the state of the state of the state of the state of the state of the state of the state of the state of the state of the state of the state of the state of the state of the state of the state of the state of the state of the state of the state of the state of the state of the state of the state of the state of the s

•

6 4

# <u>APRIL</u> <u>TERM</u> <u>1971</u>

ON MOTION of Councilman Mayfield, seconded by Councilman Wilson, that the Reports of the various County Officials and County Institutions be accepted, treat same as read, approved, made a matter of record and filed.

ON MOTION of Councilman Mayfield, seconded by Judge Frost, the Meeting was adjourned.

CALL OF SPECIAL SESSION

OF

#### HAMILTON COUNTY COUNCIL

TO: Mr. Robert E. (Bob) Long

Mr. Jack D. Mayfield

Mr. Frank Newell

Mr. Luke Wilson

The Hamilton County Legislative Delegation has requested a meeting with the Hamilton County Council at 4:00 P. M. Sunday, April 25, 1971. As County Judge of Hamilton County, and being authorized by law, I do hereby call a Special Session of the Hamilton County Council to be held at the Assembly Room of said Council, at the Courthouse in Chattanooga, Tennessee, at 4:00 P. M. on April 25, 1971, to consider the following matters:

- 1. To meet with the Hamilton County Legislative Delegation to discuss the proposal to establish voting precincts in the Cities of Chattanooga and East Ridge, and to take necessary action thereon either as proposed by the Election Commission or otherwise.
- 2. Also, to discuss, if deemed necessary, any legislation pertaining to Hamilton County.

This the 23rd day of April, 1971.

/s/ Chester L. Frost COUNTY JUDGE

## APRIL TERM 1971

STATE OF TENNESSEE )

SUNDAY, APRIL 25, 1971

COUNTY OF HAMILTON )

BE IT REMEMBERED, That on this, the 25th day of April, 1971, a Session of the County Council of Hamilton County, Tennessee, was begun and held at the Court House in the City of Chattanooga, Tennessee, pursuant to the following Notice of Call:

NOTICE OF CALL

CALL OF SPECIAL SESSION

OF

HAMILTON COUNTY COUNCIL

TO: Mr. Robert E. (Bob) Long

Mr. Jack D. Mayfield

Mr. Frank Newell

Mr. Luke Wilson

The Hamilton County Legislative Delegation has requested a meeting with the Hamilton County Council at 4:00 P. M. Sunday, April 25, 1971. As County Judge of Hamilton County, and being authorized by law, I do hereby call a Special Session of the Hamilton County Council to be held at the Assembly Room of said Council, at the Courthouse in Chattanooga, Tennessee, at 4:00 P. M. on April 25, 1971, to consider the following matters:

- 1. To meet with the Hamilton County Legislative Delegation to discuss the proposal to establish voting precincts in the Cities of Chattanooga and East Ridge, and to take necessary action thereon either as proposed by the Election Commission or otherwise.
- 2. Also, to discuss, if deemed necessary, any legislation pertaining to Hamilton County.

This the 23rd day of April, 1971.

/s/ Chester L. Frost
COUNTY JUDGE

## CALL SESSION OF HAMILTON COUNTY COUNCIL

All members of the Hamilton County Council being present on this Special Call, April 25, 1971.

The invocation was given by County Judge Chester Frost.

A welcome and reading of the Call by Judge Chester Frost.

Sunday, April 25, 1971

All present

0

SPECIAL MEETING OF COUNTY COUNCIL AT THE REQUEST OF SENATOR DAN OEHMIG (ON BEHALF OF THE HAMILTON COUNTY LEGISLATIVE DELEGATION), TO CONSIDER THE PROPOSAL OF THE HAMILTON COUNTY ELECTION COMMISSION TO CHANGE PRECINCT LINES WITHIN THE CITY OF CHATTANOOGA AND REDUCE THE SAID PRECINCTS FROM 38 TO 31, ALSO TO INCREASE THE PRECINCTS FROM THREE TO FIVE IN THE CITY OF EAST RIDGE, AND TO CONSIDER OTHER MATTERS OF MUTUAL

INTEREST

Judge Frost announced he had received a telegram on April 23, 1971, wherein Senator Oehmig (on behalf of all members of the Hamilton County Legislative Delegation) asked that the Hamilton County Council meet on this day at 4:00 P.M. for the purpose of considering again the proposals from the Election Commission which were heard at the last

regular meeting on April 21, 1971, and also other matters of mutual concern and interest. Pursuant thereto proper notice was given to all members of the County Council of said special meeting.

Senator Oehmig thanked the Council for heeding the request and then called on Representative Bill Carter to present their request for action on the proposal to set the precinct lines as set on the map presented by Mr. John Curtis, Chairman of the Hamilton County Election Commission. After Representative Carter's presentation, and several questions from the Councilmen, as well as an in depth discussion by Mr. Curtis, those in opposition to the changes were heard.

Col. H. P. Dunlap, Mr. Floyd Delaney, Mr. George Hudson, Mr. Ted Franklin, Mrs. Raleigh Crumbliss, Mrs. Walter Stamper, and others spoke for a large group of residents of Missionary Ridge in opposition to the elimination of the 14th Ward. Then, Mr. Walt Tate, Mr. Earl Rogers, Mr. Williams, and Mr. Martin Ghiden, speaking in behalf of all the colored wards within the City voiced their opposition and insisted they should have had the privilege of working with, and having a voice in the judgments relating to the precinct lines, especially as they relate to their communities.

After much discussion Judge Frost asked if there were some way the matter could be compromised. Several suggestions were made but none seemed to be satisfactory. There-upon, Judge Frost called a ten minute recess and in the course of the recess an effort was made to work out some parts of the proposal that could be accepted.

Shortly after calling the meeting back to order, several members of the Legislative Delegation called for a decision. Thereupon, on Motion of Councilman Long, seconded by Councilman Wilson, and by a unanimous vote the Council rejected the proposals.

ON MOTION of Councilman Mayfield to adjourn the Special Call Session.

Judge Frost then presented the Hamilton County Council's Legislative proposals and explained the reason for the delay until this late date was due to the fact that several of the Acts related to the City of Chattanooga, and when Mayor Bender resigned because of ill health, it was necessary to wait until Mayor Walker was in office before he could present certain matters to him for his consideration. It was understood that certain Public Acts similar to those presented had already been introduced in the Legislature, and an offer was made to supply any information requested as it related to the Private Bills. All members had heretofore been presented with copies of the legislative acts and a cover letter explaining same. The Legislative Delegation agreed to give consideration as time would permit to the Acts presented.

hester Larvot

#### 

STATE OF TENNESSEE )

COUNTY OF HAMILTON )

WEDNESDAY, MAY 5, 1971

BE IT REMEMBERED, That on this the 5th day of May, 1971, a Regular Meeting of the County Council was begun and held at the Courthouse, in the City of Chattanooga, when the following proceedings were had, to-wit:-

Present and presiding, the Honorable Chester L. Frost, Chairman.

The County Court Clerk called the Roll of the County Council and the following, constituting a Quorum, answered to their names: Councilman Long, Councilman Mayfield, Councilman Newell, Councilman Wilson and Judge Frost. Total present-5. Absent-0.

The Invocation was given by Reverend Foy Bullock, Pastor of the Fate Bible Missionary Church, who was County Chaplain for the day.

ON MOTION of Councilman Mayfield, seconded by Councilman Wilson, to dispense with the reading of the Minutes of the previous meeting, treat same as read, approved, made a matter of record and filed. The foregoing Motion was unanimously Adopted by Acclamation. Total present-5. Absent-0.

ON MOTION of Councilman Newell, seconded by Councilman Wilson, that Mr. Dalton Roberts be employed as County Manager at the same salary as the former Manager (\$16,500 per year). The foregoing Motion was unanimously Adopted on a Roll Call vote, with the following members of the County Council being present and voting "Aye": Councilman Long, Councilman Mayfield, Councilman Newell, Councilman Wilson and Judge Frost. Total present-5. Absent-0.

ON MOTION of Councilman Wilson, seconded by Councilman Long, that Mr. Robert Franks, Sr. be employed as Superintendent of Maintenance for Hamilton County, at a salary of \$10,000 per year. The foregoing Motion was unanimously 'Adopted on a Rol'l Call vote, with the following members of the County Council being present and voting "Aye": Councilman Long, Councilman Mayfield, Councilman Newell, Councilman Wilson and Judge Frost. Total present-5. Absent-0.

ON MOTION of Councilman Wilson to continue for an indefinite time Resolution #170 (Mr. Allie O. McDaniel) to rezone a tract near Harrison Bay Road from agricultural district to industrial district for a sanitary landfill. Said Motion died for the lack of a second.

ON MOTION of Judge Frost to deny Resolution #170 (Mr. Allie O. McDaniel) to rezone a tract near Harrison Bay Road from agricultural to industrial district for a sanitary landfill. Said Motion died for the lack of a second.

ON MOTION of Councilman Wilson, seconded by Councilman Long, to continue for an indefinite period of time, any action on Resolution #170 (Mr. Allie O. McDaniel) to rezone

gradient de la Company

## 

a tract near Harrison Bay Road from agricultural to industrial district for a sanitary landfill, and that all parties concerned be notified 30 days prior to said Resolution coming before the Council again for action. The foregoing Motion was unanimously Adopted by Acclamation. Total present-5. Absent-0.

RESOLUTION-TITLE-REZONING FROM AGRICULTURAL DISTRICT TO RURAL RESIDENTIAL DISTRICT A TRACT OF LAND LOCATED ON THE NORTH SIDE OF BROWNTOWN ROAD WEST OF THE INTERSECTION OF OLD DAYTON PIKE AND BROWNTOWN ROAD. THIS TRACT BEGINS 486' WEST OF THE WEST LINE OF OLD DAYTON PIKE, FRONTS 40' ON NORTH LINE OF BROWNTOWN ROAD AND EXTENDS NW 159.5', THENCE NE 190', THENCE NW 985', THENCE NE 874', THENCE SE 570', THENCE SW 558', THENCE SE 592', THENCE SW 466', TO NORTH LINE OF BROWNTOWN ROAD, THE POINT OF BEGINNING.

BE IT RESOLVED, BY THE COUNTY COUNCIL OF HAMILTON COUNTY, TENNESSEE, IN SESSION ASSEMBLED:-

WHEREAS, Mr. George W. Williams petitioned The Chattanooga-Hamilton County
Regional Planning Commission to rezone a tract of land located on the North side of
Browntown Road West of the Intersection of Old Dayton Pike and Browntown Road, and said
Planning Commission after hearing recommended that said petition be approved; and

WHEREAS, Mr. Williams requested that the County Council consider said petition and notice has been published in a newspaper in general circulation in Hamilton County that the County Council would hold a public hearing on May 5, 1971, concerning the passage of this Resolution, as required by law, and such hearing having been held.

NOW, THEREFORE, BE IT RESOLVED, BY THE COUNTY COUNCIL OF HAMILTON COUNTY,
TENNESSEE, IN SESSION ASSEMBLED: That the Zoning Resolution of Hamilton County be amended to rezone from Agricultural District to Rural Residential District a tract of land located on the North side of Browntown Road West of the intersection of Old Dayton Pike and Browntown Road. This tract begins 486' West of the West line of Old Dayton Pike, fronts 40' on North line of Browntown Road and extends NW 159.5', thence NE 190', thence NW 985', thence NE 874', thence SE 570', thence SW 558', thence SE 592', thence SW 466' to North line of Browntown Road, the point of beginning.

BE IT FURTHER RESOLVED, that this Resolution take effect from and after its passage, the public welfare requiring it.

/s/ Luke Wilson
MEMBER OF THE COUNTY COUNCIL

ON MOTION of Councilman Wilson, seconded by Councilman Mayfield, the foregoing Resolution was unanimously Adopted by Acclamation. Total present-5. Absent-0.

RESOLUTION-TITLE-REZONING FROM AGRICULTURAL TO RURAL RESIDENTIAL DISTRICT A TRACT OF LAND LOCATED ON THE NORTH SIDE OF FULLER ROAD SOME 2380' EAST OF EAST BRAINERD ROAD. THIS TRACT BEGINS SOME 2380' SE OF EAST LINE OF EAST BRAINERD ROAD, FRONTS 1226.52' ON NORTH LINE OF FULLER ROAD, AND EXTENDS WESTWARDLY 52.61', THENCE NE 250.29', THENCE NW 119.79', THENCE SW 678.45' THENCE NE 300', THENCE SW 200' TO FULLER ROAD, THE POINT OF BEGINNING

BE IT RESOLVED, BY THE COUNTY COUNCIL OF HAMILTON COUNTY, TENNESSEE, IN SESSION ASSEMBLED:-

## $\underline{M} \underline{A} \underline{Y} \underline{I} \underline{E} \underline{R} \underline{M} \underline{1} \underline{9} \underline{7} \underline{1}$

WHEREAS, Messrs. Jack D. Mayfield and Bernard H. Brown petitioned The

Chattanooga-Hamilton County Regional Planning Commission to rezone a tract of land

located on the North side of Fuller Road and east of East Brainerd Road, and said Planning

Commission after hearing recommended that said petition be approved; and

WHEREAS, Messrs. Mayfield and Brown requested that the County Council consider said petition and notice has been published in a newspaper in general circulation in Hamilton County that the County Council would hold a public hearing on May 5, 1971 concerning the passage of this Resolution, as required by law, and such hearing having been held.

NOW, THEREFORE, BE IT RESOLVED, BY THE COUNTY COUNCIL OF HAMILTON COUNTY,
TENNESSEE, IN SESSION ASSEMBLED: That the Zoning Resolution of Hamilton County be amended to rezone from Agricultural to Rural Residential District a tract of land located on
the North side of Fuller Road some 2380' East of East Brainerd Road. This tract begins
some 2380' SE of East line of East Brainerd Road, fronts 1226.52' on North line of Fuller
Road, and extends Westwardly 52.61', thence NE 250.29', thence NW 1119.79', thence SW
678.45, thence NE 300', thence SW 200' to Fuller Road, the point of beginning.

BE IT FURTHER RESOLVED, That this Resolution take effect from and after its passage, the public welfare requiring it.

/s/ Luke Wilson
MEMBER OF THE COUNTY COUNCIL

ON MOTION of Councilman Wilson, seconded by Councilman Newell, the foregoing Resolution was Adopted by Acclamation. Councilman Mayfield excused himself, and did not vote. Total present-5. Absent-0.

RESOLUTION-TITLE-REZONING FROM AGRICULTURAL DISTRICT TO WHOLESALE AND LIGHT INDUSTRIAL DISTRICT A TRACT OF LAND LOCATED SOME 1265' EAST OF GARFIELD ROAD ON SOUTH LINE OF HUNTER ROAD. THIS TRACT BEGINS SOME 1265' EAST OF THE EAST LINE OF GARFIELD RD., FRONTS 50' ON THE SOUTH LINE OF HUNTER ROAD, AND EXTENDS SW 192.8', THENCE SE 70', THENCE SW 250', THENCE NW 81', THENCE NORTHWARDLY 180', THENCE EASTWARDLY 65', THENCE NE 200' TO HUNTER ROAD, BEING A PART OF LOT 5 IN SUBDIVISION OF R. D. CAMPBELL PROPERTY.

BE IT RESOLVED, BY THE COUNTY COUNCIL OF HAMILTON COUNTY, TENNESSEE, IN SESSION ASSEMBLED:-

WHEREAS, Mr. Jack Louis Phillips petitioned The Chattanooga-Hamilton County
Regional Planning Commission to rezone a tract of land East of Garfield Road on South
line of Hunter Road, and said Planning Commission after hearing recommended that said petition be approved; and

WHEREAS, Mr. Phillips requested that the County Council consider said petition and notice has been published in a newspaper in general circulation in Hamilton County that the County Council would hold a public hearing on May 5, 1971, concerning the passage of this Resolution, as required by law, and such hearing having been held.

NOW, THEREFORE, BE IT RESOLVED, BY THE COUNTY COUNCIL OF HAMILTON COUNTY,
TENNESSEE, IN SESSION ASSEMBLED: That the Zoning Resolution of Hamilton County be amended

### $\underline{M} \underline{A} \underline{Y} \underline{T} \underline{E} \underline{R} \underline{M} \underline{1} \underline{9} \underline{7} \underline{1}$

to rezone from Agricultural District to Wholesale and Light Industrial District a tract of land located some 1265' East of Garfield Road on South line of Hunter Road. This tract begins some 1265' East of the East line of Garfield Rd., fronts 50' on the South line of Hunter Rd., and extends SW 192.8', thence SE 70', thence SW 250', thence NW 81', thence Northwardly 180', thence Eastwardly 65', thence NE 200', to Hunter Road, being a part of Lot 5 in Subdivision of R. D. Campbell Property.

BE IT FURTHER RESOLVED, that this Resolution take effect from and after its passage, the public welfare requiring it.

/s/ Bob Long
MEMBER OF THE COUNTY COUNCIL

ON MOTION of Councilman Long, seconded by Councilman Mayfield, the foregoing Resolution was unanimously Adopted by Acclamation. Total present-5. Absent-0.

RESOLUTION-TITLE-TO DECLARE MEADOWOOD DRIVE
A DISTRICT ROAD.

BE IT RESOLVED, BY THE COUNTY COUNCIL OF HAMILTON COUNTY, TENNESSEE, IN SESSION ASSEMBLED:-

THAT, Meadowood Drive extending from Middle Valley Road in a northwest direction 0.35 of a mile to a turn-around, be declared a district road 2nd Class.

The above named road is in the 3rd Civil District, in Meadowood Subdivision, has a 50' R/W, a 4" stone base, a 2" plant mix pavement with asphalt curbs and was built by Thomas Brothers Construction Company for the developer: Mr. John Sutton.

BE IT FURTHER RESOLVED, That this Resolution take effect from and after its passage, the public welfare requiring it.

/s/ Jack D. Mayfield

MEMBER OF THE COUNTY COUNCIL

ON MOTION of Councilman Mayfield, seconded by Councilman Wilson, the foregoing Resolution was unanimously Adopted by Acclamation. Total present-5. Absent-0.

RESOLUTION-TITLE-TO DECLARE MOORE LANE A DISTRICT ROAD.

BE IT RESOLVED, BY THE COUNTY COUNCIL OF HAMILTON COUNTY, TENNESSEE, IN SESSION ASSEMBLED:-

THAT, Moore Lane Leading from Mount Annie Church Road in a southerly direction 0.20 of a mile to a dead end, be declared a district road 5th Class.

The above named road is in the 3rd Civil District east of Bakewell, on Soddy Island #5 Quadrangle, has a 50' R/W and is an old chert road.

BE IT FURTHER RESOLVED, That this Resolution take effect from and after its passage, the public welfare requiring it.

/s/ Luke Wilson

MEMBER OF THE COUNTY COUNCIL

ON MOTION of Councilman Wilson, seconded by Councilman Mayfield, the foregoing Resolution was unanimously Adopted by Acclamation. Total present-5. Absent-0.

## 

RESOLUTION-TITLE-TO AMEND THE 89.10 FUND BUDGET AS

INCREASE ESEA TITLE I
INCREASE ESEA TITLE II

\$433,011.00 40,201.94 \$473,212.94

BE IT RESOLVED, BY THE COUNTY COUNCIL OF HAMILTON COUNTY, TENNESSEE, IN SESSION ASSEMBLED:-

WHEREAS, Federal Funds have been or will be received in the amount of \$473,212.94.

NOW, THEREFORE, BE IT RESOLVED, BY THE COUNTY COUNCIL OF HAMILTON COUNTY,
TENNESSEE, IN SESSION ASSEMBLED: That the 89.10 Fund Budget be amended by adding, ESEA
Title I \$433,011.00 and by adding ESEA Title II \$40,201.94.

BE IT FURTHER RESOLVED, that this Resolution take effect from and after its passage, the public welfare requiring it.

/s/ Bob Long `MEMBER OF THE COUNTY COUNCIL

ON MOTION of Councilman Long, seconded by Councilman Mayfield, the foregoing Resolution was unanimously Adopted on a Roll Call vote, with the following members of the County Council being present and voting "Aye": Councilman Long, Councilman Mayfield, Councilman Newell, Councilman Wilson and Judge Frost. Total present-5. Absent-0.

RESOLUTION-TITLE-TO AMEND THE SCHOOL FUND BUDGET AS FOLLOWS:

INCREASE HEAD START
INCREASE Y.O.P.

\$186,476.00 4,832.00 \$191,308.00

BE IT RESOLVED, BY THE COUNTY COUNCIL OF HAMILTON COUNTY, TENNESSEE, IN SESSION ASSEMBLED:-

WHEREAS, Federal Funds have been or will be received in the amount of \$191,308.00.

NOW, THEREFORE, BE IT RESOLVED, BY THE COUNTY COUNCIL OF HAMILTON COUNTY, TENNESSEE, IN SESSION ASSEMBLED: That the School Fund Budget be amended by adding, Head Start \$186,476.00 and by adding Y.O.P. \$4,832.00.

BE IT FURTHER RESOLVED, that this Resolution take effect from and after its passage, the public welfare requiring it.

/s/ Jack D. Mayfield
MEMBER OF THE COUNTY COUNCIL

ON MOTION of Councilman Mayfield, seconded by Councilman Wilson, the foregoing Resolution was unanimously Adopted on a Roll Call vote, with the following members of the Council being present and voting "Aye": Councilman Long, Councilman Mayfield, Councilman Newell, Councilman Wilson and Judge Frost. Total present-5. Absent-0.

## <u>MAY TERM 1971</u>

RESOLUTION-TITLE-TO AMEND COUNTY GENERAL FUND BUDGET BY ADDING THE FOLLOWING:

MISCELLANEOUS APPROPRIATIONS IN THE AMOUNT OF \$705.84

UNCLAIMED FUNDS OF ELIZABETH CORRY ZINDERSTEIN

UNCLAIMED FUNDS OF MARGARET CORRY FARRON 352.92 '

BE IT RESOLVED, BY THE COUNTY COUNCIL OF HAMILTON COUNTY, TENNESSEE, IN SESSION ASSEMBLED:-

WHEREAS, Funds for Elizabeth Corry Zinderstein and Margaret Corry Farron were received from Chancery Court in Case No. 38463, Webb vs. Moore June 11, 1968; and

WHEREAS, it has been determined that Elizabeth Corry Zinderstein is due payment in the amount of \$352.92 and W. Corry Smith is due payment for Margaret Corry Farron in the amount of \$352.92.

NOW, THEREFORE, BE IT RESOLVED, BY THE COUNTY COUNCIL OF HAMILTON COUNTY, TENNESSEE, IN SESSION ASSEMBLED: That the County General Fund Budget is amended by adding the following: Miscellaneous Appropriations in the amount of \$705.84.

BE IT FURTHER RESOLVED, that this Resolution take effect from and after its passage, the public welfare requiring it.

Programme and the first of the second programme and the second second second second second second second second second second second second second second second second second second second second second second second second second second second second second second second second second second second second second second second second second second second second second second second second second second second second second second second second second second second second second second second second second second second second second second second second second second second second second second second second second second second second second second second second second second second second second second second second second second second second second second second second second second second second second second second second second second second second second second second second second second second second second second second second second second second second second second second second second second second second second second second second second second second second second second second second second second second second second second second second second second second second second second second second second second second second second second second second second second second second second second second second second second second second second second second second second second second second second second second second second second second second second second second second second second second second second second second second second second second second second second second second second second second second second second second second second second second second second second second second second second second second second second second second second second second second second second second second second second second second second second second second second second second second second second second second second second second second second second second second second second second second se

/s/ Luke Wilson
MEMBER OF THE COUNTY COUNCIL

ON MOTION of Councilman Wilson, seconded by Councilman Mayfield, the foregoing Resolution was unanimously Adopted on a Roll Call vote, with the following mebers of the County Council being present and voting "Aye": Councilman Long, Councilman Mayfield, Councilman Newell, Councilman Wilson and Judge Frost. Total present-5. Absent-0.

RESOLUTION-TITLE-TO AMEND THE COUNTY GENERAL FUND BUDGET BY ADDING THE FOLLOWING: MISCELLANEOUS APPROPRIATIONS IN THE AMOUNT OF \$1,188.50, UNCLAIMED FUNDS OF GEORGE M. DYAR.

BE IT RESOLVED, BY THE COUNTY COUNCIL OF HAMILTON COUNTY, TENNESSEE, IN SESSION ASSEMBLED: -

WHEREAS, Funds for George M. Dyar, from the Estate of Margaret F. Bonner were received from Chancery Court, February 16, 1971 in the amount of \$1,188.50; and

WHEREAS, Mr. Dyar has now requested payment of the above mentioned funds.

NOW, THEREFORE, BE IT RESOLVED, BY THE COUNTY COUNCIL OF HAMILTON COUNTY, TENNESSEE, IN SESSION ASSEMBLED: That the County General Fund Budget is amended by adding the following: Miscellaneous Appropriations in the amount of \$1,188.50.

BE IT FURTHER RESOLVED, that this Resolution take effect from and after its passage, the public welfare requiring it.

/s/ Luke Wilson
MEMBER OF THE COUNTY COUNCIL

ON NOTION of Councilman Wilson, seconded by Councilman Mayfield, the foregoing Resolution was unanimously Adopted on a Roll Call call, with the following members of the County Council being present and voting "Aye": Councilman Long, Councilman Mayfield,

Councilman Newell, Councilman Wilson and Judge Frost. Total present-5. Absent-0.

RESOLUTION-TITLE-AUTHORIZE TRANSFER OF UNENCUMBERED BALANCES.

BE IT RESOLVED, BY THE COUNTY COUNCIL OF HAMILTON COUNTY, TENNESSEE, IN SESSION ASSEMBLED:-

THAT, The Director of Accounts and Budgets is hereby authorized to transfer the unencumbered balance of any sub-accounts of a fund to any sub-account of said fund where necessary to meet expenditures effective at the close of the Fiscal Year, to be done when and as soon as the information is available.

BE IT FURTHER RESOLVED, that this Resolution take effect from and after its passage, the public welfare requiring it.

/s/ Jack D. Mayfield,
MEMBER OF THE COUNTY COUNCIL

ON MOTION of Councilman Mayfield, seconded by Councilman Wilson, the foregoing Resolution was unanimously Adopted on a Roll Call vote, with the following members of the County Council being present: Councilman Long, Councilman Mayfield, Councilman Newell, Councilman Wilson and Judge Frost. Total present-5. Absent-0.

RESOLUTION-TITLE-ACCEPTING BID OF JAMES E. COX COMPANY, INC. FOR ONE AUTOMATED 45 LB. WASHER AND ONE 50 LB. GAS HEATED DRYER FOR THE SILVERDALE WORKHOUSE IN THE AMOUNT OF \$2597.00.

BE IT RESOLVED, BY THE COUNTY COUNCIL OF HAMILTON COUNTY, TENNESSEE, IN SESSION ASSEMBLED:-

WHEREAS, in response to public advertisement bids were received for the purchase of one washer and one dryer and,

WHEREAS, the bid of James E. Cox Company, Inc. was considered the lowest and best bid received.

NOW THEREFORE BE IT RESOLVED BY THE COUNTY COUNCIL OF HAMILTON COUNTY,

TENNESSEE IN SESSION ASSEMBLED: That the Purchasing Agent is hereby authorized to accept
the bid of James E. Cox Company, Inc. for one washer and one dryer in the amount of
\$2597.00.

Same to be paid out of the County General Fund.

BE IT FURTHER RESOLVED: That this resolution take effect from and after its passage, the public welfare requiring it.

/s/ Bob Long
MEMBER OF THE COUNTY COUNCIL

ON MOTION of Councilman Long, seconded by Councilman Mayfield, the foregoing Resolution was unanimously Adopted on a Roll Call vote, with the following members of the County Council being present and voting "Aye": Councilman Long, Councilman Mayfield, Councilman Newell, Councilman Wilson and Judge Frost. Total present-5. Absent-0.

## $\underline{M} \underline{A} \underline{Y} \underline{T} \underline{E} \underline{R} \underline{M} \underline{1} \underline{9} \underline{7} \underline{1}$

RESOLUTION-TITLE-ACCEPTING BID OF POWER EQUIPMENT COMPANY FOR ONE WARNER & SWASY MODEL 300 HYDRO-SCOPIC GRADALL WITH REMOTE CONTROL FOR THE HAMILTON COUNTY HIGHWAY DEPARTMENT IN THE AMOUNT OF \$44,116.00.

BE IT RESOLVED, BY THE COUNTY COUNCIL OF HAMILTON COUNTY, TENNESSEE, IN SESSION ASSEMBLED:-

WHEREAS, in response to public advertisement bids were received for the purchase of one Gradall and,

WHEREAS, the bid of Power Equipment Company was considered the lowest and best bid received.

NOW, THEREFORE, BE IT RESOLVED BY THE COUNTY COUNCIL OF HAMILTON COUNTY,

TENNESSEE IN SESSION ASSEMBLED: That the Purchasing Agent is hereby authorized to accept

the bid of Power Equipment Company for one Gradall in the amount of \$44,116.00.

Same to be paid out of the County General Fund.

BE IT FURTHER RESOLVED: That this resolution take effect from and after its passage, the public welfare requiring it.

MEMBER OF THE COUNTY COUNCIL

ON MOTION of Councilman Long, seconded by Councilman Mayfield, the foregoing Resolution was unanimously Adopted on a Roll Call vote, with the following members of the County Council being present and voting "Aye": Councilman Long, Councilman Mayfield, Councilman Newell, Councilman Wilson and Judge Frost. Total present-5. Absent-0.

### LEASING OF CONCESSION STAND AT HAMILTON COUNTY PARK

Judge Frost announced that pursuant to the direction of the County Council he had run an ad in the local newspapers on April 22, 1971, for those interested in operating the concessions stand at the Hamilton County Park to submit their bids and proposals. On May 4, 1971, bids were opened and four bids were received, to-wit: (1) Mr. R. Bob Ricketts submitted a bid wherein he proposed to pay \$410.00 a month; (2) Mr. Marvin E. Mahaffey submitted a bid wherein he proposed to pay \$427.00 per month; (3) Mr. James N. Johnson proposed to pay \$400.00 per month; and (4) Mrs. Norman Thompson proposed to pay \$200.00 per month.

After some discussion Councilman Mayfield moved that the proposal and bid of Mr. Marvin E. Mahaffey, who had made the highest bid, be accepted subject to him signing the usual contract wherein the County Council reserves certain authority and control over said concession stand, said contract being the same that has been used for several years. The Motion was seconded by Judge Frost, and on a roll call vote carried unanimously.

ON MOTION of Councilman Mayfield, seconded by Judge Frost, the foregoing Motion was unanimously Adopted on a Roll Call vote, with the following members of the County Council being present and voting "Aye": Councilman Long, Councilman Mayfield, Councilman Newell, Councilman Wilson and Judge Frost. Total present-5. Absent-0.

#### $\underline{M} \underline{A} \underline{Y} \underline{T} \underline{E} \underline{R} \underline{M} \underline{1} \underline{9} \underline{7} \underline{1}$

ON MOTION of Judge Frost, seconded by Councilman Long, to set aside the Motion previously Adopted to accept bid of B. F. Jones Floor Covering Company, who was the low bidder for carpeting for certain court rooms in the Court House, since the sample of carpeting submitted by B. F. Jones failed to meet specifications, and to re-advertise for bids. The foregoing Motion was unanimously Adopted by Acclamation. Total present-5. Absent-0.

RESOLUTION-TITLE-TO CHANGE THE EXISTING BOUNDARIES OF THE FOURTEENTH WARD WITHIN THE CITY OF CHATTANOOGA: TO AUTHORIZE THE HAMILTON COUNTY ELECTION COMMISSION TO MAKE SAID CHANGES UPON THE OFFICIAL MAP HERETOFORE ADOPTED AND TO DESIGNATE THE SAID BOUNDARY CHANGES BY MAP AND TO RECORD SAID MAP WITH THE COUNTY COURT CLERK.

WHEREAS, the Hamilton County Election Commission, in order to more equalize the voting wards and precincts within the City of Chattanooga, has recommended that the fourteenth ward be modified and changed; and

WHEREAS, the new boundaries for the fourteenth ward for the City of Chattanooga has been set forth on the map which is attached hereto and has been drawn in accordance with the recommendations of the Hamilton County Election Commission.

NOW, THEREFORE, BE IT RESOLVED BY THE COUNTY COUNCIL OF HAMILTON COUNTY,

TENNESSEE, IN SESSION ASSEMBLED: That the fourteenth ward within the City of Chattanooga
be and hereby is changed to coform with the map attached hereto; and

BE IT FURTHER RESOLVED that the Hamilton County Election Commission is hereby authorized to change the official map of the voting precincts and wards, as provided by Resolution on May 6, 1970, to show the new boundaries of the fourteenth ward within the City of Chattanooga; and

BE IT FURTHER RESOLVED that the official map of the changes for the fourteenth ward within the City of Chattanooga be recorded with the County Court Clerk pursuant to T.C.A. 2-701 and after the County Court Clerk has certified thereon that it is the official map for the changes within the City of Chattanooga, the said Clerk shall thereupon have the care, custody and control of said map subject to inspection by the general public during regular office hours;

BE IT FURTHER RESOLVED that the County Court Clerk note in the official minutes of this Court, the recording of the said map for the City of Chattanooga;

BE IT FURTHER RESOLVED that this Resolution take effect from and after its passage, the general welfare requiring it. (FOR MAP SEE PAGE 217)

/s/ Chester L. Frost
MEMBER OF THE COUNTY COUNCIL

RESOLUTION_TITLE-TO CHANGE THE EXISTING BOUNDARIES OF THE VOTING PRECINCTS WITHIN THE CITY OF EAST RIDGE AND TO INCREASE THE NUMBER OF VOTING PRECINCTS FROM THREE (3) TO FIVE (5); TO AUTHORIZE THE HAMILTON COUNTY ELECTION COMMISSION TO MAKE SAID CHANGES UPON THE OFFICIAL MAP HERETOFORE ADOPTED AND TO DESIGNATE THE SAID BOUNDARY CHANGES BY MAP AND TO RECORD SAID MAP WITH THE COUNTY COURT CLERK.

WHEREAS, the Hamilton County Election Commission, in order to more equalize

the voting precincts within the County, has recommended that the precincts within the .

City of East Ridge be changed and that the number of precincts be increased from three

(3) to five (5) in number; and

WHEREAS the boundaries for the new precincts for the City of East Ridge have been set forth on a map which is attached hereto and has been drawn in accordance with the recommendations of the Hamilton County Election Commission.

NOW, THEREFORE, BE IT RESOLVED BY THE COUNTY COUNCIL OF HAMILTON COUNTY,

TENNESSEE, IN SESSION ASSEMBLED; That the voting precincts within the City of East Ridge

be and hereby are changed to conform with the map attached hereto so that the voting

precincts shall be changed from three (3) to five (5) in number; and

BE IT FURTHER RESOLVED that the Hamilton County Election Commission is hereby authorized to change the official map of the precinct boundaries, as provided by Resolution on May 6, 1970, to show the new precincts within the City of East Ridge; and

BE IT FURTHER RESOLVED that the official map of the changes for the City of East Ridge be recorded with the County Court Clerk pursuant to T.C.A. 2-701 and after the County Court Clerk has certified thereon that it is the official map for the City of East Ridge, the said Clerk shall thereupon have the care, custody and control of said map subject to inspection by the general public during regular office hours;

BE IT FURTHER RESOLVED that the County Court Clerk note in the official minutes of this Court, the recording of the said map for the City of East Ridge;

BE IT FURTHER RESOLVED that this Resolution take effect from and after its passage, the general welfare requiring it. (FOR MAP SEE PAGE 218)

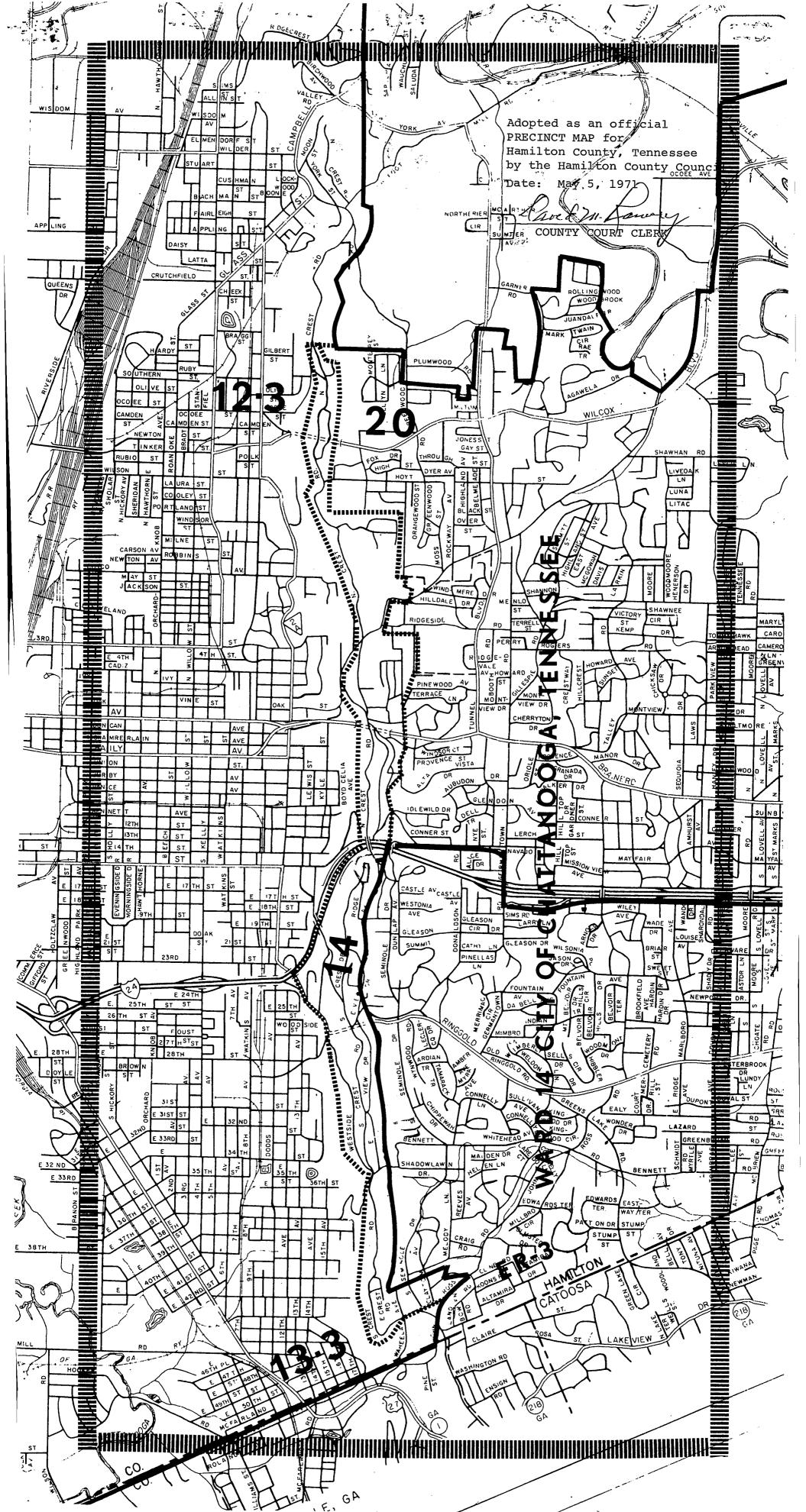
/s/ Chester L. Frost
MEMBER OF THE COUNTY COUNCIL

ON MOTION of Judge Frost, seconded by Councilman Mayfield, the two (2) foregoing Resolutions were unanimously Adopted on a Roll Call vote, with the following members of the County Council being present and voting "Aye": Councilman Long, Councilman Mayfield, Councilman Newell, Councilman Wilson and Judge Frost. Total present-5.

Absent-0.

ON MOTION of Councilman Mayfield, seconded by Judge Frost, the Meeting was adjourned.

CHAIRMAN



MAP OF BOUNDARIES OF FOURTEENTH WARD, CITY OF CHATTANOOGA

a war

BOUNDARIES OF VOTING PRECINCTS,

CITY OF EAST RIDGE

#### 

STATE OF TENNESSEE )

WEDNESDAY, MAY 19, 1971

COUNTY OF HAMILTON )

BE IT REMEMBERED, That on this the 19th day of May, 1971, a Regular Meeting of the County Council was begun and held at the Courthouse, in the City of Chattanooga, when the following proceedings were had, to-wit:-

Present and presiding, the Honorable Chester L. Frost, Chairman.

The County Court Clerk called the Roll of the County Council, and the following, constituting a Quorum, answered to their names: Councilman Long, Councilman Mayfield, Councilman Newell, Councilman Wilson and Judge Frost. Total present-5. Absent-0.

The Invocation was given by Reverend Charles K.Ward, Pastor of the Fairview and Middle Valley United Methodist Churches, who was County Chaplain for the day.

ON MOTION of Councilman Mayfield, seconded by Judge Frost, to dispense with the reading of the Minutes of the previous meeting, treat same as read, approved, made a matter of record and filed. The foregoing Motion was unanimously Adopted by Acclamation. Total present-5. Absent-0.

ON MOTION of Councilman Mayfield to Adopt Resolution to Rezone (No. 137-C. K. McNabb). The foregoing Motion died for the lack of a second.

ON MOTION of Councilman Long, seconded by Councilman Wilson, to delay any action on Resolution to Rezone (No. 137-C. K. McNabb) for another thirty (30) days. The foregoing Motion was unanimously Adopted by Acclamation. Total present-5. Absent-0.

ON MOTION of Councilman Mayfield, seconded by Councilman Wilson, to confirm the Appointment of Mrs. Bradley C. Currey as a member of the Juvenile Court Commission of Hamilton County, Tennessee for another term. The foregoing Motion was unanimously Adopted by Acclamation. Total present-5. Absent-0.

RESOLUTION-TITLE-TO AMEND COUNTY GENERAL FUND BY ADDING THE FOLLOWING: MISCELLANEOUS APPROPRIATIONS IN THE AMOUNT OF \$705.30 REPRESENTING LEGACY FOR CHARLES I. WILLIAMS.

BE IT RESOLVED, BY THE COUNTY COUNCIL OF HAMILTON COUNTY, TENNESSEE, IN SESSION ASSEMBLED:-

WHEREAS, Funds were turned over to the County Trustee in the amount of \$705.30, a legacy for Charles I. Williams on December 22, 1969.

WHEREAS, these funds have now been requested by Mr. E. K. Meacham in Mr. Williams behalf.

NOW, THEREFORE, BE IT RESOLVED, BY THE COUNTY COUNCIL OF HAMILTON COUNTY,
TENNESSEE, IN SESSION ASSEMBLED: That the County General Fund is amended by adding the
following: Miscellaneous Appropriations in the amount of \$705.30 payable to Mr. Charles
I. Williams.

## 

BE IT FURTHER RESOLVED, that this Resolution take effect from and after its passage, the public welfare requiring it.

/s/ Chester L. Frost
MEMBER OF THE COUNTY COUNCIL

ON MOTION of Judge Frost, seconded by Councilman Wilson, the foregoing Resolution was unanimously Adopted on a Roll Call vote, with the following members of the County Council being present and voting "Aye": Councilman Long, Councilman Mayfield, Councilman Newell, Councilman Wilson and Judge Frost. Total present-5. Absent-0.

RESOLUTION-TITLE-TO DECLARE FRANKS ROAD AND ELMAR DRIVE DISTRICT ROADS.

BE IT RESOLVED, BY THE COUNTY COUNCIL OF HAMILTON COUNTY, TENNESSEE, IN SESSION ASSEMBLED:-

THAT, <u>Franks Road</u> leading from Igou Gap Road (near Skyline Drive) in a westerly direction 0.38 of a mile to Elmar Drive; and that <u>Elmar Drive</u> leading from Bacon Lane in a northerly direction 0.16 of a mile to Jesse Conner Road, be declared district roads 2nd Class.

The above named roads are in the 2nd Civil District, have a stone base, plant mix pavement and were built by the Tennessee State Highway Department in conjunction with the building of Interstate Highway #75.

BE IT FURTHER RESOLVED, That this Resolution take effect from and after its passage, the public welfare requiring it.

/s/ Luke Wilson
MEMBER OF THE COUNTY COUNCIL

ON MOTION of Councilman Wilson, seconded by Councilman Mayfield, the foregoing Resolution was unanimously Adopted by Acclamation. Total present-5. Absent-0.

RESOLUTION-TITLE-TO DECLARE CHERWOOD LANE A DISTRICT ROAD.

BE IT RESOLVED, BY THE COUNTY COUNCIL OF HAMILTON COUNTY, TENNESSEE, IN SESSION ASSEMBLED:-

THAT, Cherwood Lane extending from Lightfoot Mill Road in a westerly direction 0.14 of a mile to a turn-around be declared a district road 2nd class.

'The above named road is in the 2nd Civil District in Davidson's Addition to Cherokee Woods, has a 50' R/W, a 4" stone base, a 2" plant mix pavement with asphalt curbs, and was built by Gamble Brothers for the developer: Mr. Harold Davidson.

BE IT FURTHER RESOLVED, That this Resolution take effect from and after its passage, the public welfare requiring it.

/s/ Bob Long THE COUNTY COUNCIL

ON MOTION of Councilman Long, seconded by Councilman Mayfield, the foregoing Resolution was unanimously Adopted by Acclamation. Total present-5. Absent-0.

# REPORT OF DAVID M. RAMSEY, COUNTY COURT CLERK

## FOR THE MONTH OF APRIL, 1971

## FEES, COMMISSIONS AND DISBURSEMENTS

David M. Ramsey		\$ 1,375.00
Estil Varner		735.00
Joseph Tocco		740.00
Mary Ella Foster		575.00
Donald Hixson		640.00
Everett Schaerer		640.00
Edna Wiseman		550.00
Theresa Stanley		550.00
Minnie H. Wade		525.00
Kittie B. Wallace	her	525.00
Carolyn Williams		550.00
Ruth E. Schmid		525.00
Barbara Adams		525.00
Exie Osborne		525.00
		525.00
Ray Fisher Walter Newman		525,00
T. Gordon Baker		640.00
		525.00
Carolyn Baggett Dorothy Bowling		525.00
Lilyan Lucas		550.00
Betty Sutherland		525.00
Gwendolyn Fletcher		475.00
Frances Marlowe		550.00
	TOTAL REGULARS	\$ 13,820.00
OTHER DISBURSEMENTS:		
Extra Auto Auto Expense Travel Expense Excess Fees Postage Printed Checks	300.00 48.75 37,697.87 18.00	41,925.25
	1011111 0111-11	
TOT	AL DISBURSEMENTS	\$ 55,745.25
EREC FOR ARRIT 1971-		51,664.73
FEES FOR APRIL, 1971-		
FEES FOR APRIL, 1971- PREVIOUSLY REPORTED F	EESTOTAL	37,697.87
PREVIOUSLY REPORTED F	EES	37,697.87
PREVIOUSLY REPORTED F	TOTAL S DISBURSEMENTS	37,697.87 \$ 89,362.60

This is to certify that this is a true and correct report of the receipts and disbursements for this period.

• • •

DAVID M. RAMSEY- COUNTY COURT CLERK

Balance on hand April Fees collected for April State fees Total collected... 11,561.75 39.760.62 TOTAL RECEIPTS Disbursements: Salaries:
R. H. Thurman
Betty Thigpen
Sarah DeFriese
Evelyn Stoner \$ 840.00 700.00 650.00 600.00 Betty Friederichsen" Carm Pegram Gail Stiles Janet Conyers Dorothy Brammer 405.00 1375.00 Total Salaries 5965.00 W.R. Nobles, Tr. 28198.87 Postmaster 5.48 TOTAL DISBURSEMENTS 34,169.35 Balance April 30, 1971 \$ 5,591.27

I certify that the foregoing is a true report for the month of April 1971.

Sworn to and subscribed before me this 5th day of May 1971.

W/Commission Expires Dec. 11, 1974

TON CO.

## OFFICE OF CRIMINAL COURT CLERK HAMILTON COUNTY CLYDE M. SANDERS, CLERK May 5, 1971

HONORABLE CHESTER L. FROST, COUNTY JUDGE, HAMILTON COUNTY, TENNESSEE TO:

1

大物が

pouratio e fontage to t

And the state of the state of the state of the state of the state of the state of the state of the state of the state of the state of the state of the state of the state of the state of the state of the state of the state of the state of the state of the state of the state of the state of the state of the state of the state of the state of the state of the state of the state of the state of the state of the state of the state of the state of the state of the state of the state of the state of the state of the state of the state of the state of the state of the state of the state of the state of the state of the state of the state of the state of the state of the state of the state of the state of the state of the state of the state of the state of the state of the state of the state of the state of the state of the state of the state of the state of the state of the state of the state of the state of the state of the state of the state of the state of the state of the state of the state of the state of the state of the state of the state of the state of the state of the state of the state of the state of the state of the state of the state of the state of the state of the state of the state of the state of the state of the state of the state of the state of the state of the state of the state of the state of the state of the state of the state of the state of the state of the state of the state of the state of the state of the state of the state of the state of the state of the state of the state of the state of the state of the state of the state of the state of the state of the state of the state of the state of the state of the state of the state of the state of the state of the state of the state of the state of the state of the state of the state of the state of the state of the state of the state of the state of the state of the state of the state of the state of the state of the state of the state of the state of the state of the state of the state of the state of the state of the state of the state of t

: · ·

4.610

•

٠.

A STATE OF THE STATE OF THE STATE OF THE STATE OF THE STATE OF THE STATE OF THE STATE OF THE STATE OF THE STATE OF THE STATE OF THE STATE OF THE STATE OF THE STATE OF THE STATE OF THE STATE OF THE STATE OF THE STATE OF THE STATE OF THE STATE OF THE STATE OF THE STATE OF THE STATE OF THE STATE OF THE STATE OF THE STATE OF THE STATE OF THE STATE OF THE STATE OF THE STATE OF THE STATE OF THE STATE OF THE STATE OF THE STATE OF THE STATE OF THE STATE OF THE STATE OF THE STATE OF THE STATE OF THE STATE OF THE STATE OF THE STATE OF THE STATE OF THE STATE OF THE STATE OF THE STATE OF THE STATE OF THE STATE OF THE STATE OF THE STATE OF THE STATE OF THE STATE OF THE STATE OF THE STATE OF THE STATE OF THE STATE OF THE STATE OF THE STATE OF THE STATE OF THE STATE OF THE STATE OF THE STATE OF THE STATE OF THE STATE OF THE STATE OF THE STATE OF THE STATE OF THE STATE OF THE STATE OF THE STATE OF THE STATE OF THE STATE OF THE STATE OF THE STATE OF THE STATE OF THE STATE OF THE STATE OF THE STATE OF THE STATE OF THE STATE OF THE STATE OF THE STATE OF THE STATE OF THE STATE OF THE STATE OF THE STATE OF THE STATE OF THE STATE OF THE STATE OF THE STATE OF THE STATE OF THE STATE OF THE STATE OF THE STATE OF THE STATE OF THE STATE OF THE STATE OF THE STATE OF THE STATE OF THE STATE OF THE STATE OF THE STATE OF THE STATE OF THE STATE OF THE STATE OF THE STATE OF THE STATE OF THE STATE OF THE STATE OF THE STATE OF THE STATE OF THE STATE OF THE STATE OF THE STATE OF THE STATE OF THE STATE OF THE STATE OF THE STATE OF THE STATE OF THE STATE OF THE STATE OF THE STATE OF THE STATE OF THE STATE OF THE STATE OF THE STATE OF THE STATE OF THE STATE OF THE STATE OF THE STATE OF THE STATE OF THE STATE OF THE STATE OF THE STATE OF THE STATE OF THE STATE OF THE STATE OF THE STATE OF THE STATE OF THE STATE OF THE STATE OF THE STATE OF THE STATE OF THE STATE OF THE STATE OF THE STATE OF THE STATE OF THE STATE OF THE STATE OF THE STATE OF THE STATE OF THE STATE OF THE STATE OF THE STATE OF THE STATE OF THE STATE OF THE STATE OF THE STATE OF THE STA

REPORT OF CLERK'S FEES COLLECTED AND DISBURSED BY THE OFFICE THE CRIMINAL COURT CLERK AND OFFICE OF CLERK OF THE COURT OF GENERAL SESSIONS, CRIMINAL DIVISION:

April 30, 1971 FROM: April 1, 1971 _THRU:_

Reference is made to the cash receipts in the records of both offices, which show in detail each item of collection and the same are hereby made a part of this report.

Julio di Giorgia di Filia	•	
RECEIPTS:	CRIMINAL COURT	SESSIONS COURT
Balance of Fees on hand as of April 1, 1971	\$ 7,258.04	<pre>\$ None</pre>
Receipts for April, 1971	3,444.45	5,133.00
Excess Fees from Court of	- 407 00	
General Sessions	2,821,23	
TOTALS:	<u>13,523.72</u>	<u>\$5,133.00</u>
DISBURSEMENTS: Salaries:		
Clyde M. Sanders, Clerk	\$ <u>1,375.00</u>	
Leon Haley, Jr.	875.00	
Edna M. Camp	675.00	
Benton H. Pitts	550.00_	
Sara M. Caperton	575.00_	
Charles E. Crowe	<u>550.00</u> _	
James P. Turner	<u>575.00</u>	
B. Gary Harris	575.00	
Walter A. Goldston	<u>550.00</u>	
Gifford L. Fuller	550.00	
Chas. H. Sutherland		725.00
Chas. H. McArthur		625.00
Floyd E. Wiggins		<u>550.00</u>
Daniel Seebeck		550.00
William Knowlen		550 •00
Thomas Hopkins Frank Coulter		275.00 275.00
Other:		
Railway Express Agency	7.90	
Hamilton County-Payment of Excess Clerk's Fees	7,258.04	
Clerk's Travel Expanse	84.55	
Secretary of State-Copies of Legislative Acts	4.00	
TOTALS:	14,204,49	\$ <u>3,550.00</u>
BALANCE OF FEES AS OF April 30, 1971	\$ 680.77 .	\$ 1,583.00

STATE OF TENNESSEE)
COUNTY OF HAMILTON)
I, Clyde M. Sanders, Clerk of the Criminal Court and Clerk of the Criminal Division, Court of General Sessions, of said State and Criminal Division, Court of General Sessions, of said State and County "Monhereby certify the foregoing to be a true and correct and disbursed by me as such report of the Clerk's Fees collected and disbursed by me as such Clerk for: period from April 1, 1971 through April 30, 1971.

CRIMINAL COURT CLERK

Sworn and subscribed to before me this 5th day of April, 1971

_Notary Public

My Commission Expires:

**(Exp.**(1)

JOE N. HUNTER, JUDGE

# Circuit Court of Hamilton County

CHATTANOOGA, TENNESSEE 37402

LUCILE HIXSON, CLERK

TO THE HONORABLE CHESTER FROST, JUDGE HAMILTON COUNTY, TENNESSEE

Receipts for April, 1971 Balance Forwarded		\$17,994.13 20,031.99 38,026.12
DISBURSEMENTS:		
International Equipment Co.	100.00	
Xerox Corp.	500.00	
Wm. R. Nobles, Trustee	20,031.99	
R. E. A. Express	7.30	
Xerox Corp.	86.30	
Xerox Corp.	500.00	
T. H. Payne Co.	15.63	
Jo Ann Abercrombie	575.00	
Eva Gail Bailey	́и́и́о.00 500.00	
Judith Brown	500.00	
Anna Crawford . Carolyn Crowe	500.00	
Hannah Hale	450.00 525.00	
Phoebe Hamilton	575 <b>.</b> 00	
Bettye Held	575.00	
Lucile Hixson	575.00 1,375.00	
Judith Howard	725.00	
Gertrude Hunnicutt	725.00	
Vera Hutson	575.00	
Margie McGuffee	575.00 675.00	
Virginia Moses	450.00	
Pamela Ringley	475.00	
Anne Rose	675.00	
Donald Sneed	250.00	
Louise Stone	500.00	
Joan Talley	450.00	
Karen Teague	450.00	
Paula Thompson	500.00	
Lois-Whaley	52 <b>5.</b> 00	
Winona Morgan	150.00	
	33,881.22	
EXCESS		4,144.90
I, LUCILE HIXSON, Clerk of the	Circuit Court	and General Sessions
Court nereby certily that the	Foregoing is a	true and correct copy
of the receipts and disburseme	ents of Circuit	Court and Excess Fees
from General Sessions Court.		1 011
The state of the state of the state of the state of the state of the state of the state of the state of the state of the state of the state of the state of the state of the state of the state of the state of the state of the state of the state of the state of the state of the state of the state of the state of the state of the state of the state of the state of the state of the state of the state of the state of the state of the state of the state of the state of the state of the state of the state of the state of the state of the state of the state of the state of the state of the state of the state of the state of the state of the state of the state of the state of the state of the state of the state of the state of the state of the state of the state of the state of the state of the state of the state of the state of the state of the state of the state of the state of the state of the state of the state of the state of the state of the state of the state of the state of the state of the state of the state of the state of the state of the state of the state of the state of the state of the state of the state of the state of the state of the state of the state of the state of the state of the state of the state of the state of the state of the state of the state of the state of the state of the state of the state of the state of the state of the state of the state of the state of the state of the state of the state of the state of the state of the state of the state of the state of the state of the state of the state of the state of the state of the state of the state of the state of the state of the state of the state of the state of the state of the state of the state of the state of the state of the state of the state of the state of the state of the state of the state of the state of the state of the state of the state of the state of the state of the state of the state of the state of the state of the state of the state of the state of the state of the state of the state of the state of the state of the s	Lucles	lesson Clerk
Sworn to and subscribed before	LUCILE HIXSON	, CLERK
me this day of May, 197	71.	

## W. R. (BILL) NOBLES, TRUSTEE

HAMILTON COUNTY, TENNESSEE

ROOM 110 COURT HOUSE CHATTANOOGA, TENNESSEE 37402

Trustee's Office

196<u>71</u> April REPORT FOR MONTH OF.

DEPARTMENTTrustee's Office		
OPENING BALANCE Excess Fee and Trustee's Investm	nent Fund 457,597	08
TAX-LEVY 1%	14,856	30
DO 2%	·3,043	61
DO		
DO		
DO		
DO		
DO		
DO .		
GENERAL RECEIPTS DETAIL ON BACK		
TOTAL CREDITS	475,496	99
WARRANTS PAID — DETAIL ON BACK —	463,392	08
2% COMMISSION ON TAX COLLECTIONS		
1% COMMISSION ON GENERAL RECEIPTS		
MISC. — DEBITS —		
TOTAL DEBITS	463,392	08
NET CLOSING BALANCE	12,104	91

- 1 mereof certify that the foregoing is a true report for the	above stated Department for the Month of
april, 198/	_
Sworn to before me	W.R Molls
This 10 day of May, 198/	W. R. Nobles, Trustee, Hamilton County, Tennessee
Notary Public My Commission Expires July 9,	1973

***

こうかられてはからからなかからから、これは、おうないななないないとはないからないというからないないないないとはないないとはないというからないというからないというからないというからないというからないとい

40 c

RECEIPTS DETAIL		
W. R. Nobles	1,575	00
Katherine Holland	870	00
Mary Eldridge	675	00
Dorothy Smith	575	00
DISBURSEMENTS DETAIL Tot Murphy	575	00
Martha Donahue	575	00
Helen DeVore	525	00
Elnora Anderson	425	00
Excess Fees	457,597	08
TOTAL	463,392	08

The state of the state of the state of the state of the state of the state of the state of the state of the state of the state of the state of the state of the state of the state of the state of the state of the state of the state of the state of the state of the state of the state of the state of the state of the state of the state of the state of the state of the state of the state of the state of the state of the state of the state of the state of the state of the state of the state of the state of the state of the state of the state of the state of the state of the state of the state of the state of the state of the state of the state of the state of the state of the state of the state of the state of the state of the state of the state of the state of the state of the state of the state of the state of the state of the state of the state of the state of the state of the state of the state of the state of the state of the state of the state of the state of the state of the state of the state of the state of the state of the state of the state of the state of the state of the state of the state of the state of the state of the state of the state of the state of the state of the state of the state of the state of the state of the state of the state of the state of the state of the state of the state of the state of the state of the state of the state of the state of the state of the state of the state of the state of the state of the state of the state of the state of the state of the state of the state of the state of the state of the state of the state of the state of the state of the state of the state of the state of the state of the state of the state of the state of the state of the state of the state of the state of the state of the state of the state of the state of the state of the state of the state of the state of the state of the state of the state of the state of the state of the state of the state of the state of the state of the state of the state of the state of the state of the state of the s

OFFICE OF H. Q. Ev			
HAMILTON COUNTY, TE	ordesedining		
FINANCIAL STATEMENT FOR MONTH OF	April	, 19 ⁷ 1	-
Opening Cash Balance			\$ 659.02
Receipts:			
County—Misdemeanor Costs	\$	<u>3,236.75</u>	
Waiting on Courts			
<b>XXXXXXXXXXXXXXXXXXXXXXXXXXXXXXXXXXXXX</b>	.O.L. —	3,068.00	
State—Felony Costs		8,615,75 2,550,40	
Criminal Court—Fees.		1,513.70	
Criminal Court, Sessions Division—Fees		1,984.85	
Circuit Court—Fees		6.034.53	
Circuit Court, Sessions Division—Fees		77.00	
XXXXXXXXXXXXXXXXXXXXXXXXXXXXXXXXXXXXXX		440.42	
Returning PrisonersBoarding Federal Prisoners		1,060.00	
Boarding City Prisoners		. 292.25	
Boarding Red Bank - White Oak Prisoners		91.25	
Ex-Officio Allowance		7,500,00	
ኢትዮጵያ ያለው ያለው ያለው Cases		957.00	
Serving Foreign Papers		185.00	
Serving Foreign Papers Miscellaneous Alcoholic Officer Salarym		525.00	
Boarding Rehabilitation Prisoners (Tenn.St	tate) _	162.75	
Boarding Soddy Daisy Prisoners		84.00	
Total Receipts			\$68,378.65
Total Available Cash			\$69,037.67
Disbursements:	-		
Salaries		4,140.00	
Automobile Allowance		6,604.31	
Provisions		2.055.54	
Automobile Repairs		10.16	
Gas and Oil		3.00	
Tires and TubesXXXXXXXXXXXXXXXXXXXXXXXXXXXXXXX			
Office Expense	parary —	105.04	
XXXXXXXXXXXXXXXXXXXXXXXXXXXXXXXXXXXXXX	(Jail)	4.53	
XXXXXXXXXXXXXXXXXXXXXXXXXXXXXXXXXXXXXX		7.10	
Returning Prisoners.		383.22	
Kam Save Liability Ins. Patrol Cars		3.343.64	
Other Expense (Specify Below)			
Fire & Theft Ins. on Patrol Cars		1,250.00	
Lock & Repair Can Opener for Jail		5.71	
Total Disbursements		***************************************	\$68,672.25
Closing Cash Balance			\$ 365.42
Accounts Payable (See Detail Attached)			\$
Surplus or (Deficit)			`\$
as the half	141	1.	40
Signed		- Fru	Sheriff
Sworn to and subscribed to before me this the	, n .		
it un	11.0	)	
day of May 197/.	= - /	1	
$\mathcal{A} = \mathcal{A}$	NUL	wille	Xom se
<b>∞</b>		CH	nty Court Clerk
	e, l	Coa	noy Court Clerk
12 W T 2			

The second second second second second second second second second second second second second second second second second second second second second second second second second second second second second second second second second second second second second second second second second second second second second second second second second second second second second second second second second second second second second second second second second second second second second second second second second second second second second second second second second second second second second second second second second second second second second second second second second second second second second second second second second second second second second second second second second second second second second second second second second second second second second second second second second second second second second second second second second second second second second second second second second second second second second second second second second second second second second second second second second second second second second second second second second second second second second second second second second second second second second second second second second second second second second second second second second second second second second second second second second second second second second second second second second second second second second second second second second second second second second second second second second second second second second second second second second second second second second second second second second second second second second second second second second second second second second second second second second second second second second second second second second second second second second second second second second second second second second second second second second second second second second second second second second second second secon

The second second second second second second second second second second second second second second second second second second second second second second second second second second second second second second second second second second second second second second second second second second second second second second second second second second second second second second second second second second second second second second second second second second second second second second second second second second second second second second second second second second second second second second second second second second second second second second second second second second second second second second second second second second second second second second second second second second second second second second second second second second second second second second second second second second second second second second second second second second second second second second second second second second second second second second second second second second second second second second second second second second second second second second second second second second second second second second second second second second second second second second second second second second second second second second second second second second second second second second second second second second second second second second second second second second second second second second second second second second second second second second second second second second second second second second second second second second second second second second second second second second second second second second second second second second second second second second second second second second second second second second second second second second second second second second second second second second second second second second second second second second second second second second second second second second second secon

17

• ._

•

PAYROLL FOR:	R THE MONTH OF APRIL 1971	
H. Q. Evatt	Sheriff	\$ 1 375 00
Frank Coulter	Chief Bookkeeper	317.50
Mary J. Schoolfield	Co-Ordinator	450:00
* Mary C. Sivley	Staff Secretary .	510.00
Marguerite M. White	Ass t. Bookkeeper	6535:00
- Aubrey Haley	Utility Clerk	3 <b>65.</b> 00
Robert O'Dell	Dispatcher	460.00
Judith K. Rigler	Dispatcher	435.00
Louise Twyman	Dispatcher	485.00
Grover C. Fuller	Chief Jailer	535.00
Harry Bible	Jailer	515.00
Robert L. Mowery Ralph Murphy	Jailer	515.00
- Henry L. Patterson	Jailer Jailer	500.00
Wiley Perkinson	Jailer	515.00 515.00
Shelby Rogers	Jailer	515.00
Young M. Thomas	Jailer	515.00
Harley Stoe	Jailer	515.00
Charlotte Bolden	Matron	365.00
Jewel Hardaway	Matron	365.00
Mary Hunter	Matron	140.00
Pauline Westbrooks	Matron	365.00
Edward J. Russell	Chief Deputy	875.00
A. L. McCullough	Ass't. Chief Deputy	605.00
Robert Cornish	Chief of Detectives	660.00
Thomas Beavers	Detective	570.00
Earl H. Gant	Detective	570.00
Stanley Lewis Carl Locke	Detective	570.00
9scar McMillian	Detective .	570.00
S. M. Nelson	Detective Detective	570.00
Wm. Robbs	Detective	570.00 570.00
. Clarence Schroyer	Detective	570.00
Max Sehorne	Detective	570.00
Howard Shutters	Detective	570.00
C. L. Westbrooks	Detective	570.00
John D. Holt	Captain	600.00
Roy Hale	Captain	600.00
Wm. Robinson	Captain	600.00
James Arrowood	Patrol Sergeant	570.00
Thomas Farmer	Patrol Sergeant	570.00
Chas. J. Shelton	Patrol Sergeant	570.00
Marion J. Wilkey . Robert F. Burkhart	Patrol Sergeant	530.00
Austin L. Burns	Patrolman	535.00
Daniel E. Collins	Patrolman Patrolman	535.00
Homer Dawson	Patrolman	535.00
Robert Davis	Patrolman	502 <b>.</b> 50 535 <b>.</b> 00
Sammy Dave	Patrolman	535.00
Buford Duggan	Patrolman	70.00
Andrew J. Ellis	Patrolman	140.00
Dennis Huckabee	Patrolman	535.00
Clyde Hullander	Patrolman	535.00
Max V. Hilton	Patrolman	535.00
Sam James	Patrolman	535.00
Melvin K. Johnson	Patrolman	535.00
Thomas R. Johnson	Patrolman	535.00
James O. Lane	Patrodman	535.00
Bobby J. Leamon Marshall A. Lutes	Patrolman	5 <b>1</b> 00.00
Donald A. McCullough	Patrolman	495.00
Fletcher D. Miller	Patrolman Patrolman	535.00
David Minnich	Patrolman	535.00
Ro L. Monger	Patrolman	535.00 535.00
Fred Paul	Patrolman	535.00
Wm. E. Peace	Patrolman	535.00

***

The second second second second second second second second second second second second second second second second second second second second second second second second second second second second second second second second second second second second second second second second second second second second second second second second second second second second second second second second second second second second second second second second second second second second second second second second second second second second second second second second second second second second second second second second second second second second second second second second second second second second second second second second second second second second second second second second second second second second second second second second second second second second second second second second second second second second second second second second second second second second second second second second second second second second second second second second second second second second second second second second second second second second second second second second second second second second second second second second second second second second second second second second second second second second second second second second second second second second second second second second second second second second second second second second second second second second second second second second second second second second second second second second second second second second second second second second second second second second second second second second second second second second second second second second second second second second second second second second second second second second second second second second second second second second second second second second second second second second second second second second second second second second second second second second second second second secon

PAYROLL FOR:			
EMPLOYEE'S OF THE SHERIFF FOR			•
Ervin O. Partirdge	Patrolman	. \$	535.00
Foster Phillips	Patrolman		535.00
Thomas Ratledge Randall Rich	Patrolman		535.00
Douglas Rutherford	Patrolman		535.00
Fred Stafford	Patrolman Patrolman		510.00 535.00
Thurman Stamps	Patrolman		535.00
J. Harvey Steele	Patrolman		535.00
Donald Thompson	Patrolman		510.00
Milton Trotter	Patrolman		535.00
Willie Turner	Patrolman		535.00
Chester Westfield	Patrolman		535.00
James Wilken	Patrolman		535.00
F. A. Wilson	Patrolman		535.00
John White	Patrolman		70.00
Bill Umen	Patrolman		535.00
Joe Bush James Hardy	Patrolman		140.00
Glenn Broyles	Patrolman		210.00
Claude Kersey	Court Officer Court Officer		535.00
H. R. Long	Court Officer		535.00 535.00
A. L. Dempsey	Process Server		460.00
Wm. F. Drew	Process Server		460.00
James G. Holder	Process Server		460.00
Bryant Turner .	Process Server		460.00
Donald Allen	Special Officer		70.00
Jack Ballew	Special Officer		70.00
James Brothers	Spepial Officer		70.00
Owen Burns	<b>S</b> pecial Officer		70.00
Blake Burton	Special Officer		70.00
W. Frank Clark	Special Officer		70.00
Frank Coulter	Special Officer		35.00
John R. Crawford Terry Carr	Special Officer		70.00
Wm. E. DeSha, Jr.	Special Officer		70.00
Mitchell Durham	Special Officer Special Officer		70.00
W. H. Garner	Special Officer		70.00 70.00
Wallace Green	Special Officer		70.00
Wm. A. Goodman	Special Officer		70.00
George Hixson	Special Officer		70.00
James T. Hudson	Special Officer		70.00
R. W. Janaway	Special Officer		70.00
Wayne Johnson	Special Officer		70.00
Karey W. Kaley	Special Officer		70.00
John Lanham	Special Officer		70.00
Kenneth Lee	Special Officer		70.00
Melvin Lovelady Edward E. Robinson	Special Officer		70.00
Leslie Satterfield	Special Officer		70.00
Oliver T. Standifer	Special Officer		70.00
Luther Tilley	Special Officer Special Officer		70.00
Wm. Kay	Special Officer Special Officer (Janitor)		70.00
Robert Allen	Special Officer (Janitor)		140.00 315.00
John Allison	Civil Officer		570.00
Harry Cooke	Civil Officer		570.00
E. J@nah Harris	Civil Officer		570.00
Theodore Hyatte	Civil Officer		570.00
W. J. Moore	Civil Officer		570.00
M. L. Price	Civil Officer		570.00
E. J. Self	Civil Officer		570.00
Shelton Swafford	Civil Officer		570.00
Johnnie Wilhoite	Civil Officer		285.00
Harry Weddle, Sr.	Civil Officer		570.00
Patrick Hatfield	711-1: 055:	\$ 54	,140.00
- actick watterd	Alcoholic Officer	ć <u></u>	520.00
		\$ 54	,660.00

The second second second second second second second second second second second second second second second second second second second second second second second second second second second second second second second second second second second second second second second second second second second second second second second second second second second second second second second second second second second second second second second second second second second second second second second second second second second second second second second second second second second second second second second second second second second second second second second second second second second second second second second second second second second second second second second second second second second second second second second second second second second second second second second second second second second second second second second second second second second second second second second second second second second second second second second second second second second second second second second second second second second second second second second second second second second second second second second second second second second second second second second second second second second second second second second second second second second second second second second second second second second second second second second second second second second second second second second second second second second second second second second second second second second second second second second second second second second second second second second second second second second second second second second second second second second second second second second second second second second second second second second second second second second second second second second second second second second second second second second second second second second second second second second second second second second secon

A STATE OF THE STATE OF THE STATE OF THE STATE OF THE STATE OF THE STATE OF THE STATE OF THE STATE OF THE STATE OF THE STATE OF THE STATE OF THE STATE OF THE STATE OF THE STATE OF THE STATE OF THE STATE OF THE STATE OF THE STATE OF THE STATE OF THE STATE OF THE STATE OF THE STATE OF THE STATE OF THE STATE OF THE STATE OF THE STATE OF THE STATE OF THE STATE OF THE STATE OF THE STATE OF THE STATE OF THE STATE OF THE STATE OF THE STATE OF THE STATE OF THE STATE OF THE STATE OF THE STATE OF THE STATE OF THE STATE OF THE STATE OF THE STATE OF THE STATE OF THE STATE OF THE STATE OF THE STATE OF THE STATE OF THE STATE OF THE STATE OF THE STATE OF THE STATE OF THE STATE OF THE STATE OF THE STATE OF THE STATE OF THE STATE OF THE STATE OF THE STATE OF THE STATE OF THE STATE OF THE STATE OF THE STATE OF THE STATE OF THE STATE OF THE STATE OF THE STATE OF THE STATE OF THE STATE OF THE STATE OF THE STATE OF THE STATE OF THE STATE OF THE STATE OF THE STATE OF THE STATE OF THE STATE OF THE STATE OF THE STATE OF THE STATE OF THE STATE OF THE STATE OF THE STATE OF THE STATE OF THE STATE OF THE STATE OF THE STATE OF THE STATE OF THE STATE OF THE STATE OF THE STATE OF THE STATE OF THE STATE OF THE STATE OF THE STATE OF THE STATE OF THE STATE OF THE STATE OF THE STATE OF THE STATE OF THE STATE OF THE STATE OF THE STATE OF THE STATE OF THE STATE OF THE STATE OF THE STATE OF THE STATE OF THE STATE OF THE STATE OF THE STATE OF THE STATE OF THE STATE OF THE STATE OF THE STATE OF THE STATE OF THE STATE OF THE STATE OF THE STATE OF THE STATE OF THE STATE OF THE STATE OF THE STATE OF THE STATE OF THE STATE OF THE STATE OF THE STATE OF THE STATE OF THE STATE OF THE STATE OF THE STATE OF THE STATE OF THE STATE OF THE STATE OF THE STATE OF THE STATE OF THE STATE OF THE STATE OF THE STATE OF THE STATE OF THE STATE OF THE STATE OF THE STATE OF THE STATE OF THE STATE OF THE STATE OF THE STATE OF THE STATE OF THE STATE OF THE STATE OF THE STATE OF THE STATE OF THE STATE OF THE STATE OF THE STATE OF THE STATE OF THE STATE OF THE STATE OF THE STA

Top of the state of the state of the state of the state of the state of the state of the state of the state of the state of the state of the state of the state of the state of the state of the state of the state of the state of the state of the state of the state of the state of the state of the state of the state of the state of the state of the state of the state of the state of the state of the state of the state of the state of the state of the state of the state of the state of the state of the state of the state of the state of the state of the state of the state of the state of the state of the state of the state of the state of the state of the state of the state of the state of the state of the state of the state of the state of the state of the state of the state of the state of the state of the state of the state of the state of the state of the state of the state of the state of the state of the state of the state of the state of the state of the state of the state of the state of the state of the state of the state of the state of the state of the state of the state of the state of the state of the state of the state of the state of the state of the state of the state of the state of the state of the state of the state of the state of the state of the state of the state of the state of the state of the state of the state of the state of the state of the state of the state of the state of the state of the state of the state of the state of the state of the state of the state of the state of the state of the state of the state of the state of the state of the state of the state of the state of the state of the state of the state of the state of the state of the state of the state of the state of the state of the state of the state of the state of the state of the state of the state of the state of the state of the state of the state of the state of the state of the state of the state of the state of the state of the state of the state of the state of the state of the state of the state of the state o

A Commence of the Commence of the Commence of the Commence of the Commence of the Commence of the Commence of the Commence of the Commence of the Commence of the Commence of the Commence of the Commence of the Commence of the Commence of the Commence of the Commence of the Commence of the Commence of the Commence of the Commence of the Commence of the Commence of the Commence of the Commence of the Commence of the Commence of the Commence of the Commence of the Commence of the Commence of the Commence of the Commence of the Commence of the Commence of the Commence of the Commence of the Commence of the Commence of the Commence of the Commence of the Commence of the Commence of the Commence of the Commence of the Commence of the Commence of the Commence of the Commence of the Commence of the Commence of the Commence of the Commence of the Commence of the Commence of the Commence of the Commence of the Commence of the Commence of the Commence of the Commence of the Commence of the Commence of the Commence of the Commence of the Commence of the Commence of the Commence of the Commence of the Commence of the Commence of the Commence of the Commence of the Commence of the Commence of the Commence of the Commence of the Commence of the Commence of the Commence of the Commence of the Commence of the Commence of the Commence of the Commence of the Commence of the Commence of the Commence of the Commence of the Commence of the Commence of the Commence of the Commence of the Commence of the Commence of the Commence of the Commence of the Commence of the Commence of the Commence of the Commence of the Commence of the Commence of the Commence of the Commence of the Commence of the Commence of the Commence of the Commence of the Commence of the Commence of the Commence of the Commence of the Commence of the Commence of the Commence of the Commence of the Commence of the Commence of the Commence of the Commence of the Commence of the Commence of the Commence of the Commence of the Commence of the Commence of the Commence of

# LUMANE LDUCATIONAL SCCIETY, INC. COUNTY DIVISION ANIMAL DIPARTMENT SERVICE REPORT MARCH, 1971

Number of New Cases Investigated	1.0
Number of Animals Involved	10
Number of Animals in Normal Condition, Peleased to Owners.	3
Number of Amirals in Rormal Condition, Released to Shelter and Dest	C
Number of Animals Died, heads sent to health Dept. & Report Degative -	1
Number of Animals in Shelter and Pound March 1, 1971	13
Number of Animals Received During the Menth	478 451
Number of Animals Destroyed	346
Number of Animals Placed in homes	68
Number of Animals Released to Owner	68
Number of Animals in Shelter and Pound March 31, 1971 Total	9 491
Pout 1 Names of Cats handled During the Month	74
Force Number of Dogs Handled During the North	417 491
Cotal Number of Ambulance Calls	287
Total Number of Police Calls	11
Total Rather of Enjured Calls	3
Total hunder of hight Calls	15
Total Mumber of Miles Driven by Trucks	02

Pespectfully submitted,

, N

Ralph V. Licson

Humane Educational Society, Inc. COUNTY 212 NORTH HIGHLAND PARK AVENUE April 19 71 March EL HALTE THIS MONTH YEARLY BUDGET TOTAL OF DATE RECAPITULATION 4,031.09 2,418.62 3,823.91 3,164.83 14,383.17 51,135,00 5,581.33 Cash Belance of Period Income Other Than United Fund Appropriation from United Fund ٤,405.24 7,195,92 16,801,79 TOTAL INCOME 32.44 3,372,01 12,977.88 EXPENDITURES 4,972.80 3,823.91 3,823.91 Cash Balance Of Duffeit, End of Period RECEIPTS 3,999.99 16,000.00 1,333.33 1,333.33 APPPROPRIATIONS OTHER INCOME 8,872,00 29,000,00 2,700,00 1,260.50 Dog Tog Scies 340.00 722.50 3.000.00 339.00 Shelter Board 160.00 184.00 368.00 190.50 1.800.00 Animais Adopted 1,200.00 48.00. 48.00 Pound Foes 135.00 230.18 Miscellencous and Refunds 3,823.91 4.031.09 2.418.62 3.823.91 7.195.92 16.801.79 51.135.00 8.405.24 Balanco First of Portad SUDTOTAL - AGENCY INCOME United Fund Allowation 7,195 92 16,801.79 51.135.00 8,405.24 GRAND TOTAL RECEIPTS TAG DESCRIPTION 8,864.00 29,000.00 2,700.00 1,256.00 4.50 Reguler Yago at \$ 2.00 Each Replacement Tago at \$ .50 628 8,00 Complimentary Yags Missing Tags 1,260.50 8,872.00 TOTAL TAGS

.

				<u></u>
COUNTY = PAGE 2			n salah lehiji salabapan bili si Kalah i santraman ge	CAN STANDARD SMITH 1981
and including to Occupant State Control of the Control of the Control of the Control of the Control of the Control of the Control of the Control of the Control of the Control of the Control of the Control of the Control of the Control of the Control of the Control of the Control of the Control of the Control of the Control of the Control of the Control of the Control of the Control of the Control of the Control of the Control of the Control of the Control of the Control of the Control of the Control of the Control of the Control of the Control of the Control of the Control of the Control of the Control of the Control of the Control of the Control of the Control of the Control of the Control of the Control of the Control of the Control of the Control of the Control of the Control of the Control of the Control of the Control of the Control of the Control of the Control of the Control of the Control of the Control of the Control of the Control of the Control of the Control of the Control of the Control of the Control of the Control of the Control of the Control of the Control of the Control of the Control of the Control of the Control of the Control of the Control of the Control of the Control of the Control of the Control of the Control of the Control of the Control of the Control of the Control of the Control of the Control of the Control of the Control of the Control of the Control of the Control of the Control of the Control of the Control of the Control of the Control of the Control of the Control of the Control of the Control of the Control of the Control of the Control of the Control of the Control of the Control of the Control of the Control of the Control of the Control of the Control of the Control of the Control of the Control of the Control of the Control of the Control of the Control of the Control of the Control of the Control of the Control of the Control of the Control of the Control of the Control of the Control of the Control of the Control of the Control of the Control of the Control of the Cont	Constitution of the same of the same of the same of the same of the same of the same of the same of the same of the same of the same of the same of the same of the same of the same of the same of the same of the same of the same of the same of the same of the same of the same of the same of the same of the same of the same of the same of the same of the same of the same of the same of the same of the same of the same of the same of the same of the same of the same of the same of the same of the same of the same of the same of the same of the same of the same of the same of the same of the same of the same of the same of the same of the same of the same of the same of the same of the same of the same of the same of the same of the same of the same of the same of the same of the same of the same of the same of the same of the same of the same of the same of the same of the same of the same of the same of the same of the same of the same of the same of the same of the same of the same of the same of the same of the same of the same of the same of the same of the same of the same of the same of the same of the same of the same of the same of the same of the same of the same of the same of the same of the same of the same of the same of the same of the same of the same of the same of the same of the same of the same of the same of the same of the same of the same of the same of the same of the same of the same of the same of the same of the same of the same of the same of the same of the same of the same of the same of the same of the same of the same of the same of the same of the same of the same of the same of the same of the same of the same of the same of the same of the same of the same of the same of the same of the same of the same of the same of the same of the same of the same of the same of the same of the same of the same of the same of the same of the same of the same of the same of the same of the same of the same of the same of the same of the same of the same of the same of the same of the same of th	ACTUR.	View and W	EUDCE?
		1000	الأدائد المستوري	, grade la destruction de la company de la company de la company de la company de la company de la company de la company de la company de la company de la company de la company de la company de la company de la company de la company de la company de la company de la company de la company de la company de la company de la company de la company de la company de la company de la company de la company de la company de la company de la company de la company de la company de la company de la company de la company de la company de la company de la company de la company de la company de la company de la company de la company de la company de la company de la company de la company de la company de la company de la company de la company de la company de la company de la company de la company de la company de la company de la company de la company de la company de la company de la company de la company de la company de la company de la company de la company de la company de la company de la company de la company de la company de la company de la company de la company de la company de la company de la company de la company de la company de la company de la company de la company de la company de la company de la company de la company de la company de la company de la company de la company de la company de la company de la company de la company de la company de la company de la company de la company de la company de la company de la company de la company de la company de la company de la company de la company de la company de la company de la company de la company de la company de la company de la company de la company de la company de la company de la company de la company de la company de la company de la company de la company de la company de la company de la company de la company de la company de la company de la company de la company de la company de la company de la company de la company de la company de la company de la company de la company de la company de la company de la company de la company de la company de la c
SALARIES AND WAGES	2 365 00	9,094.44	40 560 00	2.965.0
rofeetional Saluries	36.58		7 000 00	36.5
critrament Fund FOTAL	3 001 58	9,221,18	41.560.00	3.001.5
				مدن فعد مدن پودانها و به
2017 (1000 100 5 100 1000 1000 1000 1000 100				
SERVICE AND SUPFLIES	Charles of the state of the state of the state of the state of the state of the state of the state of the state of the state of the state of the state of the state of the state of the state of the state of the state of the state of the state of the state of the state of the state of the state of the state of the state of the state of the state of the state of the state of the state of the state of the state of the state of the state of the state of the state of the state of the state of the state of the state of the state of the state of the state of the state of the state of the state of the state of the state of the state of the state of the state of the state of the state of the state of the state of the state of the state of the state of the state of the state of the state of the state of the state of the state of the state of the state of the state of the state of the state of the state of the state of the state of the state of the state of the state of the state of the state of the state of the state of the state of the state of the state of the state of the state of the state of the state of the state of the state of the state of the state of the state of the state of the state of the state of the state of the state of the state of the state of the state of the state of the state of the state of the state of the state of the state of the state of the state of the state of the state of the state of the state of the state of the state of the state of the state of the state of the state of the state of the state of the state of the state of the state of the state of the state of the state of the state of the state of the state of the state of the state of the state of the state of the state of the state of the state of the state of the state of the state of the state of the state of the state of the state of the state of the state of the state of the state of the state of the state of the state of the state of the state of the state of the state of the state of the state of the state of the state of the sta			
cirptono and Telegraph	25,89	67.88	270.00	26.0
rinting and Stollopery		184.87	800.00	<b>15.</b> 2
orycido	6.68	20.04		~~····································
Other Office Supplies	16.88	40.12	50_00 350.00	20.0
Note: Experts	24,49	416,28		150.0
TOTAL	73.94	729.19		211.2
				.,
SESSAND CENT		44.52	250.00	20.0
Berifisiy		198.40	375.00	
idea) Panas	149.61	975.75	1,600.00	
Insurance		5 <b>75</b> .79	1,700.00	
Notional Euros	5.57	5. <b>57</b>	25.00	
Shelier and Paund	75.22	203.91	975.00	
Gonoral Empendo	16.98	44.34		219.6
TOTAL	247.38	_2.048.28	5,225.00	
that the second state after the second second second second second second second second second second second second second second second second second second second second second second second second second second second second second second second second second second second second second second second second second second second second second second second second second second second second second second second second second second second second second second second second second second second second second second second second second second second second second second second second second second second second second second second second second second second second second second second second second second second second second second second second second second second second second second second second second second second second second second second second second second second second second second second second second second second second second second second second second second second second second second second second second second second second second second second second second second second second second second second second second second second second second second second second second second second second second second second second second second second second second second second second second second second second second second second second second second second second second second second second second second second second second second second second second second second second second second second second second second second second second second second second second second second second second second second second second second second second second second second second second second second second second second second second second second second second second second second second second second second second second second second second second second second second second second second second second second second second second second second second second second second second second second second secon				
REPAIRS AND REPLACEMENTS	and a second second second second second second second second second second second second second second second		<del></del>	
Repeirs to Fernishings and Equipment		267,74	125.00	
Now Equipment			600.00	
Repairs to Building			1,000.00	
Contracts	22.26	32.64	200.00	
udit year	22.26	300 38	2,205.00	
rotal	a comment of the second of the second of the second of the second of the second of the second of the second of the second of the second of the second of the second of the second of the second of the second of the second of the second of the second of the second of the second of the second of the second of the second of the second of the second of the second of the second of the second of the second of the second of the second of the second of the second of the second of the second of the second of the second of the second of the second of the second of the second of the second of the second of the second of the second of the second of the second of the second of the second of the second of the second of the second of the second of the second of the second of the second of the second of the second of the second of the second of the second of the second of the second of the second of the second of the second of the second of the second of the second of the second of the second of the second of the second of the second of the second of the second of the second of the second of the second of the second of the second of the second of the second of the second of the second of the second of the second of the second of the second of the second of the second of the second of the second of the second of the second of the second of the second of the second of the second of the second of the second of the second of the second of the second of the second of the second of the second of the second of the second of the second of the second of the second of the second of the second of the second of the second of the second of the second of the second of the second of the second of the second of the second of the second of the second of the second of the second of the second of the second of the second of the second of the second of the second of the second of the second of the second of the second of the second of the second of the second of the second of the second of the second of the second of the second of the second of the		2,203.00	and deputy to the section of the section of
CAPTOUR AND TRUCKNISM	مستقدم والمستقدمون والماري والما			
SCENCIAL AND LOGICATION Trevel and Contention	The Committee State of State of State of State of State of State of State of State of State of State of State of State of State of State of State of State of State of State of State of State of State of State of State of State of State of State of State of State of State of State of State of State of State of State of State of State of State of State of State of State of State of State of State of State of State of State of State of State of State of State of State of State of State of State of State of State of State of State of State of State of State of State of State of State of State of State of State of State of State of State of State of State of State of State of State of State of State of State of State of State of State of State of State of State of State of State of State of State of State of State of State of State of State of State of State of State of State of State of State of State of State of State of State of State of State of State of State of State of State of State of State of State of State of State of State of State of State of State of State of State of State of State of State of State of State of State of State of State of State of State of State of State of State of State of State of State of State of State of State of State of State of State of State of State of State of State of State of State of State of State of State of State of State of State of State of State of State of State of State of State of State of State of State of State of State of State of State of State of State of State of State of State of State of State of State of State of State of State of State of State of State of State of State of State of State of State of State of State of State of State of State of State of State of State of State of State of State of State of State of State of State of State of State of State of State of State of State of State of State of State of State of State of State of State of State of State of State of State of State of State of State of State of State of State of State of State o		200.00	
All grants and combinate in the committee of the committee of the committee of the committee of the committee of the committee of the committee of the committee of the committee of the committee of the committee of the committee of the committee of the committee of the committee of the committee of the committee of the committee of the committee of the committee of the committee of the committee of the committee of the committee of the committee of the committee of the committee of the committee of the committee of the committee of the committee of the committee of the committee of the committee of the committee of the committee of the committee of the committee of the committee of the committee of the committee of the committee of the committee of the committee of the committee of the committee of the committee of the committee of the committee of the committee of the committee of the committee of the committee of the committee of the committee of the committee of the committee of the committee of the committee of the committee of the committee of the committee of the committee of the committee of the committee of the committee of the committee of the committee of the committee of the committee of the committee of the committee of the committee of the committee of the committee of the committee of the committee of the committee of the committee of the committee of the committee of the committee of the committee of the committee of the committee of the committee of the committee of the committee of the committee of the committee of the committee of the committee of the committee of the committee of the committee of the committee of the committee of the committee of the committee of the committee of the committee of the committee of the committee of the committee of the committee of the committee of the committee of the committee of the committee of the committee of the committee of the committee of the committee of the committee of the committee of the committee of the committee of the committee of the committe			man province on property of the first 2 and or man of the	
C. Sang Mg, and with surprise surprise of the professional Section 2. C. Sang Mg, and the surprise of the professional surprise of the professional surprise of the professional surprise of the professional surprise of the professional surprise of the professional surprise of the professional surprise of the professional surprise of the professional surprise of the professional surprise of the professional surprise of the professional surprise of the professional surprise of the professional surprise of the professional surprise of the professional surprise of the professional surprise of the professional surprise of the professional surprise of the professional surprise of the professional surprise of the professional surprise of the professional surprise of the professional surprise of the professional surprise of the professional surprise of the professional surprise of the professional surprise of the professional surprise of the professional surprise of the professional surprise of the professional surprise of the professional surprise of the professional surprise of the professional surprise of the professional surprise of the professional surprise of the professional surprise of the professional surprise of the professional surprise of the professional surprise of the professional surprise of the professional surprise of the professional surprise of the professional surprise of the professional surprise of the professional surprise of the professional surprise of the professional surprise of the professional surprise of the professional surprise of the professional surprise of the professional surprise of the professional surprise of the professional surprise of the professional surprise of the professional surprise of the professional surprise of the professional surprise of the professional surprise of the professional surprise of the professional surprise of the professional surprise of the professional surprise of the professional surprise of the professional surprise of the professional surprise of t			na angumu makatan pinja dali tang distributi	
PAYERIAN RUMEP Relief to Short-Mimo Corns	and the state of the state of the state of the state of the state of the state of the state of the state of the state of the state of the state of the state of the state of the state of the state of the state of the state of the state of the state of the state of the state of the state of the state of the state of the state of the state of the state of the state of the state of the state of the state of the state of the state of the state of the state of the state of the state of the state of the state of the state of the state of the state of the state of the state of the state of the state of the state of the state of the state of the state of the state of the state of the state of the state of the state of the state of the state of the state of the state of the state of the state of the state of the state of the state of the state of the state of the state of the state of the state of the state of the state of the state of the state of the state of the state of the state of the state of the state of the state of the state of the state of the state of the state of the state of the state of the state of the state of the state of the state of the state of the state of the state of the state of the state of the state of the state of the state of the state of the state of the state of the state of the state of the state of the state of the state of the state of the state of the state of the state of the state of the state of the state of the state of the state of the state of the state of the state of the state of the state of the state of the state of the state of the state of the state of the state of the state of the state of the state of the state of the state of the state of the state of the state of the state of the state of the state of the state of the state of the state of the state of the state of the state of the state of the state of the state of the state of the state of the state of the state of the state of the state of the state of the state of the state of the state of the state of the state of t	, no para ang ang ang ang ang ang ang ang ang an		an artisan samura samu, Asia mangrap kan makan sa
Citian Color	A description of the manufacture survey of the description of		The second of the second second second second second second second second second second second second second second second second second second second second second second second second second second second second second second second second second second second second second second second second second second second second second second second second second second second second second second second second second second second second second second second second second second second second second second second second second second second second second second second second second second second second second second second second second second second second second second second second second second second second second second second second second second second second second second second second second second second second second second second second second second second second second second second second second second second second second second second second second second second second second second second second second second second second second second second second second second second second second second second second second second second second second second second second second second second second second second second second second second second second second second second second second second second second second second second second second second second second second second second second second second second second second second second second second second second second second second second second second second second second second second second second second second second second second second second second second second second second second second second second second second second second second second second second second second second second second second second second second second second second second second second second second second second second second second second second second second second second second second second second second second second second second second second second second secon	
Operation of the state of the state of the state of the state of the state of the state of the state of the state of the state of the state of the state of the state of the state of the state of the state of the state of the state of the state of the state of the state of the state of the state of the state of the state of the state of the state of the state of the state of the state of the state of the state of the state of the state of the state of the state of the state of the state of the state of the state of the state of the state of the state of the state of the state of the state of the state of the state of the state of the state of the state of the state of the state of the state of the state of the state of the state of the state of the state of the state of the state of the state of the state of the state of the state of the state of the state of the state of the state of the state of the state of the state of the state of the state of the state of the state of the state of the state of the state of the state of the state of the state of the state of the state of the state of the state of the state of the state of the state of the state of the state of the state of the state of the state of the state of the state of the state of the state of the state of the state of the state of the state of the state of the state of the state of the state of the state of the state of the state of the state of the state of the state of the state of the state of the state of the state of the state of the state of the state of the state of the state of the state of the state of the state of the state of the state of the state of the state of the state of the state of the state of the state of the state of the state of the state of the state of the state of the state of the state of the state of the state of the state of the state of the state of the state of the state of the state of the state of the state of the state of the state of the state of the state of the state of the state of the state of the state of the s	gar, and y spacetime. I said and there are an artist to accommiss the basis, which is a said and the said and a said and a said and a said and a said and a said and a said and a said and a said to a said and the said and a said and a said and a said and a said and a said a said a said a said a said a said a said a said a said a said a said a said a said a said a said a said a said a said a said a said a said a said a said a said a said a said a said a said a said a said a said a said a said a said a said a said a said a said a said a said a said a said a said a said a said a said a said a said a said a said a said a said a said a said a said a said a said a said a said a said a said a said a said a said a said a said a said a said a said a said a said a said a said a said a said a said a said a said a said a said a said a said a said a said a said a said a said a said a said a said a said a said a said a said a said a said a said a said a said a said a said a said a said a said a said a said a said a said a said a said a said a said a said a said a said a said a said a said a said a said a said a said a said a said a said a said a said a said a said a said a said a said a said a said a said a said a said a said a said a said a said a said a said a said a said a said a said a said a said a said a said a said a said a said a said a said a said a said a said a said a said a said a said a said a said a said a said a said a said a said a said a said a said a said a said a said a said a said a said a said a said a said a said a said a said a said a said a said a said a said a said a said a said a said a said a said a said a said a said a said a said a said a said a said a said a said a said a said a said a said a said a said a said a said a said a said a said a said a said a said a said a said a said a said a said a said a said a said a said a said a said a said a said a said a said a said a said a said a said a said a said a said a said a said a said a said a said a said a said a said a said a said a said a said a s	and the same and the same and the same to be same as the same and the same and the same and the same and the same and the same and the same and the same and the same and the same and the same and the same and the same and the same and the same and the same and the same and the same and the same and the same and the same and the same and the same and the same and the same and the same and the same and the same and the same and the same and the same and the same and the same and the same and the same and the same and the same and the same and the same and the same and the same and the same and the same and the same and the same and the same and the same and the same and the same and the same and the same and the same and the same and the same and the same and the same and the same and the same and the same and the same and the same and the same and the same and the same and the same and the same and the same and the same and the same and the same and the same and the same and the same and the same and the same and the same and the same and the same and the same and the same and the same and the same and the same and the same and the same and the same and the same and the same and the same and the same and the same and the same and the same and the same and the same and the same and the same and the same and the same and the same and the same and the same and the same and the same and the same and the same and the same and the same and the same and the same and the same and the same and the same and the same and the same and the same and the same and the same and the same and the same and the same and the same and the same and the same and the same and the same and the same and the same and the same and the same and the same and the same and the same and the same and the same and the same and the same and the same and the same and the same and the same and the same and the same and the same and the same and the same and the same and the same and the same and the same and the same and the same and the same and the		
BANASTUS MEDIAN BELIEVEL CALLES ANNO PROCESS OF A PROCESS AND ANNO AND AND AND AND AND AND AND AND AND AND	and a state and or fare of the first on an arrive consequently assessed an arrival and the first of the first of the first of the first of the first of the first of the first of the first of the first of the first of the first of the first of the first of the first of the first of the first of the first of the first of the first of the first of the first of the first of the first of the first of the first of the first of the first of the first of the first of the first of the first of the first of the first of the first of the first of the first of the first of the first of the first of the first of the first of the first of the first of the first of the first of the first of the first of the first of the first of the first of the first of the first of the first of the first of the first of the first of the first of the first of the first of the first of the first of the first of the first of the first of the first of the first of the first of the first of the first of the first of the first of the first of the first of the first of the first of the first of the first of the first of the first of the first of the first of the first of the first of the first of the first of the first of the first of the first of the first of the first of the first of the first of the first of the first of the first of the first of the first of the first of the first of the first of the first of the first of the first of the first of the first of the first of the first of the first of the first of the first of the first of the first of the first of the first of the first of the first of the first of the first of the first of the first of the first of the first of the first of the first of the first of the first of the first of the first of the first of the first of the first of the first of the first of the first of the first of the first of the first of the first of the first of the first of the first of the first of the first of the first of the first of the first of the first of the first of the first of the first of the first		Land Communication of the Communication of Market Communication of the Communication of the Communication of the Communication of the Communication of the Communication of the Communication of the Communication of the Communication of the Communication of the Communication of the Communication of the Communication of the Communication of the Communication of the Communication of the Communication of the Communication of the Communication of the Communication of the Communication of the Communication of the Communication of the Communication of the Communication of the Communication of the Communication of the Communication of the Communication of the Communication of the Communication of the Communication of the Communication of the Communication of the Communication of the Communication of the Communication of the Communication of the Communication of the Communication of the Communication of the Communication of the Communication of the Communication of the Communication of the Communication of the Communication of the Communication of the Communication of the Communication of the Communication of the Communication of the Communication of the Communication of the Communication of the Communication of the Communication of the Communication of the Communication of the Communication of the Communication of the Communication of the Communication of the Communication of the Communication of the Communication of the Communication of the Communication of the Communication of the Communication of the Communication of the Communication of the Communication of the Communication of the Communication of the Communication of the Communication of the Communication of the Communication of the Communication of the Communication of the Communication of the Communication of the Communication of the Communication of the Communication of the Communication of the Communication of the Communication of the Communication of the Communication of the Communication of the Communication of the Communication of the Communication of the C	
CHENCHER ALD DECEMBERS	, we usually connections in the contract theory by every finite to the function of the contract the contract to the function of the contract to the contract to the contract to the contract to the contract to the contract to the contract to the contract to the contract to the contract to the contract to the contract to the contract to the contract to the contract to the contract to the contract to the contract to the contract to the contract to the contract to the contract to the contract to the contract to the contract to the contract to the contract to the contract to the contract to the contract to the contract to the contract to the contract to the contract to the contract to the contract to the contract to the contract to the contract to the contract to the contract to the contract to the contract to the contract to the contract to the contract to the contract to the contract to the contract to the contract to the contract to the contract to the contract to the contract to the contract to the contract to the contract to the contract to the contract to the contract to the contract to the contract to the contract to the contract to the contract to the contract to the contract to the contract to the contract to the contract to the contract to the contract to the contract to the contract to the contract to the contract to the contract to the contract to the contract to the contract to the contract to the contract to the contract to the contract to the contract to the contract to the contract to the contract to the contract to the contract to the contract to the contract to the contract to the contract to the contract to the contract to the contract to the contract to the contract to the contract to the contract to the contract to the contract to the contract to the contract to the contract to the contract to the contract to the contract to the contract to the contract to the contract to the contract to the contract to the contract to the contract to the contract to the contract to the contract to the contract t	The second contract of the second contract of the second contract of the second contract of the second contract of the second contract of the second contract of the second contract of the second contract of the second contract of the second contract of the second contract of the second contract of the second contract of the second contract of the second contract of the second contract of the second contract of the second contract of the second contract of the second contract of the second contract of the second contract of the second contract of the second contract of the second contract of the second contract of the second contract of the second contract of the second contract of the second contract of the second contract of the second contract of the second contract of the second contract of the second contract of the second contract of the second contract of the second contract of the second contract of the second contract of the second contract of the second contract of the second contract of the second contract of the second contract of the second contract of the second contract of the second contract of the second contract of the second contract of the second contract of the second contract of the second contract of the second contract of the second contract of the second contract of the second contract of the second contract of the second contract of the second contract of the second contract of the second contract of the second contract of the second contract of the second contract of the second contract of the second contract of the second contract of the second contract of the second contract of the second contract of the second contract of the second contract of the second contract of the second contract of the second contract of the second contract of the second contract of the second contract of the second contract of the second contract of the second contract of the second contract of the second contract of the second contract of the second contract of the second contract of the second contract of	676 0	
называния по на применя в под 190 г. Постава по на применя на применя на применя по на применя по на применя п В применя применя применя по применя применя применя применя применя применя применя применя по на применя применя применя применя применя применя применя применя применя применя применя применя применя применя применя применя применя применя применя применя применя применя применя применя применя применя применя применя применя применя применя применя применя применя применя применя применя применя применя применя применя применя применя применя применя применя применя применя применя применя применя применя применя применя применя применя применя применя применя применя применя применя применя применя применя применя применя применя применя применя применя применя применя применя применя применя применя применя применя применя применя применя применя применя применя применя применя применя применя применя применя применя применя применя применя применя применя применя применя применя применя применя применя применя применя применя применя применя применя применя применя применя применя применя применя применя применя применя применя применя применя применя применя применя применя применя применя применя применя применя применя применя применя применя применя применя применя применя применя применя применя применя применя применя применя применя применя применя применя применя применя применя применя применя применя применя применя применя применя применя применя применя применя применя применя применя применя применя применя применя применя применя применя применя применя применя применя применя применя применя применя применя применя применя применя применя применя применя применя применя применя применя применя применя применя применя применя применя применя применя применя применя применя применя применя применя применя применя применя применя применя применя применя применя применя применя применя применя применя применя применя применя применя применя применя применя применя применя применя при	25.85	615.75 63.10	616.0 225.0	
Men's ET Uniforms Total	20.85 26.85	678.85		AL TO ALM VEST ON THE
Exp. Temporary processing the first the second of the second of the second of the second of the second of the second of the second of the second of the second of the second of the second of the second of the second of the second of the second of the second of the second of the second of the second of the second of the second of the second of the second of the second of the second of the second of the second of the second of the second of the second of the second of the second of the second of the second of the second of the second of the second of the second of the second of the second of the second of the second of the second of the second of the second of the second of the second of the second of the second of the second of the second of the second of the second of the second of the second of the second of the second of the second of the second of the second of the second of the second of the second of the second of the second of the second of the second of the second of the second of the second of the second of the second of the second of the second of the second of the second of the second of the second of the second of the second of the second of the second of the second of the second of the second of the second of the second of the second of the second of the second of the second of the second of the second of the second of the second of the second of the second of the second of the second of the second of the second of the second of the second of the second of the second of the second of the second of the second of the second of the second of the second of the second of the second of the second of the second of the second of the second of the second of the second of the second of the second of the second of the second of the second of the second of the second of the second of the second of the second of the second of the second of the second of the second of the second of the second of the second of the second of the second of the second of the second of the second of the second of the second of the seco		are agains is some record delete program in terms in the term in the second of the contract of the contract of the contract of the contract of the contract of the contract of the contract of the contract of the contract of the contract of the contract of the contract of the contract of the contract of the contract of the contract of the contract of the contract of the contract of the contract of the contract of the contract of the contract of the contract of the contract of the contract of the contract of the contract of the contract of the contract of the contract of the contract of the contract of the contract of the contract of the contract of the contract of the contract of the contract of the contract of the contract of the contract of the contract of the contract of the contract of the contract of the contract of the contract of the contract of the contract of the contract of the contract of the contract of the contract of the contract of the contract of the contract of the contract of the contract of the contract of the contract of the contract of the contract of the contract of the contract of the contract of the contract of the contract of the contract of the contract of the contract of the contract of the contract of the contract of the contract of the contract of the contract of the contract of the contract of the contract of the contract of the contract of the contract of the contract of the contract of the contract of the contract of the contract of the contract of the contract of the contract of the contract of the contract of the contract of the contract of the contract of the contract of the contract of the contract of the contract of the contract of the contract of the contract of the contract of the contract of the contract of the contract of the contract of the contract of the contract of the contract of the contract of the contract of the contract of the contract of the contract of the contract of the contract of the contract of the contract of the contract of the contract of the contract o	***	
COMPO TOTAL DISEUDICAMENTO	3 372 01	12.977.88	3 53 656 0	3,432.
C 10 C 2 de la company de la company de la company de la company de la company de la company de la company de la company de la company de la company de la company de la company de la company de la company de la company de la company de la company de la company de la company de la company de la company de la company de la company de la company de la company de la company de la company de la company de la company de la company de la company de la company de la company de la company de la company de la company de la company de la company de la company de la company de la company de la company de la company de la company de la company de la company de la company de la company de la company de la company de la company de la company de la company de la company de la company de la company de la company de la company de la company de la company de la company de la company de la company de la company de la company de la company de la company de la company de la company de la company de la company de la company de la company de la company de la company de la company de la company de la company de la company de la company de la company de la company de la company de la company de la company de la company de la company de la company de la company de la company de la company de la company de la company de la company de la company de la company de la company de la company de la company de la company de la company de la company de la company de la company de la company de la company de la company de la company de la company de la company de la company de la company de la company de la company de la company de la company de la company de la company de la company de la company de la company de la company de la company de la company de la company de la company de la company de la company de la company de la company de la company de la company de la company de la company de la company de la company de la company de la company de la company de la company de la company de la company de la company de la company de la company de la c			ar ann y deisione de réalteurs au mais le leur autre de la seur de la seur de la seur de la seur de la seur de Année de la seur de la seur de la seur de la seur de la seur de la seur de la seur de la seur de la seur de la	The Charles of the Control of the Control of the Control of the Control of the Control of the Control of the Control of the Control of the Control of the Control of the Control of the Control of the Control of the Control of the Control of the Control of the Control of the Control of the Control of the Control of the Control of the Control of the Control of the Control of the Control of the Control of the Control of the Control of the Control of the Control of the Control of the Control of the Control of the Control of the Control of the Control of the Control of the Control of the Control of the Control of the Control of the Control of the Control of the Control of the Control of the Control of the Control of the Control of the Control of the Control of the Control of the Control of the Control of the Control of the Control of the Control of the Control of the Control of the Control of the Control of the Control of the Control of the Control of the Control of the Control of the Control of the Control of the Control of the Control of the Control of the Control of the Control of the Control of the Control of the Control of the Control of the Control of the Control of the Control of the Control of the Control of the Control of the Control of the Control of the Control of the Control of the Control of the Control of the Control of the Control of the Control of the Control of the Control of the Control of the Control of the Control of the Control of the Control of the Control of the Control of the Control of the Control of the Control of the Control of the Control of the Control of the Control of the Control of the Control of the Control of the Control of the Control of the Control of the Control of the Control of the Control of the Control of the Control of the Control of the Control of the Control of the Control of the Control of the Control of the Control of the Control of the Control of the Control of the Control of the Control of the Control of the Control of the Control of the Control of the Control of the Co

#### ELFANE EDUCTIONAL SOCIETY, TIC. CHILDREN'S DEFARETER Farch, 1973

HERENE A

Number of Old Tases Investigated	356
inder of Children Involved in Old Cases	63. 5 80.
Total Number of Den and Loner Thyolved	47
Total Number of Varnings Issued	3.
Total Number of Parilles Given Energency Peliof assisting 75 children and 45 adults.	36
Cotal Purbor of Reformals	9
LEGURE OF NEW CASES	
Restitute Cixcurstances	31
Flleged Child Seglect	2
1000 00126	3
ிழார்து நாட்டு இரிர்ந்து இரா <b>ு ம</b> ன்னம் வலையை வலையை வலையை வலையை வலையை வலையை வலையாக வலையாக வலையாக வலையாக வலையாக வ	J

Humane Educational Society, Inc. COUNTY 212 NORTH HIGHLAND PARK AVENUE 19 71 and Estimoto For March April 19 71 YEARLY BUDGET LAST MONTH EL TIMATE THIS MONTH TOTAL TO DATE RECAPITULATION 3,823.91 4,031.09 2,418.62 Cash Belance of Differ, Beginning of Period Income Other Than United Fund 3,164.83 14,383.17 51,135.00 . 581.33 Appropriation from United Fund TOTAL INCOME 7,195,92 16,801,79 8,405.24 3,372,01 12,977,88 .432.44 EXPENDITURES Cash Balance of Maffett, End of Feriod 3,823.91 4,972.80 3,823.91 RECEIPTS APPPROPRIATIONS 3,999.99 16,000.00 1,333.33 1,333.33 OTHER INCOME Dog Yeg Seies 1,260.50 8,872.00 29,000.00 2,700.00 722.50 3.000.00 368.00 1.800.00 Shelter Board 340.00 339.00 Animals Adopted 184.00 160.00 Pound Fees 190.50 1,200.00 48.00 48.00 Miscellencous and Refunds 230.18 135.00 Balanso First of Ferial 3,823.91 4.031.09 2.418.62 SUD-TOTAL - AGENCY INCOME 7.195.92 16.801.79 51.135.00 8.405.24 United Fund Alleation GRAND TOTAL RECEIPTS 7,195,92 16,801.79 51.135.00 8,405.24 TAG DESCRIPTION Rogular Tags at \$ 2.00 Each 628 8,864,00 29,000.00 2,700.00 1,256,00 Replacement Tegs at \$ .50 Ecch 8,00 Complimentary Yags Missing Tags TOTAL TAGS 1,260.50 8,872.00

· CCUNTY = PAGE 2				
Supplied the supplied the supplied to the supplied to the supplied to the supplied to the supplied to the supplied to the supplied to the supplied to the supplied to the supplied to the supplied to the supplied to the supplied to the supplied to the supplied to the supplied to the supplied to the supplied to the supplied to the supplied to the supplied to the supplied to the supplied to the supplied to the supplied to the supplied to the supplied to the supplied to the supplied to the supplied to the supplied to the supplied to the supplied to the supplied to the supplied to the supplied to the supplied to the supplied to the supplied to the supplied to the supplied to the supplied to the supplied to the supplied to the supplied to the supplied to the supplied to the supplied to the supplied to the supplied to the supplied to the supplied to the supplied to the supplied to the supplied to the supplied to the supplied to the supplied to the supplied to the supplied to the supplied to the supplied to the supplied to the supplied to the supplied to the supplied to the supplied to the supplied to the supplied to the supplied to the supplied to the supplied to the supplied to the supplied to the supplied to the supplied to the supplied to the supplied to the supplied to the supplied to the supplied to the supplied to the supplied to the supplied to the supplied to the supplied to the supplied to the supplied to the supplied to the supplied to the supplied to the supplied to the supplied to the supplied to the supplied to the supplied to the supplied to the supplied to the supplied to the supplied to the supplied to the supplied to the supplied to the supplied to the supplied to the supplied to the supplied to the supplied to the supplied to the supplied to the supplied to the supplied to the supplied to the supplied to the supplied to the supplied to the supplied to the supplied to the supplied to the supplied to the supplied to the supplied to the supplied to the supplied to the supplied to the supplied to the supp		* * * * * * * * * * * * * * * * * * *	A STATE OF THE STATE OF THE STATE OF THE STATE OF THE STATE OF THE STATE OF THE STATE OF THE STATE OF THE STATE OF THE STATE OF THE STATE OF THE STATE OF THE STATE OF THE STATE OF THE STATE OF THE STATE OF THE STATE OF THE STATE OF THE STATE OF THE STATE OF THE STATE OF THE STATE OF THE STATE OF THE STATE OF THE STATE OF THE STATE OF THE STATE OF THE STATE OF THE STATE OF THE STATE OF THE STATE OF THE STATE OF THE STATE OF THE STATE OF THE STATE OF THE STATE OF THE STATE OF THE STATE OF THE STATE OF THE STATE OF THE STATE OF THE STATE OF THE STATE OF THE STATE OF THE STATE OF THE STATE OF THE STATE OF THE STATE OF THE STATE OF THE STATE OF THE STATE OF THE STATE OF THE STATE OF THE STATE OF THE STATE OF THE STATE OF THE STATE OF THE STATE OF THE STATE OF THE STATE OF THE STATE OF THE STATE OF THE STATE OF THE STATE OF THE STATE OF THE STATE OF THE STATE OF THE STATE OF THE STATE OF THE STATE OF THE STATE OF THE STATE OF THE STATE OF THE STATE OF THE STATE OF THE STATE OF THE STATE OF THE STATE OF THE STATE OF THE STATE OF THE STATE OF THE STATE OF THE STATE OF THE STATE OF THE STATE OF THE STATE OF THE STATE OF THE STATE OF THE STATE OF THE STATE OF THE STATE OF THE STATE OF THE STATE OF THE STATE OF THE STATE OF THE STATE OF THE STATE OF THE STATE OF THE STATE OF THE STATE OF THE STATE OF THE STATE OF THE STATE OF THE STATE OF THE STATE OF THE STATE OF THE STATE OF THE STATE OF THE STATE OF THE STATE OF THE STATE OF THE STATE OF THE STATE OF THE STATE OF THE STATE OF THE STATE OF THE STATE OF THE STATE OF THE STATE OF THE STATE OF THE STATE OF THE STATE OF THE STATE OF THE STATE OF THE STATE OF THE STATE OF THE STATE OF THE STATE OF THE STATE OF THE STATE OF THE STATE OF THE STATE OF THE STATE OF THE STATE OF THE STATE OF THE STATE OF THE STATE OF THE STATE OF THE STATE OF THE STATE OF THE STATE OF THE STATE OF THE STATE OF THE STATE OF THE STATE OF THE STATE OF THE STATE OF THE STATE OF THE STATE OF THE STATE OF THE STATE OF THE STATE OF THE STATE OF THE STATE OF THE STATE OF THE STATE OF THE STATE OF THE STA	
and the second of the second of the second of the second of the second of the second of the second of the second of the second of the second of the second of the second of the second of the second of the second of the second of the second of the second of the second of the second of the second of the second of the second of the second of the second of the second of the second of the second of the second of the second of the second of the second of the second of the second of the second of the second of the second of the second of the second of the second of the second of the second of the second of the second of the second of the second of the second of the second of the second of the second of the second of the second of the second of the second of the second of the second of the second of the second of the second of the second of the second of the second of the second of the second of the second of the second of the second of the second of the second of the second of the second of the second of the second of the second of the second of the second of the second of the second of the second of the second of the second of the second of the second of the second of the second of the second of the second of the second of the second of the second of the second of the second of the second of the second of the second of the second of the second of the second of the second of the second of the second of the second of the second of the second of the second of the second of the second of the second of the second of the second of the second of the second of the second of the second of the second of the second of the second of the second of the second of the second of the second of the second of the second of the second of the second of the second of the second of the second of the second of the second of the second of the second of the second of the second of the second of the second of the second of the second of the second of the second of the second of the second of the second of the second of the second of the second o	e ave avi e e e e e e e e e e e e e e e e e e e			
CERTAIN CONTRACTOR OF THE CONTRACTOR OF THE CONTRACTOR OF THE CONTRACTOR OF THE CONTRACTOR OF THE CONTRACTOR OF THE CONTRACTOR OF THE CONTRACTOR OF THE CONTRACTOR OF THE CONTRACTOR OF THE CONTRACTOR OF THE CONTRACTOR OF THE CONTRACTOR OF THE CONTRACTOR OF THE CONTRACTOR OF THE CONTRACTOR OF THE CONTRACTOR OF THE CONTRACTOR OF THE CONTRACTOR OF THE CONTRACTOR OF THE CONTRACTOR OF THE CONTRACTOR OF THE CONTRACTOR OF THE CONTRACTOR OF THE CONTRACTOR OF THE CONTRACTOR OF THE CONTRACTOR OF THE CONTRACTOR OF THE CONTRACTOR OF THE CONTRACTOR OF THE CONTRACTOR OF THE CONTRACTOR OF THE CONTRACTOR OF THE CONTRACTOR OF THE CONTRACTOR OF THE CONTRACTOR OF THE CONTRACTOR OF THE CONTRACTOR OF THE CONTRACTOR OF THE CONTRACTOR OF THE CONTRACTOR OF THE CONTRACTOR OF THE CONTRACTOR OF THE CONTRACTOR OF THE CONTRACTOR OF THE CONTRACTOR OF THE CONTRACTOR OF THE CONTRACTOR OF THE CONTRACTOR OF THE CONTRACTOR OF THE CONTRACTOR OF THE CONTRACTOR OF THE CONTRACTOR OF THE CONTRACTOR OF THE CONTRACTOR OF THE CONTRACTOR OF THE CONTRACTOR OF THE CONTRACTOR OF THE CONTRACTOR OF THE CONTRACTOR OF THE CONTRACTOR OF THE CONTRACTOR OF THE CONTRACTOR OF THE CONTRACTOR OF THE CONTRACTOR OF THE CONTRACTOR OF THE CONTRACTOR OF THE CONTRACTOR OF THE CONTRACTOR OF THE CONTRACTOR OF THE CONTRACTOR OF THE CONTRACTOR OF THE CONTRACTOR OF THE CONTRACTOR OF THE CONTRACTOR OF THE CONTRACTOR OF THE CONTRACTOR OF THE CONTRACTOR OF THE CONTRACTOR OF THE CONTRACTOR OF THE CONTRACTOR OF THE CONTRACTOR OF THE CONTRACTOR OF THE CONTRACTOR OF THE CONTRACTOR OF THE CONTRACTOR OF THE CONTRACTOR OF THE CONTRACTOR OF THE CONTRACTOR OF THE CONTRACTOR OF THE CONTRACTOR OF THE CONTRACTOR OF THE CONTRACTOR OF THE CONTRACTOR OF THE CONTRACTOR OF THE CONTRACTOR OF THE CONTRACTOR OF THE CONTRACTOR OF THE CONTRACTOR OF THE CONTRACTOR OF THE CONTRACTOR OF THE CONTRACTOR OF THE CONTRACTOR OF THE CONTRACTOR OF THE CONTRACTOR OF THE CONTRACTOR OF THE CONTRACTOR OF THE CONTRACTOR OF THE CONTRACTOR OF THE CONTRACTOR OF THE CONTRACTOR OF THE CONTRACTOR OF THE CONTRACTOR OF THE CONT	-	weed to accept the state of the state of the state of the state of the state of the state of the state of the state of the state of the state of the state of the state of the state of the state of the state of the state of the state of the state of the state of the state of the state of the state of the state of the state of the state of the state of the state of the state of the state of the state of the state of the state of the state of the state of the state of the state of the state of the state of the state of the state of the state of the state of the state of the state of the state of the state of the state of the state of the state of the state of the state of the state of the state of the state of the state of the state of the state of the state of the state of the state of the state of the state of the state of the state of the state of the state of the state of the state of the state of the state of the state of the state of the state of the state of the state of the state of the state of the state of the state of the state of the state of the state of the state of the state of the state of the state of the state of the state of the state of the state of the state of the state of the state of the state of the state of the state of the state of the state of the state of the state of the state of the state of the state of the state of the state of the state of the state of the state of the state of the state of the state of the state of the state of the state of the state of the state of the state of the state of the state of the state of the state of the state of the state of the state of the state of the state of the state of the state of the state of the state of the state of the state of the state of the state of the state of the state of the state of the state of the state of the state of the state of the state of the state of the state of the state of the state of the state of the state of the state of the state of the state of the state of the state of the state of the state of the state of the		TENER OF ANY CONTRACT OF THE CONTRACT OF THE CONTRACT OF THE CONTRACT OF THE CONTRACT OF THE CONTRACT OF THE CONTRACT OF THE CONTRACT OF THE CONTRACT OF THE CONTRACT OF THE CONTRACT OF THE CONTRACT OF THE CONTRACT OF THE CONTRACT OF THE CONTRACT OF THE CONTRACT OF THE CONTRACT OF THE CONTRACT OF THE CONTRACT OF THE CONTRACT OF THE CONTRACT OF THE CONTRACT OF THE CONTRACT OF THE CONTRACT OF THE CONTRACT OF THE CONTRACT OF THE CONTRACT OF THE CONTRACT OF THE CONTRACT OF THE CONTRACT OF THE CONTRACT OF THE CONTRACT OF THE CONTRACT OF THE CONTRACT OF THE CONTRACT OF THE CONTRACT OF THE CONTRACT OF THE CONTRACT OF THE CONTRACT OF THE CONTRACT OF THE CONTRACT OF THE CONTRACT OF THE CONTRACT OF THE CONTRACT OF THE CONTRACT OF THE CONTRACT OF THE CONTRACT OF THE CONTRACT OF THE CONTRACT OF THE CONTRACT OF THE CONTRACT OF THE CONTRACT OF THE CONTRACT OF THE CONTRACT OF THE CONTRACT OF THE CONTRACT OF THE CONTRACT OF THE CONTRACT OF THE CONTRACT OF THE CONTRACT OF THE CONTRACT OF THE CONTRACT OF THE CONTRACT OF THE CONTRACT OF THE CONTRACT OF THE CONTRACT OF THE CONTRACT OF THE CONTRACT OF THE CONTRACT OF THE CONTRACT OF THE CONTRACT OF THE CONTRACT OF THE CONTRACT OF THE CONTRACT OF THE CONTRACT OF THE CONTRACT OF THE CONTRACT OF THE CONTRACT OF THE CONTRACT OF THE CONTRACT OF THE CONTRACT OF THE CONTRACT OF THE CONTRACT OF THE CONTRACT OF THE CONTRACT OF THE CONTRACT OF THE CONTRACT OF THE CONTRACT OF THE CONTRACT OF THE CONTRACT OF THE CONTRACT OF THE CONTRACT OF THE CONTRACT OF THE CONTRACT OF THE CONTRACT OF THE CONTRACT OF THE CONTRACT OF THE CONTRACT OF THE CONTRACT OF THE CONTRACT OF THE CONTRACT OF THE CONTRACT OF THE CONTRACT OF THE CONTRACT OF THE CONTRACT OF THE CONTRACT OF THE CONTRACT OF THE CONTRACT OF THE CONTRACT OF THE CONTRACT OF THE CONTRACT OF THE CONTRACT OF THE CONTRACT OF THE CONTRACT OF THE CONTRACT OF THE CONTRACT OF THE CONTRACT OF THE CONTRACT OF THE CONTRACT OF THE CONTRACT OF THE CONTRACT OF THE CONTRACT OF THE CONTRACT OF THE CONTRACT OF THE CONTRACT OF THE CONTRACT OF THE CONTRACT OF THE C
Frosenional Salaries	2 965 00	0 004 44	40 560 00	2,965.00
Refroment Fund	26 50		1 000 00	36.58
FOIAL	36.28	0 223 10	47 550 00	3,001.58
C SECRETARIO SECRETARIO CONTROL DE PROGRAMA CONTROL MANTON MANTON CONTROL DE SECRETARIO CONTROL DE CONTROL DE CONTROL DE CONTROL DE CONTROL DE CONTROL DE CONTROL DE CONTROL DE CONTROL DE CONTROL DE CONTROL DE CONTROL DE CONTROL DE CONTROL DE CONTROL DE CONTROL DE CONTROL DE CONTROL DE CONTROL DE CONTROL DE CONTROL DE CONTROL DE CONTROL DE CONTROL DE CONTROL DE CONTROL DE CONTROL DE CONTROL DE CONTROL DE CONTROL DE CONTROL DE CONTROL DE CONTROL DE CONTROL DE CONTROL DE CONTROL DE CONTROL DE CONTROL DE CONTROL DE CONTROL DE CONTROL DE CONTROL DE CONTROL DE CONTROL DE CONTROL DE CONTROL DE CONTROL DE CONTROL DE CONTROL DE CONTROL DE CONTROL DE CONTROL DE CONTROL DE CONTROL DE CONTROL DE CONTROL DE CONTROL DE CONTROL DE CONTROL DE CONTROL DE CONTROL DE CONTROL DE CONTROL DE CONTROL DE CONTROL DE CONTROL DE CONTROL DE CONTROL DE CONTROL DE CONTROL DE CONTROL DE CONTROL DE CONTROL DE CONTROL DE CONTROL DE CONTROL DE CONTROL DE CONTROL DE CONTROL DE CONTROL DE CONTROL DE CONTROL DE CONTROL DE CONTROL DE CONTROL DE CONTROL DE CONTROL DE CONTROL DE CONTROL DE CONTROL DE CONTROL DE CONTROL DE CONTROL DE CONTROL DE CONTROL DE CONTROL DE CONTROL DE CONTROL DE CONTROL DE CONTROL DE CONTROL DE CONTROL DE CONTROL DE CONTROL DE CONTROL DE CONTROL DE CONTROL DE CONTROL DE CONTROL DE CONTROL DE CONTROL DE CONTROL DE CONTROL DE CONTROL DE CONTROL DE CONTROL DE CONTROL DE CONTROL DE CONTROL DE CONTROL DE CONTROL DE CONTROL DE CONTROL DE CONTROL DE CONTROL DE CONTROL DE CONTROL DE CONTROL DE CONTROL DE CONTROL DE CONTROL DE CONTROL DE CONTROL DE CONTROL DE CONTROL DE CONTROL DE CONTROL DE CONTROL DE CONTROL DE CONTROL DE CONTROL DE CONTROL DE CONTROL DE CONTROL DE CONTROL DE CONTROL DE CONTROL DE CONTROL DE CONTROL DE CONTROL DE CONTROL DE CONTROL DE CONTROL DE CONTROL DE CONTROL DE CONTROL DE CONTROL DE CONTROL DE CONTROL DE CONTROL DE CONTROL DE CONTROL DE CONTROL DE CONTROL DE CONTROL DE CONTROL DE CONTROL DE CONTROL DE CONTROL DE CONTROL DE CONTROL DE CONTROL DE CONTROL DE CONTROL DE CONTROL DE CONTROL DE CONTROL DE CONTROL DE	علادما اللاوانسا		1477-22000000	was restablished to the
Construction on Contraction (American Institution Construction Constru	т- запрежене стопительный для принцента			ed, nowen described
C) PREST (TREATMENT STORM AND AN ADDRESS AND ADDRESS OF STREET AND ADDRESS OF ADDRESS OF ADDRESS OF ADDRESS OF ADDRESS OF ADDRESS OF ADDRESS OF ADDRESS OF ADDRESS OF ADDRESS OF ADDRESS OF ADDRESS OF ADDRESS OF ADDRESS OF ADDRESS OF ADDRESS OF ADDRESS OF ADDRESS OF ADDRESS OF ADDRESS OF ADDRESS OF ADDRESS OF ADDRESS OF ADDRESS OF ADDRESS OF ADDRESS OF ADDRESS OF ADDRESS OF ADDRESS OF ADDRESS OF ADDRESS OF ADDRESS OF ADDRESS OF ADDRESS OF ADDRESS OF ADDRESS OF ADDRESS OF ADDRESS OF ADDRESS OF ADDRESS OF ADDRESS OF ADDRESS OF ADDRESS OF ADDRESS OF ADDRESS OF ADDRESS OF ADDRESS OF ADDRESS OF ADDRESS OF ADDRESS OF ADDRESS OF ADDRESS OF ADDRESS OF ADDRESS OF ADDRESS OF ADDRESS OF ADDRESS OF ADDRESS OF ADDRESS OF ADDRESS OF ADDRESS OF ADDRESS OF ADDRESS OF ADDRESS OF ADDRESS OF ADDRESS OF ADDRESS OF ADDRESS OF ADDRESS OF ADDRESS OF ADDRESS OF ADDRESS OF ADDRESS OF ADDRESS OF ADDRESS OF ADDRESS OF ADDRESS OF ADDRESS OF ADDRESS OF ADDRESS OF ADDRESS OF ADDRESS OF ADDRESS OF ADDRESS OF ADDRESS OF ADDRESS OF ADDRESS OF ADDRESS OF ADDRESS OF ADDRESS OF ADDRESS OF ADDRESS OF ADDRESS OF ADDRESS OF ADDRESS OF ADDRESS OF ADDRESS OF ADDRESS OF ADDRESS OF ADDRESS OF ADDRESS OF ADDRESS OF ADDRESS OF ADDRESS OF ADDRESS OF ADDRESS OF ADDRESS OF ADDRESS OF ADDRESS OF ADDRESS OF ADDRESS OF ADDRESS OF ADDRESS OF ADDRESS OF ADDRESS OF ADDRESS OF ADDRESS OF ADDRESS OF ADDRESS OF ADDRESS OF ADDRESS OF ADDRESS OF ADDRESS OF ADDRESS OF ADDRESS OF ADDRESS OF ADDRESS OF ADDRESS OF ADDRESS OF ADDRESS OF ADDRESS OF ADDRESS OF ADDRESS OF ADDRESS OF ADDRESS OF ADDRESS OF ADDRESS OF ADDRESS OF ADDRESS OF ADDRESS OF ADDRESS OF ADDRESS OF ADDRESS OF ADDRESS OF ADDRESS OF ADDRESS OF ADDRESS OF ADDRESS OF ADDRESS OF ADDRESS OF ADDRESS OF ADDRESS OF ADDRESS OF ADDRESS OF ADDRESS OF ADDRESS OF ADDRESS OF ADDRESS OF ADDRESS OF ADDRESS OF ADDRESS OF ADDRESS OF ADDRESS OF ADDRESS OF ADDRESS OF ADDRESS OF ADDRESS OF ADDRESS OF ADDRESS OF ADDRESS OF ADDRESS OF ADDRESS OF ADDRESS OF ADDRESS OF ADDRESS OF ADDRESS OF ADDRESS OF ADDRESS OF ADDRESS OF ADDRESS OF			CORRECT THE STREET, AND ROOM	
SERVICE AND SUPFLIES	C attent appear of the Estimation of the Season Co.	amen's, resident proposition and with	NAMES AND DESCRIPTIONS OF THE	ಡ, ರವರು ವಾಯಂತರಾದಿ ಅನ್ನೂ ಜಾತಿ
Telephone and Telegraph	25.89	67.38	270.00	26.00
Frinting and Stationery	and the second of the second of the second of the second of the second of the second of the second of the second of the second of the second of the second of the second of the second of the second of the second of the second of the second of the second of the second of the second of the second of the second of the second of the second of the second of the second of the second of the second of the second of the second of the second of the second of the second of the second of the second of the second of the second of the second of the second of the second of the second of the second of the second of the second of the second of the second of the second of the second of the second of the second of the second of the second of the second of the second of the second of the second of the second of the second of the second of the second of the second of the second of the second of the second of the second of the second of the second of the second of the second of the second of the second of the second of the second of the second of the second of the second of the second of the second of the second of the second of the second of the second of the second of the second of the second of the second of the second of the second of the second of the second of the second of the second of the second of the second of the second of the second of the second of the second of the second of the second of the second of the second of the second of the second of the second of the second of the second of the second of the second of the second of the second of the second of the second of the second of the second of the second of the second of the second of the second of the second of the second of the second of the second of the second of the second of the second of the second of the second of the second of the second of the second of the second of the second of the second of the second of the second of the second of the second of the second of the second of the second of the second of the second of the second of the second of the second o	184.87	800.00	15.25
Росково	5.68	20.04	55.00	THE RESIDENCE OF THE PARTY OF THE PARTY OF THE PARTY OF THE PARTY OF THE PARTY OF THE PARTY OF THE PARTY OF THE PARTY OF THE PARTY OF THE PARTY OF THE PARTY OF THE PARTY OF THE PARTY OF THE PARTY OF THE PARTY OF THE PARTY OF THE PARTY OF THE PARTY OF THE PARTY OF THE PARTY OF THE PARTY OF THE PARTY OF THE PARTY OF THE PARTY OF THE PARTY OF THE PARTY OF THE PARTY OF THE PARTY OF THE PARTY OF THE PARTY OF THE PARTY OF THE PARTY OF THE PARTY OF THE PARTY OF THE PARTY OF THE PARTY OF THE PARTY OF THE PARTY OF THE PARTY OF THE PARTY OF THE PARTY OF THE PARTY OF THE PARTY OF THE PARTY OF THE PARTY OF THE PARTY OF THE PARTY OF THE PARTY OF THE PARTY OF THE PARTY OF THE PARTY OF THE PARTY OF THE PARTY OF THE PARTY OF THE PARTY OF THE PARTY OF THE PARTY OF THE PARTY OF THE PARTY OF THE PARTY OF THE PARTY OF THE PARTY OF THE PARTY OF THE PARTY OF THE PARTY OF THE PARTY OF THE PARTY OF THE PARTY OF THE PARTY OF THE PARTY OF THE PARTY OF THE PARTY OF THE PARTY OF THE PARTY OF THE PARTY OF THE PARTY OF THE PARTY OF THE PARTY OF THE PARTY OF THE PARTY OF THE PARTY OF THE PARTY OF THE PARTY OF THE PARTY OF THE PARTY OF THE PARTY OF THE PARTY OF THE PARTY OF THE PARTY OF THE PARTY OF THE PARTY OF THE PARTY OF THE PARTY OF THE PARTY OF THE PARTY OF THE PARTY OF THE PARTY OF THE PARTY OF THE PARTY OF THE PARTY OF THE PARTY OF THE PARTY OF THE PARTY OF THE PARTY OF THE PARTY OF THE PARTY OF THE PARTY OF THE PARTY OF THE PARTY OF THE PARTY OF THE PARTY OF THE PARTY OF THE PARTY OF THE PARTY OF THE PARTY OF THE PARTY OF THE PARTY OF THE PARTY OF THE PARTY OF THE PARTY OF THE PARTY OF THE PARTY OF THE PARTY OF THE PARTY OF THE PARTY OF THE PARTY OF THE PARTY OF THE PARTY OF THE PARTY OF THE PARTY OF THE PARTY OF THE PARTY OF THE PARTY OF THE PARTY OF THE PARTY OF THE PARTY OF THE PARTY OF THE PARTY OF THE PARTY OF THE PARTY OF THE PARTY OF THE PARTY OF THE PARTY OF THE PARTY OF THE PARTY OF THE PARTY OF THE PARTY OF THE PARTY OF THE PARTY OF THE PARTY OF THE PARTY OF THE PARTY OF THE PARTY OF THE PARTY OF THE PARTY OF THE PARTY OF T
Other Office Supplies			50 00	
Auto Excess 90	16.88	60.12	50 00 350.00 <b>2.1</b> 00.00	20.00 150.0J
улет. Епретво	24,49	616.28	2.100.00	150.00
TOTAL	73.94	720 10	3,625.00	211.25
Labora of Proposition was not the event of the Commission of the Commission of the Commission of the Commission of the Commission of the Commission of the Commission of the Commission of the Commission of the Commission of the Commission of the Commission of the Commission of the Commission of the Commission of the Commission of the Commission of the Commission of the Commission of the Commission of the Commission of the Commission of the Commission of the Commission of the Commission of the Commission of the Commission of the Commission of the Commission of the Commission of the Commission of the Commission of the Commission of the Commission of the Commission of the Commission of the Commission of the Commission of the Commission of the Commission of the Commission of the Commission of the Commission of the Commission of the Commission of the Commission of the Commission of the Commission of the Commission of the Commission of the Commission of the Commission of the Commission of the Commission of the Commission of the Commission of the Commission of the Commission of the Commission of the Commission of the Commission of the Commission of the Commission of the Commission of the Commission of the Commission of the Commission of the Commission of the Commission of the Commission of the Commission of the Commission of the Commission of the Commission of the Commission of the Commission of the Commission of the Commission of the Commission of the Commission of the Commission of the Commission of the Commission of the Commission of the Commission of the Commission of the Commission of the Commission of the Commission of the Commission of the Commission of the Commission of the Commission of the Commission of the Commission of the Commission of the Commission of the Commission of the Commission of the Commission of the Commission of the Commission of the Commission of the Commission of the Commission of the Commission of the Commission of the Commission of the Commission of the Commission of the Commission of the C		and the second of the second of the second		CONTRACTOR OF EDUCATOR
#Employed an extraording and their annotes management of according to the description of each state of the state of the description of the state of the state of the state of the state of the state of the state of the state of the state of the state of the state of the state of the state of the state of the state of the state of the state of the state of the state of the state of the state of the state of the state of the state of the state of the state of the state of the state of the state of the state of the state of the state of the state of the state of the state of the state of the state of the state of the state of the state of the state of the state of the state of the state of the state of the state of the state of the state of the state of the state of the state of the state of the state of the state of the state of the state of the state of the state of the state of the state of the state of the state of the state of the state of the state of the state of the state of the state of the state of the state of the state of the state of the state of the state of the state of the state of the state of the state of the state of the state of the state of the state of the state of the state of the state of the state of the state of the state of the state of the state of the state of the state of the state of the state of the state of the state of the state of the state of the state of the state of the state of the state of the state of the state of the state of the state of the state of the state of the state of the state of the state of the state of the state of the state of the state of the state of the state of the state of the state of the state of the state of the state of the state of the state of the state of the state of the state of the state of the state of the state of the state of the state of the state of the state of the state of the state of the state of the state of the state of the state of the state of the state of the state of the state of the state of the state of the state of the state of	The state of the state of the state of the state of the state of the state of the state of the state of the state of the state of the state of the state of the state of the state of the state of the state of the state of the state of the state of the state of the state of the state of the state of the state of the state of the state of the state of the state of the state of the state of the state of the state of the state of the state of the state of the state of the state of the state of the state of the state of the state of the state of the state of the state of the state of the state of the state of the state of the state of the state of the state of the state of the state of the state of the state of the state of the state of the state of the state of the state of the state of the state of the state of the state of the state of the state of the state of the state of the state of the state of the state of the state of the state of the state of the state of the state of the state of the state of the state of the state of the state of the state of the state of the state of the state of the state of the state of the state of the state of the state of the state of the state of the state of the state of the state of the state of the state of the state of the state of the state of the state of the state of the state of the state of the state of the state of the state of the state of the state of the state of the state of the state of the state of the state of the state of the state of the state of the state of the state of the state of the state of the state of the state of the state of the state of the state of the state of the state of the state of the state of the state of the state of the state of the state of the state of the state of the state of the state of the state of the state of the state of the state of the state of the state of the state of the state of the state of the state of the state of the state of the state of the state of the state of the state of the state of the state of the state of the s		language and a second constant of the second constant of the second constant of the second constant of the second constant of the second constant of the second constant of the second constant of the second constant of the second constant of the second constant of the second constant of the second constant of the second constant of the second constant of the second constant of the second constant of the second constant of the second constant of the second constant of the second constant of the second constant of the second constant of the second constant of the second constant of the second constant of the second constant of the second constant of the second constant of the second constant of the second constant of the second constant of the second constant of the second constant of the second constant of the second constant of the second constant of the second constant of the second constant of the second constant of the second constant of the second constant of the second constant of the second constant of the second constant of the second constant of the second constant of the second constant of the second constant of the second constant of the second constant of the second constant of the second constant of the second constant of the second constant of the second constant of the second constant of the second constant of the second constant of the second constant of the second constant of the second constant of the second constant of the second constant of the second constant of the second constant of the second constant of the second constant of the second constant of the second constant of the second constant of the second constant of the second constant of the second constant of the second constant of the second constant of the second constant of the second constant of the second constant of the second constant of the second constant of the second constant of the second constant of the second constant of the second constant of the second constant of the second constant of the second constant of the second	ಎಂ. ಮೇರುವರ್ಷಕ್ರಮಾರ್ಯನಿಸಲಾಯ (
4 Administration was the American in Commission and American Information Commission (Commission American Information Commission Comm	A COURT OF MARK SPECIFICATION SERVED.	eerkoogs hed takapahan mas Arts mit effectively	1	A C TO RESERVE AND AND AND AND AND AND AND AND AND AND
PRED CHARCES				en variancemental,
Control of the second of the second of the second of the second of the second of the second of the second of the second of the second of the second of the second of the second of the second of the second of the second of the second of the second of the second of the second of the second of the second of the second of the second of the second of the second of the second of the second of the second of the second of the second of the second of the second of the second of the second of the second of the second of the second of the second of the second of the second of the second of the second of the second of the second of the second of the second of the second of the second of the second of the second of the second of the second of the second of the second of the second of the second of the second of the second of the second of the second of the second of the second of the second of the second of the second of the second of the second of the second of the second of the second of the second of the second of the second of the second of the second of the second of the second of the second of the second of the second of the second of the second of the second of the second of the second of the second of the second of the second of the second of the second of the second of the second of the second of the second of the second of the second of the second of the second of the second of the second of the second of the second of the second of the second of the second of the second of the second of the second of the second of the second of the second of the second of the second of the second of the second of the second of the second of the second of the second of the second of the second of the second of the second of the second of the second of the second of the second of the second of the second of the second of the second of the second of the second of the second of the second of the second of the second of the second of the second of the second of the second of the second of the second of the second of the second of the s	STORESHOW STANDARDS	88,52	250.00	20.00
		198.40	250.00 375.00	ranco messenti di di di di di di di di di di di di di
trains commenced annual and element of the barban has on expense of the element of the element of the statement of the element	149.61	975.75	1,600.00	149.61
Transfer of the commence of the contract contract contract and contract and contract and contract and contract and contract and contract and contract and contract and contract and contract and contract and contract and contract and contract and contract and contract and contract and contract and contract and contract and contract and contract and contract and contract and contract and contract and contract and contract and contract and contract and contract and contract and contract and contract and contract and contract and contract and contract and contract and contract and contract and contract and contract and contract and contract and contract and contract and contract and contract and contract and contract and contract and contract and contract and contract and contract and contract and contract and contract and contract and contract and contract and contract and contract and contract and contract and contract and contract and contract and contract and contract and contract and contract and contract and contract and contract and contract and contract and contract and contract and contract and contract and contract and contract and contract and contract and contract and contract and contract and contract and contract and contract and contract and contract and contract and contract and contract and contract and contract and contract and contract and contract and contract and contract and contract and contract and contract and contract and contract and contract and contract and contract and contract and contract and contract and contract and contract and contract and contract and contract and contract and contract and contract and contract and contract and contract and contract and contract and contract and contract and contract and contract and contract and contract and contract and contract and contract and contract and contract and contract and contract and contract and contract and contract and contract and contract and contract and contract and contract and contract and contract and contract and contrac	al contrace of Malakkelle Michiga	575.79	],700.00	
POLICIES SUBSTITUTE SE CONTROL DE CONTROL DE CONTROL DE CONTROL DE CONTROL DE CONTROL DE CONTROL DE CONTROL DE CONTROL DE CONTROL DE CONTROL DE CONTROL DE CONTROL DE CONTROL DE CONTROL DE CONTROL DE CONTROL DE CONTROL DE CONTROL DE CONTROL DE CONTROL DE CONTROL DE CONTROL DE CONTROL DE CONTROL DE CONTROL DE CONTROL DE CONTROL DE CONTROL DE CONTROL DE CONTROL DE CONTROL DE CONTROL DE CONTROL DE CONTROL DE CONTROL DE CONTROL DE CONTROL DE CONTROL DE CONTROL DE CONTROL DE CONTROL DE CONTROL DE CONTROL DE CONTROL DE CONTROL DE CONTROL DE CONTROL DE CONTROL DE CONTROL DE CONTROL DE CONTROL DE CONTROL DE CONTROL DE CONTROL DE CONTROL DE CONTROL DE CONTROL DE CONTROL DE CONTROL DE CONTROL DE CONTROL DE CONTROL DE CONTROL DE CONTROL DE CONTROL DE CONTROL DE CONTROL DE CONTROL DE CONTROL DE CONTROL DE CONTROL DE CONTROL DE CONTROL DE CONTROL DE CONTROL DE CONTROL DE CONTROL DE CONTROL DE CONTROL DE CONTROL DE CONTROL DE CONTROL DE CONTROL DE CONTROL DE CONTROL DE CONTROL DE CONTROL DE CONTROL DE CONTROL DE CONTROL DE CONTROL DE CONTROL DE CONTROL DE CONTROL DE CONTROL DE CONTROL DE CONTROL DE CONTROL DE CONTROL DE CONTROL DE CONTROL DE CONTROL DE CONTROL DE CONTROL DE CONTROL DE CONTROL DE CONTROL DE CONTROL DE CONTROL DE CONTROL DE CONTROL DE CONTROL DE CONTROL DE CONTROL DE CONTROL DE CONTROL DE CONTROL DE CONTROL DE CONTROL DE CONTROL DE CONTROL DE CONTROL DE CONTROL DE CONTROL DE CONTROL DE CONTROL DE CONTROL DE CONTROL DE CONTROL DE CONTROL DE CONTROL DE CONTROL DE CONTROL DE CONTROL DE CONTROL DE CONTROL DE CONTROL DE CONTROL DE CONTROL DE CONTROL DE CONTROL DE CONTROL DE CONTROL DE CONTROL DE CONTROL DE CONTROL DE CONTROL DE CONTROL DE CONTROL DE CONTROL DE CONTROL DE CONTROL DE CONTROL DE CONTROL DE CONTROL DE CONTROL DE CONTROL DE CONTROL DE CONTROL DE CONTROL DE CONTROL DE CONTROL DE CONTROL DE CONTROL DE CONTROL DE CONTROL DE CONTROL DE CONTROL DE CONTROL DE CONTROL DE CONTROL DE CONTROL DE CONTROL DE CONTROL DE CONTROL DE CONTROL DE CONTROL DE CONTROL DE CONTROL DE CONTROL DE CONTROL DE CONTROL DE CONTROL DE	5.57	5.57	25.00	meaning also make entreen seables and acts and
COCO CON Pound	75.22	203.91	25.00 975.00	50.00
- Сополь Вирапо	16.98		300,00	
Consections and the real and a supplier places described an additional and a supplier and a supplier and a supplier and a supplier and a supplier and a supplier and a supplier and a supplier and a supplier and a supplier and a supplier and a supplier and a supplier and a supplier and a supplier and a supplier and a supplier and a supplier and a supplier and a supplier and a supplier and a supplier and a supplier and a supplier and a supplier and a supplier and a supplier and a supplier and a supplier and a supplier and a supplier and a supplier and a supplier and a supplier and a supplier and a supplier and a supplier and a supplier and a supplier and a supplier and a supplier and a supplier and a supplier and a supplier and a supplier and a supplier and a supplier and a supplier and a supplier and a supplier and a supplier and a supplier and a supplier and a supplier and a supplier and a supplier and a supplier and a supplier and a supplier and a supplier and a supplier and a supplier and a supplier and a supplier and a supplier and a supplier and a supplier and a supplier and a supplier and a supplier and a supplier and a supplier and a supplier and a supplier and a supplier and a supplier and a supplier and a supplier and a supplier and a supplier and a supplier and a supplier and a supplier and a supplier and a supplier and a supplier and a supplier and a supplier and a supplier and a supplier and a supplier and a supplier and a supplier and a supplier and a supplier and a supplier and a supplier and a supplier and a supplier and a supplier and a supplier and a supplier and a supplier and a supplier and a supplier and a supplier and a supplier and a supplier and a supplier and a supplier and a supplier and a supplier and a supplier and a supplier and a supplier and a supplier and a supplier and a supplier and a supplier and a supplier and a supplier and a supplier and a supplier and a supplier and a supplier and a supplier and a supplier and a supplier and a supplier and a supplier and a supplier and a supp	2/7.38		5,225.00	219_61
<ul> <li>Финанский советим выполнение поможение выменения выполнением выменением выполнением выполнением выполнением выменением выполнением </li> </ul>	a jeune samuellius " Alandanististis. V	nemalit ge W.Z. McDaG: We	MIGGICAL CARLONIN	කවා වා <b>පත්රීත්මම</b> ් නිවේත්රීමය
PROVIDED BY AND CODE OF A METEROLOGICAL PROPERTY AND AND AND AND AND AND AND AND AND AND	n i gar og hær i æggyenneliksfråsperindsås V	<ul> <li>g ir trausationa aan tu devisiera footifan s</li> </ul>	True of a magnetic pay grand resp.	MEND COLUMNICATION MODERN COMMIT.
The second of the property of the position of the property of the second of the property of the property of the property of the property of the property of the property of the property of the property of the property of the property of the property of the property of the property of the property of the property of the property of the property of the property of the property of the property of the property of the property of the property of the property of the property of the property of the property of the property of the property of the property of the property of the property of the property of the property of the property of the property of the property of the property of the property of the property of the property of the property of the property of the property of the property of the property of the property of the property of the property of the property of the property of the property of the property of the property of the property of the property of the property of the property of the property of the property of the property of the property of the property of the property of the property of the property of the property of the property of the property of the property of the property of the property of the property of the property of the property of the property of the property of the property of the property of the property of the property of the property of the property of the property of the property of the property of the property of the property of the property of the property of the property of the property of the property of the property of the property of the property of the property of the property of the property of the property of the property of the property of the property of the property of the property of the property of the property of the property of the property of the property of the property of the property of the property of the property of the property of the property of the property of the property of the property of the property of the property of the property of the property of th	e to en est communicate en en entit	menter i in internationalisatur discumi	Ter entre i tiron entere mageste entres. Villa B	or its messaments as so sales
BETAIRS AND REPLACEMENTS	nijana — w manganan garapatan H	் இதுகைந்து இது இது இது இது இது இது இது இது இது இ	್ ಹಾರ್ಡಿಯ ಪ್ರಭಾವ ಪರ್ವಕ್ಷವಾಗಿ ಪ್ರಭಾವಣೆಯ ಹಿಡಿದೆ. ಹಾಗೆ ಪ್ರ	Order to <del>serve</del> or <del>an analysis</del> produced to the serve of
Repairs to Fernichings and Equipment	and only required residency of the Proposition	267.74	125.00	TOTAL TRANSPORTED TO AN AREA OF THE STATE OF THE STATE OF THE STATE OF THE STATE OF THE STATE OF THE STATE OF THE STATE OF THE STATE OF THE STATE OF THE STATE OF THE STATE OF THE STATE OF THE STATE OF THE STATE OF THE STATE OF THE STATE OF THE STATE OF THE STATE OF THE STATE OF THE STATE OF THE STATE OF THE STATE OF THE STATE OF THE STATE OF THE STATE OF THE STATE OF THE STATE OF THE STATE OF THE STATE OF THE STATE OF THE STATE OF THE STATE OF THE STATE OF THE STATE OF THE STATE OF THE STATE OF THE STATE OF THE STATE OF THE STATE OF THE STATE OF THE STATE OF THE STATE OF THE STATE OF THE STATE OF THE STATE OF THE STATE OF THE STATE OF THE STATE OF THE STATE OF THE STATE OF THE STATE OF THE STATE OF THE STATE OF THE STATE OF THE STATE OF THE STATE OF THE STATE OF THE STATE OF THE STATE OF THE STATE OF THE STATE OF THE STATE OF THE STATE OF THE STATE OF THE STATE OF THE STATE OF THE STATE OF THE STATE OF THE STATE OF THE STATE OF THE STATE OF THE STATE OF THE STATE OF THE STATE OF THE STATE OF THE STATE OF THE STATE OF THE STATE OF THE STATE OF THE STATE OF THE STATE OF THE STATE OF THE STATE OF THE STATE OF THE STATE OF THE STATE OF THE STATE OF THE STATE OF THE STATE OF THE STATE OF THE STATE OF THE STATE OF THE STATE OF THE STATE OF THE STATE OF THE STATE OF THE STATE OF THE STATE OF THE STATE OF THE STATE OF THE STATE OF THE STATE OF THE STATE OF THE STATE OF THE STATE OF THE STATE OF THE STATE OF THE STATE OF THE STATE OF THE STATE OF THE STATE OF THE STATE OF THE STATE OF THE STATE OF THE STATE OF THE STATE OF THE STATE OF THE STATE OF THE STATE OF THE STATE OF THE STATE OF THE STATE OF THE STATE OF THE STATE OF THE STATE OF THE STATE OF THE STATE OF THE STATE OF THE STATE OF THE STATE OF THE STATE OF THE STATE OF THE STATE OF THE STATE OF THE STATE OF THE STATE OF THE STATE OF THE STATE OF THE STATE OF THE STATE OF THE STATE OF THE STATE OF THE STATE OF THE STATE OF THE STATE OF THE STATE OF THE STATE OF THE STATE OF THE STATE OF THE STATE OF THE STATE OF THE STATE OF THE STATE OF THE STATE OF THE STATE OF
Way Equipment		ೃಹಾದಾಕರಾಗಿನ ತನ್ನು ತನ್ನ ಸಂತರ್ಗೊಂಡಿಸಿದ್ದಾರೆ.    -	500.00	Production and the second and the second and the second and the second and the second and the second and the second and the second and the second and the second and the second and the second and the second and the second and the second and the second and the second and the second and the second and the second and the second and the second and the second and the second and the second and the second and the second and the second and the second and the second and the second and the second and the second and the second and the second and the second and the second and the second and the second and the second and the second and the second and the second and the second and the second and the second and the second and the second and the second and the second and the second and the second and the second and the second and the second and the second and the second and the second and the second and the second and the second and the second and the second and the second and the second and the second and the second and the second and the second and the second and the second and the second and the second and the second and the second and the second and the second and the second and the second and the second and the second and the second and the second and the second and the second and the second and the second and the second and the second and the second and the second and the second and the second and the second and the second and the second and the second and the second and the second and the second and the second and the second and the second and the second and the second and the second and the second and the second and the second and the second and the second and the second and the second and the second and the second and the second and the second and the second and the second and the second and the second and the second and the second and the second and the second and the second and the second and the second and the second and the second and the second and the second and the second and the second and the second and the se
Repuis to Building	r, thesian on the membershallow	- ASSESSMENT OF ASSESSMENT	00.000 00.000, E	As many and members and the con-
и подовить положения от от в соединения от выполнения от выста от выполнения от выполнения от выполнения от выполнения от выполнения от выполнения от выполнения от выполнения от выполнения от выполнения от выполнения от выполнения от выполнения от выста от выполнения от выполнения от выста от выста от выста от выста от выста от выста от выста от выста от выста от выста от выст	22.26	32.54	200.00	
enit fine		8	280.00	
Potal	22.26	300.38	2,205.00	to me messa at antical and
A STATE OF THE STATE OF THE STATE OF THE STATE OF THE STATE OF THE STATE OF THE STATE OF THE STATE OF THE STATE OF THE STATE OF THE STATE OF THE STATE OF THE STATE OF THE STATE OF THE STATE OF THE STATE OF THE STATE OF THE STATE OF THE STATE OF THE STATE OF THE STATE OF THE STATE OF THE STATE OF THE STATE OF THE STATE OF THE STATE OF THE STATE OF THE STATE OF THE STATE OF THE STATE OF THE STATE OF THE STATE OF THE STATE OF THE STATE OF THE STATE OF THE STATE OF THE STATE OF THE STATE OF THE STATE OF THE STATE OF THE STATE OF THE STATE OF THE STATE OF THE STATE OF THE STATE OF THE STATE OF THE STATE OF THE STATE OF THE STATE OF THE STATE OF THE STATE OF THE STATE OF THE STATE OF THE STATE OF THE STATE OF THE STATE OF THE STATE OF THE STATE OF THE STATE OF THE STATE OF THE STATE OF THE STATE OF THE STATE OF THE STATE OF THE STATE OF THE STATE OF THE STATE OF THE STATE OF THE STATE OF THE STATE OF THE STATE OF THE STATE OF THE STATE OF THE STATE OF THE STATE OF THE STATE OF THE STATE OF THE STATE OF THE STATE OF THE STATE OF THE STATE OF THE STATE OF THE STATE OF THE STATE OF THE STATE OF THE STATE OF THE STATE OF THE STATE OF THE STATE OF THE STATE OF THE STATE OF THE STATE OF THE STATE OF THE STATE OF THE STATE OF THE STATE OF THE STATE OF THE STATE OF THE STATE OF THE STATE OF THE STATE OF THE STATE OF THE STATE OF THE STATE OF THE STATE OF THE STATE OF THE STATE OF THE STATE OF THE STATE OF THE STATE OF THE STATE OF THE STATE OF THE STATE OF THE STATE OF THE STATE OF THE STATE OF THE STATE OF THE STATE OF THE STATE OF THE STATE OF THE STATE OF THE STATE OF THE STATE OF THE STATE OF THE STATE OF THE STATE OF THE STATE OF THE STATE OF THE STATE OF THE STATE OF THE STATE OF THE STATE OF THE STATE OF THE STATE OF THE STATE OF THE STATE OF THE STATE OF THE STATE OF THE STATE OF THE STATE OF THE STATE OF THE STATE OF THE STATE OF THE STATE OF THE STATE OF THE STATE OF THE STATE OF THE STATE OF THE STATE OF THE STATE OF THE STATE OF THE STATE OF THE STATE OF THE STATE OF THE STATE OF THE STATE OF THE STATE OF THE STA	The second second second second second second second second second second second second second second second second second second second second second second second second second second second second second second second second second second second second second second second second second second second second second second second second second second second second second second second second second second second second second second second second second second second second second second second second second second second second second second second second second second second second second second second second second second second second second second second second second second second second second second second second second second second second second second second second second second second second second second second second second second second second second second second second second second second second second second second second second second second second second second second second second second second second second second second second second second second second second second second second second second second second second second second second second second second second second second second second second second second second second second second second second second second second second second second second second second second second second second second second second second second second second second second second second second second second second second second second second second second second second second second second second second second second second second second second second second second second second second second second second second second second second second second second second second second second second second second second second second second second second second second second second second second second second second second second second second second second second second second second second second second second second second second second second second second secon	A. B. D. W. J. C. M. N. J. M. A.	· verentan nen pærker	THE RESIDENCE OF STREET
AND AND AND AND AND AND AND AND AND AND	,	Modern British de l'Elettington	generative end the later of weed or So	Series, cress, selector especies a
FOR EST VIND EDUCATION	1	N LOURING MARKET STORY COMPANY		year' and makespires was a propagation a
Travel and Controller	y and the last of commence	- 4 - 11012111 39 - 51 - 5	200.00	ಿ ಸರ್ಕಾರ್ಯ , ಹಿಂದು ಮತ್ತು ಮ್ಯಾಂಟ್ ಆರಂಭವಾಗಿ , )
Company which were the second property of the second property of the second property of the second property of the second property of the second property of the second property of the second property of the second property of the second property of the second property of the second property of the second property of the second property of the second property of the second property of the second property of the second property of the second property of the second property of the second property of the second property of the second property of the second property of the second property of the second property of the second property of the second property of the second property of the second property of the second property of the second property of the second property of the second property of the second property of the second property of the second property of the second property of the second property of the second property of the second property of the second property of the second property of the second property of the second property of the second property of the second property of the second property of the second property of the second property of the second property of the second property of the second property of the second property of the second property of the second property of the second property of the second property of the second property of the second property of the second property of the second property of the second property of the second property of the second property of the second property of the second property of the second property of the second property of the second property of the second property of the second property of the second property of the second property of the second property of the second property of the second property of the second property of the second property of the second property of the second property of the second property of the second property of the second property of the second property of the second property of the second property of the second property of the	ii		THE TRANSPORT OF THE PROPERTY OF THE PROPERTY OF THE PROPERTY OF THE PROPERTY OF THE PROPERTY OF THE PROPERTY OF THE PROPERTY OF THE PROPERTY OF THE PROPERTY OF THE PROPERTY OF THE PROPERTY OF THE PROPERTY OF THE PROPERTY OF THE PROPERTY OF THE PROPERTY OF THE PROPERTY OF THE PROPERTY OF THE PROPERTY OF THE PROPERTY OF THE PROPERTY OF THE PROPERTY OF THE PROPERTY OF THE PROPERTY OF THE PROPERTY OF THE PROPERTY OF THE PROPERTY OF THE PROPERTY OF THE PROPERTY OF THE PROPERTY OF THE PROPERTY OF THE PROPERTY OF THE PROPERTY OF THE PROPERTY OF THE PROPERTY OF THE PROPERTY OF THE PROPERTY OF THE PROPERTY OF THE PROPERTY OF THE PROPERTY OF THE PROPERTY OF THE PROPERTY OF THE PROPERTY OF THE PROPERTY OF THE PROPERTY OF THE PROPERTY OF THE PROPERTY OF THE PROPERTY OF THE PROPERTY OF THE PROPERTY OF THE PROPERTY OF THE PROPERTY OF THE PROPERTY OF THE PROPERTY OF THE PROPERTY OF THE PROPERTY OF THE PROPERTY OF THE PROPERTY OF THE PROPERTY OF THE PROPERTY OF THE PROPERTY OF THE PROPERTY OF THE PROPERTY OF THE PROPERTY OF THE PROPERTY OF THE PROPERTY OF THE PROPERTY OF THE PROPERTY OF THE PROPERTY OF THE PROPERTY OF THE PROPERTY OF THE PROPERTY OF THE PROPERTY OF THE PROPERTY OF THE PROPERTY OF THE PROPERTY OF THE PROPERTY OF THE PROPERTY OF THE PROPERTY OF THE PROPERTY OF THE PROPERTY OF THE PROPERTY OF THE PROPERTY OF THE PROPERTY OF THE PROPERTY OF THE PROPERTY OF THE PROPERTY OF THE PROPERTY OF THE PROPERTY OF THE PROPERTY OF THE PROPERTY OF THE PROPERTY OF THE PROPERTY OF THE PROPERTY OF THE PROPERTY OF THE PROPERTY OF THE PROPERTY OF THE PROPERTY OF THE PROPERTY OF THE PROPERTY OF THE PROPERTY OF THE PROPERTY OF THE PROPERTY OF THE PROPERTY OF THE PROPERTY OF THE PROPERTY OF THE PROPERTY OF THE PROPERTY OF THE PROPERTY OF THE PROPERTY OF THE PROPERTY OF THE PROPERTY OF THE PROPERTY OF THE PROPERTY OF THE PROPERTY OF THE PROPERTY OF THE PROPERTY OF THE PROPERTY OF THE PROPERTY OF THE PROPERTY OF THE PROPERTY OF THE PROPERTY OF THE PROPERTY OF THE PROPERTY OF THE PROPERTY OF THE PROPERTY OF THE PROPERTY OF THE PROPERTY	STEP hardes of Last Parameter African as secure secure 1.9
FLANCE WAST CO. MAN CONTRACTOR OF A WAST CHARACTER WAS CHARACTER OF THE CONTRACTOR OF THE CONTRACTOR OF THE CONTRACTOR OF THE CONTRACTOR OF THE CONTRACTOR OF THE CONTRACTOR OF THE CONTRACTOR OF THE CONTRACTOR OF THE CONTRACTOR OF THE CONTRACTOR OF THE CONTRACTOR OF THE CONTRACTOR OF THE CONTRACTOR OF THE CONTRACTOR OF THE CONTRACTOR OF THE CONTRACTOR OF THE CONTRACTOR OF THE CONTRACTOR OF THE CONTRACTOR OF THE CONTRACTOR OF THE CONTRACTOR OF THE CONTRACTOR OF THE CONTRACTOR OF THE CONTRACTOR OF THE CONTRACTOR OF THE CONTRACTOR OF THE CONTRACTOR OF THE CONTRACTOR OF THE CONTRACTOR OF THE CONTRACTOR OF THE CONTRACTOR OF THE CONTRACTOR OF THE CONTRACTOR OF THE CONTRACTOR OF THE CONTRACTOR OF THE CONTRACTOR OF THE CONTRACTOR OF THE CONTRACTOR OF THE CONTRACTOR OF THE CONTRACTOR OF THE CONTRACTOR OF THE CONTRACTOR OF THE CONTRACTOR OF THE CONTRACTOR OF THE CONTRACTOR OF THE CONTRACTOR OF THE CONTRACTOR OF THE CONTRACTOR OF THE CONTRACTOR OF THE CONTRACTOR OF THE CONTRACTOR OF THE CONTRACTOR OF THE CONTRACTOR OF THE CONTRACTOR OF THE CONTRACTOR OF THE CONTRACTOR OF THE CONTRACTOR OF THE CONTRACTOR OF THE CONTRACTOR OF THE CONTRACTOR OF THE CONTRACTOR OF THE CONTRACTOR OF THE CONTRACTOR OF THE CONTRACTOR OF THE CONTRACTOR OF THE CONTRACTOR OF THE CONTRACTOR OF THE CONTRACTOR OF THE CONTRACTOR OF THE CONTRACTOR OF THE CONTRACTOR OF THE CONTRACTOR OF THE CONTRACTOR OF THE CONTRACTOR OF THE CONTRACTOR OF THE CONTRACTOR OF THE CONTRACTOR OF THE CONTRACTOR OF THE CONTRACTOR OF THE CONTRACTOR OF THE CONTRACTOR OF THE CONTRACTOR OF THE CONTRACTOR OF THE CONTRACTOR OF THE CONTRACTOR OF THE CONTRACTOR OF THE CONTRACTOR OF THE CONTRACTOR OF THE CONTRACTOR OF THE CONTRACTOR OF THE CONTRACTOR OF THE CONTRACTOR OF THE CONTRACTOR OF THE CONTRACTOR OF THE CONTRACTOR OF THE CONTRACTOR OF THE CONTRACTOR OF THE CONTRACTOR OF THE CONTRACTOR OF THE CONTRACTOR OF THE CONTRACTOR OF THE CONTRACTOR OF THE CONTRACTOR OF THE CONTRACTOR OF THE CONTRACTOR OF THE CONTRACTOR OF THE CONTRACTOR OF THE CONTRACTOR OF THE CONTRACTOR OF THE CONTRACTOR O	The specimental for people	e nem in brund - Saudo <del>sebe.</del> E	de tura, restrición de acomerce. G	A JOHN TITOMESTAN DUNNET AND MEMORIA
Constant departments pertain our disease all de comment de comment de l'interesse de l'interesse de constant de l'interesse de comment de l'interesse de comment de l'interesse de comment de l'interesse de comment de l'interesse de l'interesse de l'interesse de l'interesse de l'interesse de l'interesse de l'interesse de l'interesse de l'interesse de l'interesse de l'interesse de l'interesse de l'interesse de l'interesse de l'interesse de l'interesse de l'interesse de l'interesse de l'interesse de l'interesse de l'interesse de l'interesse de l'interesse de l'interesse de l'interesse de l'interesse de l'interesse de l'interesse de l'interesse de l'interesse de l'interesse de l'interesse de l'interesse de l'interesse de l'interesse de l'interesse de l'interesse de l'interesse de l'interesse de l'interesse de l'interesse de l'interesse de l'interesse de l'interesse de l'interesse de l'interesse de l'interesse de l'interesse de l'interesse de l'interesse de l'interesse de l'interesse de l'interesse de l'interesse de l'interesse de l'interesse de l'interesse de l'interesse de l'interesse de l'interesse de l'interesse de l'interesse de l'interesse de l'interesse de l'interesse de l'interesse de l'interesse de l'interesse de l'interesse de l'interesse de l'interesse de l'interesse de l'interesse de l'interesse de l'interesse de l'interesse de l'interesse de l'interesse de l'interesse de l'interesse de l'interesse de l'interesse de l'interesse de l'interesse de l'interesse de l'interesse de l'interesse de l'interesse de l'interesse de l'interesse de l'interesse de l'interesse de l'interesse de l'interesse de l'interesse de l'interesse de l'interesse de l'interesse de l'interesse de l'interesse de l'interesse de l'interesse de l'interesse de l'interesse de l'interesse de l'interesse de l'interesse de l'interesse de l'interesse de l'interesse de l'interesse de l'interesse de l'interesse de l'interesse de l'interesse de l'interesse de l'interesse de l'interesse de l'interesse de l'interesse de l'interesse de l'interesse de		minimum a registration	The later of the section of the section for the section for the section for the section for the section for the section for the section for the section for the section for the section for the section for the section for the section for the section for the section for the section for the section for the section for the section for the section for the section for the section for the section for the section for the section for the section for the section for the section for the section for the section for the section for the section for the section for the section for the section for the section for the section for the section for the section for the section for the section for the section for the section for the section for the section for the section for the section for the section for the section for the section for the section for the section for the section for the section for the section for the section for the section for the section for the section for the section for the section for the section for the section for the section for the section for the section for the section for the section for the section for the section for the section for the section for the section for the section for the section for the section for the section for the section for the section for the section for the section for the section for the section for the section for the section for the section for the section for the section for the section for the section for the section for the section for the section for the section for the section for the section for the section for the section for the section for the section for the section for the section for the section for the section for the section for the section for the section for the section for the section for the section for the section for the section for the section for the section for the section for the section for the section for the section for the section for the section for the section for the section for the section for the section for the section for the section for th	ರುವಾದ ಅವರ ಮಾಡಲಾಗುವ ಬರುವುದಾರ ಕ
A PARING AND MEMBERS OF MEMBERS OF MEMBERS AND AND AND AND AND AND AND AND AND AND	d Poetri isroemenen e inisir	THE REPORTED IN THE CONTRACTOR	N N	
сплате с в бали по по при при при при при при при при при при	Programme water a committee	() Standard and the standard		This is the manager agent in the co
больше долго, очення выполняем мести помента помента выполня выполня выполня выдачают в полня выполня выполня в ФОСО В 100 г. помента выполня в 100 может в 100 может в 100 может в 100 может в 100 может в 100 может в 100 может в 100 может в 100 может в 100 может в 100 может в 100 может в 100 может в 100 может в 100 может в 100 может в 100 может в 100 может в 100 может в 100 может в 100 может в 100 может в 100 может в 100 может в 100 может в 100 может в 100 может в 100 может в 100 может в 100 может в 100 может в 100 может в 100 может в 100 может в 100 может в 100 может в 100 может в 100 может в 100 может в 100 может в 100 может в 100 может в 100 может в 100 может в 100 может в 100 может в 100 может в 100 может в 100 может в 100 может в 100 может в 100 может в 100 может в 100 может в 100 может в 100 может в 100 может в 100 может в 100 может в 100 может в 100 может в 100 может в 100 может в 100 может в 100 может в 100 может в 100 может в 100 может в 100 может в 100 может в 100 может в 100 может в 100 может в 100 может в 100 может в 100 может в 100 может в 100 может в 100 может в 100 может в 100 может в 100 может в 100 может в 100 может в 100 может в 100 может в 100 может в 100 может в 100 может в 100 может в 100 может в 100 может в 100 может в 100 может в 100 может в 100 может в 100 может в 100 может в 100 может в 100 может в 100 может в 100 может в 100 может в 100 может в 100 может в 100 может в 100 может в 100 может в 100 может в 100 может в 100 может в 100 может в 100 может в 100 может в 100 может в 100 может в 100 может в 100 может в 100 может в 100 может в 100 может в 100 может в 100 может в 100 может в 100 может в 100 может в 100 может в 100 может в 100 может в 100 может в 100 может в 100 может в 100 может в 100 может в 100 может в 100 может в 100 может в 100 может в 100 может в 100 может в 100 может в 100 может в 100 может в 100 может в 100 может в 100 может в 100 может в 100 может в 100 может в 100 может в 100 может в 100 может в 100 может в 100 может в 100 может в 100 может в 100 может в 100 может в 100	THE RESIDENCE THE THAT IS THE REST	Transcript of the contract	1	
FORMS SEEM SHOWN SERVICE STORES OF THE SERVICE SHOWS TO SERVICE STORES SERVICE STORES SERVICE STORES SERVICE STORES SERVICE STORES SERVICE STORES SERVICE STORES SERVICE STORES SERVICE STORES SERVICE STORES SERVICE STORES SERVICE STORES SERVICE STORES SERVICE STORES SERVICE STORES SERVICE STORES SERVICE STORES SERVICE STORES SERVICE STORES SERVICE STORES SERVICE STORES SERVICE STORES SERVICE STORES SERVICE STORES SERVICE STORES SERVICE STORES SERVICE STORES SERVICE STORES SERVICE STORES SERVICE STORES SERVICE STORES SERVICE STORES SERVICE STORES SERVICE STORES SERVICE STORES SERVICE STORES SERVICE STORES SERVICE STORES SERVICE STORES SERVICE STORES SERVICE STORES SERVICE STORES SERVICE STORES SERVICE STORES SERVICE STORES SERVICE STORES SERVICE STORES SERVICE STORES SERVICE STORES SERVICE STORES SERVICE STORES SERVICE STORES SERVICE STORES SERVICE STORES SERVICE STORES SERVICE STORES SERVICE STORES SERVICE STORES SERVICE STORES SERVICE STORES SERVICE STORES SERVICE STORES SERVICE STORES SERVICE STORES SERVICE STORES SERVICE STORES SERVICE STORES SERVICE STORES SERVICE STORES SERVICE SERVICE SERVICE SERVICE SERVICE SERVICE SERVICE SERVICE SERVICE SERVICE SERVICE SERVICE SERVICE SERVICE SERVICE SERVICE SERVICE SERVICE SERVICE SERVICE SERVICE SERVICE SERVICE SERVICE SERVICE SERVICE SERVICE SERVICE SERVICE SERVICE SERVICE SERVICE SERVICE SERVICE SERVICE SERVICE SERVICE SERVICE SERVICE SERVICE SERVICE SERVICE SERVICE SERVICE SERVICE SERVICE SERVICE SERVICE SERVICE SERVICE SERVICE SERVICE SERVICE SERVICE SERVICE SERVICE SERVICE SERVICE SERVICE SERVICE SERVICE SERVICE SERVICE SERVICE SERVICE SERVICE SERVICE SERVICE SERVICE SERVICE SERVICE SERVICE SERVICE SERVICE SERVICE SERVICE SERVICE SERVICE SERVICE SERVICE SERVICE SERVICE SERVICE SERVICE SERVICE SERVICE SERVICE SERVICE SERVICE SERVICE SERVICE SERVICE SERVICE SERVICE SERVICE SERVICE SERVICE SERVICE SERVICE SERVICE SERVICE SERVICE SERVICE SERVICE SERVICE SERVICE SERVICE SERVICE SERVICE SERVICE SERVICE SERVICE SERVICE SERVICE SERVICE SERVICE SERVICE SERVICE SERVICE SER	Townsell the second	The second of transcript design		**************************************
ಕೆ.ಸಚಿತ್ರಚಿಸಿಕೆ ಪರ್ವಧಿಸುತ್ತರೆ ಮುಖ್ಯಕ್ಕೆ ಸೇವಿಕೆ ಸಂದರ್ಭ ಪ್ರತಿ ಪ್ರದರ್ಭ ಪ್ರತಿ ಪ್ರಮುಖ ಪ್ರತಿ ಪ್ರತಿ ಪ್ರತಿ ಪ್ರತಿ ಪ್ರತಿ ಪ್ರಕ್ರಿಸಿ ಪ್ರತಿ ಪ್ರತಿ ಪ್ರತಿ ಪ್ರತಿ ಪ್ರತಿ ಪ್ರತಿ ಪ್ರತಿ ಪ್ರತಿ ಪ್ರತಿ ಪ್ರತಿ ಪ್ರತಿ ಪ್ರತಿ ಪ್ರತಿ ಪ್ರತಿ ಪ್ರತಿ ಪ್ರತಿ ಪ್ರತಿ ಪ್ರತಿ ಪ್ರತಿ ಪ್ರತಿ ಪ್ರತಿ ಪ್ರತಿ ಪ್ರತಿ ಪ್ರತಿ ಪ್ರತಿ ಪ್ರತಿ ಪ್ರತಿ ಪ್ರತಿ ಪ್ರತಿ ಪ್ರತಿ ಪ್ರತಿ ಪ್ರತಿ ಪ್ರತಿ ಪ್ರತಿ ಪ್ರತಿ ಪ್ರತಿ ಪ್ರತಿ ಪ್ರತಿ ಪ್ರತಿ ಪ್ರತಿ ಪ್ರತಿ ಪ್ರತಿ ಪ್ರತಿ ಪ್ರತಿ ಪ್ರತಿ ಪ್ರತಿ ಪ್ರತಿ ಪ್ರತಿ ಪ್ರತಿ ಪ್ರತಿ ಪ್ರತಿ ಪ್ರತಿ ಪ್ರತಿ ಪ್ರತಿ ಪ್ರತಿ ಪ್ರತಿ ಪ್ರತಿ ಪ್ರತಿ ಪ್ರತಿ ಪ್ರತಿ ಪ್ರತಿ ಪ್ರತಿ ಪ್ರತಿ ಪ್ರತಿ ಪ್ರತಿ ಪ್ರತಿ ಪ್ರತಿ ಪ್ರತಿ ಪ್ರತಿ ಪ್ರತಿ ಪ್ರತಿ ಪ್ರತಿ ಪ್ರತಿ ಪ್ರತಿ ಪ್ರತಿ ಪ್ರತಿ ಪ್ರತಿ ಪ್ರತಿ ಪ್ರತಿ ಪ್ರತಿ ಪ್ರತಿ ಪ್ರತಿ ಪ್ರತಿ ಪ್ರತಿ ಪ್ರತಿ ಪ್ರತಿ ಪ್ರತಿ ಪ್ರತಿ ಪ್ರತಿ ಪ್ರತಿ ಪ್ರತಿ ಪ್ರತಿ ಪ್ರತಿ ಪ್ರತಿ ಪ್ರತಿ ಪ್ರತಿ ಪ್ರತಿ ಪ್ರತಿ ಪ್ರತಿ ಪ್ರತಿ ಪ್ರತಿ ಪ್ರತಿ ಪ್ರತಿ ಪ್ರತಿ ಪ್ರತಿ ಪ್ರತಿ ಪ್ರತಿ ಪ್ರತಿ ಪ್ರತಿ ಪ್ರತಿ ಪ್ರತಿ ಪ್ರತಿ ಪ್ರತಿ ಪ್ರತಿ ಪ್ರತಿ ಪ್ರತಿ ಪ್ರತಿ ಪ್ರತಿ ಪ್ರತಿ ಪ್ರತಿ ಪ್ರತಿ ಪ್ರತಿ ಪ್ರತಿ ಪ್ರತಿ ಪ್ರತಿ ಪ್ರತಿ ಪ್ರತಿ ಪ್ರತಿ ಪ್ರತಿ ಪ್ರತಿ ಪ್ರಕ್ಷಿಸಿ ಪ್ರತಿ ಪ್ರತಿ ಪ್ರತಿ ಪ್ರತಿ ಪ್ರತಿ ಪ್ರಕಿ		Vitania in market in the contract	j Tanan saman	
• 626-83 201 ж2жениямия и и патим инперементата от мине меронее — железмержива + «О», о этом жело чен и от отом и по чен. По чен	THE RESTRICTION OF THE PERSON	1 17 7 1 2 1 12 1 12 1 12		de anno en en en entre en en en en en en en en en en en en en
Contract Contract (Annual Annual Contract)  Contract Contract (Annual Contract)  Contract (Annual Contract)  Contract (Annual Contract)  Contract (Annual Contract)  Contract (Annual Contract)  Contract (Annual Contract)  Contract (Annual Contract)  Contract (Annual Contract)  Contract (Annual Contract)  Contract (Annual Contract)  Contract (Annual Contract)  Contract (Annual Contract)  Contract (Annual Contract)  Contract (Annual Contract)  Contract (Annual Contract)  Contract (Annual Contract)  Contract (Annual Contract)  Contract (Annual Contract)  Contract (Annual Contract)  Contract (Annual Contract)  Contract (Annual Contract)  Contract (Annual Contract)  Contract (Annual Contract)  Contract (Annual Contract)  Contract (Annual Contract)  Contract (Annual Contract)  Contract (Annual Contract)  Contract (Annual Contract)  Contract (Annual Contract)  Contract (Annual Contract)  Contract (Annual Contract)  Contract (Annual Contract)  Contract (Annual Contract)  Contract (Annual Contract)  Contract (Annual Contract)  Contract (Annual Contract)  Contract (Annual Contract)  Contract (Annual Contract)  Contract (Annual Contract)  Contract (Annual Contract)  Contract (Annual Contract)  Contract (Annual Contract)  Contract (Annual Contract)  Contract (Annual Contract)  Contract (Annual Contract)  Contract (Annual Contract)  Contract (Annual Contract)  Contract (Annual Contract)  Contract (Annual Contract)  Contract (Annual Contract)  Contract (Annual Contract)  Contract (Annual Contract)  Contract (Annual Contract)  Contract (Annual Contract)  Contract (Annual Contract)  Contract (Annual Contract)  Contract (Annual Contract)  Contract (Annual Contract)  Contract (Annual Contract)  Contract (Annual Contract)  Contract (Annual Contract)  Contract (Annual Contract)  Contract (Annual Contract)  Contract (Annual Contract)  Contract (Annual Contract)  Contract (Annual Contract)  Contract (Annual Contract)  Contract (Annual Contract)  Contract (Annual Contract)  Contract (Annual Contract)  Contract (Annual Contract)  Contr	and arrangements	13 32 22 21 21 22 2 2 2	1 * 5 2 2 2 2 2	* * * * * * * * * * * * * * * * * * * *
Horsesterate consequence of an angle of the presence of the consequence of the consequence of the presence of the presence of the consequence of the presence of the consequence of the	0 	675 7 <b>5</b> 63. <b>10</b>	. Chaole	r
Mon's Total Torms Total	25.65 26.85	63.10	225,00	n nasa
Total	26.85	675.85	100	and the same of the same of the same of the same of the same of the same of the same of the same of the same of the same of the same of the same of the same of the same of the same of the same of the same of the same of the same of the same of the same of the same of the same of the same of the same of the same of the same of the same of the same of the same of the same of the same of the same of the same of the same of the same of the same of the same of the same of the same of the same of the same of the same of the same of the same of the same of the same of the same of the same of the same of the same of the same of the same of the same of the same of the same of the same of the same of the same of the same of the same of the same of the same of the same of the same of the same of the same of the same of the same of the same of the same of the same of the same of the same of the same of the same of the same of the same of the same of the same of the same of the same of the same of the same of the same of the same of the same of the same of the same of the same of the same of the same of the same of the same of the same of the same of the same of the same of the same of the same of the same of the same of the same of the same of the same of the same of the same of the same of the same of the same of the same of the same of the same of the same of the same of the same of the same of the same of the same of the same of the same of the same of the same of the same of the same of the same of the same of the same of the same of the same of the same of the same of the same of the same of the same of the same of the same of the same of the same of the same of the same of the same of the same of the same of the same of the same of the same of the same of the same of the same of the same of the same of the same of the same of the same of the same of the same of the same of the same of the same of the same of the same of the same of the same of the same of the same of the same of the same of the same of the same of th
CAST WATER RESIDENCE OF THE TOTAL CONTRACTOR OF THE STREET STREET STREET		the country of the same of		,
SUNTANA COMPANY SUNTANA SUNTANA COMPANY SUNTANA COMPANY SUNTANA COMPANY SUNTANA COMPANY SUNTANA COMPANY SUNTANA COMPANY SUNTANA COMPANY SUNTANA COMPANY SUNTANA COMPANY SUNTANA COMPANY SUNTANA COMPANY SUNTANA COMPANY SUNTANA COMPANY SUNTANA COMPANY SUNTANA COMPANY SUNTANA COMPANY SUNTANA COMPANY SUNTANA COMPANY SUNTANA COMPANY SUNTANA COMPANY SUNTANA COMPANY SUNTANA COMPANY SUNTANA COMPANY SUNTANA COMPANY SUNTANA COMPANY SUNTANA COMPANY SUNTANA COMPANY SUNTANA COMPANY SUNTANA COMPANY SUNTANA COMPANY SUNTANA COMPANY SUNTANA COMPANY SUNTANA COMPANY SUNTANA COMPANY SUNTANA COMPANY SUNTANA COMPANY SUNTANA COMPANY SUNTANA COMPANY SUNTANA COMPANY SUNTANA COMPANY SUNTANA COMPANY SUNTANA COMPANY SUNTANA COMPANY SUNTANA COMPANY SUNTANA COMPANY SUNTANA COMPANY SUNTANA COMPANY SUNTANA COMPANY SUNTANA COMPANY SUNTANA COMPANY SUNTANA COMPANY SUNTANA COMPANY SUNTANA COMPANY SUNTANA COMPANY SUNTANA COMPANY SUNTANA COMPANY SUNTANA COMPANY SUNTANA COMPANY SUNTANA COMPANY SUNTANA COMPANY SUNTANA COMPANY SUNTANA COMPANY SUNTANA COMPANY SUNTANA COMPANY SUNTANA COMPANY SUNTANA COMPANY SUNTANA COMPANY SUNTANA COMPANY SUNTANA COMPANY SUNTANA COMPANY SUNTANA COMPANY SUNTANA COMPANY SUNTANA COMPANY SUNTANA COMPANY SUNTANA COMPANY SUNTANA COMPANY SUNTANA COMPANY SUNTANA COMPANY SUNTANA COMPANY SUNTANA COMPANY SUNTANA COMPANY SUNTANA COMPANY SUNTANA COMPANY SUNTANA COMPANY SUNTANA COMPANY SUNTANA COMPANY SUNTANA COMPANY SUNTANA COMPANY SUNTANA COMPANY SUNTANA COMPANY SUNTANA COMPANY SUNTANA COMPANY SUNTANA COMPANY SUNTANA COMPANY SUNTANA COMPANY SUNTANA COMPANY SUNTANA COMPANY SUNTANA COMPANY SUNTANA COMPANY SUNTANA COMPANY SUNTANA COMPANY SUNTANA COMPANY SUNTANA COMPANY SUNTANA COMPANY SUNTANA COMPANY SUNTANA COMPANY SUNTANA COMPANY SUNTANA COMPANY SUNTANA COMPANY SUNTANA COMPANY SUNTANA COMPANY SUNTANA COMPANY SUNTANA COMPANY SUNTANA COMPANY SUNTANA COMPANY SUNTANA COMPANY SUNTANA COMPANY SUNTANA COMPANY SUNTANA COMPANY SUNTANA COMPANY SUNTANA COMPANY SUNTANA COMPANY SUNTANA COMPANY SUNTANA COMPANY SUNTANA COMPANY SUNTANA COMPANY SUNTAN		:		
SUPPLIES CONTROL OF THE PROPERTY OF THE PROPERTY OF THE PROPERTY OF THE PROPERTY OF THE PROPERTY OF THE PROPERTY OF THE PROPERTY OF THE PROPERTY OF THE PROPERTY OF THE PROPERTY OF THE PROPERTY OF THE PROPERTY OF THE PROPERTY OF THE PROPERTY OF THE PROPERTY OF THE PROPERTY OF THE PROPERTY OF THE PROPERTY OF THE PROPERTY OF THE PROPERTY OF THE PROPERTY OF THE PROPERTY OF THE PROPERTY OF THE PROPERTY OF THE PROPERTY OF THE PROPERTY OF THE PROPERTY OF THE PROPERTY OF THE PROPERTY OF THE PROPERTY OF THE PROPERTY OF THE PROPERTY OF THE PROPERTY OF THE PROPERTY OF THE PROPERTY OF THE PROPERTY OF THE PROPERTY OF THE PROPERTY OF THE PROPERTY OF THE PROPERTY OF THE PROPERTY OF THE PROPERTY OF THE PROPERTY OF THE PROPERTY OF THE PROPERTY OF THE PROPERTY OF THE PROPERTY OF THE PROPERTY OF THE PROPERTY OF THE PROPERTY OF THE PROPERTY OF THE PROPERTY OF THE PROPERTY OF THE PROPERTY OF THE PROPERTY OF THE PROPERTY OF THE PROPERTY OF THE PROPERTY OF THE PROPERTY OF THE PROPERTY OF THE PROPERTY OF THE PROPERTY OF THE PROPERTY OF THE PROPERTY OF THE PROPERTY OF THE PROPERTY OF THE PROPERTY OF THE PROPERTY OF THE PROPERTY OF THE PROPERTY OF THE PROPERTY OF THE PROPERTY OF THE PROPERTY OF THE PROPERTY OF THE PROPERTY OF THE PROPERTY OF THE PROPERTY OF THE PROPERTY OF THE PROPERTY OF THE PROPERTY OF THE PROPERTY OF THE PROPERTY OF THE PROPERTY OF THE PROPERTY OF THE PROPERTY OF THE PROPERTY OF THE PROPERTY OF THE PROPERTY OF THE PROPERTY OF THE PROPERTY OF THE PROPERTY OF THE PROPERTY OF THE PROPERTY OF THE PROPERTY OF THE PROPERTY OF THE PROPERTY OF THE PROPERTY OF THE PROPERTY OF THE PROPERTY OF THE PROPERTY OF THE PROPERTY OF THE PROPERTY OF THE PROPERTY OF THE PROPERTY OF THE PROPERTY OF THE PROPERTY OF THE PROPERTY OF THE PROPERTY OF THE PROPERTY OF THE PROPERTY OF THE PROPERTY OF THE PROPERTY OF THE PROPERTY OF THE PROPERTY OF THE PROPERTY OF THE PROPERTY OF THE PROPERTY OF THE PROPERTY OF THE PROPERTY OF THE PROPERTY OF THE PROPERTY OF THE PROPERTY OF THE PROPERTY OF THE PROPERTY OF THE PROPERTY OF THE PROPERTY OF THE PROPER	3,372.03	12,977.88	53.655.09	2,432.80
Edges (Direction and Direction (Control of the Control  ಸಂಗಳ ಬೆಂಬಳು ಬಹುತ್ತಿಗೆ ಗಿಡು ಸಂಕರ್ಣ ಬೆಂಬಳು ಪಾರ್ಣವಾಗುಣಾಗ	The second second second second second second second second second second second second second second second second second second second second second second second second second second second second second second second second second second second second second second second second second second second second second second second second second second second second second second second second second second second second second second second second second second second second second second second second second second second second second second second second second second second second second second second second second second second second second second second second second second second second second second second second second second second second second second second second second second second second second second second second second second second second second second second second second second second second second second second second second second second second second second second second second second second second second second second second second second second second second second second second second second second second second second second second second second second second second second second second second second second second second second second second second second second second second second second second second second second second second second second second second second second second second second second second second second second second second second second second second second second second second second second second second second second second second second second second second second second second second second second second second second second second second second second second second second second second second second second second second second second second second second second second second second second second second second second second second second second second second second second second second second second second second second second second second second second secon	്റ് ജെറ്റ് വര്ത്ത് വര് പ്രത്യോഗം വര്യാത്ത്ത് വര്		

## JOHNSHI FORTE BUT INTER, COGNET DIVISION PANCTION SHIFTED TANCAL, 1997

2001. P of low Cases for actions and an action of the commence of the commence of the commence of the case of the case of the case of the case of the case of the case of the case of the case of the case of the case of the case of the case of the case of the case of the case of the case of the case of the case of the case of the case of the case of the case of the case of the case of the case of the case of the case of the case of the case of the case of the case of the case of the case of the case of the case of the case of the case of the case of the case of the case of the case of the case of the case of the case of the case of the case of the case of the case of the case of the case of the case of the case of the case of the case of the case of the case of the case of the case of the case of the case of the case of the case of the case of the case of the case of the case of the case of the case of the case of the case of the case of the case of the case of the case of the case of the case of the case of the case of the case of the case of the case of the case of the case of the case of the case of the case of the case of the case of the case of the case of the case of the case of the case of the case of the case of the case of the case of the case of the case of the case of the case of the case of the case of the case of the case of the case of the case of the case of the case of the case of the case of the case of the case of the case of the case of the case of the case of the case of the case of the case of the case of the case of the case of the case of the case of the case of the case of the case of the case of the case of the case of the case of the case of the case of the case of the case of the case of the case of the case of the case of the case of the case of the case of the case of the case of the case of the case of the case of the case of the case of the case of the case of the case of the case of the case of the case of the case of the case of the case of the case of the case of the case of the
Moral of Gal Bandallo Barolved and market and control of the control of the second of the second of the second of the second of the second of the second of the second of the second of the second of the second of the second of the second of the second of the second of the second of the second of the second of the second of the second of the second of the second of the second of the second of the second of the second of the second of the second of the second of the second of the second of the second of the second of the second of the second of the second of the second of the second of the second of the second of the second of the second of the second of the second of the second of the second of the second of the second of the second of the second of the second of the second of the second of the second of the second of the second of the second of the second of the second of the second of the second of the second of the second of the second of the second of the second of the second of the second of the second of the second of the second of the second of the second of the second of the second of the second of the second of the second of the second of the second of the second of the second of the second of the second of the second of the second of the second of the second of the second of the second of the second of the second of the second of the second of the second of the second of the second of the second of the second of the second of the second of the second of the second of the second of the second of the second of the second of the second of the second of the second of the second of the second of the second of the second of the second of the second of the second of the second of the second of the second of the second of the second of the second of the second of the second of the second of the second of the second of the second of the second of the second of the second of the second of the second of the second of the second of the second of the second of the second of the second of the second of the second of
Must a select the above the selection of the selection of the second second second second second second second second second second second second second second second second second second second second second second second second second second second second second second second second second second second second second second second second second second second second second second second second second second second second second second second second second second second second second second second second second second second second second second second second second second second second second second second second second second second second second second second second second second second second second second second second second second second second second second second second second second second second second second second second second second second second second second second second second second second second second second second second second second second second second second second second second second second second second second second second second second second second second second second second second second second second second second second second second second second second second second second second second second second second second second second second second second second second second second second second second second second second second second second second second second second second second second second second second second second second second second second second second second second second second second second second second second second second second second second second second second second second second second second second second second second second second second second second second second second second second second second second second second second second second second second second second second second second second second second second second second second second second second second second second second second second second second second second second second second sec
harder of smirale in Nomel Counties, elapor to Sleiter and Lett C
Molor of Amirals, the , heads cont to although a legart legative - 1
hunder of Andrale in Shelter orn Bott. prob 1, 2071 commenter 13
Number of Aminals Possived Suming the "onth as accessor loted 597
Tender of Rainals Delivoyed and commence accommensus and accommensus 346
Notice of Animals Placed in Londs
Neiller of Animals williesed to the manuscrame and an Relative of the Relative Relative Relative Relative Relative Relative Relative Relative Relative Relative Relative Relative Relative Relative Relative Relative Relative Relative Relative Relative Relative Relative Relative Relative Relative Relative Relative Relative Relative Relative Relative Relative Relative Relative Relative Relative Relative Relative Relative Relative Relative Relative Relative Relative Relative Relative Relative Relative Relative Relative Relative Relative Relative Relative Relative Relative Relative Relative Relative Relative Relative Relative Relative Relative Relative Relative Relative Relative Relative Relative Relative Relative Relative Relative Relative Relative Relative Relative Relative Relative Relative Relative Relative Relative Relative Relative Relative Relative Relative Relative Relative Relative Relative Relative Relative Relative Relative Relative Relative Relative Relative Relative Relative Relative Relative Relative Relative Relative Relative Relative Relative Relative Relative Relative Relative Relative Relative Relative Relative Relative Relative Relative Relative Relative Relative Relative Relative Relative Relative Relative Relative Relative Relative Relative Relative Relative Relative Relative Relative Relative Relative Relative Relative Relative Relative Relative Relative Relative Relative Relative Relative Relative Relative Relative Relative Relative Relative Relative Relative Relative Relative Relative Relative Relative Relative Relative Relative Relative Relative Relative Relative Relative Relative Relative Relative Relative Relative Relative Relative Relative Relative Relative Relative Relative Relative Relative Relative Relative Relative Relative Relative Relative Relative Relative Relative Relative Relative Relative Relative Relative Relative Relative Relative Relative Relative Relative Relative Relative Relative Relative Relative Relative Relative Relative Relative Relative Relative Relative Relative Relat
nucles of Anti-als in thelser and Pound "ards 31, 1871 2  Total 497
Series In Sec of Cars candida terring the feather care accommensuration of
Forel Tamber of Despiremental Laining The Foreign energy measurement of Education and Potel Education of Texts.
THE MARKET WAS ON OF A PROBLEM CONT. OF MEN AND A PROPERTY OF THE CONTROL OF THE CONTROL OF THE CONTROL OF THE CONTROL OF THE CONTROL OF THE CONTROL OF THE CONTROL OF THE CONTROL OF THE CONTROL OF THE CONTROL OF THE CONTROL OF THE CONTROL OF THE CONTROL OF THE CONTROL OF THE CONTROL OF THE CONTROL OF THE CONTROL OF THE CONTROL OF THE CONTROL OF THE CONTROL OF THE CONTROL OF THE CONTROL OF THE CONTROL OF THE CONTROL OF THE CONTROL OF THE CONTROL OF THE CONTROL OF THE CONTROL OF THE CONTROL OF THE CONTROL OF THE CONTROL OF THE CONTROL OF THE CONTROL OF THE CONTROL OF THE CONTROL OF THE CONTROL OF THE CONTROL OF THE CONTROL OF THE CONTROL OF THE CONTROL OF THE CONTROL OF THE CONTROL OF THE CONTROL OF THE CONTROL OF THE CONTROL OF THE CONTROL OF THE CONTROL OF THE CONTROL OF THE CONTROL OF THE CONTROL OF THE CONTROL OF THE CONTROL OF THE CONTROL OF THE CONTROL OF THE CONTROL OF THE CONTROL OF THE CONTROL OF THE CONTROL OF THE CONTROL OF THE CONTROL OF THE CONTROL OF THE CONTROL OF THE CONTROL OF THE CONTROL OF THE CONTROL OF THE CONTROL OF THE CONTROL OF THE CONTROL OF THE CONTROL OF THE CONTROL OF THE CONTROL OF THE CONTROL OF THE CONTROL OF THE CONTROL OF THE CONTROL OF THE CONTROL OF THE CONTROL OF THE CONTROL OF THE CONTROL OF THE CONTROL OF THE CONTROL OF THE CONTROL OF THE CONTROL OF THE CONTROL OF THE CONTROL OF THE CONTROL OF THE CONTROL OF THE CONTROL OF THE CONTROL OF THE CONTROL OF THE CONTROL OF THE CONTROL OF THE CONTROL OF THE CONTROL OF THE CONTROL OF THE CONTROL OF THE CONTROL OF THE CONTROL OF THE CONTROL OF THE CONTROL OF THE CONTROL OF THE CONTROL OF THE CONTROL OF THE CONTROL OF THE CONTROL OF THE CONTROL OF THE CONTROL OF THE CONTROL OF THE CONTROL OF THE CONTROL OF THE CONTROL OF THE CONTROL OF THE CONTROL OF THE CONTROL OF THE CONTROL OF THE CONTROL OF THE CONTROL OF THE CONTROL OF THE CONTROL OF THE CONTROL OF THE CONTROL OF THE CONTROL OF THE CONTROL OF THE CONTROL OF THE CONTROL OF THE CONTROL OF THE CONTROL OF THE CONTROL OF THE CONTROL OF THE CONTROL OF THE CONTROL OF THE CONTROL OF THE
Tokal He Los of boller della commence che esserva en en esserva este esse manuelle esser IP
Note that the second that the second contract the second contract the second contract the second contract that the second contract the second contract the second contract the second contract that the second contract the second contract the second contract the second contract that the second contract the second contract the second contract the second contract the second contract the second contract the second contract the second contract the second contract the second contract the second contract the second contract the second contract the second contract the second contract the second contract the second contract the second contract the second contract the second contract the second contract the second contract the second contract the second contract the second contract the second contract the second contract the second contract the second contract the second contract the second contract the second contract the second contract the second contract the second contract the second contract the second contract the second contract the second contract the second contract the second contract the second contract the second contract the second contract the second contract the second contract the second contract the second contract the second contract the second contract the second contract the second contract the second contract the second contract the second contract the second contract the second contract the second contract the second contract the second contract the second contract the second contract the second contract the second contract the second contract the second contract the second contract the second contract the second contract the second contract the second contract the second contract the second contract the second contract the second contract the second contract the second contract the second contract the second contract the second contract the second contract the second contract the second contract the second contract the second contract the second contract the second contract the second contract the
Color Color Color Color Color Color Color Color Color Color Color Color Color Color Color Color Color Color Color Color Color Color Color Color Color Color Color Color Color Color Color Color Color Color Color Color Color Color Color Color Color Color Color Color Color Color Color Color Color Color Color Color Color Color Color Color Color Color Color Color Color Color Color Color Color Color Color Color Color Color Color Color Color Color Color Color Color Color Color Color Color Color Color Color Color Color Color Color Color Color Color Color Color Color Color Color Color Color Color Color Color Color Color Color Color Color Color Color Color Color Color Color Color Color Color Color Color Color Color Color Color Color Color Color Color Color Color Color Color Color Color Color Color Color Color Color Color Color Color Color Color Color Color Color Color Color Color Color Color Color Color Color Color Color Color Color Color Color Color Color Color Color Color Color Color Color Color Color Color Color Color Color Color Color Color Color Color Color Color Color Color Color Color Color Color Color Color Color Color Color Color Color Color Color Color Color Color Color Color Color Color Color Color Color Color Color Color Color Color Color Color Color Color Color Color Color Color Color Color Color Color Color Color Color Color Color Color Color Color Color Color Color Color Color Color Color Color Color Color Color Color Color Color Color Color Color Color Color Color Color Color Color Color Color Color Color Color Color Color Color Color Color Color Color Color Color Color Color Color Color Color Color Color Color Color Color Color Color Color Color Color Color Color Color Color Color Color Color Color Color Color Color Color Color Color Color Color Color Color Color Color Color Color Color Color Color Color Color Color Color Color Color Color Color Color Color Color Color Color Color Color Color Color Color Color Color Color Color Color Color Color Color Color Color Color Color Color Color Color Color Color
There is a limitar of like between by Trucks we are more recommendation of $1002$

"Signature to

1

1

" and vertical and a

A STATE OF THE STATE OF THE STATE OF THE STATE OF THE STATE OF THE STATE OF THE STATE OF THE STATE OF THE STATE OF THE STATE OF THE STATE OF THE STATE OF THE STATE OF THE STATE OF THE STATE OF THE STATE OF THE STATE OF THE STATE OF THE STATE OF THE STATE OF THE STATE OF THE STATE OF THE STATE OF THE STATE OF THE STATE OF THE STATE OF THE STATE OF THE STATE OF THE STATE OF THE STATE OF THE STATE OF THE STATE OF THE STATE OF THE STATE OF THE STATE OF THE STATE OF THE STATE OF THE STATE OF THE STATE OF THE STATE OF THE STATE OF THE STATE OF THE STATE OF THE STATE OF THE STATE OF THE STATE OF THE STATE OF THE STATE OF THE STATE OF THE STATE OF THE STATE OF THE STATE OF THE STATE OF THE STATE OF THE STATE OF THE STATE OF THE STATE OF THE STATE OF THE STATE OF THE STATE OF THE STATE OF THE STATE OF THE STATE OF THE STATE OF THE STATE OF THE STATE OF THE STATE OF THE STATE OF THE STATE OF THE STATE OF THE STATE OF THE STATE OF THE STATE OF THE STATE OF THE STATE OF THE STATE OF THE STATE OF THE STATE OF THE STATE OF THE STATE OF THE STATE OF THE STATE OF THE STATE OF THE STATE OF THE STATE OF THE STATE OF THE STATE OF THE STATE OF THE STATE OF THE STATE OF THE STATE OF THE STATE OF THE STATE OF THE STATE OF THE STATE OF THE STATE OF THE STATE OF THE STATE OF THE STATE OF THE STATE OF THE STATE OF THE STATE OF THE STATE OF THE STATE OF THE STATE OF THE STATE OF THE STATE OF THE STATE OF THE STATE OF THE STATE OF THE STATE OF THE STATE OF THE STATE OF THE STATE OF THE STATE OF THE STATE OF THE STATE OF THE STATE OF THE STATE OF THE STATE OF THE STATE OF THE STATE OF THE STATE OF THE STATE OF THE STATE OF THE STATE OF THE STATE OF THE STATE OF THE STATE OF THE STATE OF THE STATE OF THE STATE OF THE STATE OF THE STATE OF THE STATE OF THE STATE OF THE STATE OF THE STATE OF THE STATE OF THE STATE OF THE STATE OF THE STATE OF THE STATE OF THE STATE OF THE STATE OF THE STATE OF THE STATE OF THE STATE OF THE STATE OF THE STATE OF THE STATE OF THE STATE OF THE STATE OF THE STATE OF THE STATE OF THE STATE OF THE STATE OF THE STA

Land Barbara Brugar por

5 5 5 cm

#### <u>M A Y</u> <u>T E R M</u> <u>1 9 7 1</u>

ON MOTION of Councilman Mayfield, seconded by Councilman Wilson, that the Reports of the various County Officials and County Institutions be Accepted, treat same as read, approved, made a matter of record and filed. The foregoing Motion was unanimously Adopted by Acclamation. Total present-5. Absent-0.

ON MOTION of Councilman Mayfield, seconded by Judge Frost, the Meeting was adjourned.

#### JUNE TERM 1971

STATE OF TENNESSEE )

WEDNESDAY, JUNE 2, 1971

COUNTY OF HAMILTON )

BE IT REMEMBERED, That on this the 2nd day of June, 1971, a Regular Meeting of the County Council was begun and held at the Courthouse, in the City of Chattanooga, when the following proceedings were had, to-wit:-

Present and presiding, the Honorable Chester L. Frost, Chairman.

The County Court Clerk called the Roll of the Council, and the following, constituting a Quorum, answered to their names: Councilman Long, Councilman Mayfield, 'Councilman Newell, Councilman Wilson and Judge Frost. Total present-5. Absent-0.

The Invocation was given by Reverend Carl C. Murray, Pastor of the Northside Presbyterian Church, who was County Chaplain for the day.

ON MOTION of Councilman Mayfield, seconded by Councilman Wilson, to dispense with the reading of the Minutes of the previous meeting, treat same as read, approved, made a matter of record and filed. The foregoing Motion was unanimously Adopted by Acclamation. Total present-5. Absent-0.

ON MOTION of Judge Frost, seconded by Councilman Mayfield, that Mr. Harry
White be appointed to the Board of Trustees of Bork Memorial Hospital for a term of four

(4) years. The foregoing Motion was unanimously Adopted by Acclamation. Total present-5.

Absent-0.

RESOLUTION-TITLE-REZONING FROM AGRICULTURAL TO RURAL RESIDENTIAL DISTRICT A TRACT OF LAND LOCATED AT THE NE INTERSECTION OF LOVELL ROAD AND DAISY-DALLAS ROAD. THIS TRACT BEGINS AT A POINT 340' N OF THE CENTERLINE OF DAISY-DALLAS ROAD, FRONTS 320' ON THE E LINE OF LOVELL ROAD AND EXTENDS SOUTHEAST-WARDLY 1999.37' TO A POINT 290' NW OF OLD SMITH RD, THENCE SOUTHWESTWARDLY ALONG THE W LINE OF THE SEDMAN AND GRIFFIN PROPERTY FOR SOME 570' TO A POINT 340' N OF THE CENTERLINE OF DAISY-DALLAS RD, THENCE NORTH-WESTWARDLY, BEING 340' N OF AND PARALLEL WITH DAISY-DALLAS RD, FOR SOME 2190' TO LOVELL ROAD.

BE IT RESOLVED, BY THE COUNTY COUNCIL OF HAMILTON COUNTY, TENNESSEE, IN SESSION ASSEMBLED:-

WHEREAS, the Metro@Development Corporation petitioned The Chattanooga-Hamilton County Regional Planning Commission to rezone a tract of land located at the Northeast intersection of Lovell Road and Daisy-Dallas Road, and said Planning Commission after hearing recommended that said petition be approved; and

WHEREAS, the Metro Development corporation requested that the County Council consider said petition and notice has been published in a newspaper in general circulation in Hamilton County that the County Council would hold a public hearing on June 2, 1971, concerning the passage of this Resolution, as required by law, and such hearing having been held.

NOW, THEREFORE, BE IT RESOLVED, BY THE COUNTY COUNCIL OF HAMILTON COUNTY, TENNESSEE, IN SESSION ASSEMBLED: That the Zoning Resolution of Hamilton County be

amended to rezone from Agricultural to Rural Residential District a tract of land located at the NE intersection of Lovell Road and Daisy-Dallas Rd. This tract begins at a point 340'N of the centerline of Daisy-Dallas Rd., fronts 320' on the E line of Lovell Rd. and extends Southeastwardly 1999.37' to a point 290' NW of Old Smith Rd., thence Southwestwardly along the W line of the Sedman and Griffin property for some 570' to a point 340' N of the centerline of Daisy-Dallas Rd., thence Northwestwardly, being 340' N of and parallel with Daisy-Dallas Rd., for some 2190' to Lovell Road.

BE IT FURTHER RESOLVED, that this Resolution take effect from and after its passage, the public welfare requiring it.

/s/ ' Jack D. Mayfield
MEMBER OF THE COUNTY COUNCIL

ON MOTION of Councilman Mayfield, seconded by Councilman Long, the foregoing Resolution was unanimously Adopted by Acclamation. Total present-5. Absent-0.

RESOLUTION-TITLE-REZONING FROM AGRICULTURAL DISTRICT TO LOCAL BUSINESS DISTRICT A TRACT OF LAND LOCATED AT THE SOUTHWEST INTERSECTION OF BRAMLETT ROAD AND WARE BRANCH ROAD, ALSO KNOWN AS OLD BIRCHWOOD ROAD. THIS TRACT FRONTS 100' ON THE SOUTH LINE OF BRAMLETT ROAD, FRONTS 208' ON THE WEST LINE OF WARE BRANCH ROAD AND EXTENDS WESTWARDLY 100', THENCE NORTHWESTWARDLY 208' TO BRAMLETT ROAD.

BE IT RESOLVED, BY THE COUNTY COUNCIL OF HAMILTON COUNTY, TENNESSEE, IN SESSION ASSEMBLED:-

WHEREAS, Mr. Jimmy C. Bettis petitioned The Chattanooga-Hamilton County

Regional Planning Commission to rezone a tract of land located at the Southwest intersection of Bramlett Road and Ware Branch Road, and said Planning Commission after hearing
recommended that said petition be denied; and

WHEREAS, Mr. Bettis requested that the County Council consider said petition and notice has been published in a newspaper in general circulation in Hamilton County that the County Council would hold a public hearing on June 2, 1971, concerning the passage of this Resolution, as required by law, and such hearing having been held.

NOW, THEREFORE, BE IT RRESOLVED, BY THE COUNTY COUNCIL OF HAMILTON COUNTY,
TENNESSEE, IN SESSION ASSEMBLED: That the Zoning Resolution of Hamilton County be
amended to rezone from Agricultural District to Local Business District a tract of land
located at the Southwest intersection of Bramlett Road and Ware Branch Road, also known
as Old Birchwood Road. This tract fronts 100' on the South line of Bramlett Road,
fronts 208' on the West line of Ware Branch Road and extends Westwardly 100', thence
Northwestwardly 208' to Bramlett Road.

BE IT FURTHER RESOLVED, that this Resolution take effect from and after its passage, the public welfare requiring it.

/s/	1	30b	Long	
MEMBER	OF	THE	COUNTY	COUNCIL

Action	taken	Denied

ON MOTION of Judge Frost, seconded by Councilman Long, the foregoing Resolution was unanimously <u>DENIED</u> by Acclamation. Total present-5. Absent-0.

RESOLUTION-TITLE-REZONING FROM RURAL RESIDENTIAL TO LOCAL BUSINESS DISTRICT A TRACT OF LAND LOCATED IN THE 4900 BLOCK OF HIGHWAY 58, BEING THE E SIDE OF HIGHWAY 58, 500 FEET N OF OAKWOOD DR. THIS TRACT BEGINS AT A POINT 500' N OF THE N LINE OF OAKWOOD DR., FRONTS 782' ON THE E LINE OF HIGHWAY 58 AND EXTENDS SW SOME 520' TO A POINT 290' E OF AND PARALLEL WITH HIGHWAY 58, THENCE SW ALONG A LINE 290' E OF AND PARALLEL WITH HIGHWAY 58 FOR SOME 200' TO THE EXISTING LOCAL BUSINESS ZONING LINE, THENCE NW 290' TO HIGHWAY 58.

BE IT RESOLVED, BY THE COUNTY COUNCIL OF HAMILTON COUNTY, TENNESSEE, IN SESSION ASSEMBLED:-

WHEREAS, Mr. J. P. Sweeney petitioned The Chattanooga-Hamilton County Regional Planning Commission to rezone a tract of land located in the 4900 Block of Highway 58, and said Planning Commission after hearing recommended that said petition be approved, subject to substantial assurance that the 5 lane portion proposed for Highway 58 will extend to the above described property; and

WHEREAS, Mr. Sweeney requested that the County Council consider said petition and notice has been published in a newspaper in general circulation in Hamilton County that the County Council will hold a public hearing on June 2, 1971, concerning the passage of this Resolution, as required by law, and such hearing having been held.

NOW, THEREFORE, BE IT RESOLVED, BY THE COUNTY COUNCIL OF HAMILTON COUNTY,

TENNESSEE, IN SESSION ASSEMBLED: That the Zoning Resolution of Hamilton County be
amended to rezone from Rural Residential to Local Business District a tract of land
located in the 4900 Block of Highway 58, being the E side of Highway 58, 500' N of Oakwood Dr. This tract begins at a point 500' N of the N line of Oakwood Dr., fronts 782'
on the East line of Highway 58 and extends SW some 520' to a point 290' E of and parallel
with Highway 58, thence SW along a line 290' E of and parallel with Highway 58 for some
200' to the existing local business zoning line, thence NW 290' to Highway 58.

BE IT FÜRTHER RESOLVED, that this Resolution take effect from and after its passage, the public welfare requiring it.

/s/ Jack D. Mayfield
MEMBER OF THE COUNTY COUNCIL

ON MOTION of Councilman Mayfield, seconded by Councilman Newell, the foregoing Resolution was unanimously Adopted by Acclamation. Total present-5. Absent-0.

ON MOTION of Councilman Wilson, seconded by Councilman Mayfield, and when no one appeared in the interest of said cause, the Council voted unanimously to <u>DENY</u> the Petition of Mr. Wayne A. Butler and Mr. H. Charlie Holder to approve a Conditional Permit to erect a three unit apartment on Austin Drive. Total present-5. Absent-0.

#### 

ON MOTION of Judge Frost, seconded by Councilman Mayfield, to hear Resolution #52 (Petition to rezone-Mrs. Albert Penney, et al). The foregoing Motion was unanimously Adopted by Acclamation. Total present-5. Absent-0.

RESOLUTION-TITLE-REZONING FROM AGRICULTURAL DISTRICT
TO INDUSTRIAL DISTRICT A TRACT OF LAND LOCATED ON BOTH
SIDES OF GOLD POINT CIRCLE ROAD SOME 600' SOUTH OF ITS
INTERSECTION OF FAIRVIEW ROAD. THIS 65 ACRE TRACT FRONTS
SOME 1750' ON THE WEST LINE AND SOME 1550' ON THE EAST
LINE OF THE SOUTH END OF GOLD POINT CIRCLE ROAD AND EXTENDS
SOUTHWESTWARDLY 600', THENCE NORTHWESTWARDLY IN AN IRREGULAR
LINE ALONG THE STEIN TRACT 1279', THENCE NORTHEASTWARDLY
ALONG THE EASTERN LINE OF THE PHILLIP TRACT SOME 2000' TO
GOLD POINT CIRCLE AND CONTINUING ACROSS SAID ROAD NORTHEASTWARDLY 475', THENCE SOUTHEASTWARDLY ALONG THE G. E.
RAULSTON WEST LINE 1410', THENCE SOUTHWESTWARDLY ALONG THE
EVELYN MONTGOMERY LINE 1200' TO GOLD POINT CIRCLE ROAD.
EXCLUDING A 100' X 210' LOT AND A 100' X 300' LOT AT THE
NORTHEAST CORNER OF TRACT.

BE IT RESOLVED, BY THE COUNTY COUNCIL OF HAMILTON COUNTY, TENNESSEE, IN SESSION ASSEMBLED:-

WHEREAS, Mrs. Albert G. Penney and Family petitioned The Chattanooga-Hamilton County Regional Planning Commission to rezone a tract of land located on both sides of Gold Point Circle Road some 600' South of its intersection of Fairview Road, and said Planning Commission after hearing recommended that said petition be denied; and

WHEREAS, Mrs. Penney and Family requested that the County Council consider said petition and notice has been published in a newspaper in general circulation in Hamilton County that the County Council will hold a public hearing on June 2, 1971, concerning the passage of this Resolution, as required by law, and such hearing having been held.

NOW, THEREFORE, BE IT RESOLVED, BY THE COUNTY COUNCIL OF HAMILTON COUNTY,

TENNESSEE, IN SESSION ASSEMBLED: That the Zoning Resolution of Hamilton County be amended to rezone from Agricultural District to Industrial District a tract of land located on both sides of Gold Point Circle Road some 600' South of its intersection of Fairview Road. This 65 acre tract fronts some 1750' on the West line and some 1550' on the East line of the South end of Gold Point Circle Road and extends Southwestwardly 600', thence Northwestwardly in an irregular line along the Stein tract 1279', thence Northeastwardly along the Eastern line of the Phillip tract some 2000' to Gold Point Circle and continuing along the G. E. Raulston West line 1410', thence Southwestwardly along the Evelyn Montgomery line 1200' to Gold Point Circle Road. Excluding a 100' x 210' lot and 100' x 300' lot at the Northeast corner of tract:

BE IT FURTHER RESOLVED, that this Resolution take effect from and after its passage, the public welfare requiring it.

/s/ Chester L. Frost '
MEMBER OF THE COUNTY COUNCIL

Action taken <u>DENIED</u>

ON MOTION of Judge Frost, seconded by Councilman Mayfield, the foregoing

Resolution was unanimously <u>DENIED</u> by Acclamation, and the County Attorney was instructed to look into the matter for certain violations on said property in question, and to report back to the County Council on his findings. Total present-5. Absent-0.

RESOLUTION-TITLE-TO AMEND THE COUNTY GENERAL FUND BUDGET BY ADDING OR DEDUCTING THE FOLLOWING:

ADD - HEALTH DEPT. - IMMUNIZATION PROJECT FEDERAL - \$6,700.00

DEDUCT - HEALTH DEPT. - COUNTY WIDE FAMILY PLANNING FEDERAL - (41.00)

\$6,659.00

BE IT RESOLVED, BY THE COUNTY COUNCIL OF HAMILTON COUNTY, TENNESSEE, IN SESSION ASSEMBLED:-

WHEREAS, Federal Funds are available in the current fiscal year in certain programs; and

WHEREAS, Fèderal Funds in certain programs have been reduced.

NOW, THEREFORE, BE IT RESOLVED, BY THE COUNTY COUNCIL OF HAMILTON COUNTY, TENNESSEE, IN SESSION ASSEMBLED: That the County General Fund Budget be amended by adding Health Department Immunization Project \$6,700.00, and by deducting Health Department County Wide Family Planning Project \$41.00.

BE IT FURTHER RESOLVED, that this Resolution take effect from and after its passage, the public welfare requiring it.

/s/ Chester L. Frost
MEMBER OF THE COUNTY COUNCIL

ON MOTION of Judge Frost, seconded by Councilman Wilson, the foregoing Resolution was unanimously Adopted on a Roll Call vote, with the following members of the County Council being present and voting "Aye": Councilman Long, Councilman Mayfield, Councilman Newell, Councilman Wilson and Judge Frost. Total present-5. Absent-0.

RESOLUTION-TITLE-TO DECLARE MCKENZIE LANE A DISTRICT ROAD.

BE IT RESOLVED, BY THE COUNTY COUNCIL OF HAMILTON COUNTY, TENNESSEE, IN SESSION ASSEMBLED:-

THAT, McKenzie Lane leading from Ooltewah-Georgetown Road in an easterly direction 0.27 of a mile to a turn-around, be declared a district road 5th Class.

The above named road is located in the 2nd Civil District, on Snow Hill #9 Quadrangle 0.95 of a mile south of Mahan Gap Road and is an old chert road with a 40' R/W.

BE IT FURTHER RESOLVED, That this Resolution take effect from and after its passage, the public welfare requiring it.

/s/ Bob Long
MEMBER OF THE COUNTY COUNCIL

ON MOTION of Councilman Long, seconded by Councilman Mayfield, the foregoing Resolution was unanimously Adopted by Acclamation. Total present-5. Absent-0.

RESOLUTION-TITLE-ACCEPTING THE BID OF ARTHUR A. PATY, JR. FOR 1100 SQUARE YARDS OF CARPET FULLY INSTALLED FOR THE HAMILTON COUNTY COURTROOMS IN THE AMOUNT OF \$7,535.00. PRICE PER YARD \$6.85.

BE IT RESOLVED, BY THE COUNTY COUNCIL OF HAMILTON COUNTY, TENNESSEE, IN SESSION ASSEMBLED:-

WHEREAS, in response to public advertisement bids were received for the purchase of 1100 square yeards of carpet; and

WHEREAS, the bid of Arthur A. Paty, Jr. was considered the lowest and best bid received.

NOW, THEREFORE, BE IT RESOLVED, BY THE COUNTY COUNCIL OF HAMILTON COUNTY,

TENNESSEE, IN SESSION ASSEMBLED: That the Purchasing Agent is hereby authorized to accept
the bid of Arthur A. Paty, Jr. for 1100 square yards of carpet in the amount of \$7,535.00.

Price per yard \$6,85.

Same to be paid out of the County General Fund.

BE IT FURTHER RESOLVED, That this Resolution take effect from and after its passage, the public welfare requiring it.

/s/ Frank Newell
MEMBER OF THE COUNTY COUNCIL

ON MOTION of Councilman Newell, seconded by Judge Frost, the foregoing Resolution was unanimously Adopted on a Roll Call vote, with the following members of the County Council being present and voting "Aye": Councilman Long, Councilman Mayfield, Councilman Newell, Councilman Wilson and Judge Frost. Total present-5. Absent-0.

RESOLUTION-TITLE-ACCEPTING BID OF AUSTIN MOTORS, INC. FOR TWO NEW 1971 MODEL PLYMOUTH AUTOMOBILES LESS TWO TRADE-INS FOR THE ASSESSOR OF PROPERTY IN THE AMOUNT OF \$4801.22.

BE IT RESOLVED, BY THE COUNTY COUNCIL OF HAMILTON COUNTY, TENNESSEE, IN SESSION ASSEMBLED:-

WHEREAS, in response to public advertisement bids were received for the purchase of two automobiles and,

WHEREAS, the bid of Austin Motors, Inc. was considered the lowest and best bid received.

NOW THEREFORE BE IT RESOLVED BY THE COUNTY COUNCIL OF HAMILTON COUNTY,

TENNESSEE IN SESSION ASSEMBLED: That the Purchasing Agent is hereby authorized to

accept the bid of Austin Motors, Inc. for two automobiles in the amount of \$4801.22.

Same to be paid out of the County General Fund.

BE IT FURTHER RESOLVED: That this resolution take effect from and after its passage, the public welfare requiring it.

/s/ Frank Newell
MEMBER OF THE COUNTY COUNCIL

ON MOTION of Councilman Newell, seconded by Councilman Mayfield, the foregoing Resolution was unanimously Adopted on a Roll Call vote, with the following members of the

County Council being present and voting "Aye": Councilman Long, Councilman Mayfield, Councilman Newell, Councilman Wilson and Judge Frost. Total present-5. Absent-0.

RESOLUTION-TITLE-TO DECLARE LAKESHORE LODGE CIRCLE ROAD A, DISTRICT ROAD.

BE IT RESOLVED, BY THE COUNTY COUNCIL OF HAMILTON COUNTY, TENNESSEE, IN SESSION ASSEMBLED:-

THAT, Lakeshore Lodge Circle Road extending from Lake Resort Terrace in a northerly and easterly direction 0.50 of a mile to a dead end, be declared a district road 3rd Class.

The above named road is in the 3rd Civil District, on East Chattanooga #1 Quadrangle near Lakeshore Lodge, has a 50' R/W, a stone base and an old oil pavement.

BE IT FURTHER RESOLVED, That this Resolution take effect from and after its passage, the public welfare requiring it.

/s/ Chester L. Frost MEMBER OF THE COUNTY COUNCIL

ON MOTION of Judge Frost, seconded by Councilman Mayfield, the foregoing Resolution was unanimously Adopted by Acclamation. Total present-5. Absent-0.

Judge Frost notified the County Council that on June 1, 1971, Mr. Harry G. Carpenter, County Auditor, tendered his resignation, to be effective June 15, 1971.

ON MOTION of Councilman Long, seconded by Councilman Mayfield, the Meeting was adjourned.

the state of the state of the state of the state of the state of the state of the state of the state of the state of the state of the state of the state of the state of the state of the state of the state of the state of the state of the state of the state of the state of the state of the state of the state of the state of the state of the state of the state of the state of the state of the state of the state of the state of the state of the state of the state of the state of the state of the state of the state of the state of the state of the state of the state of the state of the state of the state of the state of the state of the state of the state of the state of the state of the state of the state of the state of the state of the state of the state of the state of the state of the state of the state of the state of the state of the state of the state of the state of the state of the state of the state of the state of the state of the state of the state of the state of the state of the state of the state of the state of the state of the state of the state of the state of the state of the state of the state of the state of the state of the state of the state of the state of the state of the state of the state of the state of the state of the state of the state of the state of the state of the state of the state of the state of the state of the state of the state of the state of the state of the state of the state of the state of the state of the state of the state of the state of the state of the state of the state of the state of the state of the state of the state of the state of the state of the state of the state of the state of the state of the state of the state of the state of the state of the state of the state of the state of the state of the state of the state of the state of the state of the state of the state of the state of the state of the state of the state of the state of the state of the state of the state of the state of the state of the state of the state of the state of the state of the s

•

CHAIRMAN

STATE OF TENNESSEE )
COUNTY OF HAMILTON )

WEDNESDAY, JUNE 16, 1971

BE IT REMEMBERED, That on this the 16th day of June, 1971, a Regular Meeting of the County Council was begun and held at the Courthouse, in the City of Chattanooga, when the following proceedings were had, to-wit:-

Present and presiding, the Honorable Chester L. Frost, Chairman.

The County Court Clerk called the Roll of the Council, and the following, constituting a Quorum, answered to their names: Councilman Long, Councilman Mayfield, Councilman Newell, Councilman Wilson and Judge Frost. Total present-5. Absent-0.

The Invocation was given by Reverend Donald Lasley, Pastor of the Oak Street Baptist Church of Soddy, Tennessee who was County Chaplain for the day.

ON MOTION of Councilman Mayfield, seconded by Councilman Wilson, to dispense with the reading of the Minutes of the previous Meeting, treat same as read, approved, made a matter of record and filed. The foregoing Motion was unanimously Adopted by Acclamation. Total present-5. Absent-0.

ON MOTION of Councilman Long, seconded by Councilman Wilson, to <u>DENY</u> Resolution #137 (C. K. McNabb), petition to rezone. (Mr. C. K. McNabb not being present at this time). The foregoing Motion to DENY said petition #137 was Adopted, with Councilman Mayfield voting "Nay". Total present-5. Absent-0.

RESOLUTION-TITLE-REZONING FROM AGRICULTURAL DISTRICT TO RURAL RESIDENTIAL DISTRICT A TRACT OF LAND LOCATED IN THE 6300 BLOCK OF DAYTON PIKE OR U.S. 27, BETWEEN DAYTON PIKE AND HIGHWAY 153 ADJOINING THE GRACE NAZARENE CHURCH. THIS TRACT BEGINS AT A POINT 340' EAST OF THE CENTERLINE OF DAYTON PIKE IN THE SOUTH LINE OF THE GRACE NAZARENE CHURCH PROPERTY, AND EXTENDS SOUTHEASTWARDLY 336.2' AND NORTHEASTWARDLY 195.2' ALONG SAID PROPERTY LINE TO HIGHWAY 153, FRONTS 224.6' ON THE WEST LINE OF HIGHWAY 153, THENCE NORTHWESTWARDLY 208.3' THENCE SOUTHWESTWARDLY 231.5', THENCE WEST 52.3', THENCE SOUTH ALONG THE WEST LINE OF GRUBB ROAD AND ITS EXTENSION FOR 634.47', THENCE SOUTHWESTWARDLY 132.98', THENCE WEST , THENCE NORTHEASTWARDLY 764.45' TO THE LIMITS OF THE EXISTING RURAL RESIDENTIAL ZONING, THENCE NORTH-EASTWARDLY ALONG SAID ZONING LINE FOR 613'.

BE IT FURTHER RESOLVED, BY THE COUNTY COUNCIL OF HAMILTON COUNTY, TENNESSEE, IN SESSION ASSEMBLED:--

WHEREAS, Mr. T. Robert and Elizabeth H. Varner petitioned the ChattanoogaHamilton County Regional Planning Commission to rezone a tract of land located in the
6300 Block of Dayton Pike, and said Planning Commission after hearing recommended that
said petition be approved; and

WHEREAS, Mr. Varner requested that the County Council consider said petition and notice has been published in a newspaper in general circulation in Hamilton County that the County Council would hold a public hearing on June 16, 1971, concerning the passage of this Resolution, as required by law, and such hearing having been held.

NOW, THEREFORE, BE IT RESOLVED, BY THE COUNTY COUNCIL OF HAMILTON COUNTY,
TENNESSEE, IN SESSION ASSEMBLED: That the Zoning Resolution of Hamilton County be amended to rezone from Agricultural District to Rural Residential District a tract of land located in the 6300 Block of Dayton Pike or U.S. 27, between Dayton Pike and Highway 153 adjoining the Grace Nazarene Church. This tract begins at a point 340' East of the centerline of Dayton Pike in the South line of the Grace Nazarene Church property, and extends Southeastwardly 336.2' and Northeastwardly 195.2' along said property line to Highway 153, fronts 224.6' on the West line of Highway 153, thence Northwestwardly 208.3' thence Southwestwardly 231.5', thence West 52.3', thence South along the West line of Grubb Road and its extension for 634.47', thence Southwestwardly 132.98', thence West 484.44', thence Northeastwardly 764.45' to the limits of the existing Rural Residential zoning, thence Northeastwardly along said zoning line for 613'.

BE IT FURTHER RESOLVED, that this Resolution take effect from and after its passage, the public welfare requiring it.

______/s/_ Luke Wilson
MEMBER OF THE COUNTY COUNCIL

ON MOTION of Councilman Long as seconded by Councilman Wilson, the foregoing Resolution was unanimously Adopted by Acclamation. Total present-5. Absent-0.

RESOLUTION-TITLE-REZONING FROM RURAL RESIDENTIAL DISTRICT TO LOCAL BUSINESS DISTRICT A TRACT OF LAND LOCATED IN THE 4400 BLOCK OF OAKWOOD DRIVE, BEING ON THE SOUTH SIDE OF OAKWOOD 97.8' EAST OF HIGHWAY 58. THIS TRACT BEGINS AT A POINT 97.8' EAST OF THE EAST LINE OF HIGHWAY 58, FRONTS 88' ON THE SOUTH LINE OF OAKWOOD DRIVE AND EXTENDS SOUTHWEST BETWEEN PARALLEL LINES FOR 185.65', BEING A PART OF LOT 5, BLOCK 1, CARR FARM.

BE IT RESOLVED, BY THE COUNTY COUNCIL OF HAMILTON COUNTY, TENNESSEE, IN SESSION ASSEMBLED:-

WHEREAS, Mr. Ramon G. Patterson petitioned The Chattanooga-Hamilton County
Regional Planning Commission to rezone a tract of land located in the 4400 Block of Oakwood Drive, and said Planning Commission after hearing recommended that said petition be
denied; and

WHEREAS, Mr. Patterson requested that the County Council consider said petition and notice has been published in a newspaper in general circulation in Hamilton County that the County Council would hold a public hearing on June 16, 1971, concerning the passage of this Resolution, as required by law, and such hearing having been held.

NOW, THEREFORE, BE IT RESOLVED, BY THE COUNTY COUNCIL OF HAMILTON COUNTY,
TENNESSEE, IN SESSION ASSEMBLED: That the Zoning Resolution of Hamilton County be amended to rezone from Rural Residential District to Local Business District a tract of land located in the 4400 Block of Oakwood Drive, being on the South side of Oakwood 97.8' East of Highway 58. This tract begins at a point 97.8' East of the East line of Highway 58, fronts 88' on the South line of Oakwood Drive and extends Southwest between parallel lines for 185.65', being a part of Lot 5, Block 1, Carr Farm.

BE IT FURTHER RESOLVED, that this Resolution take effect from and after its passage, the public welfare requiring it.

/s/ Bob Long
MEMBER OF THE COUNTY COUNCIL

ON MOTION of Councilman Long, seconded by Councilman Mayfield, the foregoing Resolution was unanimously Adopted by Acclamation. Total present-5. Absent-0.

ON MOTION of Councilman Newell, seconded by Councilman Wilson, to delay any action on Petition #60 (Neil Vann and/or J. I. McGhee) until the next meeting, which will be July 7, 1971. The foregoing Motion was unanimously Adopted by Acclamation. Total present-5. Absent-0.

RESOLUTION-TITLE-REZONING FROM AGRICULTURAL TO RURAL RESIDENTIAL DISTRICT A TRACT OF LAND LOCATED IN THE 7800 BLK. OF STANDIFER GAP RD., BEING ON THE N SIDE OF STANDIFER GAP RD., ACROSS THE STREET FROM HOLLY HILLS SUB. THIS TRACT BEGINS AT A POINT WHERE THE C/L OF SEC. 36, TOWNSHIP 5, RANGE 3, INTERSECTS THE N LINE OF STANDIFER GAP RD., FRONTS & 589.6' ON THE N LINE OF STANDIFER GAP RD., AND EXTENDS NE 1207.5', THENCE SE 264.7', THENCE NE 1417' TO THE C/L OF SEC. 36, THENCE NW, ALONG SAID C/L FOR 859' TO THE DIVIDING LINE OF THE E AND W HALVES OF SEC. 36, THENCE SW ALONG SAID C/L, FOR 2640' TO STANDIFER GAP ROAD.

BE IT RESOLVED, BY THE COUNTY COUNCIL OF HAMILTON COUNTY, TENNESSEE, IN SESSION ASSEMBLED:-

WHEREAS, E. Porter Yarbrough, Jr., petitioned The Chattanooga-Hamilton County Regional Planning Commission to rezone a tract of land located in the 7800 Block of Standifer Gap Road, and said Planning Commission after hearing recommended that said petition be approved; and

WHEREAS, Mr. Yarbrough requested that the County Council consider said petition and notice has been published in a newspaper in general circulation in Hamilton County that the County Council would hold a public hearing on June 16, 1971, concerning the passage of this Resolution, as required by law, and such hearing having been held.

NOW, THEREFORE, BE IT RESOLVED, BY THE COUNTY COUNCIL OF HAMILTON COUNTY,
TENNESSEE, IN SESSION ASSEMBLED: That the Zoning Resolution of Hamilton County be
amended to rezone from Agricultural to Rural Residential District a tract of land located in the 7800 Block of Standifer Gap Road, being on the North side of Standifer Gap
Road, across the street from Holly Hills Sub. This tract begins at a point where the
centerline of Section 36, Township 5, Range 3, intersects the North line of Standifer
fronts 589.6' on the North line of Standifer Gap Road,
Gap Road // and extends NE 1207.5', thence SE 264.7', thence NE 1417' to the centerline of
Section 36, thence NW, along said centerline for 859' to the dividing line of the East
and West halves of Section 36, thence SW along said centerline, for 2640' to Standifer
Gap Road.

BE IT FURTHER RESOLVED, that this Resolution take effect from and after its passage, the public welfare requiring it.

/s/ Frank Newell
MEMBER OF THE COUNTY COUNCIL

ON MOTION of Councilman Newell, seconded by Councilman Mayfield, the foregoing Resolution was unanimously Adopted by Acclamation. Total present-5. Absent-0.

3.1 L.C.

RESOLUTION-TITLE-REZONING FROM AGRICULTURAL TO LOCAL BUSINESS DISTRICT A TRACT OF LAND LOCATED IN THE 5600 BLOCK OF HIGHWAY 153, BEING BETWEEN HIGHWAY 153 AND WINDING LANE. THIS TRACT BEGINS AT A POINT 155' NORTH OF THE INTERSECTION OF HIGHWAY 153 AND WINDING LANE, FRONTS 170' ON THE EAST LINE OF HIGHWAY 153, AND EXTENDS WESTWARDLY BETWEEN PARALLEL LINES FOR SOME 135' TO THE WESTERN LINE OF WINDING LANE FORMERLY GUTH ROAD, FRONTS 170' ON THE WEST LINE OF WINDING LANE.

BE IT RESOLVED, BY THE COUNTY COUNCIL OF HAMILTON COUNTY, TENNESSEE, IN SESSION ASSEMBLED:-

WHEREAS, Mr. James F. and Sylvia J. Cofer petitioned The Chattanooga-Hamilton

County Regional Planning Commission to rezone a tract of land located in the 5600 Block

of Highway 153, and said Planning Commission after hearing recommended that said petition

be denied; and

WHEREAS, Mr. and Mrs. Cofer requested that this petition be considered by the County Council and notice has been published in a newspaper in general circulation in Hamilton County that the County Council would hold a public hearing on June 16, 1971, concerning the passage of this Resolution, as required by law, and such hearing having been held.

NOW, THEREFORE, BE IT RESOLVED, BY THE COUNTY COUNCIL OF HAMILTON COUNTY,
TENNESSEE, IN SESSION ASSEMBLED: That the Zoning Resolution of Hamilton County be
amended to rezone from Agricultural District to Local Business District a tract of land
located in the 5600 Block of Highway 153, being between Highway 153 and Winding Lane.
This tract begins at a point 155' North of the intersection of Highway 153 and Winding
Lane, fronts 170' on the East line of Highway 153, and extends Westwardly between parallel lines for some 135' to the Western line of Winding Lane formerly Guth Road, fronts
170' on the West line of Winding Lane.

BE IT FURTHER RESOLVED, that this Resolution take effect from and after its passage, the public welfare requiring it.

/s/ Luke Wilson
MEMBER OF THE COUNTY COUNCIL

ON MOTION of Councilman Wilson, seconded by Councilman Mayfield, the foregoing Resolution was unanimously Adopted by Acclamation. Total present-5. Absent-0.

Upon the appearance of Mr. C. K. McNabb, Councilman Wilson made a Motion to re-hear Resolution #137 (C. K. McNabb).

RESOLUTION-TITLE-REZONING FROM RURAL RESIDENTIAL DISTRICT TO LOCAL BUSINESS DISTRICT A TRACT OF LAND BEING A PART OF LOT 7 OF THE JEWELL TRACT. THIS TRACT IS LOCATED SOME 1101 SOUTHWEST OF CLARK ROAD, FRONTS 159' ON THE NORTH LINE OF HIGHWAY 58, AND EXTENDS WEST-WARDLY SOME 267' TO T.V.A. RESERVATION LINE, THENCE NORTHWARDLY ALONG THE T.V.A. RESERVATION LINE FOR SOME 100', THENCE NORTHEASTWARDLY FOR SOME 525' TO THE WEST LINE OF JEWELL ROAD, THENCE SOUTHWESTWARDLY 200' TO HIGHWAY 58, THE POINT OF BEGINNING.

BE IT RESOLVED, BY THE COUNTY COUNCIL OF HAMILTON COUNTY, TENNESSEE, IN SESSION ASSEMBLED:-

WHEREAS, Mr. C. K. McNabb petitioned The Chattanooga-Hamilton County Regional Planning Commission to rezone a tract of land located southwest of Clark Road and fronts on the North line of Highway 58, and said Planning Commission after hearing recommended that said petition be denied; and

WHEREAS, Mr. McNabb requested that the County Council consider said petition and notice has been published in a newspaper in general circulation in Hamilton County that the County Council would hold apublic hearing on March 17, 1971 concerning the passage of this Resolution as required by law, and such hearing having been held.

NOW, THEREFORE, BE IT RESOLVED, BY THE COUNTY COUNCIL OF HAMILTON COUNTY,

TENNESSEE, IN SESSION ASSEMBLED: That the Zoning Resolution of Hamilton County be amended to rezone from Rural Residential District to Local Business District a tract of land being a part of Lot 7 of the Jewell Tract. This tract is located some 1101' Southwest of Clark Road, fronts 159' on the North line of Highway 58, and extends Westwardly some 267' to T.V.A. Reservation Line, thence Northwardly along the T.V.A. Reservation line for some 100', thence Northeastwardly for some 525' to the West line of Jewell Road, thence Southwestwardly 200' to Highway 58, the point of beginning.

BE IT FURTHER RESOLVED, that this Resolution take effect from and after its passage, the public welfare requiring it.

/s/ Luke Wilson
MEMBER OF THE COUNTY COUNCIL

I agree to make any changes or move any buildings now standing at my own expense on the property on Highway 58 now leased by H. K. Hatler if the State of Tennessee needs additional right of way when undertaking new construction of Highway 58.

May 16, 1971

C. K. McNABB, owner

/s/ C. K. McNabb

State of Tennessee

County of Hamilton

Sworn & subscribed before me this 18th day of May, 1971.

/s/ Charlie H. Armstrong, notary public
My Commission Expires Oct. 8, 1972

ON MOTION of Councilman Wilson, seconded by Councilman Mayfield, the foregoing Resolution was Adopted by Acclamation, with Councilman Long voting "Nay". Total present-5. Absent-0.

RESOLUTION-TITLE-RESOLUTION FOR LEVYING OF LOCAL
BUSINESS ACTIVITIES TAX.

WHEREAS, the 87th General Assembly of Tennessee, by Chapter 387 of the Public Acts of 1971 enacted the "Business Tax Act", wherein certain privileges are defined and

provided that each County and Municipality wherein the privileges are conducted may levy a privilege tax upon such privileges not to exceed the rate fixed and provided in the act, and

WHEREAS, revenues formerly available to the counties and municipalities are no longer available because the laws providing for them have been repealed, effective June 1, 1971, resulting in the loss of revenues to counties and municipalities, and

WHEREAS, it is important that Hamilton County have the amount of revenue formerly available by virtue of the laws that have now been repealed, and

WHEREAS, it is necessary that the governing body of Hamilton County, Tennessee levy the taxes provided in the "Business Tax Act" for the said taxes to be available to Hamilton County.

NOW, THEREFORE, BE IT RESOLVED BY THE Hamilton County Council of Hamilton County, Tennessee that the taxes provided in Chapter 387 of the Public Acts of 1971, and any amendments thereto, known as the "Business Tax Act" are hereby enacted, ordained and levied on the business, business activities, vocations, or occupations doing business or exercising a taxable privilege as provided by said Act, in Hamilton County, Tennessee at the rates and in the manner prescribed by the said Act. The proceeds of the privilege taxes herein levied shall be apportioned to the various funds according to the subdivision of the property tax levy.

BE IT FURTHER RESOLVED that all resolutions of the County Council of Hamilton County, Tennessee which are in conflict with this resolution are hereby repealed.

BE IT FURTHER RESOLVED that Ithis resolution shall take effect June 1, 1971, the public welfare requiring it. This resolution shall be spread upon the minutes of the Hamilton County Council.

Passed this 16th day of June, 1971.

/s/ Chester L. Frost
MEMBER OF THÉ COUNTY COUNCIL

ACTION Approved

ON MOTION of Judge Frost, seconded by Councilman Mayfield, the foregoing Resolution was unanimously Adopted on a Roll Call vote, with the following members of the County Council being present and voting "Aye": Councilman Long, Councilman Mayfield, Councilman Newell, Councilman Wilson and Judge Frost. Total present-5. Absent-0.

RESOLUTION-TITLE-RATIFYING AND APPROVING HOUSE BILL NO. 939, CHAPTER NO. 135, PRIVATE ACTS OF 1971.

BE IT RESOLVED, BY THE COUNTY COUNCIL OF HAMILTON COUNTY, TENNESSEE, IN SESSION ASSEMBLED:-

House Bill No. 939, Chapter No. 135, Private Acts of 1971 of the State of Tennessee, is hereby ratified and approved in accordance with the Tennessee Constitution as amended, and with the Statutes, and the County Judge is directed to certify the action hereon to the Secretary of State.

BE IT FURTHER RESOLVED, That this Resolution take effect from and after its



# departmental state.

To all to whom these Presents shall come, Greeting: Ine O. Ourr . Secretary of State of the State of Tennessee, do hereby certify that the annexed is a true copy of

HOUSE BILL NO. 939

CHAPTER NO. 135

PRIVATE ACTS OF 1971

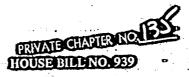
87th GENERAL ASSEMBLY

the original of which is now on file and a matter of record in this office.

In Testimony Phereof, Shave hereunto subscribed my Official Signature and by order of the Governor affixed the Great Seal of the State of Tennessee at the Department in the City of Nashville,



Secretary of State



By Holcomb

#### Substituted for: Senate Bill No. 877

#### By Ochmig 🖖

BE IT ENACTED BY THE GENERAL ASSEMBLY OF THE STATE OF TENNESSEE:

SECTION 11 Section 1 of Chapter 159 of the Private Acts of 1967 is hereby amended by deleting from the second sentence thereof, the words and figures "One Hundred (\$100.00) Dollars", and substituting in lieu thereof the following words and figures: "Two Hundred (\$200.00) Dollars".

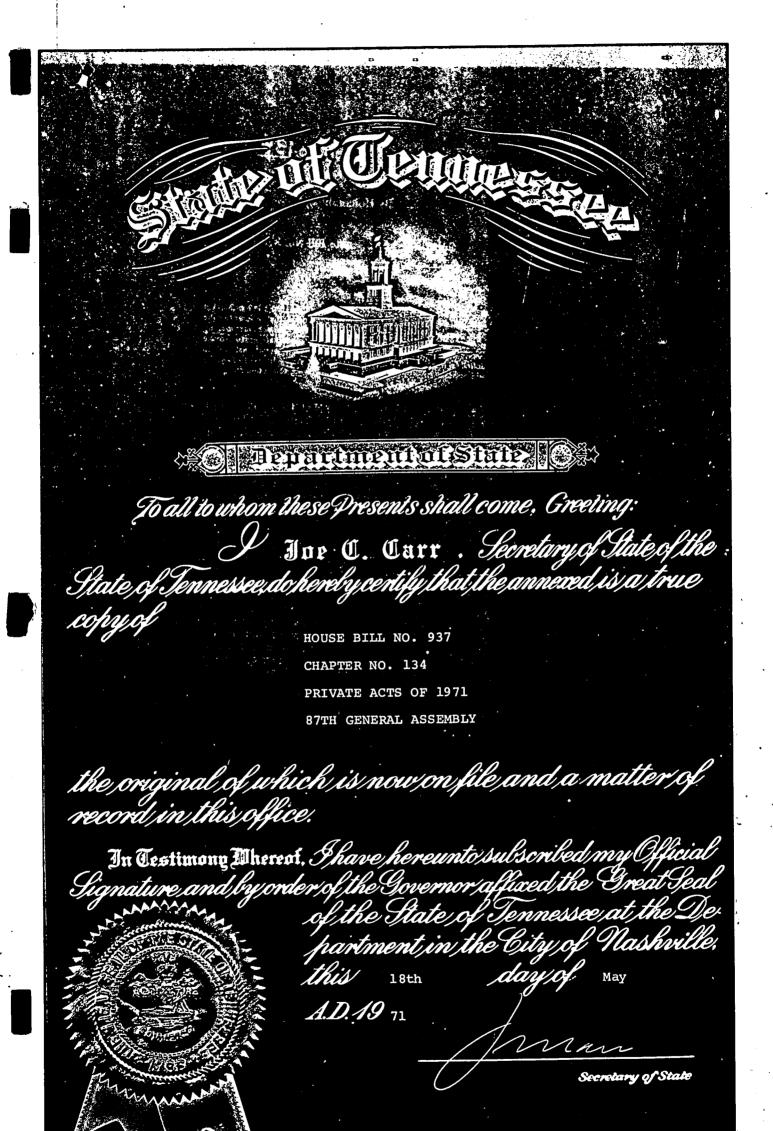
SECTION 2. This Act shall have no effect unless it is approved by a two-thirds vote of the County Council of Hamilton County at or before the next regular meeting of the Council occurring more than thirty (30) days after its approval by the Governor. Its approval or non-approval shall be proclaimed by the presiding officer of the Council and certified by him to the Secretary of State. Secretary of State.

SECTION 3. This Act shall take effect after its approval as provided in Section 2, of this Act.

PASSED: May 12, 1971

SPEAKER OF THE SENATE

APPROVED:



0 0000 0

### PRIVATE CHAPTER NO. HOUSE BILL NO. 937

By Holcomb

Substituted for: Senate Bill No. 878

By Ochmig

approved by two-thirds of the County Council of Hamilton County, Tennessee on of before the next regular meeting of said County Council occurring more than thirty days after its approval by the Cluef Executive of this State. Its approval or non-approval shall be proclaimed by the presiding officer of the body having jurisdiction to approve or the reverse, and shall be certified by him to the Secretary of State.

SECTION 3. BE IT FURTHER ENACTED, That this Act shall take effect from and after its passage, the public welfare requiring it.

PASSED: May 12, 1971


SPEAKER OF THE HOUSE OF 11.00

SPEAKER OF THE SENATE

APPROVED:

na, 14,197

GOVERNOR



## Department of State

To all to whom these Presents shall come, Greeting:

Ine C. Carr . Secretary of State of the State of Tennessee, do hereby certify that the annexed is a true copy of

HOUSE BILL NO. 812

CHAPTER NO. 148

PRIVATE ACTS OF 1971

87TH GENERAL ASSEMBLY

the original of which is now on file and a matter of record in this office.

In Testimony Thereof, Shave hereunto subscribed my Official Signature and by order of the Governor affixed the Great Seal of the State of Tennessee at the De-partment in the City of Nashville,

A.D.19

00

PRIVATE CHAPTER NO.

HOUSE BILL NO. 812

Substituted for: Senate Bill No. 1005

BE IT ENACTED BY THE GENERAL ASSEMBLY OF THE STATE OF TENNESSEE:

SECTION 1. Section 3 of Chapter 160, Private Acts of 1967, is amended by deleting the words:

"but in no event to exceed an annual amount of \$4800.00,"

from that section.

SECTION 2. This Act shall have no effect unless the same shall have been approved by two-thirds (2/3) vote of the County Council of Hamilton County, Tennessee, within sixty (60) days after its approval by the governor of the state of Tennessee. Its approval shall be proclaimed by the presiding officer of the body having jurisdiction to approve, or the reverse, and shall be certified by him to the secretary of state.

SECTION 3. This Act shall take effect on becoming a law, the public welfare requiring it, but the provisions thereof shall not become operative until validated as provided in Section 4 herein.

PASSED: May 19, 1971

PEAKER OF THE HOUSE OF REPRESENTATIVES

SPEAKER OF THE SENATE

GOVERNOR

passage, the public welfare requiring it. (PHOTOSTAT ON PAGE 250-A)

/s/ Luke Wilson
MEMBER OF THE COUNTY COUNCIL

ON MOTION of Councilman Wilson, seconded by Councilman Mayfield, the foregoing Resolution was unanimously Adopted on a Roll Call vote, with the following members of the County Council being present and voting "Aye": Councilman Long, Councilman Mayfield, Councilman Newell, Councilman Wilson and Judge Frost. Total present-5. Absent-0.

RESOLUTION-TITLE-RATIFYING AND APPROVING HOUSE BILL NO. 937, CHAPTER NO. 134, PRIVATE ACTS OF 1971.

BE IT RESOLVED, BY THE COUNTY COUNCIL OF HAMILTON COUNTY, TENNESSEE, IN SESSION ASSEMBLED:-

House Bill No. 937, Chapter No. 134, Private Acts of 1971 of the State of Tennessee, is hereby ratified and approved in accordance with the Tennessee Constitution as amended, and with the Statutes, and the County Judge is directed to certify the action hereon to the Secretary of State.

BE IT FURTHER RESOLVED, That this Resolution take effect from and after its passage, the public welfare requiring it. (PHOTOSTAT ON PAGE 250-C)

/s/ Luke Wilson
MEMBER OF THE COUNTY COUNCIL

ON MOTION of Councilman Wilson, seconded by Councilman Mayfield, the foregoing Resolution was unanimously Adopted on a Roll Call vote, with the following members of the County Council being present and voting "Aye": Councilman Long, Councilman Mayfield, Councilman Newell, Councilman Wilson and Judge Frost. Total present-5. Absent-0.

RESOLUTION-TITLE-RATIFYING AND APPROVING HOUSE BILL NO. 812, CHAPTER NO. 148, PRIVATE ACTS OF 1971.

BE IT RESOLVED, BY THE COUNTY COUNCIL OF HAMILTON COUNTY, TENNESSEE, IN SESSION ASSEMBLED:- '

House Bill No. 812, Chapter No. 148, Private Acts of 1971 of the State of Tennessee, is hereby ratified and approved in accordance with the Tennessee Constitution as amended, and with the Statutes, and the County Judge is directed to certify the action hereon to the Secretary of State.

BE IT FURTHER RESOLVED, That this Resolution take effect from and after its passage, the public welfare requiring it. (PHOTOSTAT ON PAGE 250-E)

/s/ Bob Long
MEMBER OF THE COUNTY COUNCIL

ON MOTION of Councilman Long, seconded by Councilman Mayfield, the foregoing Resolution was unanimously Adopted on a Roll Call vote, with the following members of the County Council being present and voting "Aye": Councilman Long, Councilman Mayfield, Councilman Newell, Councilman Wilson and Judge Frost. Total present-5. Absent-0.

#### JUNE TERM 1971

RESOLUTION-TITLE-RATIFYING AND APPROVING HOUSE BILL NO. 1381, CHAPTER NO. 191, PRIVATE ACTS OF 1971.

BE IT RESOLVED, BY THE COUNTY COUNCIL OF HAMILTON COUNTY, TENNESSEE, IN SESSION ASSEMBLED:-

House Bill No. 1381, Chapter No. 191, Private Acts of 1971 of the State of Tennessee, is hereby ratified and approved in accordance with the Tennessee Constitution as amended, and with the Statutes, and the County Judge is directed to certify the action hereon to the Secretary of State.

BE IT FURTHER RESOLVED, That this Resolution take effect from and after its passage, the public welfare requiring it. (FOR PHOTOSTAT SEE PAGE 252-A)

/s/ Jack D. Mayfield
MEMBER OF THE COUNTY COUNCIL

ON MOTION of Councilman Mayfield, seconded by Councilman Wilson, the foregoing Resolution was unanimously Adopted on a Roll Call vote, with the following members of the County Council being present and voting "Aye": Councilman Long, Councilman Mayfield, Councilman Newell, Councilman Wilson and Judge Frost. Total present-5. Absent-0.

COUNTY LEGAL DEPARTMENT AUTHORIZED TO PARTICIPATE IN HEARINGS WHEREIN CITY WATER COMPANY HAS MADE A REQUEST FOR INCREASE IN RATES

Judge Frost announced that the Council had authorized the County Legal Department to join with the various municipalities in Hamilton County to contest the rate increase requested by the City Water Company before the Public Service Commission.

RESOLUTION-TITLE-TO AMEND THE SCHOOL FUND BUDGET BY ADDING THE FOLLOWING:

 OPERATION OF PLANT
 \$ 48,600.00

 SCHOOL LUNCH PROGRAM
 50,000.00

 CAPITAL OUTLAY
 49,000.00

 INSTRUCTION
 22,000.00

 \$169,600.00

BE IT RESOLVED, BY THE COUNTY COUNCIL OF HAMILTON COUNTY, TENNESSEE, IN SESSION ASSEMBLED:-

WHEREAS, funds are available or will be available in the current fiscal year.

NOW, THEREFORE, BE IT RESOLVED, BY THE COUNTY COUNCIL OF HAMILTON COUNTY,


TENNESSEE, IN SESSION ASSEMBLED: That the School Fund Budget be amended by adding:

Operation of Plant - \$48,600.00; School Lunch Program - \$50,000.00; Capital Outlay - \$49,000.00; Instruction - \$22,000.00.

BE IT FURTHER RESOLVED, that this Resolution take effect from and after its passage, the public welfare requiring it.

/s/ Bob Long

ON MOTION of Councilman Long, seconded by Councilman Mayfield, the foregoing Resolution was unanimously Adopted on a Roll Call vote, with the following members of the County Council being present and voting "Aye": Councilman Long, Councilman Mayfield, Councilman Newell, Councilman Wilson and Judge Frost. Total present-5. Absent-0.



To all to whom these Presents shall come, Greeting: Ine U. Unr. Secretary of State of the State of Tennessee, do hereby certify that the annexed is a true copy of

HOUSE BILL NO. 1381

CHAPTER NO. 191

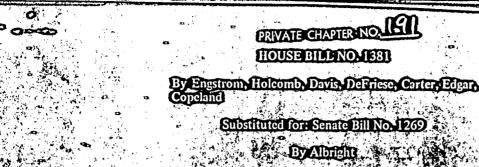
PRIVATE ACTS OF 1971

87TH GENERAL ASSEMBEY

the original of which is now on file and a matter of record in this office.

In Testimony Thereof, Shave hereunto subscribed my Official Signature and by order of the Governor affixed the Great Seal of the State of Tennessee at the Defartment in the City of Nashville,

 $\overline{AD.19}$  71



BE.IT. ENACTED BY THE GENERAL ASSEMBLY OF

SECTION 1. The Governing Board of Hamilton County, Tennessee, is authorized to appropriate funds to the Team Evaluation Center, Inc. for diagnostic and

SECTION 2. This Act shall have no effect unless it is approved by a two-thirds (2/3) vote of the County Council of Hamilton County. Its approval (or non-approval shall be proclaimed by the presiding officer of the quarterly county court and certified by him to the secretary of state.

SECTION 3. For the purpose of approving or rejecting the provisions of this Act, as provided in Section 2, it shall be effective on becoming a law, the public welfare requiring it. For all other purposes it shall become effective upon being approved as provided in Section 2.

PASSED: May 25, 1971,

PEAKER OF THE HOUSE OF REPRESENTATIVES

SPEAKER OF THE SENATE

may 28, 1971

GOVÉRNOR

RESOLUTION-TITLE-TO AMEND THE PIKE FUND BUDGET BY ADDING \$60,000.00.

BE IT RESOLVED, BY THE COUNTY COUNCIL OF HAMILTON COUNTY, TENNESSEE, IN SESSION ASSEMBLED:-

WHEREAS, additional revenue is available in the amount of \$60,000.00.

NOW, THEREFORE, BE IT RESOLVED, BY THE COUNTY COUNCIL OF HAMILTON COUNTY, TENNESSEE, IN SESSION ASSEMBLED: That the Pike Fund Budget be amended by adding \$60,000.00.

BE IT FURTHER RESOLVED, that this Resolution take effect from and after its passage, the public welfare requiring it.

/s/ Bob Long
MEMBER OF THE COUNTY COUNCIL

ON MOTION of Councilman Long, seconded by Councilman Wilson, the foregoing Resolution was unanimously Adopted on a Roll Call vote, with the following members of the County Council being present and voting "Aye": Councilman Long, Councilman Mayfield, Councilman Newell, Councilman Wilson and Judge Frost. Total present-5. Absent-0.

RESOLUTION-TITLE-TO DECLARE PROFFITT, ROAD AND SNOW HILL LANE DISTRICT ROADS.

BE IT RESOLVED, BY THE COUNTY COUNCIL OF HAMILTON COUNTY, TENNESSEE, IN SESSION ASSEMBLED:-

1 312

THAT, Proffitt Road extending from Ooltewah-Georgetown Road in a southerly direction and paralleling Interstate Highway #75 a distance of 0.52 of a mile to a dead end; and that Snow Hill Lane extending from Snow Hill Road near its intersection with the inter change of Interstate #75 at Ooltewah in a northerly direction and paralleling Interstate #75 a distance of 1.12 of a mile to a dead end, be declared district roads 2nd Class.

The above named roads are in the 2nd Civil District, on Ooltewah #2 Quadrangle, located west and northwest of Ooltewah, have at least a 50' R/W which is included in the R/W of Interstate Highway #75, and a stone base. They have an oil penetration surface except for the north end of Snow Hill Lane which has not been oiled.

These roads were built by the State during the construction of I-75 for access purposes to some farms.

BE IT FURTHER RESOLVED, That this Resolution take effect from and after its passage, the public welfare requiring it.

/s/ Luke Wilson
MEMBER OF THE COUNTY COUNCIL

ON MOTION of Councilman Wilson, seconded by Councilman Mayfield, the foregoing Resolution was unanimously Adopted by Acclamation. Total present-5. Absent-0.

RESOLUTION-TITLE-ACCEPTING THE BID OF BOBBY J. BOWMAN AND WIFE, MONTEEN SMITH BOWMAN TO PURCHASE ALL OF LOTS NOS. SEVEN HUNDRED EIGHTY-SIX (786), SEVEN HUNDRED EIGHTY-SEVEN (787), SEVEN HUNDRED EIGHTY-NINE (789), SEVEN HUNDRED NINETY (790), SEVEN HUNDRED NINETY-ONE (791), SEVEN HUNDRED NINETY-TWO (792), SEVEN HUNDRED NINETY-THREE (793), AND SEVEN HUNDRED NINETY-FOUR (794), MISSION RIDGE LAND COMPANY'S ADDITION, AS SHOWN BY PLAT RECORDED IN PLAT BOOK 2, PAGE 25, OF THE REGISTER'S OFFICE OF HAMILTON COUNTY, TENNESSEE, EXCEPTING SUCH PORTION THEREOF AS MAY BE INCLUDED IN THE RIGHT-OF-WAY, OF WEST SIDE DRIVE, AS NOW ESTABLISHED AND LOCATED, AND FURTHER EXCEPTING ANY PORTION THEREOF LYING WESTWARDLY OF THE WESTERN LINE OF SAID WEST SIDE DRIVE, IN THE AMOUNT OF \$5,000.00.

BE IT RESOLVED, BY THE COUNTY COUNCIL OF HAMILTON COUNTY, TENNESSEE, IN SESSION ASSEMBLED:

WHEREAS, Lots Nos. Seven Hundred Eighty-Six (786), Seven Hundred Eighty-Seven (787), Seven Hundred Eighty-Nine (789), Seven Hundred Ninety (790), Seven Hundred Ninety-One (791), Seven Hundred Ninety-Two (792), Seven Hundred Ninety-Three (793), and Seven Hundred Ninety-Four (794), Mission Ridge Land Company's Addition, as shown by plat recorded in Plat Book 2, Page 25, of the Register's Office of Hamilton County, Tennessee, excepting such portion thereof as may be included in the right-of-way of West Side Drive, as now established and located and further excepting any portion thereof lying Westwardly of the Western line of said West Side Drive was purchased by Hamilton County and The City of Chattanooga on account of unpaid taxes; and

WHEREAS, said property has been appraised at a value of \$5,000.00; and WHEREAS, The Mayor and Commissioners of the City of Chattanooga have approved an offer of \$5,000.00 from Bobby J. Bowman and wife, Monteen Smith Bowman.

NOW, THEREFORE, BE IT RESOLVED, that the said offer of \$5,000.00 be approved and the County Judge be authorized to join in a quitclaim deed of conveyance in accordance with the terms of said offer, subject to the redemption laws of the State of Tennessee.

BE IT FURTHER RESOLVED, that Hamilton County and the City of Chattanooga is authorized to proceed with the closing of the transaction and the collection of the consideration and after paying the State its share of the taxes, court costs and expenses of the sale, disburse the balance pro rata, based on the tax rates between the City of Chattanooga and Hamilton County.

BE IT FURTHER RESOLVED, that this Resolution take effect from and after its passage, the public welfare requiring it.

/s/		Jack	D. May	field
MEMBER	OF	THE	COUNTY	COUNCIL

Action taken <u>Approved</u>

ON MOTION of Councilman Mayfield, seconded by Councilman Wilson, the foregoing Resolution was unanimously Adopted on a Roll Call vote, with the following members of the County Council being present and voting "Aye": Councilman Long, Councilman Mayfield, Councilman Newell, Councilman Wilson and Judge Frost. Total present-5. Absent-0.

#### OFFICE OF CRIMINAL COURT CLERK HAMILTON COUNTY CLYDE M. SANDERS, CLERK June 3, 1971

TO: HONORABLE CHESTER L. FROST, COUNTY JUDGE, HAMILTON COUNTY, TENNESSEE

REPORT OF CLERK'S FEES COLLECTED AND DISBURSED BY THE OFFICE OF THE CRIMINAL COURT CLERK AND OFFICE OF CLERK OF THE COURT OF GENERAL SESSIONS, CRIMINAL DIVISION:

FROM: May 1, 1971 THRU: May 31, 1971

Reference is made to the cash receipts in the records of both offices, which show in detail each item of collection and the same are hereby made a part of this report.

RECEIPTS:	CRIMINAL COURT	SESSIONS COURT
Balance of Fees on hand	\$ 680.77	\$ None
as of <u>May 1, 1971</u>		
Receipts for May, 1971	7,461.67	4,666.07
Excess Fees from Court of General Sessions	1,583.00	
TOT ALS:	\$ 8,363.90	\$ 4,666.07
DISBURSEMENTS: Salaries:		
Clyde M. Sanders, Clerk	<b>1</b> ,375.00	
Leon Haley, Jr.	875.00	
Edna M. Camp	675,00	
Benton H. Pitts	550.00	
Sara M. Caperton	575.00	
Charles E. Crowe	550.00	
James P. Turner	575.00	
B. Gary Harris	575.00	
Walter A. Goldston	575.00	
Gifford L. Fuller	550.00	
Chas. H. Sutherland		725.00
Chas. H. McArthur		625.00
Floyd Wiggins		550.00
Daniel Seebeck		550.00
William Knowlen		5 <b>50 •0</b> 0
Frank Coulter		550.00
Other:		
Secretary of State		
Copies of Leg. Acts	2.00	
TOTALS:	\$ 6,877.00	\$ 3,550.00
BALANCE OF FEES	<b>\$</b> 1.486.90	\$ 1,116.07
AS OF May 31, 1971	\$ 1,486.90	\$ 1,116.07

STATE OF TENNESSEE COUNTY OF HAMILTON)


Clyde M. Sanders, Clerk of the Criminal Court and Clerk of the minal Division, Court of General Sessions, of said State and County, do hereby certify the foregoing to be a true and correct report of the Clerk's Fees collected and disbursed by me as such Clerk for: period from May 1, 1971 through May 31, 1971.

CRIMINAL COURT CLERK

orn and subscribed to before me is 3rd day of June, 1971

Notary Public

My commission expires: My commission expires: 7-5 75



#### W. R. (BILL) NOBLES, TRUSTEE

HAMILTON COUNTY, TENNESSEE

ROOM 110 COURT HOUSE

CHATTANOOGA, TENNESSEE 37402

196_71

REPORT FOR MONTH OF May TRUSTEE'S OFFICE 12,10 91 OPENING BALANCE 2,78\$ 98 1% Commission TAX-LEVY 1,912 32 2% Commission DODO  $\mathbf{DO}$ DO  $\mathbf{DO}$ DODO GENERAL RECEIPTS DETAIL ON BACK 16,803 21 TOTAL --- CREDITS 5,934 95 WARRANTS PAID — DETAIL ON BACK — 2% COMMISSION ON TAX COLLECTIONS 1% COMMISSION ON GENERAL RECEIPTS MISC. — DEBITS — 5,931, 95 TOTAL DEBITS 10,868 26 NET CLOSING BALANCE AVERTICAL TO SERVICE STATE OF THE SERVICE STATE OF THE SERVICE STATE OF THE SERVICE STATE OF THE SERVICE STATE OF THE SERVICE STATE OF THE SERVICE STATE OF THE SERVICE STATE OF THE SERVICE STATE OF THE SERVICE STATE OF THE SERVICE STATE OF THE SERVICE STATE OF THE SERVICE STATE OF THE SERVICE STATE OF THE SERVICE STATE OF THE SERVICE STATE OF THE SERVICE STATE OF THE SERVICE STATE OF THE SERVICE STATE OF THE SERVICE STATE OF THE SERVICE STATE OF THE SERVICE STATE OF THE SERVICE STATE OF THE SERVICE STATE OF THE SERVICE STATE OF THE SERVICE STATE OF THE SERVICE STATE OF THE SERVICE STATE OF THE SERVICE STATE OF THE SERVICE STATE OF THE SERVICE STATE OF THE SERVICE STATE OF THE SERVICE STATE OF THE SERVICE STATE OF THE SERVICE STATE OF THE SERVICE STATE OF THE SERVICE STATE OF THE SERVICE STATE OF THE SERVICE STATE OF THE SERVICE STATE OF THE SERVICE STATE OF THE SERVICE STATE OF THE SERVICE STATE OF THE SERVICE STATE OF THE SERVICE STATE OF THE SERVICE STATE OF THE SERVICE STATE OF THE SERVICE STATE OF THE SERVICE STATE OF THE SERVICE STATE OF THE SERVICE STATE OF THE SERVICE STATE OF THE SERVICE STATE OF THE SERVICE STATE OF THE SERVICE STATE OF THE SERVICE STATE OF THE SERVICE STATE OF THE SERVICE STATE OF THE SERVICE STATE OF THE SERVICE STATE OF THE SERVICE STATE OF THE SERVICE STATE OF THE SERVICE STATE OF THE SERVICE STATE OF THE SERVICE STATE OF THE SERVICE STATE OF THE SERVICE STATE OF THE SERVICE STATE OF THE SERVICE STATE OF THE SERVICE STATE OF THE SERVICE STATE OF THE SERVICE STATE OF THE SERVICE STATE OF THE SERVICE STATE OF THE SERVICE STATE OF THE SERVICE STATE OF THE SERVICE STATE OF THE SERVICE STATE OF THE SERVICE STATE OF THE SERVICE STATE OF THE SERVICE STATE OF THE SERVICE STATE OF THE SERVICE STATE OF THE SERVICE STATE OF THE SERVICE STATE OF THE SERVICE STATE OF THE SERVICE STATE OF THE SERVICE STATE OF THE SERVICE STATE OF THE SERVICE STATE OF THE SERVICE STATE OF THE SERVICE STATE OF THE SERVICE STATE OF THE SERVICE STATE OF THE SERVICE STATE OF THE SERVICE STATE OF THE SERVICE STATE STA

I h	arel	by certif	y tha	t the foregoir	ng is a true report f	or the above state	ed Department for the Month of	
II An		0733	au -	198/	<u>,                                     </u>		•	
		to Boto	ر ( <del>)</del>	Illum.			R. Nolle	
	<b>6-</b>	7:	<b>d</b> ay	of Jan	, 1967/		W. R. Nobles, Trustee, Hamilton County, Tenn	essed
2	12	JOUCO.	Din.		reecund		a Color	æ. ⊕
		Himmy	N	lotary Public	Wy Commission Funited	Luke 0 1072		

	Control of Control	
RECEIPTS DETAIL		· -
W. R. Nobles	1,575	₹00
Katherine Holland	870	.00
Mary Eldridge	675	00
Dorothy Smith	575	00
DISBURSEMENTS DETAIL		
Tot Murphy	575	00
Martha Donahue	575	00
Helen DeVoré	525	00
Elnora Anderson	. 425	00
G. C. Crowe & Assoc.	1 39	95
	5,931	95

OFFICE OF H O Frints	, SHERIFF	
OFFICE OF H. Q. Evatt	, SHEKIFF	
HAMILTON COUNTY, TENNE	G KC T ST ST ST	
FINANCIAL STATEMENT FOR MONTH OF May,	1971 , 19	
Opening Cash Balance		s 365.42
Opening Gasii Baiane		
Receipts:	0 000 75	
County—Misdemeanor Costs	\$ 2,200.75	
Waiting on Courts		
Summoning Jurors		
State—Felony Costs	. 222 00	
Criminal Court—Fees.		
Criminal Court, Sessions Division—Fees		
Circuit Court—Fees.		
Circuit Court, Sessions Division—Fees		
Chancery Court—Fees		
Returning Prisoners		
Boarding Federal PrisonersBoarding City Prisoners		
Boarding Red Bank - White Oak Prisoners		
Ex-Officio Allowance		
Workhouse Cases		
Serving Foreign Papers	0.00	
Miscellaneous Alcoholic Officer Salary	525.00	
Damage to Patrol Car(Patricia Appleton)	502.85	
·		
Total Receipts.		_{\$} 57,853.56
Total Available Cash		\$ 58,218.98
Disbursements:	52,533.50	
Salaries		
· Automobile Allowance		
Provisions		
Automobile Repairs		
Gas and Oil		
Tires and Tubes.	520.00	
TeophinixxxxXXXXXXXXXXXXXXXXXXXXXXXXXXXXXXXX		
Kitchen Expense		
Sanitation Expense		
Returning Prisoners	525.67	
Radio Service	2,362.38	
Other Expense (Specify Below)		
Lic. & Titlles on 2 Patrol Cars	9.00	
Total Disbursements		<u>\$ 57,760.62</u>
Closing Cash Balance		\$ 458.36
Accounts Payable (See Detail Attached)	ं हमाग्रह	\$'
Surplus or (Deficit)		\$
Signed / b		Sheriff
Cryons to and subscribed to before we this the		P
Sworn to and subscribed to before me, this the	The state of the state of the state of the state of the state of the state of the state of the state of the state of the state of the state of the state of the state of the state of the state of the state of the state of the state of the state of the state of the state of the state of the state of the state of the state of the state of the state of the state of the state of the state of the state of the state of the state of the state of the state of the state of the state of the state of the state of the state of the state of the state of the state of the state of the state of the state of the state of the state of the state of the state of the state of the state of the state of the state of the state of the state of the state of the state of the state of the state of the state of the state of the state of the state of the state of the state of the state of the state of the state of the state of the state of the state of the state of the state of the state of the state of the state of the state of the state of the state of the state of the state of the state of the state of the state of the state of the state of the state of the state of the state of the state of the state of the state of the state of the state of the state of the state of the state of the state of the state of the state of the state of the state of the state of the state of the state of the state of the state of the state of the state of the state of the state of the state of the state of the state of the state of the state of the state of the state of the state of the state of the state of the state of the state of the state of the state of the state of the state of the state of the state of the state of the state of the state of the state of the state of the state of the state of the state of the state of the state of the state of the state of the state of the state of the state of the state of the state of the state of the state of the state of the state of the state of the state of the state of the state of the state of the state of the s	
9th day of June 1971.	1	: 1
1	11000	
Nav	with the wine	SEL
•••••••••••••••••••••••••••••••••••••••	William II U.Com	ty-Court Clerk
	" " Williams	. 0

以明本 与独看法官人



CONTROL TOOL				
PAYROLL FOR: EMPLOYEE STOP THE SHERIFF FOR MAY	<u>.1971</u> L			
H VO Evatt	See and the second	9		
EN ON EVERY LAND TO THE PARTY OF THE PARTY OF THE PARTY OF THE PARTY OF THE PARTY OF THE PARTY OF THE PARTY OF THE PARTY OF THE PARTY OF THE PARTY OF THE PARTY OF THE PARTY OF THE PARTY OF THE PARTY OF THE PARTY OF THE PARTY OF THE PARTY OF THE PARTY OF THE PARTY OF THE PARTY OF THE PARTY OF THE PARTY OF THE PARTY OF THE PARTY OF THE PARTY OF THE PARTY OF THE PARTY OF THE PARTY OF THE PARTY OF THE PARTY OF THE PARTY OF THE PARTY OF THE PARTY OF THE PARTY OF THE PARTY OF THE PARTY OF THE PARTY OF THE PARTY OF THE PARTY OF THE PARTY OF THE PARTY OF THE PARTY OF THE PARTY OF THE PARTY OF THE PARTY OF THE PARTY OF THE PARTY OF THE PARTY OF THE PARTY OF THE PARTY OF THE PARTY OF THE PARTY OF THE PARTY OF THE PARTY OF THE PARTY OF THE PARTY OF THE PARTY OF THE PARTY OF THE PARTY OF THE PARTY OF THE PARTY OF THE PARTY OF THE PARTY OF THE PARTY OF THE PARTY OF THE PARTY OF THE PARTY OF THE PARTY OF THE PARTY OF THE PARTY OF THE PARTY OF THE PARTY OF THE PARTY OF THE PARTY OF THE PARTY OF THE PARTY OF THE PARTY OF THE PARTY OF THE PARTY OF THE PARTY OF THE PARTY OF THE PARTY OF THE PARTY OF THE PARTY OF THE PARTY OF THE PARTY OF THE PARTY OF THE PARTY OF THE PARTY OF THE PARTY OF THE PARTY OF THE PARTY OF THE PARTY OF THE PARTY OF THE PARTY OF THE PARTY OF THE PARTY OF THE PARTY OF THE PARTY OF THE PARTY OF THE PARTY OF THE PARTY OF THE PARTY OF THE PARTY OF THE PARTY OF THE PARTY OF THE PARTY OF THE PARTY OF THE PARTY OF THE PARTY OF THE PARTY OF THE PARTY OF THE PARTY OF THE PARTY OF THE PARTY OF THE PARTY OF THE PARTY OF THE PARTY OF THE PARTY OF THE PARTY OF THE PARTY OF THE PARTY OF THE PARTY OF THE PARTY OF THE PARTY OF THE PARTY OF THE PARTY OF THE PARTY OF THE PARTY OF THE PARTY OF THE PARTY OF THE PARTY OF THE PARTY OF THE PARTY OF THE PARTY OF THE PARTY OF THE PARTY OF THE PARTY OF THE PARTY OF THE PARTY OF THE PARTY OF THE PARTY OF THE PARTY OF THE PARTY OF THE PARTY OF THE PARTY OF THE PARTY OF THE PARTY OF THE PARTY OF THE PARTY OF THE PARTY OF THE PARTY OF THE PARTY OF THE PARTY OF THE PARTY OF THE PARTY O	Sheriff	\$ 1	375.00	
Mary U. School Field R. W. C. C.	Co-Ordinator FStaff Secretary		450.00	
Mary C'Sivley Warguerite M. White Aubrev, Haley C. Robert O'Dell	Ass/t. Bookkeeper		535 00	
Marguerite M. White	Utility Clerk		365.00	
Robert OlDell		3 m.	460.00	1 × 3
Judith Ki Rigler				
Louise Twyman	Dispatcher	et en	485.00	
Grover C Fuller	Chief Jailer		535.00	
Harry Bible	Jailer, jar		515.00	
Robert L. Mowery	Jailer		515.00	•
The state of the state of the state of the state of the state of the state of the state of the state of the state of the state of the state of the state of the state of the state of the state of the state of the state of the state of the state of the state of the state of the state of the state of the state of the state of the state of the state of the state of the state of the state of the state of the state of the state of the state of the state of the state of the state of the state of the state of the state of the state of the state of the state of the state of the state of the state of the state of the state of the state of the state of the state of the state of the state of the state of the state of the state of the state of the state of the state of the state of the state of the state of the state of the state of the state of the state of the state of the state of the state of the state of the state of the state of the state of the state of the state of the state of the state of the state of the state of the state of the state of the state of the state of the state of the state of the state of the state of the state of the state of the state of the state of the state of the state of the state of the state of the state of the state of the state of the state of the state of the state of the state of the state of the state of the state of the state of the state of the state of the state of the state of the state of the state of the state of the state of the state of the state of the state of the state of the state of the state of the state of the state of the state of the state of the state of the state of the state of the state of the state of the state of the state of the state of the state of the state of the state of the state of the state of the state of the state of the state of the state of the state of the state of the state of the state of the state of the state of the state of the state of the state of the state of the state of the state of the state of the state of the state of the state of the s	Jailer		500.00	
Henry L. Patterson (Wiley Perkinson (Shelby Rogers	Jailer		515.00 515.00	
Wiley Perkinson	Oaller State State State State State State State State State State State State State State State State State State State State State State State State State State State State State State State State State State State State State State State State State State State State State State State State State State State State State State State State State State State State State State State State State State State State State State State State State State State State State State State State State State State State State State State State State State State State State State State State State State State State State State State State State State State State State State State State State State State State State State State State State State State State State State State State State State State State State State State State State State State State State State State State State State State State State State State State State State State State State State State State State State State State State State State State State State State State State State State State State State State State State State State State State State State State State State State State State State State State State State State State State State State State State State State State State State State State State State State State State State State State State State State State State State State State State State State State State State State State State State State State State State State State State State State State State State State State State State State State State State State State State State State State State State State State State State State State State State State State State State State State State State State State State State State State State State State State State State State State State State State State State State State State State State State State State State State State State State State State State State State State State State State State State State State State State State State State State State State State State State State State	Section .	515.00	
Snelby Rogers	Jailer		515.00	
Young M. Thomas	Jailer		515.00	
Charlotte Bolden	Jailer Matron		365.00	
Harley Stoe Charlotte Bolden Jewel Hardaway Mary Hunter Pauline Westbrooks Edward J. Russell	Matron		365.00	
Mary Hunter	Matron		140.00 .	
Pauline Westbrooks	Matron		365.00	
Edward J. Russell	Chief Deputy		875.00	4.
A. L. McCullough	. Ass t. chief Deputy		605.00	
Robert Cornish	Chief of DetectiveW		660.00 570.00	
Thomas Beavers	Detective		570.00	
Earl H. Gant	Detective Detective		570.00	
<pre>f Stanley Lewis</pre> <pre>f Carl Locke</pre>	Detective		570.00	· · · · · · · · · · · · · · · · · · ·
Scar McMillian	Detective		570.00	
S. M. Nelson	Detective		361.00	
Wm. Robbs	Detective		570.00	4
Clarence Schroyer	Detective		570.00	
Max Sehorne	Detective ·		570.00	•
Howard Shutters	Detective		570.00	1
C. L. Westbrooks	Detective Compain		570.00	
John D. Holt	Captain		600.00 600.00	
Roy Hale Wm. Robinson	Captain Captain		600.00	•••
James Arrowood	Patrol Sergeant		570.00	
Thomas Farmer	Patrol Sergeant		570.00	
CMarles J. Shelton	Patrol Sergeant		570.00	
Marion J. Wilkey	Patrol Sergeant		570.00	
Robert F. Burkhart	Patrolman		535.00	
Austin L. Burns	Patrolman		267.50	
Daniel E. Collins	Patrolman		535.00	* *
Homer Dawson	Patrolman '		510.00	
Robert Davis	Patrolman Patrolman		535.00 535.00	
Sammy Dave Buford Duggan	Patrolman Patrolman		70.00	. :
Andrew J. Ellis	Patrolman		140.00	
Dennis Huckabee	Patrolman		535.00	
Clyde Hullander	Patrolman		535.00	
Max V. Hilton	Patrolman		535.00	
Sam James	Patrolman		535.00	
Melvin K. Johnson	Patrolman		535.00	
Thomas R. Johnson	Patrolman		535.00 535.00	
James O. Lane	Patrolman Patrolman		510.00	÷.
Bobby J. Leamon	a de la compania de la compania de la compania de la compania de la compania de la compania de la compania de la compania de la compania de la compania de la compania de la compania de la compania de la compania de la compania de la compania de la compania de la compania de la compania de la compania de la compania de la compania de la compania de la compania de la compania de la compania de la compania de la compania de la compania de la compania de la compania de la compania de la compania de la compania de la compania de la compania de la compania de la compania de la compania de la compania de la compania del compania del compania de la compania de la compania de la compania de la compania de la compania de la compania de la compania de la compania de la compania de la compania de la compania de la compania de la compania de la compania de la compania de la compania de la compania de la compania de la compania de la compania de la compania de la compania de la compania de la compania de la compania de la compania de la compania de la compania de la compania de la compania de la compania de la compania de la compania de la compania de la compania de la compania de la compania de la compania de la compania de la compania del compania del compania de la compania de la compania del compania del compania del compania del la compania del compania del compania del compania del compania del compania del compania del compania del compania del compania del compania del compania del compania del compania del compania del compania del compania del compania del compania del compania del compania del compania del compania del compania del compania del compania del compania del compania del compania del compania del compania del compania del compania del compania del compania del compania del compania del compania del compania del compania del compania del compania del compania del compania del compania del compania del compania del compania del compania dela compania del compania del compania del compania del compania de		020.00	
	Marketon and American			
A PART OF THE PROPERTY OF THE PROPERTY OF THE PROPERTY OF THE PROPERTY OF THE PROPERTY OF THE PROPERTY OF THE PROPERTY OF THE PROPERTY OF THE PROPERTY OF THE PROPERTY OF THE PROPERTY OF THE PROPERTY OF THE PROPERTY OF THE PROPERTY OF THE PROPERTY OF THE PROPERTY OF THE PROPERTY OF THE PROPERTY OF THE PROPERTY OF THE PROPERTY OF THE PROPERTY OF THE PROPERTY OF THE PROPERTY OF THE PROPERTY OF THE PROPERTY OF THE PROPERTY OF THE PROPERTY OF THE PROPERTY OF THE PROPERTY OF THE PROPERTY OF THE PROPERTY OF THE PROPERTY OF THE PROPERTY OF THE PROPERTY OF THE PROPERTY OF THE PROPERTY OF THE PROPERTY OF THE PROPERTY OF THE PROPERTY OF THE PROPERTY OF THE PROPERTY OF THE PROPERTY OF THE PROPERTY OF THE PROPERTY OF THE PROPERTY OF THE PROPERTY OF THE PROPERTY OF THE PROPERTY OF THE PROPERTY OF THE PROPERTY OF THE PROPERTY OF THE PROPERTY OF THE PROPERTY OF THE PROPERTY OF THE PROPERTY OF THE PROPERTY OF THE PROPERTY OF THE PROPERTY OF THE PROPERTY OF THE PROPERTY OF THE PROPERTY OF THE PROPERTY OF THE PROPERTY OF THE PROPERTY OF THE PROPERTY OF THE PROPERTY OF THE PROPERTY OF THE PROPERTY OF THE PROPERTY OF THE PROPERTY OF THE PROPERTY OF THE PROPERTY OF THE PROPERTY OF THE PROPERTY OF THE PROPERTY OF THE PROPERTY OF THE PROPERTY OF THE PROPERTY OF THE PROPERTY OF THE PROPERTY OF THE PROPERTY OF THE PROPERTY OF THE PROPERTY OF THE PROPERTY OF THE PROPERTY OF THE PROPERTY OF THE PROPERTY OF THE PROPERTY OF THE PROPERTY OF THE PROPERTY OF THE PROPERTY OF THE PROPERTY OF THE PROPERTY OF THE PROPERTY OF THE PROPERTY OF THE PROPERTY OF THE PROPERTY OF THE PROPERTY OF THE PROPERTY OF THE PROPERTY OF THE PROPERTY OF THE PROPERTY OF THE PROPERTY OF THE PROPERTY OF THE PROPERTY OF THE PROPERTY OF THE PROPERTY OF THE PROPERTY OF THE PROPERTY OF THE PROPERTY OF THE PROPERTY OF THE PROPERTY OF THE PROPERTY OF THE PROPERTY OF THE PROPERTY OF THE PROPERTY OF THE PROPERTY OF THE PROPERTY OF THE PROPERTY OF THE PROPERTY OF THE PROPERTY OF THE PROPERTY OF THE PROPERTY OF THE PROPERTY OF THE PROPERTY OF THE PROPERTY OF THE PROPERTY OF THE				
	The state of the state of the state of the state of the state of the state of the state of the state of the state of the state of the state of the state of the state of the state of the state of the state of the state of the state of the state of the state of the state of the state of the state of the state of the state of the state of the state of the state of the state of the state of the state of the state of the state of the state of the state of the state of the state of the state of the state of the state of the state of the state of the state of the state of the state of the state of the state of the state of the state of the state of the state of the state of the state of the state of the state of the state of the state of the state of the state of the state of the state of the state of the state of the state of the state of the state of the state of the state of the state of the state of the state of the state of the state of the state of the state of the state of the state of the state of the state of the state of the state of the state of the state of the state of the state of the state of the state of the state of the state of the state of the state of the state of the state of the state of the state of the state of the state of the state of the state of the state of the state of the state of the state of the state of the state of the state of the state of the state of the state of the state of the state of the state of the state of the state of the state of the state of the state of the state of the state of the state of the state of the state of the state of the state of the state of the state of the state of the state of the state of the state of the state of the state of the state of the state of the state of the state of the state of the state of the state of the state of the state of the state of the state of the state of the state of the state of the state of the state of the state of the state of the state of the state of the state of the state of the state of the state of the state of the s		11	
			•	3
			•	
•				* • • • • • • • • • • • • • • • • • • •
				•• •
	•			1. 1. 1.
,	•	•	•	
			•	



## H: Q:EVATT; SHERIFF

#### HAMILTON COUNTY

Page 2

CHATTANOOGA, TENNESSEE 37402

#### PAYROLL FOR MAY, 1971 (Continued)

Marshall A. Lutes	Patrolman	495.00
Donald A. McCullough	Patrolman	535.00
	. Patrolman	535.00
David Minnich	Patrolman	535.00 .
R. L. Monger	Patrolman	535.00
Fred Paul	Patrolman	535.00
Wm. E. Peace	Patrolman	535.00
Ervin O. Partridge	Patrodman	535.00
Foster Phillips í	Patrolman	535.00
Thomas Ratledge	Patrolman	535.00
Randall Rich	Patrolman	535.00
Douglas Rutherford	Patrolman	510.00 535.00
Fred Stafford	Patrolman	267.50
Thurman Stamps	Patrolman Patrolman	535.00
J. Harvey Steele	Patrolman	510.00
Donald Thompson	Patrolman	535.00
Milton Trotter Willie Turner	Patrolman	535.00
Chester Westfield	Patrolman	535.00
James Wilken	Patrolman	535.00
F. A. Wilson	Patrolman	535.00
John White	Patrolman	70.00
Bill Uren	Patrolman	535.00
Joe Bush	Patrolman	140.00
James Hardy	Patrolman	210.00
Glenn Broyles	Court Officer	267.50
Claude Kersey	Court Officer	535.00
H. R. Long	Court Officer	535.00
A. L. Dempsey	Process Server	460.00
Wm. F. Drew	Process Server	460.00
James G. Holder	Process Server	460.00
Bryant Turner	Process Server	460.00
Donald Allen	Special Officer	70.00
Jack Ballew	Special Officer	70.00
James Brothers	Special Officer	70.00
Owen Burns	Special Officer	70.00
Blake Burton	Special Officer Special Officer	70.00 70.00
W. Frank Clark	Special Officer	70.00
Frank Coulter John R. Crawford	Special Officer	70.00
Terry Carr	Special Officer	70.00
Wm. E. DeSha, Jr.	Special Officer	70.00
Mitchell Durham	Special Officer	70.00
W. H. Garner	Special Officer	70.00
Wallace Green	Special Officer	35.00
Wm. A. Goodman	Special Officer	70.00
George Hixson	Special Officer	70.00
James T. Hudson	Special Officer '	70.00
R. W. Janaway	Special Officer	70.00
Wayne Johnson	Special Officer	70.00
Karey W. Kaley	Special Officer	70.00
John Lanham	Special Officer	70.00
Kenneth Lee	Special Officer	70.00
Melvin Lovelady	Special Officer	70.00
Edward E. Robinson	Special Officer	70.00
Leslie Satterfield	Special Officer	70.00
Oliver T. Standifer	Special Officer	70.00
Luther Tilley	Special Officer	70.00
Wm. Kay	Special Officer, Janitor	140.00
Robert Allen	Special Officer, Janitor	315.00
John Allison	Civil Officer	570.00



#### III. O. IDVATUR SITURNIUD

#### HAMILTON COUNTY

GO9 WALNUT STREET

Rece (P)

PAYROLL FOR:

EMPLOYEES OF THE SHERIFF FOR MAY, 1971

Harry Cooke
E. Jonah Harris
Civil Officer
Theodore Hyatte
Civil Officer
Theodore Hyatte
Civil Officer
Torono

M. J. Moore
Civil Officer
Torono

M. J. Price
Civil Officer
Torono

Civil Officer
Torono

Civil Officer
Torono

Civil Officer
Torono

Civil Officer
Torono

Civil Officer
Torono

Civil Officer
Torono

Alcoholic Officer
Torono

Solution Swafford
Torono

Alcoholic Officer
Torono

Solution Swafford
Torono

Solution Swafford
Torono

Solution Swafford
Torono

Solution Swafford
Torono

Solution Swafford
Torono

Solution Swafford
Torono

Solution Swafford
Torono

Solution Swafford
Torono

Solution Swafford
Torono

Solution Swafford
Torono

Solution Swafford
Torono

Solution Swafford
Torono

Solution Swafford
Torono

Solution Swafford
Torono

Solution Swafford
Torono

Solution Swafford
Torono

Solution Swafford
Torono

Solution Swafford
Torono

Solution Swafford
Torono

Solution Swafford
Torono

Solution Swafford
Torono

Solution Swafford
Torono

Solution Swafford
Torono

Solution Swafford
Torono

Solution Swafford
Torono

Solution Swafford
Torono

Solution Swafford
Torono

Solution Swafford
Torono

Solution Swafford
Torono

Solution Swafford
Torono

Solution Swafford
Torono

Solution Swafford
Torono

Solution Swafford
Torono

Solution Swafford
Torono

Solution Swafford
Torono

Solution Swafford
Torono

Solution Swafford
Torono

Solution Swafford
Torono

Solution Swafford
Torono

Solution Swafford
Torono

Solution Swafford
Torono

Solution Swafford
Torono

Solution Swafford
Torono

Solution Swafford
Torono

Solution Swafford
Torono

Solution Swafford
Torono

Solution Swafford
Torono

Solution Swafford
Torono

Solution Swafford
Torono

Solution Swafford
Torono

Solution Swafford
Torono

Solution Swafford
Torono

Solution Swafford
Torono

Solution Swafford
Torono

Solution Swafford
Torono

Solution Swafford
Torono

Solution Swafford
Torono

Solution Swafford
Torono

Solution Swafford
Torono

Solution Swafford
Torono

Solution Swafford
Torono

Solution Swafford
Torono

Solution Swafford
Torono

Solution Swafford
To


# FOR THE MONTH OF MAY, 1971

David Mb Ramsey		1,875,00
Estill Varner	00000000000000000000	<b>320:00</b>
Joseph Tocco	000000000000000000000000000000000000000	740:00
Mary Ella Foster	00000000000000000000	575:00
Donald Hixson		640:00
Everett Schaerer	000000000000000000	640:00
Edna Wiseman	Opposition de la composition della composition della composition della composition della composition della composition della composition della composition della composition della composition della composition della composition della composition della composition della composition della composition della composition della composition della composition d	550:00
Frances Marlowe	epigenesia de la constitución de la constitución de la constitución de la constitución de la constitución de la constitución de la constitución de la constitución de la constitución de la constitución de la constitución de la constitución de la constitución de la constitución de la constitución de la constitución de la constitución de la constitución de la constitución de la constitución de la constitución de la constitución de la constitución de la constitución de la constitución de la constitución de la constitución de la constitución de la constitución de la constitución de la constitución de la constitución de la constitución de la constitución de la constitución de la constitución de la constitución de la constitución de la constitución de la constitución de la constitución de la constitución de la constitución de la constitución de la constitución de la constitución de la constitución de la constitución de la constitución de la constitución de la constitución de la constitución de la constitución de la constitución de la constitución de la constitución de la constitución de la constitución de la constitución de la constitución de la constitución de la constitución de la constitución de la constitución de la constitución de la constitución de la constitución de la constitución de la constitución de la constitución de la constitución de la constitución de la constitución de la constitución de la constitución de la constitución de la constitución de la constitución de la constitución de la constitución de la constitución de la constitución de la constitución de la constitución de la constitución de la constitución de la constitución de la constitución de la constitución de la constitución de la constitución de la constitución de la constitución de la constitución de la constitución de la constitución de la constitución de la constitución de la constitución de la constitución de la constitución de la constitución de la constitución de la constitución de la constitución de la constitución de la constitución de	550:00
Theresa Stanley	σοοροσοροσοροσό	<u>550:00</u> ;≈.
Minnie Hb Wade	COCCOCCOCCOCCCCC	525:00 · · · ·
Kittle B. Wallace	COCCOCCOCCCCCCCC	525:00
Carolyn Williams	000000000000000000000000000000000000000	550:00 ···
Ruth Eb Schmid	COCCOCCOCCOCCCCCCCCCCCCCCCCCCCCCCCCCCC	< 525 : 00 ; (a)
Barbara Adams	800000000000000000000000000000000000000	525:00
Date Osborne	condition or a second condition of the condition of the condition of the condition of the condition of the condition of the condition of the condition of the condition of the condition of the condition of the condition of the condition of the condition of the condition of the condition of the condition of the condition of the condition of the condition of the condition of the condition of the condition of the condition of the condition of the condition of the condition of the condition of the condition of the condition of the condition of the condition of the condition of the condition of the condition of the condition of the condition of the condition of the condition of the condition of the condition of the condition of the condition of the condition of the condition of the condition of the condition of the condition of the condition of the condition of the condition of the condition of the condition of the condition of the condition of the condition of the condition of the condition of the condition of the condition of the condition of the condition of the condition of the condition of the condition of the condition of the condition of the condition of the condition of the condition of the condition of the condition of the condition of the condition of the condition of the condition of the condition of the condition of the condition of the condition of the condition of the condition of the condition of the condition of the condition of the condition of the condition of the condition of the condition of the condition of the condition of the condition of the condition of the condition of the condition of the condition of the condition of the condition of the condition of the condition of the condition of the condition of the condition of the condition of the condition of the condition of the condition of the condition of the condition of the condition of the condition of the condition of the condition of the condition of the condition of the condition of the condition of the condition of the condition of the c	525:00
Ray Fisher	acceptation and additional and additional and additional and additional and additional and additional and additional and additional and additional and additional and additional and additional and additional and additional and additional and additional and additional and additional and additional and additional and additional and additional and additional and additional and additional and additional and additional and additional and additional and additional and additional and additional and additional and additional and additional and additional and additional and additional and additional and additional and additional and additional and additional and additional and additional and additional and additional and additional and additional and additional and additional and additional and additional and additional and additional and additional additional and additional additional additional additional additional additional additional additional additional additional additional additional additional additional additional additional additional additional additional additional additional additional additional additional additional additional additional additional additional additional additional additional additional additional additional additional additional additional additional additional additional additional additional additional additional additional additional additional additional additional additional additional additional additional additional additional additional additional additional additional additional additional additional additional additional additional additional additional additional additional additional additional additional additional additional additional additional additional additional additional additional additional additional additional additional additional additional additional additional additional additional additional additional additional additional additional additional additional additional additional additional additional additional additional additional additional additional ad	525:00 TO
Walter Newman		525:00
T. Gordon Baker	commondation and second	£640:00*
.Carolyn Baggett	-acticologicologicologicologicologicologicologicologicologicologicologicologicologicologicologicologicologicologicologicologicologicologicologicologicologicologicologicologicologicologicologicologicologicologicologicologicologicologicologicologicologicologicologicologicologicologicologicologicologicologicologicologicologicologicologicologicologicologicologicologicologicologicologicologicologicologicologicologicologicologicologicologicologicologicologicologicologicologicologicologicologicologicologicologicologicologicologicologicologicologicologicologicologicologicologicologicologicologicologicologicologicologicologicologicologicologicologicologicologicologicologicologicologicologicologicologicologicologicologicologicologicologicologicologicologicologicologicologicologicologicologicologicologicologicologicologicologicologicologicologicologicologicologicologicologicologicologicologicologicologicologicologicologicologicologicologicologicologicologicologicologicologicologicologicologicologicologicologicologicologicologicologicologicologicologicologicologicologicologicologicologicologicologicologicologicologicologicologicologicologicologicologicologicologicologicologicologicologicologicologicologicologicologicologicologicologicologicologicologicologicologicologicologicologicologicologicologicologicologicologicologicologicologicologicologicologicologicologicologicologicologicologicologicologicologicologicologicologicologicologicologicologicologicologicologicologicologicologicologicologicologicologicologicologicologicologicologicologicologicologicologicologicologicologicologicologicologicologicologicologicologicologicologicologicologicologicologicologicologicologicologicologicologicologicologicologicologicologicologicologicologicologicologicologicologicologicologicologicologicologicologicologicologicologicologicologicologicologicologicologicologicologicologicologicologicologicologicologicologicologicologicologicologicologicologicologicologicologicologicologicologicologicologicologicologicologicologicologicologicologic	#4525 <b>`</b> 00 in the G
Dorothy Bowling	- Podenica de la compansión de la compansión de la compansión de la compansión de la compansión de la compansión de la compansión de la compansión de la compansión de la compansión de la compansión de la compansión de la compansión de la compansión de la compansión de la compansión de la compansión de la compansión de la compansión de la compansión de la compansión de la compansión de la compansión de la compansión de la compansión de la compansión de la compansión de la compansión de la compansión de la compansión de la compansión de la compansión de la compansión de la compansión de la compansión de la compansión de la compansión de la compansión de la compansión de la compansión de la compansión de la compansión de la compansión de la compansión de la compansión de la compansión de la compansión de la compansión de la compansión de la compansión de la compansión de la compansión de la compansión de la compansión de la compansión de la compansión de la compansión de la compansión de la compansión de la compansión de la compansión de la compansión de la compansión de la compansión de la compansión de la compansión de la compansión de la compansión de la compansión de la compansión de la compansión de la compansión de la compansión de la compansión de la compansión de la compansión de la compansión de la compansión de la compansión de la compansión de la compansión de la compansión de la compansión de la compansión de la compansión de la compansión de la compansión de la compansión de la compansión de la compansión de la compansión de la compansión de la compansión de la compansión de la compansión de la compansión de la compansión de la compansión de la compansión de la compansión de la compansión de la compansión de la compansión de la compansión de la compansión de la compansión de la compansión de la compansión de la compansión de la compansión de la compansión de la compansión de la compansión de la compansión de la compansión de la compansión de la compansión de la compansión de la compansión de la compan	525:00
Lilyan M. Lucas	opococionopictoropicompios	*1550:00 4 14 t
Betty Sutherland		.525°00& (c)
Gwendolyn Fletcher	000000000000000000000000000000000000000	<b>376475 100 100 100 100 100 100 100 100 100 10</b>
	TOTAL* REGULARS **: * > * & * \$ 1	3,405.00

45,316.04

16,152.50 29,163.54

RAMSEY - COUNTY, COURT CLERK DAVID M.



#### HUMANE EDUCATIONAL SOCIETY, INC. CHILDREN'S DEPARTMENT MAY, 1971

語の形式の技術をおけれているというないが、これは、これには、これになるない

MAX, 1971	
Number of New Cases Investigated	31
Tumber of Old Cases Investigated	6
Number of Old Cases Investigated	37
	48
Number of Children Involved in New Cases	11.
Number of Children Involved	59
Number of Men and Comen Involved in New Cases	40
	9 49
Total Number of Nen and Women Involved 222222	7.5
Total Number of Marnings Issued	1
Total Number of Cases in Court	1
Total Number of Families Given Emergency Relief	25
assisting 45 Children and 34 Adults.	
Total Number of Referrals	16
Total Mandel of Methodicans	
NATURE OF NEW CASES	
Destitute Circumstances	23
Investigation for an Outside Agency	3
Alleged Child Reglect	2
Alleged Child Neglect	
Assault on Minor	1
Assaute on timor	
Disorder in Presence of Minor	1
Alleged Child Abuse	1
Alleged Child Abuse	

# INDIANE EDUCATIONAL SOCIETY, INC. GIGN DEVISION ANTHAL DEPARTMENT SPRVICE REPORT INAY, 1971

Multer of New Chaes Investigated			
number of antipates involved			<b>***</b>
Bunker of Andmils in Kornal Condi	for, Releised to	Owners Company	12
where of Anthrick in Journal Court	fon, Referred Co	Shalvar and pasi	7 (1)
number of animals in Sloker and l	The state of the state of the state of the state of the state of the state of the state of the state of the state of the state of the state of the state of the state of the state of the state of the state of the state of the state of the state of the state of the state of the state of the state of the state of the state of the state of the state of the state of the state of the state of the state of the state of the state of the state of the state of the state of the state of the state of the state of the state of the state of the state of the state of the state of the state of the state of the state of the state of the state of the state of the state of the state of the state of the state of the state of the state of the state of the state of the state of the state of the state of the state of the state of the state of the state of the state of the state of the state of the state of the state of the state of the state of the state of the state of the state of the state of the state of the state of the state of the state of the state of the state of the state of the state of the state of the state of the state of the state of the state of the state of the state of the state of the state of the state of the state of the state of the state of the state of the state of the state of the state of the state of the state of the state of the state of the state of the state of the state of the state of the state of the state of the state of the state of the state of the state of the state of the state of the state of the state of the state of the state of the state of the state of the state of the state of the state of the state of the state of the state of the state of the state of the state of the state of the state of the state of the state of the state of the state of the state of the state of the state of the state of the state of the state of the state of the state of the state of the state of the state of the state of the state of the state of the state of the state of the state of the state of the state of the s		7.79
himter of Manale Received Building	One road &		973
	the state of the state of the state of the state of the state of the state of the state of the state of the state of the state of the state of the state of the state of the state of the state of the state of the state of the state of the state of the state of the state of the state of the state of the state of the state of the state of the state of the state of the state of the state of the state of the state of the state of the state of the state of the state of the state of the state of the state of the state of the state of the state of the state of the state of the state of the state of the state of the state of the state of the state of the state of the state of the state of the state of the state of the state of the state of the state of the state of the state of the state of the state of the state of the state of the state of the state of the state of the state of the state of the state of the state of the state of the state of the state of the state of the state of the state of the state of the state of the state of the state of the state of the state of the state of the state of the state of the state of the state of the state of the state of the state of the state of the state of the state of the state of the state of the state of the state of the state of the state of the state of the state of the state of the state of the state of the state of the state of the state of the state of the state of the state of the state of the state of the state of the state of the state of the state of the state of the state of the state of the state of the state of the state of the state of the state of the state of the state of the state of the state of the state of the state of the state of the state of the state of the state of the state of the state of the state of the state of the state of the state of the state of the state of the state of the state of the state of the state of the state of the state of the state of the state of the state of the state of the state of the state of the state of the state of the s	, (VTōtal)	5 K B 10 E 6 1
Number of Anumals Designored			
Minder of Annuals Waser in hores			110
Humber of Authorise Released to Office			
lumber of infinals in Sheltor and l		Total	1052
			355
road number of Cates dandled Dubl			690
Total Rumber of Dogs landled Durin			
Total Number of Other Animals range (1) o'possum, libird, 5 rabbits		Total	1052
rosal humbor of ambuildhee Calls se			504
rotal Number-of Police Calls =	Section 1	and the same of the same of the same of the same of the same of the same of the same of the same of the same of the same of the same of the same of the same of the same of the same of the same of the same of the same of the same of the same of the same of the same of the same of the same of the same of the same of the same of the same of the same of the same of the same of the same of the same of the same of the same of the same of the same of the same of the same of the same of the same of the same of the same of the same of the same of the same of the same of the same of the same of the same of the same of the same of the same of the same of the same of the same of the same of the same of the same of the same of the same of the same of the same of the same of the same of the same of the same of the same of the same of the same of the same of the same of the same of the same of the same of the same of the same of the same of the same of the same of the same of the same of the same of the same of the same of the same of the same of the same of the same of the same of the same of the same of the same of the same of the same of the same of the same of the same of the same of the same of the same of the same of the same of the same of the same of the same of the same of the same of the same of the same of the same of the same of the same of the same of the same of the same of the same of the same of the same of the same of the same of the same of the same of the same of the same of the same of the same of the same of the same of the same of the same of the same of the same of the same of the same of the same of the same of the same of the same of the same of the same of the same of the same of the same of the same of the same of the same of the same of the same of the same of the same of the same of the same of the same of the same of the same of the same of the same of the same of the same of the same of the same of the same of the same of the same of the same of the same of the same of the same of the same of th	8
Moral Number of Unjured Calls (		in the state of the state of the state of the state of the state of the state of the state of the state of the state of the state of the state of the state of the state of the state of the state of the state of the state of the state of the state of the state of the state of the state of the state of the state of the state of the state of the state of the state of the state of the state of the state of the state of the state of the state of the state of the state of the state of the state of the state of the state of the state of the state of the state of the state of the state of the state of the state of the state of the state of the state of the state of the state of the state of the state of the state of the state of the state of the state of the state of the state of the state of the state of the state of the state of the state of the state of the state of the state of the state of the state of the state of the state of the state of the state of the state of the state of the state of the state of the state of the state of the state of the state of the state of the state of the state of the state of the state of the state of the state of the state of the state of the state of the state of the state of the state of the state of the state of the state of the state of the state of the state of the state of the state of the state of the state of the state of the state of the state of the state of the state of the state of the state of the state of the state of the state of the state of the state of the state of the state of the state of the state of the state of the state of the state of the state of the state of the state of the state of the state of the state of the state of the state of the state of the state of the state of the state of the state of the state of the state of the state of the state of the state of the state of the state of the state of the state of the state of the state of the state of the state of the state of the state of the state of the state of the state of the state of the state of th	~ 18
	and the same and appropriate constraint of the same state of the same state of the same state of the same state of the same state of the same state of the same state of the same state of the same state of the same state of the same state of the same state of the same state of the same state of the same state of the same state of the same state of the same state of the same state of the same state of the same state of the same state of the same state of the same state of the same state of the same state of the same state of the same state of the same state of the same state of the same state of the same state of the same state of the same state of the same state of the same state of the same state of the same state of the same state of the same state of the same state of the same state of the same state of the same state of the same state of the same state of the same state of the same state of the same state of the same state of the same state of the same state of the same state of the same state of the same state of the same state of the same state of the same state of the same state of the same state of the same state of the same state of the same state of the same state of the same state of the same state of the same state of the same state of the same state of the same state of the same state of the same state of the same state of the same state of the same state of the same state of the same state of the same state of the same state of the same state of the same state of the same state of the same state of the same state of the same state of the same state of the same state of the same state of the same state of the same state of the same state of the same state of the same state of the same state of the same state of the same state of the same state of the same state of the same state of the same state of the same state of the same state of the same state of the same state of the same state of the same state of the same state of the same state of the same state of the same state of the same state of the s	ar and selected the law and that the lay are the are that the man	13
Total Number of Hilles Oriver, 17	no e	in a new color dept. The state of the state of the state of the state of the state of the state of the state of the state of the state of the state of the state of the state of the state of the state of the state of the state of the state of the state of the state of the state of the state of the state of the state of the state of the state of the state of the state of the state of the state of the state of the state of the state of the state of the state of the state of the state of the state of the state of the state of the state of the state of the state of the state of the state of the state of the state of the state of the state of the state of the state of the state of the state of the state of the state of the state of the state of the state of the state of the state of the state of the state of the state of the state of the state of the state of the state of the state of the state of the state of the state of the state of the state of the state of the state of the state of the state of the state of the state of the state of the state of the state of the state of the state of the state of the state of the state of the state of the state of the state of the state of the state of the state of the state of the state of the state of the state of the state of the state of the state of the state of the state of the state of the state of the state of the state of the state of the state of the state of the state of the state of the state of the state of the state of the state of the state of the state of the state of the state of the state of the state of the state of the state of the state of the state of the state of the state of the state of the state of the state of the state of the state of the state of the state of the state of the state of the state of the state of the state of the state of the state of the state of the state of the state of the state of the state of the state of the state of the state of the state of the state of the state of the state of the state of the state of the state of the state	4857
		. Broken .	

Respectfully submitted

Ralph E. Eidson, Sr. Superintendent

## 

Respectfully submitted,

alph E. Eidson, Sr.

#### <u>JUNE TERM 1971</u>

ON MOTION of Councilman Mayfield, seconded by Councilman Wilson, that the Reports of the various County Officials and County Institutions be accepted, treat same as read, approved, made:a matter of record and filed. The foregoing Motion was unanimously Adopted by Acclamation. Total present-5. Absent-0.

ON MOTION of Councilman Mayfield, seconded by Councilman Wilson, the Meeting was adjourned until June 28, 1971, at 9:00 A. M., at which time the County Council will reconvene for general purposes. The foregoing Motion was unanimously Adopted by Acclamation. Total present-5. Absent-0.

CHAIRMAN

#### ADJOURNED MEETING

STATE OF TENNESSEE )
COUNTY OF HAMILTON )

MONDAY, JUNE 28, 1971 '''

BE IT REMEMBERED, That on this the 28th day of June, 1971, an Adjourned Meeting of the County Council was begun and held at the Courthouse, in the City of Chattanooga, when the following proceedings were had, to-wit:-

Present and presiding, the Honorable Chester L. Frost, Chairman.

The County Court Clerk called the Roll of the County Council, and the following, constituting a Quorum, answered to their names: Councilman Long, Councilman Mayfield, Councilman Newell, Councilman Wilson and Judge Frost. Total present-5. Absent-0.

The Invocation was given by Dr. Sam McConnell, Superintendent of Hamilton County Schools, who was County Chaplain for the day.

RESOLUTION - TITLE - ACCEPTING BID OF FORREST CATE, FORD, INC. FOR ONE (1) NEW 1971 MODEL AUTOMOBILE FOR THE HEALTH DEPARTMENT IN THE AMOUNT OF \$2,548.32, WITH TRADE-IN.

BE IT RESOLVED, BY THE COUNTY COUNCIL OF HAMILTON COUNTY, TENNESSEE, IN SESSION ASSEMBLED:-

WHEREAS, in response to Public advertisement bids were received for the purchase of one Automobile and,

WHEREAS, the bid of Forrest Cate Ford, Inc. was considered the lowest and best bid received.

NOW THEREFORE BE IT RESOLVED BY THE COUNTY COUNCIL OF HAMILTON COUNTY,

TENNESSEE IN SESSION ASSEMBLED: That the Purchasing Agent is hereby authorized to accept
the bid of Forrest Cate Ford, Inc. for one (1) new automobile, in the amount of \$2,548.32,
with Trade-In. This bid meets specifications.

Same to be paid out of County General Fund.

BE IT FURTHER RESOLVED: That this resolution take effect from and after its passage, the public welfare requiring it.

/s/ Luke Wilson
MEMBER OF THE COUNTY COUNCIL

ON MOTION of Councilman Wilson, seconded by Councilman Mayfield, the foregoing Resolution was unanimously Adopted on a Roll Call vote, with the following members of the County Council being present and voting "Aye": Councilman Long, Councilman Mayfield, Councilman Newell, Councilman Wilson and Judge Frost. Total present-5. Absent-0.

# DUDGET WANDLION COUNTY TENNESSEE FISCAL YEAR 1971 -72

COUNTY MANAGER R. Dalton Roberts ACCOUNTS AND BUDGETS Coy C. Browder, Director

## COUNTY OF HAMILTON

## CONTENTS - 1971 - 1972 BUDGET

## PART I - BUDGET LETTERS

	PAGE NO
Letter of the County Manager	1
Letter of the County Judge	2
PART II - SUMMARY AND CHARTS	
Summary of Revenue and Expenditures	3
Charts	4
Comparison of Expenditures by Function	6
PART III - ESTIMATED REVENUE AND FUND ALLOCATION	
Estimated Revenue and Fund Allocation - Summary	10
General Purpose School Fund	13
General Debt Service Fund	15
Rural Debt Service Fund	16
County General Fund	17
Pike Fund	20
District Road Fund	21

# Detailed Schedule of Estimated Exper General Purpose School Fund - Appropriations General Debt Service - Appropriations General Debt Service Requirements - Future Years Rural Debt Service - Appropriations Rural Debt Service Requirements - Future Years 38 County General Fund - Appropriations 42 Pike Fund - Appropriations 64 District Road Fund - Appropriations 65

June 28, 1971

Honorable Chester L. Frost, Chairman and Members of the Hamilton County Council Chattanooga, Tennessee

Re: 1971 - 1972 Budget

Dear Judge Frost and Council Members:

I submit herewith the proposed budget for the Fiscal Year ending June 30, 1972.

You will note the tax rate is increased by 25¢ per \$100.00 of assessed valuation. It was necessary to increase the funds in the listed departments in the following amount, to-wit:

General Debt Service :13¢
County General Fund 12¢

The total levy on property inside the City of Chattanooga amounts to \$3.06 per \$100.00 assessed valuation. The levy for municipalities other than the City of Chattanooga will be \$3.30 and on property outside all municipalities the levy is \$3.35 per \$100.00 assessed valuation.

This budget is submitted for your consideration.

Respectfully submitted,

Dalton Roberts County Manager

DR/s

Fiscal Year beginning July 1, 1971, and ending June 30, 1972, and in adopting said budget makes a levy of sufficient taxes to cover the appropriations and expenditures shown by said budget.

The official tax aggregate has not be amilton County Council adopts the following

1 tax aggregate has not been completed and the esti-

valuation of 96% of \$666.012 625.00.

To provide the budgeted funds appropriations as set forth in Exhibit "B" and all other legal necessary expenditures for county purposes, the following rates on each \$100.00 assessed valuation for the 1971 tax levy are hereby approved.

			munici- a palities	
1971 Real & Personal Tax Le	evy so			
General Purpose School Fund	<b>1</b> + 2 - 4 - 1 - 1	1.65	1.65	1.65
General Debt Service Fund		.61		.61
Rural Debt Service Fund			.24	.24
County General Fund		.75	.75	.75
District Road Fund		.05	.05	.05
Pike Fund			2 10 mm	.05
TOTAL COUNTY PROPERTY TAX		\$3.06	\$3.30	\$3.35

The taxes provided in Chapter 387 of the Tennessee Public Acts of 1971, and any amendments thereto, known as the "Business Tax Act", are hereby enacted, ordained and levied on the business, business activities, vocations, or occupations doing business or exercising a taxable privilege as provided by said Act, in Hamilton County, Tennessee, at the rates and in the manner prescribed by the said Act. The proceeds of the privilege taxes levied herein shall be apportioned in the following manner, viz: (1) Twenty-two percent (22%) of the total received shall be distributed to the County General Fund; and, (2) the balance of said funds shall be prorated to the various funds (including the General Fund) in the same manner as the property tax.


Chester L. Frost, Chairman

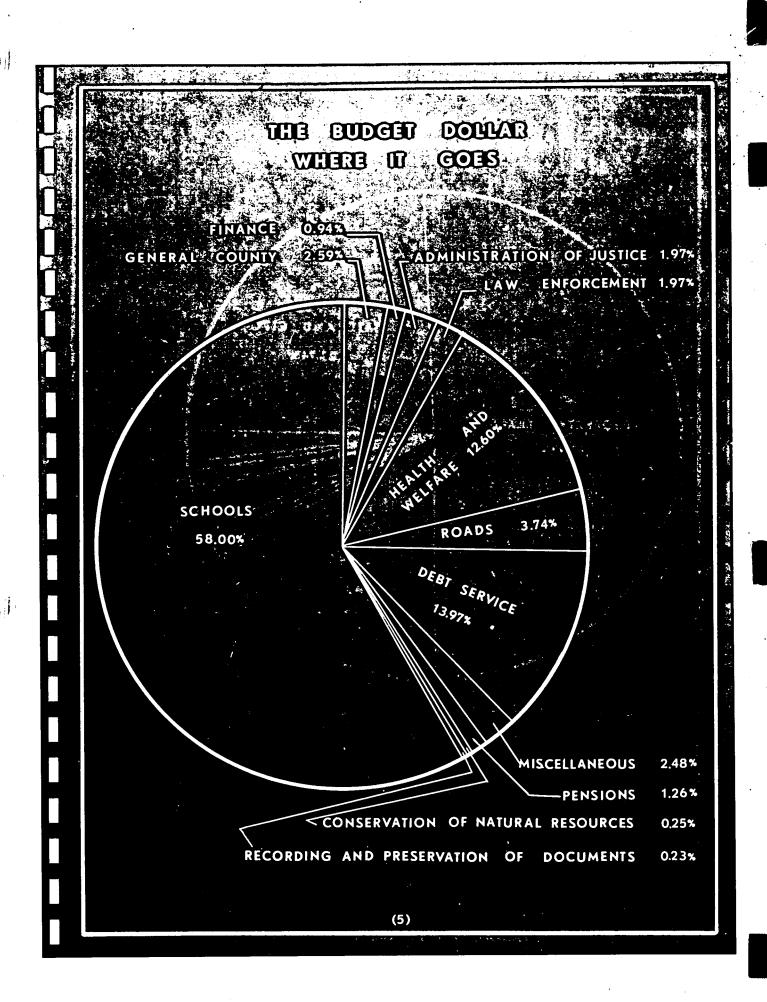
Inside Outside

(2)

SUMMARY OF C ESTIMATED	REVENUE	PERCENTAGE
REVENUE CLASSIFICATION	AMOUNT BUDGETED	,
Taxes (Property)	21,326,595.00/2.1	52.97
Local Sales Tax	5,550,000.00	13.79
Licenses & Permits	1,388,005.00	3.45
Fines, Forfeits & Penalties	155,927.00	.39
State and City Revenue	9,556,839.00	23.74
Federal Funds	384,806.00	.96
Charges for Current Services	50,000.00	.12
Surplus Prior Years	1,261,000.00	3.13
Sales of Property	50,000.00	.12
Inter & Intra Fund Transfers	375,000.00	.93
Miscellaneous	162,438.00	40
TOTAL ESTIMATED REVENUE	40,260,610.00	100.00%

			•			
	(etap of set )		e Maria de la Calendaria	The Contract of the Contract of the Contract of the Contract of the Contract of the Contract of the Contract of the Contract of the Contract of the Contract of the Contract of the Contract of the Contract of the Contract of the Contract of the Contract of the Contract of the Contract of the Contract of the Contract of the Contract of the Contract of the Contract of the Contract of the Contract of the Contract of the Contract of the Contract of the Contract of the Contract of the Contract of the Contract of the Contract of the Contract of the Contract of the Contract of the Contract of the Contract of the Contract of the Contract of the Contract of the Contract of the Contract of the Contract of the Contract of the Contract of the Contract of the Contract of the Contract of the Contract of the Contract of the Contract of the Contract of the Contract of the Contract of the Contract of the Contract of the Contract of the Contract of the Contract of the Contract of the Contract of the Contract of the Contract of the Contract of the Contract of the Contract of the Contract of the Contract of the Contract of the Contract of the Contract of the Contract of the Contract of the Contract of the Contract of the Contract of the Contract of the Contract of the Contract of the Contract of the Contract of the Contract of the Contract of the Contract of the Contract of the Contract of the Contract of the Contract of the Contract of the Contract of the Contract of the Contract of the Contract of the Contract of the Contract of the Contract of the Contract of the Contract of the Contract of the Contract of the Contract of the Contract of the Contract of the Contract of the Contract of the Contract of the Contract of the Contract of the Contract of the Contract of the Contract of the Contract of the Contract of the Contract of the Contract of the Contract of the Contract of the Contract of the Contract of the Contract of the Contract of the Contract of the Contract of the Contract of the Contract of the Contract of the Contract o		
						٠., چ
			500 S			
		ESTIMATED EX	PERIOT VIOLES	A12 414		
				A41.5	PERCENTAGE	
EXPENSE CLASSI	TOVION.		AMOUNT BUDGETTE	24	OF BUDGET	
			44			
General County	(GovernmenB.		1,042,711.00		2.59	*
			40 000 00		4 94	
Finance	AND THE PARTY OF		379,800,00		the application of	1D
Administration	of Tistice		794,810.00		1.97	4
Administration		THE PARTY OF THE		14 Co. Co. Co.		) K
Law Enforcemen	t.& Care of	Prisoners: (	ু 794;244:00		1.97	
Conservation &		Mof to the second		F-BRICKETT	25	211
Natural R	legources 🌂		99,000,00	. The	.25	. L
			91,500.00		237	Sect
Recording Docu	ments:					
Health and Wel	fare.		5,073,170.00		12.60	
	9.0			and the second	and the same of the same	1,0
Pensions			507,500.00	7-1-1-1	1.26	•
			200 200 205 00	N. 19.15	58.00	5
Dept. of Educa	ation (School	s) Fund	23,348,725.00		38.00	
Roads			1,506,615.00	ar Approxit	3.74	
Roads			_,,,,,,,,,,,,,,,,,,,,,,,,,,,,,,,,,,,,,,			
General & Rura	al Debt Servi	ce	5,623,126.00		13.97	2.
			100 214	ALL WAR IN	0.40	
Miscellaneous			999,409.00		2.48	
momat Eco	DINAMBD BYDEN	D TMITPEC	40,260,610.00		100.00%	
TOTAL EST	rimated expen	DITURES	40,200,020.00		,	
				:		
	* 1/					
		(3	3)			





### COMPARISON OF EXPENDITURES BY FUNCTION

1971 - 1972

	<u>1970-1971</u>	1971-1972
General Purpose Schools		
Department of Education	.14,918,730	16,969,364
City of Chattanooga	6,559,285	6,379,361
TOTAL	21,478,015	23,348,725
Debt Service		
General Debt Service	3,325,721	4,472,005
Rural Debt Service	1,409,722	1,151,121
TOTAL	4,735,443	5,623,126
Streets and Highways		
District Roads	413,588	342,849
Pikes	1,108,705	1,163,766
TOTAL	1,522,293	1,506,615
Criminal Courts and Detention		
Criminal Court Clerk	72,000	77,250
Attorney General	51,000	66,300
Juvenile Court	345,000	361,200
Court of General Sessions	38,100	42,600
Sheriff's Office	450,000	5 <b>7</b> 0 <b>,</b> 000
County Jail	160,000	180,000
County Physician	• 7,200	. 7,800
County Workhouse		100,000
TOTAL ,	1,123,300	1,405,150
Courts of Law		
Chancery Court	28,000	. 27,000
Circuit Court	50,000	50,460
Juries	<u>170,000</u>	170,000
TOTAL	248,000	<u>247,460</u>

	<b>《大学》中国的</b>	NATURE MARKET
# COMPARISON OF EXPENDITU	RESMEY FUNCTION	
19714= 19	72	
	₹ <u>1970-1971</u>	<u> 1971–1972</u>
County Government Constitutional Offices		
Quarterly County Court	840	840
County Court Clerk	30,000	. 26,000
County Register	36,500	41,500
County Trustee	16,900	16,800
County Tax Assessor	240;000	250,000
Board of Equalization	2,000	2,000
Election Commission	. 140,000	`77,281
Micro-film .	50,000	50,000
County Coroner	23,000	24,200
	A Comment of the	\$ 10 mg (d)
TOTAL	539,240	488,621
County Government-General		
County Council	17,000	17,000
Office of County Judge	30,000	30,000
Office of County Manager	30,000	30,000
_ County Auditor	27,500	30,500
Other Audits	46,500	50,750
County Attorney	30,000	42,000
Department of Accounts & Budgets	59,000	64,000
Purchasing Department	20,000	21,000
Sanitation Department	_0-	52,740
TOTAL	260,000	337,990
_	,	
Regulation, Planning and Zoning		
Beer Regulations & Inspections	8,300	8,340
City-County Planning Commission	85,000	100,000
Building Commission & Zoning	15,000	65,000
Civil Defense	40,000	41,000
Regional Council of Governments	10,293	9,139
Consolidated Government Charter Study	12,000	-0-
Air Pollution Control	25,000	26,740
Southeast Tennessee Economic		
Development District .	2,500	2,500
Traffic Operations Program to Increase		
Capacity and Safety	4,500	
TOTAL	202,593	<u>252,719</u>
Maintenance and Improvement of Buildings		
Maintenance Department	500,000	550,000
Capital Improvement	134,890	100,000
Insurance	50,000	60,000
Tax on Tivoli Theater	<u>6,708</u>	7,305
moma T	601 500	717 205
TOTAL	<u>691,598</u>	<u>717,305</u>
(7)		

#### COMPARISON OF EXPENDITURES BY FUNCTION

#### 1971 - 1972

	1970-1971	1971-1972
Dublic Welfare and Health		
<u>Public Welfare and Health</u> Alcoholic Rehabilitation Officer	8,100	12,244
Foster Home Care	65,000	66,000
Mentally Ill. & Pauper Burials	35,000	35,000
General Relief	17,500	18,500
Federal Food Stamp Program	29,462	65,066
Speech and Hearing Center	49,000	50,000
Guidance Clinic	45,000	47,500
Anti-TB and Bovine Control	1,500	1,500
The Bonny Oaks School	155,000	162,000
Maurice Kirby Day Care Center	.600	600
Baroness Erlanger Hospital-	.000	
Regular Appropriation	2,000,000	2,000,000
Capital Outlay	-0-	-0-·
The Children's Home	55,000	60,000
William L. Bork Memorial Hospital	33,000	00,000
and Hamilton County Nursing Home	900,000	900,000
State of Tennessee -	300,000	300,000
Public Assistance Grants	295,717	417,067
Hospital Service for Indigent	29,701	30,774
Crippled Children's Service	25,996	28,719
Medicaid Program	71,300	64,200
Humane Educational Society	16,000	27,000
County Health Department	974,627	1,094,244
Chattanooga Area Safety Council	7,000	7,000
Veterans Service Officer	9,000	9,885
S.T.A.R. House	5,000	5,000
Georgia-Tennessee Regional Health	3,000	3,000
Commission	5,200	5,200
Team Evaluation Center	-0-	10,000
Team Brazadeton School		
Total	4,800,703	5,117,499
		Total and the second
Employee Benefits		
Retirement Supplement	240,000	260,000
County Matching FICA	170,000	210,000
Retired Teachers Supplement	40,000	37,500
Employees Insurance	114,000	120,000
maka 1		
Total	<u>564,000</u>	<u>627,500</u>

			•
100		14.5	
	<b>建筑的一个一个一个一个一个一个一个一个一个一个一个一个一个一个一个一个一个一个一个</b>		
<b>E</b>			
7	COMPARISON OF EXPE	ENDITURES BY FUNCTION:	
		A STATE AND	
95	21971	7=:1972	
No.		3 · :	<u> 1971–1972</u>
	Convention, Tourist, Recreation and		
<b>F</b> *	Beautification	The state of the state of the state of the state of the state of the state of the state of the state of the state of the state of the state of the state of the state of the state of the state of the state of the state of the state of the state of the state of the state of the state of the state of the state of the state of the state of the state of the state of the state of the state of the state of the state of the state of the state of the state of the state of the state of the state of the state of the state of the state of the state of the state of the state of the state of the state of the state of the state of the state of the state of the state of the state of the state of the state of the state of the state of the state of the state of the state of the state of the state of the state of the state of the state of the state of the state of the state of the state of the state of the state of the state of the state of the state of the state of the state of the state of the state of the state of the state of the state of the state of the state of the state of the state of the state of the state of the state of the state of the state of the state of the state of the state of the state of the state of the state of the state of the state of the state of the state of the state of the state of the state of the state of the state of the state of the state of the state of the state of the state of the state of the state of the state of the state of the state of the state of the state of the state of the state of the state of the state of the state of the state of the state of the state of the state of the state of the state of the state of the state of the state of the state of the state of the state of the state of the state of the state of the state of the state of the state of the state of the state of the state of the state of the state of the state of the state of the state of the state of the state of the state of the state of the state of the state of the state of the state of the state of the state of the s	Ethin Sale Misses and
\$ T	Scenic Beautiful Commission	8,000	8,000
	Convention and Visitors Bureau	17,500	20,000
		53,000	60,000
	County Park Forest Fire Prevention	4,000	4,000
S		The said of the said of the said	
	Total	82/500	92,000
	Agriculture and Home Economics		
	Agriculture and Home Economics	26,500	29,000
	Agriculture Fair Prizes	2,000	2,000
	Soil Conservation	3,800	4,000
	<b>3322, 33</b> 3 - 1 - 1 - 1 - 1 - 1 - 1 - 1 - 1 - 1 -		<u>,</u>
	· Total .	32,300	<u>35,000</u>
		· · · · · · · · · · · · · · · · · · ·	
	Libraries		
•	Adult County-Wide Library	40,000	43,500
	Chattanooga Public Library	200,000	215,000
	Total	240,000	258,500
1 1	10000		
	Inventory Control		
	Store Room	7,500	8,000
	Oil Department	19,000	21,000
	Fixed Assets	15,500	16,400
			•
	Tota1	42,000	45,400
	Commission to County Trustee	<u>141,000</u>	<u>157,000</u>
	GRAND TOTAL	36,702,985	<u>40,260,610</u>
			•
			)
		(9)	

	EXHIBIT	"A".
ESTIMATEI	REVENUE AND	FUND ALLOCATION
· F	SCAL YEAR 19	71 - 1972

Anticipated Available Funds		1,261,000
CIRCUIT COURT CLERK - All Revenue	& Excess Fees	30,500
CLERK AND MASTER - Delinquent Proposition and Excess Fees		248,400
COUNTY COURT CLERK - All Revenue as	nd Excess Fees	1,269,005
COUNTY REGISTER - Excess Fees		<u>50,000</u>
CRIMINAL COURT CLERK - All Revenue	and Excess Fees	55,200
JUVENILE COURT - Fines and Costs		3,627
FEDERAL FUNDS Civil Defense County-Wide Family Planning Immunization Assistance Program R.O.T.C. Program Neighborhood Services Program	-V-66,43,100	12,000 135,184 40,622 35,000 162,000
		384,806
STATE OF TENNESSEE Equalizing Funds Textbooks Funds Excess Costs Vocational Education Sick Leave Vocational Education-Special Clearing Accounts Lunch Program 180,000 Milk Program 86,000 Summer School 29,000 Capital Outlay Title III Alcohol Tax Income Tax Beer Tax Hospital Service for the	7,383,924 152,500 72,000 12,000 38,000 90,000 295,000 250,000 20,000 150,000 62,000 7,000	
Indigent Gasoline Tax	16,415 <u>965,000</u>	9,513,839
LOCAL SALES TAX	•	5,550,000
	Balance Forward	18,366,377
•		

EXCHIBITE PAP CITY OF CHATTANOGA FREE 20 000 E

Fines and Costs Free 12 000 E

Chattanooga Housing Authority 23,000 Free

CITY OF EAST RIDGE = Fines & Costs 2000 Free

ALL OTHER SOURCES

Building Permits 50,000 Food Handlers Fees 6,000 Septic Tank Permits 21,000 Free 21,000 Free 21,000 Free 21,000 Free 21,000 Free 21,000 Free 21,000 Free 21,000 Free 21,000 Free 21,000 Free 21,000 Free 21,000 Free 21,000 Free 21,000 Free 21,000 Free 21,000 Free 21,000 Free 21,000 Free 21,000 Free 21,000 Free 21,000 Free 21,000 Free 21,000 Free 21,000 Free 21,000 Free 21,000 Free 21,000 Free 21,000 Free 21,000 Free 21,000 Free 21,000 Free 21,000 Free 21,000 Free 21,000 Free 21,000 Free 21,000 Free 21,000 Free 21,000 Free 21,000 Free 21,000 Free 21,000 Free 21,000 Free 21,000 Free 21,000 Free 21,000 Free 21,000 Free 21,000 Free 21,000 Free 21,000 Free 21,000 Free 21,000 Free 21,000 Free 21,000 Free 21,000 Free 21,000 Free 21,000 Free 21,000 Free 21,000 Free 21,000 Free 21,000 Free 21,000 Free 21,000 Free 21,000 Free 21,000 Free 21,000 Free 21,000 Free 21,000 Free 21,000 Free 21,000 Free 21,000 Free 21,000 Free 21,000 Free 21,000 Free 21,000 Free 21,000 Free 21,000 Free 21,000 Free 21,000 Free 21,000 Free 21,000 Free 21,000 Free 21,000 Free 21,000 Free 21,000 Free 21,000 Free 21,000 Free 21,000 Free 21,000 Free 21,000 Free 21,000 Free 21,000 Free 21,000 Free 21,000 Free 21,000 Free 21,000 Free 21,000 Free 21,000 Free 21,000 Free 21,000 Free 21,000 Free 21,000 Free 21,000 Free 21,000 Free 21,000 Free 21,000 Free 21,000 Free 21,000 Free 21,000 Free 21,000 Free 21,000 Free 21,000 Free 21,000 Free 21,000 Free 21,000 Free 21,000 Free 21,000 Free 21,000 Free 21,000 Free 21,000 Free 21,000 Free 21,000 Free 21,000 Free 21,000 Free 21,000 Free 21,000 Free 21,000 Free 21,000 Free 21,000 Free 21,000 Free 21,000 Free 21,000 Free 21,000 Free 21,000 Free 21,000 Free 21,000 Free 21,000 Free 21,000 Free 21,000 Free 21,000 Free 21,000 Free 21,000 Free 21,000 Free 21,000 Free 21,000 Free 21,000 Free 21,000 Free 21,000 Free 21,000 Free 21,000 Free 21,000 Free 21,0 55,000 6,000 21,000 500 Septic Tank Permits Pay Patients-Health Dept. Rent of School Facilities 1,000 Lost Textbooks 3,000 Lookout Mountain payers its 12,000 Reimbursements ... Miscellaneous Sources 10,000 Sale of Property 150,000_{1"}. 4142 Bushler Parking Lot Fees . 24,000 104,938 331,438 Health Dept. Foundation INTER & INTRA FUND TRANSFERS 375,000 19,129,015 TOTAL MISCELLANEOUS REVENUE 21,131,595 COUNTY TRUSTEE - Gross Collection & Excess Fees TOTAL ESTIMATED REVENUE 40,260,610 (11)

	EVENUE AND FUND ALLOCATION AL YEAR 1971 - 1972	
FUNDS		TOTAL REVENUE
General Purpose School Fund	(a)	23,348,725
General Debt Service Fund		4,472,005
Rural Debt Service Fund		1,151,121
General County Fund		9,782,144
Pike Fund		1,163,766
District Road Fund		342,849
TOTAL ESTIMATED REVENUE AND	FUND ALLOCATION	40,260,610
(a) Includes ADA - City of	Chattanooga	
AVERA	GE DAILY ATTENDANCE	
Hamilton County	16,969,364	56.2257
City of Chattanooga	6,379,361	43.7743
TOTAL	23,348,725	100.00%

#### EXHIBIT "A" ERAD, PURPOSE SCHOOL FUND FISCAL YEAR 1971 - 1972 ESTIMATED REVENUE Anticipated Available; Funds 361,000 CLERK AND MASTER Prior Years 49,903 114,000 64,097 Interest & Penalty 16,868 13,132 30,000 ³⁽63,035 144,000 TOTAL ` 80,965 (学者的) (15) (15) · 中北京江東 COUNTY COURT CLERK 6,566 15,000 Mobile Home Tax 8,434 8,996 School Privilege 16,000 2,408 5,500 Marriage Licenses 3,092 Business Tax <u>268,808</u> 209,279 478,087 225,257 TOTAL 289,330 514,587 STATE OF TENNESSEE 7,383,924 Equalizing Funds 152,500 Textbooks Fund 72,000 Excess Costs 38,000 Sick Leave 12,000 Vocational Education Vocational Education-Special 90,000 Clearing Accounts Lunch Program 180,000 Milk Program 86,000 Summer School 29,000 Capital Outlay 250,000 Title III 20,000 8,313,424 FEDERAL FUNDS 35,000 R.O.T.C. Reimbursement <u>35,000</u> LOCAL SALES TAX 1,799,222 1,400,778 3,200,000 10,878,941 12,568,011 Balance Forward 1,689,070

(13)

# EXHIBIT "A" GENERAL PURPOSE SCHOOL FUND ESTIMATED REVENUE FISCAL YEAR 1971 - 1972

	HAMILTON COUNTY	CITY OF CHATTANOOGA	TOTAL ESTIMATED REVENUE
Balance Forward	10,878,941	1,689,070	12,568,011
MISCELLANEOUS SOURCES			
Lost Textbooks Tuition	3,000		
Rent-School Facilities	1,000		
Lookout Mtn. Reimbursement	12,000		•
Sale of Property	50,000		
TOTAL			<u>66,000</u>
TOTAL MISCELLANEOUS REVENUE	10,944,941	1,689,070	12,634,011
COLINEAL MILICARE			
COUNTY TRUSTEE	5,973,820	4,650,894	10,624,714
Current Taxes	50,603	39,397	90,000
Prior Year Taxes TOTAL	6,024,423	4,690,291	10,714,714
TOTAL ESTIMATED REVENUE	16,969,364	<u>6,379,361</u>	23,348,725

## EXHIBIT TAP GENERAL DEBT SERVICE FUND ESTIMATED REVENUE FISCAL YEAR 1971 > 1972

3,927,925

25,000

SOURCE OF DEVENIU

Anticipated Available Funds

CLERK AND MASTER Prior Year Taxes; Interest & Penalty TOTAL

COUNTY COURT CLERK
Business Activities Act

TOTAL MISCELLANEOUS REVENUE

COUNTY TRUSTEE
Current Taxes
Prior Year Taxes
TOTAL

TOTAL ESTIMATED REVENUE

ESTIMATED REVENUE

340,000

40,000

-<u>139,080</u>

519;080

3,952,925

4,472,005

EXHIBIT "A"

RURAL DEBT SERVICE FUND

ESTIMATED REVENUE

FISCAL YEAR 1971 - 1972

SOURCE OF REVENUE			TOTAL ESTIMATED REVENUE
Anticipated Available Funds			420,000
CLERK AND MASTER			
Prior Year Taxes	8;000	0	
Interest & Penalty	2,00	<u>o</u>	
TOTAL			<u>10,000</u>
COUNTY COURT CLERK			
Business Tax Act			11,220
TOTAL MÍSCELLANEOUS REVENUE			441,220
COUNTY TRUSTEE			
Current Taxes	703,90	1	
Prior Year Taxes	6,00	<u>o</u>	
TOTAL			709.901
TOTAL ESTIMATED REVENUE			1,151,121

100

**h**,

1

					•	
) (	Control of the Control				1 1 1 2 2 2 3 3 4 5 5 6 5 6 5 6 5 6 5 6 5 6 5 6 5 6 5 6	
		•		£ 4 4		
		\$5334EB	BIR QAP			
7			SENIERAL FUN	D C		
			PED REVENUE			
			R 1971 - 1			
		man late on the		1		
				·	OTAL W. §	
					STIMATED:	
	SOURCE OF REVENUE # 1888		1 1 70 P L	<b>E</b>	EVENUE	
				<b>新采品的证明</b> 人可以此类		1
	Anticipated Available Fur	ios .	W. 25 M		140,000	
*	CIRCUIT COURT CLERK			Share & M		
4	OIRQUIN COURTE CIMERK		o inco		A TANK OF	<b>*</b> *
	Litigation Tax (2002) Excess Fees		5,500 ·		e to	
	TOTAL		25,000 F		30,7500	
					: <u>30,300</u> :	
	CLERK AND MASTER		4.7.		Non- Trans	
	Prior Year Taxes		37,000			-, 4
	Interest & Penalty		10,000			*
	Litigation Tax		*1,000 Tage	THE CHARLEST AND	3. (3.)	
	TOTAL				48,000	
				Part of the Contractors	Kata Printing 1	
	COUNTY COURT CLERK	1500		of the first		
	Business Tax Act		358,542			
	Beer Tax		215,000			
	Excess Fees TOTAL		15,000		E00 E40	
	TOTAL				588,542	
	COUNTY REGISTER					
	Excess Fees				50,000	
					30,000	
	CRIMINAL COURT CLERK					
	Fines & Costs		25,000			
	Fines & Costs (Session	ns)	20,000			
	Fish & Game Commission	1	200			
	Excess Fees ,		<u>10,000</u>			
	TOTAL				<u>55,200</u>	
	JUVENILE COURT				0 '00"	
	Fines				3,627	
	STATE OF TENNESSEE					
	Alcohol Tax	. 1	.50,000			
	Income Tax		62,000			
	Beer Tax		7,000			
	Indigent Hospitalizati	.on	16,415			
	TOTAL	-			235,415	
				1	,151,284	

(17)

## EXHIBIT "A" COUNTY GENERAL FUND ESTIMATED REVENUE FISCAL YEAR 1971 - 1972

		TOTAL ESTIMATED
SOURCE OF REVENUE		REVENUE
Balance Forward		1,151,284
LOCAL SALES TAX		2,350,000
FEDERAL FUNDS		
Neighborhood Service Program	162,000	
County Wide Family Planning	135,184	
Immunization Assistance Program	40,622	
Civil Defense	12,000	
TOTAL	•	349,806
,		
CITY OF CHATTANOOGA		
Tax Books	20,000	
Fines & Costs	12,000	
Chattanooga Housing Authority	23,000	
TOTAL		55,000
CITY OF RED BANK		
Fines & Costs		1 200
Filles & Costs		1,200
ALL OTHER SOURCES		
Building Permits	50,000	
Food Handlers Fees	42,000	
Food Establishment Fees	6,000	
Septic Tank Permits	21,000	
Pay Patients-Health Dept.	7,500	
Miscellaneouș	10,000	
Parking Lot Fees	24,000	
Health Department Foundation	104,938	
TOTAL		265,438
INTER & INTRA FUND TRANSFERS		275,000
TOTAL MISCELLANEOUS REVENUE		4,447,728
COUNTY TRUSTEE		
Current Taxes	4,829,416	
Prior Year Taxes	35,000	
TOTAL	337000	4,864,416
		4,004,410
	Balance Forward	9,312,144
		0,012,11

(18)

EXHIBIT TAP
COUNTY GENERAL FUND
ESTIMATED REVENUE
USCAL YEAR 1971 - 1972

SOURCE OF REVENUE

Balance Forward

TRUSTEE 'S EXCESS FEES

TOTAL ESTIMATED, REVENUE

TOTAL ESTIMATE REVENUE

9,312,144

470,000

<u>9,782,144</u>

EXHIBIT "A"
PIKE FUND
ESTIMATED REVENUE
FISCAL YEAR 1971 - 1972

			TOTAL ESTIMATED
SOURCE OF REVENUE			REVENUE
Anticipated Available	Funds	. "	<u>-0-</u>
CLERK AND MASTER Prior Year Taxes Interest & Penalty TOTAL		2,000	2,500
COUNTY COURT CLERK Business Tax Act			1,088
STATE OF TENNESSEE Gasoline Tax			965,000
INTER FUND TRANSFERS			100,000
TOTAL MISCELLANEOUS RI	EVENUE		1,068,588
COUNTY TRUSTEE Current Taxes Prior Year Taxes TOTAL		94,378 800	<u>95,178</u>
TOTAL ESTIMATED REVEN	UE		1,163,766

EXCHIBITE PAP DISTRICT ROAD FUND ESTIMATED REVENUE COUNTY COURT CLERK ACT TOTAL, MISCELLANEOUS REVENUE COUNTY TRUSTEE Current Taxes Prior Year Taxes LATOT TOTAL ESTIMATED REVENUE 342,849 EXHIBIT "B"
SUMMARY - APPROPRIATIONS
FISCAL YEAR 1971 - 1972

	A DESCRIPTION
<u>FUNDS</u>	APPROPRIATIONS
General Purpose School Fund 16,969,364	
City of Chattanooga School 6,379,361	
TOTAL DEPARTMENT OF EDUCATION (Schools)	23,348,725
General Debt Service Fund	4,472,005
Rural Debt Service Fund	1,151,121
County General Fund	9,782,144
Pike Fund	1,163,766
District Road Fund	342,849
TOTAL APPROPRIATIONS	40,260,610

#### EXPLANATION OF EXPENDITURE CLASSIFICATION

In conformity with the requirements of Section 17, Chapter the Private Acts of Tennessee, 1941, funds have been budgete each of ten major classes of expenditures. These area

Class 1 Personal Services This classification of expense Co salaries and wages, including overtime, which are paid direct employee, also Trustee's Commission

class-2: -- Contractual Services This class applies to ex incurred as the result of contracts or agreements and include items as travel expense professional and technical and mecha services; utility expenses, automobile allowances and all services other than personal

Class 3. - Supplies & Repair Parts: This category covers expenses incurred in the purchase of items such as office supplies gasoline, mechanical parts, etc. Items in this category are generally consumed in use.

Class 4. - Materials: This category applies to commodities of more or less permanent nature, bought for construction or repair purposes.

Class 5. - Fixed Charges: Expenditures of a fiscal period which are generally recurring on a regular basis throughout each fiscal period, such as insurance, premiums on official bonds, etc.

Class 6. - Debt Service: The amount of money necessary annually to pay interest on the outstanding debt and the principal on maturing bonded debt.

Class 7. - Grants, Contributions and Donations: This class covers funds budgeted in lump sums to various institutions, such as Baroness Erlanger Hospital, William L. Bork Memorial Hospital and Hamilton County Nursing Home, Speech and Hearing Center and various other entities.

Class 8. - Pension and Annuities: (Non-Budgeted Accounts)

Class 9. - Capital Outlay: Expenditures which result in the acquisition or increase of fixed assets.

Class 10. - Miscellaneous: Expenditures which cannot be classified in the previous nine classifications.

#### DETAILED SCHEDULE ESTIMATED EXPENDITURES FOR 1971 - 1972 BY EXPENDITURE CLASSIFICATIONS

...

		GENERAL PURPOSE SCHOOL FUND	GENERAL DEBT SERVICE
1.	Personal Services	13,337,274	81,000
2.	Contractual Services	8,212,793	
3:	Supplies & Repair Parts	520,558	
4.	Materials		
5.	Fixed Charges	448,100	
6.	Debt Service		4,391,005
7.	Grants, Contributions & Donations		
9.	Capital Outlay	564,000	
0.	Miscellaneous	266,000	
	TOTAL .	23,348,725	4,472,005

Note: Classification (8) - Non-Budgeted Account

	•	
K.	•	
RURAL		TRICT
DEBT COUNTY SERVICE GENERAL		TOTAL
14,800 2,900,352	950,000	6,700 17,290,126
750,236		70,000 - 9,033,029 - 37
(7,188,112)		39,649 848,319
671:560		25,500 410,826
		1,000 7 483,2027
334*102 \ 41		5,527,326
1,136,321	The second second	
5,581,324		5,581,324 · · ·
256,458		820,458
		266,000
1,151,121 9,782;144	1,163,766	42,849 . 40,260,610
3.	मार विक्र केंग्रेस कर कार्यन हर	The state of the second
	(24)	
		Plants of the State of the State

## EXHIBIT "B" APPROPRIATIONS GENERAL PURPOSE SCHOOL FUND

		ADMINISTRATION		<u>APPROPRIATIONS</u>
1.	Personal Services		•	482,420
2.	Contractual Services			. 58,520
3.	Supplies and Repair Parts			19,000
TOT	AL ADMINISTRATION			<u>559,940</u>
		INSTRUCTION		
1.	Personal Services			12,084,366
2.	Contractual Services			103,260
3.	Supplies and Repair Parts			416,008
TOT	AL INSTRUCTION .			12,603,634
		ATTENDANCE		
1.	Personal Services			57,486
2.	Contractual Services			6,100
TOT	AL ATTENDANCE			<u>63,586</u>
		HEALTH SERVICE		
1.	Personal Services			50,880
5.	Fixed Charges			5,600
TOT	AL HEALTH SERVICE			<u>56,480</u>
	. <u>P</u> l	UPIL TRANSPORTATION		
1.	Personal Services			16,020
2.	Contractual Services			942,830
5.	Fixed Charges			40,000
TOT	AL PUPIL TRANSPORTATION .			<u>998,850</u>

.

bi

	•		
	EXHIBIT: (	вр	
	APPROPRIATI		
	OPERATION OF SCH	OOL PLANT A	
1: Personal Services		in the second	. (506,524)
27. "Contractual Service	s and a second		491,300
3. Supplies and Repair	Parts	A September 1	62,000
TOTAL OPERATION OF SCHO	OL PLANT	AND THE PARTY OF THE PARTY OF THE PARTY OF THE PARTY OF THE PARTY OF THE PARTY OF THE PARTY OF THE PARTY OF THE PARTY OF THE PARTY OF THE PARTY OF THE PARTY OF THE PARTY OF THE PARTY OF THE PARTY OF THE PARTY OF THE PARTY OF THE PARTY OF THE PARTY OF THE PARTY OF THE PARTY OF THE PARTY OF THE PARTY OF THE PARTY OF THE PARTY OF THE PARTY OF THE PARTY OF THE PARTY OF THE PARTY OF THE PARTY OF THE PARTY OF THE PARTY OF THE PARTY OF THE PARTY OF THE PARTY OF THE PARTY OF THE PARTY OF THE PARTY OF THE PARTY OF THE PARTY OF THE PARTY OF THE PARTY OF THE PARTY OF THE PARTY OF THE PARTY OF THE PARTY OF THE PARTY OF THE PARTY OF THE PARTY OF THE PARTY OF THE PARTY OF THE PARTY OF THE PARTY OF THE PARTY OF THE PARTY OF THE PARTY OF THE PARTY OF THE PARTY OF THE PARTY OF THE PARTY OF THE PARTY OF THE PARTY OF THE PARTY OF THE PARTY OF THE PARTY OF THE PARTY OF THE PARTY OF THE PARTY OF THE PARTY OF THE PARTY OF THE PARTY OF THE PARTY OF THE PARTY OF THE PARTY OF THE PARTY OF THE PARTY OF THE PARTY OF THE PARTY OF THE PARTY OF THE PARTY OF THE PARTY OF THE PARTY OF THE PARTY OF THE PARTY OF THE PARTY OF THE PARTY OF THE PARTY OF THE PARTY OF THE PARTY OF THE PARTY OF THE PARTY OF THE PARTY OF THE PARTY OF THE PARTY OF THE PARTY OF THE PARTY OF THE PARTY OF THE PARTY OF THE PARTY OF THE PARTY OF THE PARTY OF THE PARTY OF THE PARTY OF THE PARTY OF THE PARTY OF THE PARTY OF THE PARTY OF THE PARTY OF THE PARTY OF THE PARTY OF THE PARTY OF THE PARTY OF THE PARTY OF THE PARTY OF THE PARTY OF THE PARTY OF THE PARTY OF THE PARTY OF THE PARTY OF THE PARTY OF THE PARTY OF THE PARTY OF THE PARTY OF THE PARTY OF THE PARTY OF THE PARTY OF THE PARTY OF THE PARTY OF THE PARTY OF THE PARTY OF THE PARTY OF THE PARTY OF THE PARTY OF THE PARTY OF THE PARTY OF THE PARTY OF THE PARTY OF THE PARTY OF THE PARTY OF THE PARTY OF THE PARTY OF THE PARTY OF THE PARTY OF THE PARTY OF THE PARTY OF THE PARTY OF THE PARTY OF THE PARTY OF THE PARTY OF THE PARTY OF THE PARTY OF THE PARTY OF THE PARTY OF THE PARTY OF THE PARTY OF THE PARTY OF THE PARTY OF T	1,059,824
	MAINTENANCE OF		
2. Contractual Service			287,500
3. Supplies and Repair	Parts.		20,550
TOTAL MAINTENANCE OF PI	ANTS		308,050
	<u>CAPITAL OUT</u>	<u>YLAY</u>	
9. Capital Outlay			564,000
TOTAL CAPITAL OUTLAY			<u>564,000</u>
	ADULT EDUCA	TION	
1. Personal Services			17,000
3. Supplies and Repair	Parts		3,000
TOTAL ADULT EDUCATION			20,000
	CLEARING ACC	COUNTS	
1. Personal Services			34,500
10. Miscellaneous			266,000
TOTAL CLEARING ACCOUNTS	3		<u>300,500</u>
	FIXED CHAF	RGES	
5. Fixed Charges			402,500
TOTAL FIXED CHARGES			402,500

#### EXHIBIT "B" APPROPRIATIONS GENERAL PURPOSE SCHOOL FUNI

	OUTGOING TRANSFER AG	CCOUNTS	<u>APPROPRIATIONS</u>
1. Personal Services			7,000
2. Contractual Services			25,000
TOTAL OUTGOING TRANSFER	ACCOUNTS		32,000
TOTAL GENERAL PURPOSE SC	HOOL FUND		16,969,364
	CITY OF CHATTANOOGA	SCHOOLS	•
1. Personal Services			81,078
2. Contractual Services			6,298,283
TOTAL CITY OF CHATTANOOG	A SCHOOLS		6,379,361
TOTAL HAMILTON COUNTY AN	D CITY OF CHATTANOOGA	SCHOOLS	23.348.725

1-1-72

2-1-72

3-1-72

4-1-72

5-1-72

6-1-72

7-1-72

Trustee's Commission

Future Debt Requirements

TOTALS

5,601.00

859,721.50

TOTAL GENERAL DEBT SERVICE PAYMENTS

#### 348:85tA : \$126,996.35 42,729.04 811.25 444,186.25 103,375.00 340,000.00 29,000,00 6,113.00 79.40, 35,192.40 1,099.99 141,587.50 300,000.00 442,687.49 592,004.91 96,235.00 3 495,000.00 769.91 140,000.00 414.71 179,072.21 38,657.50 479.04 42,580.00 165,000.00 208,059.04 640.14 337,890.14 97,250.00 240,000.00

28,666.60

81,000.00

3,117,771.98

1,273,233.02

4,472,005.00

65.60

6,050.48

23,000.00

2,252,000.00

## EXHIBIT "B" GENERAL DEBT SERVICE FUND SCHEDULE OF INTEREST REQUIREMENTS FISCAL YEAR 1971 - 1972

	DATE OF	OUTSTANDING	INTEREST	INTEREST
BOND DESCRIPTION	ISSUE	JULY 1, 1971	RATE	PAYABLE
<u> </u>		<u> </u>		
P. W. School	1-1-36	79,000.00	3.40%	2,414.00
Elem. & High School Impr.	7-1-37	36,000.00	4.00	1,440.00
P. W. School, 2nd Series	1-1-38	35,000.00	3.60	1,170.00
P. W. School, 3rd Series	7-1-38	14,000.00	3.50	490.00
P. W. School, 4th Series	1-1-39	40,000.00	3.75	1,406.25
School .	12-1-53	451,000.00	2.50	9,400.00
School	6-1-58	510,000.00	2.75	14,025.00
School .	6-1-58	760,000.00	3.00	22,800.00
School .	5-1-59	610,000.00	3.50	21,350.00%
School	5 <b>-1-59</b> .	700,000.00	3.60	25,200.00
School	5-1-59	790,000.00	3.70	29,230.00
School	4-1-60	1,155,000.00	3.50	40,425.00
School .	4-1-60	1,085,000.00	3.40	36,890.00
School School	6-1-60	1,145,000.00	3.50	40,075.00
School	6-1-61	825,000.00	3.50	.28,875.00
School	6-1-61	975,000.00	3.40	33,150.00
School	6-1-61	630,000.00	3.25	20,475.00
School	6-1-61	190,000.00	3.00	2,850.00
School School	12-1-61	295,000.00	3.00	8,850.00
School	12-1-61	650,000.00	3.25	21,125.00
School	12-1-61	555,000.00	3.40	18,870.00
School	12-1-61	405,000.00	3.50	14,175.00
School	3-1-63	300,000.00	3.00	9,000.00
School	3-1-63	300,000.00	2.90	8,700.00
School	3-1-63	300,000.00	2.80	8,400.00
School	3-1-63	300,000.00	2.70	8,100.00
School	3-1-63	300,000.00	2.60	7,800.00
School	3-1-63	300,000.00	2.50	7,500.00
School	3-1-64	900,000.00	3.00	27,000.00
School	3-1-64	450,000.00	3:10	13,950.00
School	3-1-64	600,000.00	3.20	19,200.00
School	2-1-65	200,000.00	2.75	5,500.00
School	2-1-65	200,000.00	2.80	5,600.00
School	2-1-65	300,000.00	2.90	8,700.00
School	2-1-65	500,000.00	3.00	15,000.00
School	2-1-65	200,000.00	3.10	6,200.00
School	8-1-66	250,000.00	4.20	5,250.00
School	8-1-66	750,000.00	3.10	23,250.00
School	8-1-66	1,000,000.00	3.20	32,000.00
School	8-1-66	500,000.00	3.25	16,250.00
Sub Total		19,585,000.00		622,085.25

j.,

P		EXHIBIT	) OFD		
		GENERAL DEBT S	1 1 1		
			ST REQUIREMENTS		
		FISCAL YEAR 1			
1 2 2 2		O STAND	OUTSTANDING	INTEREST	INTEREST
	BOND DESCRIPTION	TSSUEL		RATE	PAYABLE
	Balance Brought Forward		19,585,000:00	151	622,085.25
				2.00	
	School 3	8-1-66	500,000.00	. 3.30%.	16,500.00
	School	, 8–1–66 _{70 c}	1,000,000.00	3.40	34,000.00
4					
	TOTAL FOR SCHOOL BONDS.		<u>21,085,000.00</u>		672,585.25
	The state of the state of the state of the state of the state of the state of the state of the state of the state of the state of the state of the state of the state of the state of the state of the state of the state of the state of the state of the state of the state of the state of the state of the state of the state of the state of the state of the state of the state of the state of the state of the state of the state of the state of the state of the state of the state of the state of the state of the state of the state of the state of the state of the state of the state of the state of the state of the state of the state of the state of the state of the state of the state of the state of the state of the state of the state of the state of the state of the state of the state of the state of the state of the state of the state of the state of the state of the state of the state of the state of the state of the state of the state of the state of the state of the state of the state of the state of the state of the state of the state of the state of the state of the state of the state of the state of the state of the state of the state of the state of the state of the state of the state of the state of the state of the state of the state of the state of the state of the state of the state of the state of the state of the state of the state of the state of the state of the state of the state of the state of the state of the state of the state of the state of the state of the state of the state of the state of the state of the state of the state of the state of the state of the state of the state of the state of the state of the state of the state of the state of the state of the state of the state of the state of the state of the state of the state of the state of the state of the state of the state of the state of the state of the state of the state of the state of the state of the state of the state of the state of the state of the state of the state of the state of the state of the state of the state of the s	STATE OF THE STATE OF THE STATE OF THE STATE OF THE STATE OF THE STATE OF THE STATE OF THE STATE OF THE STATE OF THE STATE OF THE STATE OF THE STATE OF THE STATE OF THE STATE OF THE STATE OF THE STATE OF THE STATE OF THE STATE OF THE STATE OF THE STATE OF THE STATE OF THE STATE OF THE STATE OF THE STATE OF THE STATE OF THE STATE OF THE STATE OF THE STATE OF THE STATE OF THE STATE OF THE STATE OF THE STATE OF THE STATE OF THE STATE OF THE STATE OF THE STATE OF THE STATE OF THE STATE OF THE STATE OF THE STATE OF THE STATE OF THE STATE OF THE STATE OF THE STATE OF THE STATE OF THE STATE OF THE STATE OF THE STATE OF THE STATE OF THE STATE OF THE STATE OF THE STATE OF THE STATE OF THE STATE OF THE STATE OF THE STATE OF THE STATE OF THE STATE OF THE STATE OF THE STATE OF THE STATE OF THE STATE OF THE STATE OF THE STATE OF THE STATE OF THE STATE OF THE STATE OF THE STATE OF THE STATE OF THE STATE OF THE STATE OF THE STATE OF THE STATE OF THE STATE OF THE STATE OF THE STATE OF THE STATE OF THE STATE OF THE STATE OF THE STATE OF THE STATE OF THE STATE OF THE STATE OF THE STATE OF THE STATE OF THE STATE OF THE STATE OF THE STATE OF THE STATE OF THE STATE OF THE STATE OF THE STATE OF THE STATE OF THE STATE OF THE STATE OF THE STATE OF THE STATE OF THE STATE OF THE STATE OF THE STATE OF THE STATE OF THE STATE OF THE STATE OF THE STATE OF THE STATE OF THE STATE OF THE STATE OF THE STATE OF THE STATE OF THE STATE OF THE STATE OF THE STATE OF THE STATE OF THE STATE OF THE STATE OF THE STATE OF THE STATE OF THE STATE OF THE STATE OF THE STATE OF THE STATE OF THE STATE OF THE STATE OF THE STATE OF THE STATE OF THE STATE OF THE STATE OF THE STATE OF THE STATE OF THE STATE OF THE STATE OF THE STATE OF THE STATE OF THE STATE OF THE STATE OF THE STATE OF THE STATE OF THE STATE OF THE STATE OF THE STATE OF THE STATE OF THE STATE OF THE STATE OF THE STATE OF THE STATE OF THE STATE OF THE STATE OF THE STATE OF THE STATE OF THE STATE OF THE STATE OF THE STATE OF THE STATE OF THE STATE OF THE STATE OF THE STATE OF THE STATE OF THE STATE	24-1		18519
Y-100	P. W. General Hospital.	The second second second second second second second second second second second second second second second second second second second second second second second second second second second second second second second second second second second second second second second second second second second second second second second second second second second second second second second second second second second second second second second second second second second second second second second second second second second second second second second second second second second second second second second second second second second second second second second second second second second second second second second second second second second second second second second second second second second second second second second second second second second second second second second second second second second second second second second second second second second second second second second second second second second second second second second second second second second second second second second second second second second second second second second second second second second second second second second second second second second second second second second second second second second second second second second second second second second second second second second second second second second second second second second second second second second second second second second second second second second second second second second second second second second second second second second second second second second second second second second second second second second second second second second second second second second second second second second second second second second second second second second second second second second second second second second second second second second second second second second second second second second second second second second second second second second secon	48,000.00	4.00	1,920.00
	Highway, 1938	. 10t7-1-38.	14,000:00	3.50	490.00
	P. W. Library	7-1-38	20,000.00	3.50	700.00
	General Hospital	1-1-39	24,000.00	3.75	.843.75 280.00
LL,	P. W. Armory	7-1-39 7-1-39	8,000.00 16,000.00	3.50 3.50	560.00
	P. W. Bridge,	7-1-39	150,000.00	3.00	4,500.00
	Highway, 1953	2-1-53 	200,000.00	3.00	6,000.00
	Bridge, 1953 Highway	12-1-53	120,000.00	2.50	2,500.00
	Hospital	12-1-53	150,000.00	2.50	3,125.00
	Highway	9-1-55	100,000.00	2.75	2,475.00
	Hospital Improvement	9-1-55	50,000.00	2.75	1,237.50
	General Improvement	5-1-59	80,000.00	3.50	2,800.00
	General Improvement	5-1-59	80,000.00	3.60	2,880.00
	General Improvement	5-1-59	100,000.00	3.70	3,700.00
	General Improvement	6-1-60	225,000.00	3.50	7,875.00
	General Improvement	6-1-61	150,000.00	3.50	5,250.00
	General Improvement	6-1-61	200,000.00	3.40	6,800.00
	General Improvement	6-1-61	150,000.00	3.25	4,875.00
	General Improvement	6-1-61	50,000.00	3.00	750.00
	Sanitaria Bond '	3-1-63	100,000.00	2.50	2,500.00
	Sanitaria Bond	3-1-63	100,000.00	2.60	2,600.00
	Sanitaria Bond	3-1-63	100,000.00	2.70	2,700.00
	Sanitaria Bond	3-1-63	100,000.00	2.80	2,800.00
_	Sanitaria Bond	3-1-63	100,000.00	2.90	2,900.00
	Sanitaria Bond	3-1-63	100,000.00	3.00	3,000.00
	Sanitaria Bond	2-1-65	50,000.00	2.75	1,375.0 <b>0</b>
	Sanitaria Bond	2-1-65	50,000.00	2.80	1,400.00
	Sanitaria Bond	2-1-65	75,000.00	2.90	2,175.00
	Sanitaria Bond	2-1-65	125,000.00	3.00	3,750.00
	Sanitaria Bond	2-1-65	50,000.00	3.10	1,550.00
	General Improvement	12-1-70	500,000.00	6.25	28,125.00
	General Improvement	12-1-70	400,000:00	5.75	23,000.00
	Sub Total		3,785,000.00		137,436.25
		(0.0)			

(30)

EXHIB:	110	11 -5 11.
ЕХПІБ.	LL.	B

GENERAL DEBT SERVICE FUND SCHEDULE OF INTEREST REQUIREMENTS FISCAL YEAR 1971 - 1972

FISCAL THAN TO T		
DATE OF OUTSTANDING BOND DESCRIPTION ISSUE JULY 1, 1971	INTEREST RATE	INTEREST PAYABLE
Balance Brought Forward 3,785,000.00		137,436.25
General Improvement         12-1-70         100,000.00           General Improvement         12-1-70         500,000.00           General Improvement         12-1-70         100,000.00           General Improvement         12-1-70         300,000.00           General Improvement         12-1-70         100,000.00	5.25% 4.75 5.00 5.20	5,250.00 23,750.00 5,000.00 15,600.00 100.00
TOTAL FOR GENERAL PURPOSE BONDS 4,885,000.00		187;136.25
TOTAL FOR GENERAL BONDED  INDEBTEDNESS 25,970,000.00		
TOTAL INTEREST REQUIREMENTS		<u>859,721.50</u>

		•		
The shows of the Section of the Section of the Section of the Section of the Section of the Section of the Section of the Section of the Section of the Section of the Section of the Section of the Section of the Section of the Section of the Section of the Section of the Section of the Section of the Section of the Section of the Section of the Section of the Section of the Section of the Section of the Section of the Section of the Section of the Section of the Section of the Section of the Section of the Section of the Section of the Section of the Section of the Section of the Section of the Section of the Section of the Section of the Section of the Section of the Section of the Section of the Section of the Section of the Section of the Section of the Section of the Section of the Section of the Section of the Section of the Section of the Section of the Section of the Section of the Section of the Section of the Section of the Section of the Section of the Section of the Section of the Section of the Section of the Section of the Section of the Section of the Section of the Section of the Section of the Section of the Section of the Section of the Section of the Section of the Section of the Section of the Section of the Section of the Section of the Section of the Section of the Section of the Section of the Section of the Section of the Section of the Section of the Section of the Section of the Section of the Section of the Section of the Section of the Section of the Section of the Section of the Section of the Section of the Section of the Section of the Section of the Section of the Section of the Section of the Section of the Section of the Section of the Section of the Section of the Section of the Section of the Section of the Section of the Section of the Section of the Section of the Section of the Section of the Section of the Section of the Section of the Section of the Section of the Section of the Section of the Section of the Section of the Section of the Section of the Section of the Sect		-		
			No. of the last of the last of the last of the last of the last of the last of the last of the last of the last of the last of the last of the last of the last of the last of the last of the last of the last of the last of the last of the last of the last of the last of the last of the last of the last of the last of the last of the last of the last of the last of the last of the last of the last of the last of the last of the last of the last of the last of the last of the last of the last of the last of the last of the last of the last of the last of the last of the last of the last of the last of the last of the last of the last of the last of the last of the last of the last of the last of the last of the last of the last of the last of the last of the last of the last of the last of the last of the last of the last of the last of the last of the last of the last of the last of the last of the last of the last of the last of the last of the last of the last of the last of the last of the last of the last of the last of the last of the last of the last of the last of the last of the last of the last of the last of the last of the last of the last of the last of the last of the last of the last of the last of the last of the last of the last of the last of the last of the last of the last of the last of the last of the last of the last of the last of the last of the last of the last of the last of the last of the last of the last of the last of the last of the last of the last of the last of the last of the last of the last of the last of the last of the last of the last of the last of the last of the last of the last of the last of the last of the last of the last of the last of the last of the last of the last of the last of the last of the last of the last of the last of the last of the last of the last of the last of the last of the last of the last of the last of the last of the last of the last of the last of the last of the last of the last of the last of the last of the last of the last of the last of	
	EXHIBIT PER			
	DEED SERVIC			
	OF EONDS A			
	TINDERESID.	DAVIB OP	AMOUNT	
	RATIB	S. DESUR.	PAYABLE	
Bonds Maturing 8-1-71	3.00%	16±1±61	190,000.00	
General Improvement	3:00		50,000.00	
School Was July 2	4.20	V 8+1+66 ·	250,000,00	
			The state of the state of the state of the state of the state of the state of the state of the state of the state of the state of the state of the state of the state of the state of the state of the state of the state of the state of the state of the state of the state of the state of the state of the state of the state of the state of the state of the state of the state of the state of the state of the state of the state of the state of the state of the state of the state of the state of the state of the state of the state of the state of the state of the state of the state of the state of the state of the state of the state of the state of the state of the state of the state of the state of the state of the state of the state of the state of the state of the state of the state of the state of the state of the state of the state of the state of the state of the state of the state of the state of the state of the state of the state of the state of the state of the state of the state of the state of the state of the state of the state of the state of the state of the state of the state of the state of the state of the state of the state of the state of the state of the state of the state of the state of the state of the state of the state of the state of the state of the state of the state of the state of the state of the state of the state of the state of the state of the state of the state of the state of the state of the state of the state of the state of the state of the state of the state of the state of the state of the state of the state of the state of the state of the state of the state of the state of the state of the state of the state of the state of the state of the state of the state of the state of the state of the state of the state of the state of the state of the state of the state of the state of the state of the state of the state of the state of the state of the state of the state of the state of the state of the state of the state of the state of the state of the state of the state of the s	Sig
	10.00	-	490,000.00	
Bonds Maturing 9-1-71				
Highway	2.75%	9-1-55	20,000.00	
Hospital Improvement	2.75	9-1-55	10,000.00	
TARK TO THE TARK THE TARK THE TARK THE TARK THE TARK THE TARK THE TARK THE TARK THE TARK THE TARK THE TARK THE TARK THE TARK THE TARK THE TARK THE TARK THE TARK THE TARK THE TARK THE TARK THE TARK THE TARK THE TARK THE TARK THE TARK THE TARK THE TARK THE TARK THE TARK THE TARK THE TARK THE TARK THE TARK THE TARK THE TARK THE TARK THE TARK THE TARK THE TARK THE TARK THE TARK THE TARK THE TARK THE TARK THE TARK THE TARK THE TARK THE TARK THE TARK THE TARK THE TARK THE TARK THE TARK THE TARK THE TARK THE TARK THE TARK THE TARK THE TARK THE TARK THE TARK THE TARK THE TARK THE TARK THE TARK THE TARK THE TARK THE TARK THE TARK THE TARK THE TARK THE TARK THE TARK THE TARK THE TARK THE TARK THE TARK THE TARK THE TARK THE TARK THE TARK THE TARK THE TARK THE TARK THE TARK THE TARK THE TARK THE TARK THE TARK THE TARK THE TARK THE TARK THE TARK THE TARK THE TARK THE TARK THE TARK THE TARK THE TARK THE TARK THE TARK THE TARK THE TARK THE TARK THE TARK THE TARK THE TARK THE TARK THE TARK THE TARK THE TARK THE TARK THE TARK THE TARK THE TARK THE TARK THE TARK THE TARK THE TARK THE TARK THE TARK THE TARK THE TARK THE TARK THE TARK THE TARK THE TARK THE TARK THE TARK THE TARK THE TARK THE TARK THE TARK THE TARK THE TARK THE TARK THE TARK THE TARK THE TARK THE TARK THE TARK THE TARK THE TARK THE TARK THE TARK THE TARK THE TARK THE TARK THE TARK THE TARK THE TARK THE TARK THE TARK THE TARK THE TARK THE TARK THE TARK THE TARK THE TARK THE TARK THE TARK THE TARK THE TARK THE TARK THE TARK THE TARK THE TARK THE TARK THE TARK THE TARK THE TARK THE TARK THE TARK THE TARK THE TARK THE TARK THE TARK THE TARK THE TARK THE TARK THE TARK THE TARK THE TARK THE TARK THE TARK THE TARK THE TARK THE TARK THE TARK THE TARK THE TARK THE TARK THE TARK THE TARK THE TARK THE TARK THE TARK THE TARK THE TARK THE TARK THE TARK THE TARK THE TARK THE TARK THE TARK THE TARK THE TARK THE TARK THE TARK THE TARK THE TARK THE TARK THE TARK THE TARK THE TARK THE TARK THE TARK THE TARK THE TARK THE THE TARK THE TARK THE TARK THE TARK THE TARK THE TARK THE TARK		and the same of the same of the same of the same of the same of the same of the same of the same of the same of the same of the same of the same of the same of the same of the same of the same of the same of the same of the same of the same of the same of the same of the same of the same of the same of the same of the same of the same of the same of the same of the same of the same of the same of the same of the same of the same of the same of the same of the same of the same of the same of the same of the same of the same of the same of the same of the same of the same of the same of the same of the same of the same of the same of the same of the same of the same of the same of the same of the same of the same of the same of the same of the same of the same of the same of the same of the same of the same of the same of the same of the same of the same of the same of the same of the same of the same of the same of the same of the same of the same of the same of the same of the same of the same of the same of the same of the same of the same of the same of the same of the same of the same of the same of the same of the same of the same of the same of the same of the same of the same of the same of the same of the same of the same of the same of the same of the same of the same of the same of the same of the same of the same of the same of the same of the same of the same of the same of the same of the same of the same of the same of the same of the same of the same of the same of the same of the same of the same of the same of the same of the same of the same of the same of the same of the same of the same of the same of the same of the same of the same of the same of the same of the same of the same of the same of the same of the same of the same of the same of the same of the same of the same of the same of the same of the same of the same of the same of the same of the same of the same of the same of the same of the same of the same of the same of the same of the same of the same of the same of the same of th	6.31 M. 325	
			30,000.00	
Bonds Maturing 12-1-71		A DESCRIPTION OF	Part of the second	
School	2.50%	12-1-53	150,000.00	
Highway	2.50	12-1-53	40,000.00	
Hospital	2.50	12-1-53:	50,000.00	
General Improvement	.6.25	12-1-70	100,000.00	
			340,000.00	
			<u> </u>	
Bonds Maturing 1-1-72				
P. W. School, 1st Series	3.40%	1-1-36	16,000.00	
P. W. School, 2nd Series P. W. School, 4th Series	3.60 3.75	1-1-38 1-1-39	5,000.00 5,000.00	
General Hospital	3.75	1-1-39	3,000.00	
/			29,000.00	
Bonds Maturing 2-1-72				
School	2.75%	2-1-65	100,000.00	
Highway	3.00	2-1-53	75,000.00	
Bridge	3.00	2-1-53	100,000.00	
Sanitaria	2.75	2-1-65	25,000.00	
			300-000-00	
			300,000.00	
Bonds Maturing 3-1-72				
School	3.00%	12-1-61	145,000.00	
School	2.50	3-1-63	150,000.00	
School Sanitaria	3.00 2.50	3-1-64 3-1-63	150,000.00 50,000.00	
Dani tai Ia	2.50	<u> </u>		
			495,000.00	
Balance Forwarded			1,684,000.00	
	(32)			
	The state of the state of	A Sugar Const.	2.42	345
			•	

## EXHIBIT "B" GENERAL DEBT SERVICE FUND SCHEDULE OF BONDS MATURING FISCAL YEAR 1971 - 1972

		<b>C</b>		
	•	INTEREST RATE	DATE OF ISSUE	AMOUNT <u>PAYABLE</u>
		•		1 604 000 00
Balance Brought Forward				1,684,000.00
Bonds Maturing 4-1-72				
School .		3.40%	4-1-60	140,000.00
				140,000.00
Bonds Maturing 5-1-72				
School		3.50%	5-1-59	145,000.00
General Improvement		3.50	5-1-59	20,000.00
				165 000 00
				165,000.00
Bonds Maturing 6-1-72				
School		2.75%	6-1-58	165,000.00
School		3.50	6-1-60	60,000.00
General Improvement		3.50	6-1-60	15,000.00
				240,000.00
Bonds Maturing 7-1-72 Elementary & High Scho	nol Impi	4.00%	7-1-37	6,000.00
P. W. School, 3rd Seri		3.50	7-1-38	2,000.00
P. W. General Hospital		4.00	7-1-37	8,000.00
Highway 1938		3.50	7-1-38	2,000.00
P. W. Library		3.50	7-1-38	2,000.00
P. W. Armory		3.50	7-1-39	1,000.00
P. W. Bridge		3.50	7-1-39	2,000.00
1				23,000.00
TOTAL BONDS MATURING - SO	CHOOL			1,679,000.00
TOTAL BONDS MATURING - GE	ENERAL	PURPOSE		573,000.00
TOTAL ALL BONDS MATURING				2,252,000.00

### GENERAL DEBT SERVICE REQUIREMENTS EUTURE YEARS AS AT JULY 1, 1971

FISCAL	BALANCE AT		ANNUAL	TOTAL
YEAR!	BEGINNING	ANNUAL	INTEREST.	ANNUAL
BEGINNING	OF FISCAL YEAR	REDEMPTION	REQUIREMENTS	REQUIREMENTS
7-1-71	25;970 <b>;</b> 000	2,252,000	859 721 501	3,111,721.50
				721.30
7-1-72	23,718,000	2;2,287;000 ·	787.742.00	3,074,742.00
7-1-73	21,431,000			0.050.650.50
/-1-/3	21,431,000	2,144,000'.	715,657.50	2,859,657.50
7-1-74	19,287,000	1,937,000	• 650,215.50	2,587,215:50
			The state of the state of the state of the state of the state of the state of the state of the state of the state of the state of the state of the state of the state of the state of the state of the state of the state of the state of the state of the state of the state of the state of the state of the state of the state of the state of the state of the state of the state of the state of the state of the state of the state of the state of the state of the state of the state of the state of the state of the state of the state of the state of the state of the state of the state of the state of the state of the state of the state of the state of the state of the state of the state of the state of the state of the state of the state of the state of the state of the state of the state of the state of the state of the state of the state of the state of the state of the state of the state of the state of the state of the state of the state of the state of the state of the state of the state of the state of the state of the state of the state of the state of the state of the state of the state of the state of the state of the state of the state of the state of the state of the state of the state of the state of the state of the state of the state of the state of the state of the state of the state of the state of the state of the state of the state of the state of the state of the state of the state of the state of the state of the state of the state of the state of the state of the state of the state of the state of the state of the state of the state of the state of the state of the state of the state of the state of the state of the state of the state of the state of the state of the state of the state of the state of the state of the state of the state of the state of the state of the state of the state of the state of the state of the state of the state of the state of the state of the state of the state of the state of the state of the state of the state of the state of the state of the state of the state of the s	
7-1-75	17,350,000	1,979,000	585, 839,00	2,564,839.00
7-1-76	15,371,000	1,957,000	520,220.00	2,477,220.00
7-1-77	13,414,000	1,993,000	454,700.00	2,447,700.00
7-1-78	11,421,000	1,811,000	387,625:00	.2,198,625.00
/-1-/0	11, 121,000	1,011,000	307,029.00	.2,150,023.00
7-1-79	9,610,000	1,830,000	325,390.00	-2,155,390.00
7 1 00	7 700 000	1 005 000	261 075 00	3 136 075 00
7-1-80	7,780,000	.1,865,000	261,975.00	2,126,975.00
7-1-81	5,915,000	1,895,000	197,422.50	2,092,422.50
<b>5.1.00</b>				
7-1-82	4,020,000	1,370,000	137,835.00	1,507,835.00
7-1-83	2,650,000	950,000	90,625.00	1,040,625.00
7-1-84	1,700,000	600,000	57,325.00	657,325.00
7-1-85	1,100,000	350,000	35,825.00	385,825.00
7-1-86	750,000	350,000	22,450.00	372,450.00
7-1-87	400,000	100,000	13,100.00	113,100.00
ę	,		20,20000	223,200100
7-1-88	300,000	100,000	7,900.00	107,900.00
7-1-89	200,000	100,000	2,700.00	102,700.00
7 1 05	200,000	100,000	2,700.00	102,700.00
7-1-90	100,000	100,000	50.00	100,050.00
		25 070 000	6 114 210 00	33 204 319 22
		<u>25,970,000</u>	6,114,318.00	32,084,318.00

#### EXHIBIT "B" GENERAL BONDS PAYABLE JUNE 30, 1971

	INITIAL 'ISSUE	ISSUE DATE	REMAINING PRINCIPAL . DUE
Public Works General Hospital, 4.00% due 7-1-72-76	300,000	7-1-37	48,000
Elementary & High School Improvement, 4.00% due 7-1-72 - 77	200,000	7-1-37	36,000
Public Works School, 1st Series, 3.40% due 1-1-72-76	 590 <b>,</b> 000	1-1-36.	79,000
Public Works School, 2nd Series, 3.60% due 1-1-72-78	188,000	1-1-38	35,000
Public Works School, 3rd Series, 3.50% due 7-1-72-78	50,000	7-1-38	14,000
Public Works School, 4th Series, 3.75% due 1-1-72-79	160,000	1-1-39	40,000
Highway, 3.50% due 7-1-72-78	75,000	7-1-38	14,000
Public Works Library, 3.50% due 7-1-72-78	82,000	7-1-38	20,000
General Hospital, 3.75% due 1-1-72-79	85,000	1-1-39	24,000
Public Works Armory, 3.50% due 7-1-72-79	30,000	7-1-39	8,000
Public Works Bridge, 3.50% due 7-1-72-79	. 50,000	7-1-39	16,000
Bridge, 3.00% due 2-1-72-73	800,000	2-1-53	200,000
Highway No. 1, 3.00% due 2-1-72-73	600,000	2-1-53	150,000
Highway, No. 2, 2.50% due 12-1-71-73	500,000	12-1-53	120,000
School, 2.50% due 12-1-71-73	2,231,000	12-1-53	451,000
Hospital, 2.50% due 12-1-71-73	750,000	12-1-53	150,000
Hospital Improvement, 2.75% due 9-1-71-75	200,000	9-1-55	50,000
Highway, 2.75% due 9-1-71-75	400,000	9-1-55	100,000
Balance Forward	7,291,000	•	1,555,000

.

4	EXHIBIT "B"			
	GENERAL BONDS PAYA  JUNE 30, 1971			REMAINING
The state of the state of the state of the state of the state of the state of the state of the state of the state of the state of the state of the state of the state of the state of the state of the state of the state of the state of the state of the state of the state of the state of the state of the state of the state of the state of the state of the state of the state of the state of the state of the state of the state of the state of the state of the state of the state of the state of the state of the state of the state of the state of the state of the state of the state of the state of the state of the state of the state of the state of the state of the state of the state of the state of the state of the state of the state of the state of the state of the state of the state of the state of the state of the state of the state of the state of the state of the state of the state of the state of the state of the state of the state of the state of the state of the state of the state of the state of the state of the state of the state of the state of the state of the state of the state of the state of the state of the state of the state of the state of the state of the state of the state of the state of the state of the state of the state of the state of the state of the state of the state of the state of the state of the state of the state of the state of the state of the state of the state of the state of the state of the state of the state of the state of the state of the state of the state of the state of the state of the state of the state of the state of the state of the state of the state of the state of the state of the state of the state of the state of the state of the state of the state of the state of the state of the state of the state of the state of the state of the state of the state of the state of the state of the state of the state of the state of the state of the state of the state of the state of the state of the state of the state of the state of the state of the state of the state of the s		SINITIAL SISSUE	DATE	PRINCIPAL DUE
	Balance Forwarded.	-7;291;000		1,555,000
	School, 2.75% and 3.00% due 6/1/72-78)	7 7 7 7 7 7 7 7		
	General Improvement 3 50% 3 60% and 3.70% due 5/1/72-83	500,000	5-1-59	260,000
	School, 3.50%, \$3.60%, 3.70% due 57.1772-83	3,500,000.	32423	2,100,000
	School, 3.40% and 3.50% due 4/1/72-84			.2,240,000
	General Improvement, 3.50% due 6/1/72-85 School, 3.50% due 6/1/72-85			1,145,000
	School, 3.00%, 3.25%, 3.40% and 3.50%			
	due 8/1/71-81	4,000,000	6-1-61	2,620,000
	General Improvement, 3.00%, 3.25%, 3.40% and 3.50% due 8/1/71-81	1,000,000	6-1-61	550,000
	School, 2nd Series, 3.00%, 3.25%, 3.40% and 3.50% due 3/1/72-82	3,000,000	12-1-61	1,905,000
	School, 2.50%, 2.60%, 2.70%, 2.80%, 2.90% and 3.00% due 3/1/72-83	3,000,000	3-1-63	1,800,000
	Sanitaria, 2.50%, 2.60%, 2.70%, 2.80%, 2.90% and 3.00% due 3/1/72-83	1,000,000	3-1-63	600,000
	School, 3.00%, 3.10% and 3.20% due 3/1/72-84	3,000,000	3-1-64.	1,950,000 🖟
	School, Series 1965, 2.75%, 2.80%, 2.90%, 3.00%, 3.10% due 2/1/72-85	2,000,000	2-1-65	1,400,000
	Sanitaria, 2.75%, 2.80%, 2.90%, 3.00% and 3.10%, due 2/1/72-85	500,000	2-1-65	350,000
	School, 4.20%, 3.10%, 3.20%, 3.25%, 3.30%, and 3.40% due 8/1/71-86	5,000,000	8-1-66	4,000,000
	General Improvement, 6.25%, 5.75%, 5.25%, 4.75%, 5.00%, 5.20%, 0.10% due 12/1/71-90	2,000,000	12-1-70	2,000,000
	TOTAL	44,291,000		<u>25,970,000</u>
	SCHOOL BONDS	34,919,000		21,085,000
	GENERAL PURPOSE BONDS	9,372,000		4,885,000

## EXHIBIT "B" RURAL DEBT SERVICE FUND SUMMARY OF DEBT SERVICE PAYMENTS FISCAL YEAR 1971 1972

		610 & 620	660 & 670 COMMISSION	ī
	630 & 640 INTEREST	BOND REDEMPTION	AND EXCHANGE	TOTAL PAYMENTS
•	<u> </u>			* * * * * * * * * * * * * * * * * * * *
9-1-71	29,272.50	76,000.00	254.45	105,526.95
3-1-72	28,227.50	186,000.00	<u>470.79</u> .	214,698.29
	<u>57,500.00</u> .	262,000.00	725.24	320,225.24
Future Debt	Requirement			236,095.76
Interest - C	apital Outlay	Notes		100,000.00
Principal -	Capital Outlay	y Notes		480,000.00
Trustee's Co	mmission			· <u>14,800.00</u>
TOTAL RURAL	DEBT SERVICE	PAYMENTS	•	1,151,121.00

## RURAL DEBT SERVICE, FUND SCHEDULE OF INTEREST REQUIREMENTS

BOND		O	UTSTANDING	INTERE	ST IN	TEREST
<u>DESCRIPTION</u>	· <u>ISSUE</u>	Ū	ULY 1,3197			YABLE .
School; Rural	.9 <b>≟1</b> <u></u> 55 <b>€</b> -		1767000.00	0 : 18 3 00	•	280.00
School; Rural	9-1-55		402,000.00	2.75	10,0	010.00
School, Rural	3-1-57 ₂		*119,000.00	3:00	3,	570.00
School, Rural	3-1-57	\$ - Din	267,000.00	0 3.25	8,6	677.50
School, Rural	(3-1-57) 9-	1-57	385,000.0	0 3.50	. 13,4	475.00
School, Rural	3-1-58		300,000.00	0 2.75	8,	250.00
School, Rural	3-1-58		85,000.0	3.00	2,	550.00
School, Rural	3-1-58	•	175,000.00	0 3.25	5,6	<u>687.50</u>
TOTAL BONDED INDI	EBTEDNESS	, <u>1</u>	,909,000.00	<u>o</u> .		14.5
TOTAL INTEREST R	EQUIREMENTS				57,	500.00

## EXHIBIT "B" RURAL DEBT SERVICE FUND SCHEDULE OF BONDS MATURING FISCAL YEAR 1971 - 1972

	INTEREST	DATE OF	AMOUNT
	RATE	_ISSUE_	PAYABLE
Bonds Maturing September 1,	1971		
School, Rural	2.75%	9-1-55	<u>76,000.00</u>
			<u>76,000.00</u>
Bonds Maturing March 1, 197	<u>2</u>		
School, Rural	3.00%	3-1-57	58,000.00
School, Rural	3.50	(3-1-57) 9-1-57	58,000.00
School, Rural	2.75	3-1-58	70,000.00
			<u>186,000.00</u>
TOTAL RURAL BONDS MATURING			262,000.00

## RURAL DEEP SERVICE REQUIREMENTS FUTURE YEARS AS AT-JULY 1, 1971

FISCAL	BALANCE			TITOTAL
FISCAL YEAR	BEGINNING OF			ANNUAL
BEGINNING C	FISCAL YEAR		TNIVEREST (* )	REQUIREMENTS
7-1-71	1,909,000	262,000	\$\$ <b>7</b> ;500 <b>:</b> 00	
7-1-72	1,647,000			323,687.50
7-1-73	1;373,000		A STATE OF THE STATE OF THE STATE OF THE STATE OF THE STATE OF THE STATE OF THE STATE OF THE STATE OF THE STATE OF THE STATE OF THE STATE OF THE STATE OF THE STATE OF THE STATE OF THE STATE OF THE STATE OF THE STATE OF THE STATE OF THE STATE OF THE STATE OF THE STATE OF THE STATE OF THE STATE OF THE STATE OF THE STATE OF THE STATE OF THE STATE OF THE STATE OF THE STATE OF THE STATE OF THE STATE OF THE STATE OF THE STATE OF THE STATE OF THE STATE OF THE STATE OF THE STATE OF THE STATE OF THE STATE OF THE STATE OF THE STATE OF THE STATE OF THE STATE OF THE STATE OF THE STATE OF THE STATE OF THE STATE OF THE STATE OF THE STATE OF THE STATE OF THE STATE OF THE STATE OF THE STATE OF THE STATE OF THE STATE OF THE STATE OF THE STATE OF THE STATE OF THE STATE OF THE STATE OF THE STATE OF THE STATE OF THE STATE OF THE STATE OF THE STATE OF THE STATE OF THE STATE OF THE STATE OF THE STATE OF THE STATE OF THE STATE OF THE STATE OF THE STATE OF THE STATE OF THE STATE OF THE STATE OF THE STATE OF THE STATE OF THE STATE OF THE STATE OF THE STATE OF THE STATE OF THE STATE OF THE STATE OF THE STATE OF THE STATE OF THE STATE OF THE STATE OF THE STATE OF THE STATE OF THE STATE OF THE STATE OF THE STATE OF THE STATE OF THE STATE OF THE STATE OF THE STATE OF THE STATE OF THE STATE OF THE STATE OF THE STATE OF THE STATE OF THE STATE OF THE STATE OF THE STATE OF THE STATE OF THE STATE OF THE STATE OF THE STATE OF THE STATE OF THE STATE OF THE STATE OF THE STATE OF THE STATE OF THE STATE OF THE STATE OF THE STATE OF THE STATE OF THE STATE OF THE STATE OF THE STATE OF THE STATE OF THE STATE OF THE STATE OF THE STATE OF THE STATE OF THE STATE OF THE STATE OF THE STATE OF THE STATE OF THE STATE OF THE STATE OF THE STATE OF THE STATE OF THE STATE OF THE STATE OF THE STATE OF THE STATE OF THE STATE OF THE STATE OF THE STATE OF THE STATE OF THE STATE OF THE STATE OF THE STATE OF THE STATE OF THE STATE OF THE STATE OF THE STATE OF THE STATE OF THE STATE OF THE STATE OF THE STATE OF THE STATE OF THE STATE OF THE STATE OF THE STATE OF THE STA	322,522.50
7-1-74	1,092,000			Sandy San San San San San San San San San San
7-1-75	798,000	306,000	23,036.25	
7–1–76	492,000	313,000	14,422.50	327,422.50
7-1-77	179,000	179,000	4,260.00	183,260.00
		<u>1,909,000</u>	<u>224,395.00</u>	2,133,395.00

#### EXHIBIT "B" RURAL BONDS PAYABLE JUNE 30, 1971

ISSUE	INITIAL _ISSUE	DATE OF ISSUE	REMAINING PRINCIPAL DUE
Issued September 1, 1955, 2.75% and 3.00% due 9/1/71-77	1,500,000	9-1-55	578,000
Issued March 1, 1957, 3.00% and 3.25% due 3/1/72-77	1,000,000	3-1-57	386,000
Issued September 1, 1957, 3.50% due 3/1/72-77	1,000,000	9-1-57	385,000
Issued March 1, 1958, 2.75%, 3.00% and 3.25% due 3/1/72-78	1,300,000	3-1-58	<u>560,000</u>
TOTAL	4,800,000		1,909,000

	IBITA BUANAN PRIATIONS
COUNTY	GENERAL FUND.
	APPROPRIATIONS
OUARTERLY COUNTY COURT  1. Personal Services ()	840
1. Personal Services	040
1. Personal Services	15,000
2. Contractual Services	1,946
5. Fixed Charges	<u>54</u>
	17,000
OFFICE OF THE COUNTY JUDGE	
1. Personal Services	27,585
2. Contractual Services	2,000
3. Supplies & Repair Parts	200
5. Fixed Charges	
	30,000
OFFICE OF THE COUNTY MANAGER	
1. Personal Services	25,420
2. Contractual Services	3,900
3. Supplies & Repair Parts	500
5. Fixed Charges	, 80
9. Capital Outlay	100
	30,000
BEER REGULATIONS AND INSPECTION	
1. Personal Services	6,240
2. Contractual Services	2,100
	<u>8,340</u>
	(42)

EXHIBIT "B"
APPROPRIATIONS
COUNTY GENERAL FUND
1 - COUNTY GENERAL GOVERNMENT

COUNTY AUDITOR	APPROPRIATIONS,
1. Personal Services	27,450
2. Contractual Services	800
3. Supplies and Repair Parts	400
5. Fixed Charges	1,450
9. Capital Outlay	400
	30,500
POST AUDIT - COUNTY	
2. Contractual Services	35,000
POST AUDIT - BARONESS ERLANGER HOSPITAL	
2. Contractual Services	12,000
POST AUDIT - WILLIAM L. BORK MEMORIAL HOSPITAL	
2. Contractual Services	<u>3,750</u>
COUNTY ATTORNEY	
1. Personal Services	41,600
2. Contractual Services	300
3. Supplies and Repair Parts	100
	42,000
CITY-COUNTY PLANNING COMMISSION	
7. Grants, Contributions and Donations	100,000

### EXHIBIT TEP X APPROPRIATIONS COUNTY GENERAL FUND

	SECTION 1 COUNTY GENERAL GOVERNMENT	
		APPROPRIATIONS
EUILDING	COMMISSION AND ZONING	ARCUL Excess
	Personal Services	51:500
2.	Contractual Services	##6 3,000
3.	Supplies and Repair Parts *** *** ****************************	1,000
5.	Fixed Charges	500
9.	Capital Outlay	9,000
CIVIL DE	FENSE	65,000
		Tages .
1.	Personal Services	29,760
2.	Contractual Services	5,900
3.	Supplies and Repair Parts	2,500
4.	Materials	110
5.	Fixed Charges	· <b>7</b> 5
7.	Grants, and Donations to other Institutions	1,155
9.	Capital Outlay	1,500
		41,000
<u>MAINTENA</u>	NCE /	
1.	Personal Services	361,350
2.	Contractual Services	.80,000
3.	Supplies and Repair Parts	25,000
4.	Materials	70,000
5.	Fixed Charges	3,650
9.	Capital Outlay	10,000
		550,000
	(44)	

# EXHIBIT "B" APPROPRIATIONS COUNTY GENERAL FUND SECTION 1 - COUNTY GENERAL GOVERNMENT

		APPROPRIATIONS
ELECTION	COMMISSION	
1.	Personal Services	41,607
2.	Contractual Services	6,964
3.	Supplies and Repair Parts	. 615
5.	Fixed Charges	720
9.	Capital Outlay	790
		50,696
PRESIDEN	TIAL PRIMARY - STATE	
1.	Personal Services	24,235
DEMOCRAT	IC PRIMARY - STATE	
1.	Personal Services	1,000
REPUBLIC	AN PRIMARY - STATE	
1.	Personal Services	1,000
AMERICAN	PRIMARY - STATE	
1.	Personal Services	<u>350</u>
TOTAL EL	ECTIONS	- 77,281
TOTAL CO	UNTY GENERAL GOVERNMENT	1,042,711

N EXHIBITE PEP	
APPROPRIATIONS	
COUNTY CENERAL FUND	
SECTION 2 = FINANCE	
	A PRIO PRIATIONS
	A CONTRACTOR OF THE PARTY OF THE PARTY OF THE PARTY OF THE PARTY OF THE PARTY OF THE PARTY OF THE PARTY OF THE PARTY OF THE PARTY OF THE PARTY OF THE PARTY OF THE PARTY OF THE PARTY OF THE PARTY OF THE PARTY OF THE PARTY OF THE PARTY OF THE PARTY OF THE PARTY OF THE PARTY OF THE PARTY OF THE PARTY OF THE PARTY OF THE PARTY OF THE PARTY OF THE PARTY OF THE PARTY OF THE PARTY OF THE PARTY OF THE PARTY OF THE PARTY OF THE PARTY OF THE PARTY OF THE PARTY OF THE PARTY OF THE PARTY OF THE PARTY OF THE PARTY OF THE PARTY OF THE PARTY OF THE PARTY OF THE PARTY OF THE PARTY OF THE PARTY OF THE PARTY OF THE PARTY OF THE PARTY OF THE PARTY OF THE PARTY OF THE PARTY OF THE PARTY OF THE PARTY OF THE PARTY OF THE PARTY OF THE PARTY OF THE PARTY OF THE PARTY OF THE PARTY OF THE PARTY OF THE PARTY OF THE PARTY OF THE PARTY OF THE PARTY OF THE PARTY OF THE PARTY OF THE PARTY OF THE PARTY OF THE PARTY OF THE PARTY OF THE PARTY OF THE PARTY OF THE PARTY OF THE PARTY OF THE PARTY OF THE PARTY OF THE PARTY OF THE PARTY OF THE PARTY OF THE PARTY OF THE PARTY OF THE PARTY OF THE PARTY OF THE PARTY OF THE PARTY OF THE PARTY OF THE PARTY OF THE PARTY OF THE PARTY OF THE PARTY OF THE PARTY OF THE PARTY OF THE PARTY OF THE PARTY OF THE PARTY OF THE PARTY OF THE PARTY OF THE PARTY OF THE PARTY OF THE PARTY OF THE PARTY OF THE PARTY OF THE PARTY OF THE PARTY OF THE PARTY OF THE PARTY OF THE PARTY OF THE PARTY OF THE PARTY OF THE PARTY OF THE PARTY OF THE PARTY OF THE PARTY OF THE PARTY OF THE PARTY OF THE PARTY OF THE PARTY OF THE PARTY OF THE PARTY OF THE PARTY OF THE PARTY OF THE PARTY OF THE PARTY OF THE PARTY OF THE PARTY OF THE PARTY OF THE PARTY OF THE PARTY OF THE PARTY OF THE PARTY OF THE PARTY OF THE PARTY OF THE PARTY OF THE PARTY OF THE PARTY OF THE PARTY OF THE PARTY OF THE PARTY OF THE PARTY OF THE PARTY OF THE PARTY OF THE PARTY OF THE PARTY OF THE PARTY OF THE PARTY OF THE PARTY OF THE PARTY OF THE PARTY OF THE PARTY OF THE PARTY OF THE PARTY OF THE PARTY OF THE PARTY OF THE PARTY OF THE PARTY OF THE PARTY OF THE PARTY OF TH
ACCOUNTS AND BUDGETS	
	553-59353,020
1. Personal Services	
2. Contractual Services	9,275
3. Supplies and Repair Parts	800
	905
9. Capital Outlay	905
	64,000
PURCHAS ING DEPARTMENT	
	19,000
1. Personal Services	
2. Contractual Services	1,700
2. Contractual Balvasa	Section 1
3. Supplies and Repair Parts	300
	21,000
	21,000
BOARD OF EQUALIZATION.	
DOMES OF LINES OF LANDING STATES	
1. Personal Services	<u>2,000</u>
	and the second second
	· · · · · · · · · · · · · · · · · · ·
	· · · · · · · · · · · · · · · · · · ·
	ol.
(46)	

EXHIBIT "B"
APPROPRIATIONS
COUNTY GENERAL FUND
SECTION 2 - FINANCE

· · · · · · · · · · · · · · · · · · ·			<u>APPROPRIATIONS</u>
ASSESSOR	OF PROPERTY		
1.	Personal Services		223,850
2.	Contractual Services	· ·	13,750
3.	Supplies and Repair Parts		4,650
5.	Fixed Charges		2,750
9.	Capital Outlay		5,000
			250,000
COUNTY T	RUSTEE		
2.	Contractual Services		14,900
3.	Supplies and Repair Parts		750
9.	Capital Outlay		1,150
			16,800
COUNTY C	OURT ČLERK		
1.	Personal Services		2,000
2.	Contractual Services		16,000
3.	Supplies and Repair Parts		1,500
5.	Fixed Charges		2,500
9.	Capital Outlay		4,000
			26,000
TOTAL FI	NANCE		<u>379,800</u>

CRIMINAL COURT

1.

1.

2.

3.

Fixed Charges

Capital Outlay

#### COURTS OF GENERAL SESSIONS 1. Personal Services 43,250 Personal Services 23,600 Contractual Services 2,200 Supplies and Repair Parts 3,200 Fixed Charges 5,000 Capital Outlay <u>77,250</u> CIRCUIT COURT CLERK 25,260 Personal Services 22,000 Contractual Services 900 Supplies and Repair Parts

300

2,000

50,460

# EXHIBIT "B" APPROPRIATIONS COUNTY GENERAL FUND SECTION 3 - ADMINISTRATION OF JUSTICE

			APPROPRIATIONS
CF	IANCERY	COURT	
<u>01.</u>			13,308
	1.	Personal Services	
	2.	Contractual Services	11,290
	3.	Supplies and Repair Parts	1,316
	9.	Capital Outlay	1,086
			27,000
<u>JU</u>	VENILE	COURT	
	1.	Personal Services	312,094
	2.	Contractual Services	29,125
	3.	Supplies and Repair Parts	16,550
	4.	Materials	250
	5.	Fixed Charges	1,381
	9.	Capital Outlay	1,800
			361,200
<u>J</u> U	TRIES		
	1.	Personal Services	169,500
	2.	Contractual Services	500
			170,000
TO	TAL ADI	MINISTRATION OF JUSTICE	<u>794,810</u>

EXHIBIT TEP  APPROPRIATIONS  COUNTY GENERAL FUND  SECTION A PLAW ENFORCEMENT AND CARE OF PR  SHERIFF - EX-OFFICIO*(a)  7 Grants Contributions and Donations  SHERIFF - EX-OFFICIO (b) ALCOHOLIC REHABILITATION OF E	ISONERS APPROPRIATIONS 570,000
7. Grants, Contributions, and Donations	6,864
COUNTY JAIL (a).  1. Personal Services  2. Contractual Services  3. Supplies and Repair Parts	8,000 80,500 40,400
4. Materials	200
5. Fixed Charges	900
9. Capital Outlay	- <u>50,000</u> -
	180,000
COUNTY JAIL (b) ALCOHOLIC REHABILITATION OFFICER	
2. Contractual Services	2,380
9. Capital Outlay	3,000
	<u>5,380</u>
COUNTY CORONER	1
1. Personal Services	18,000
2. Contractual Services	6,000
3. Supplies and Repair Parts	150
5. Fixed Charges	50
	24,200
COUNTY PHYSICIAN	
1. Personal Services	7,800
TOTAL LAW ENFORCEMENT AND CARE OF PRISONERS (50)	794,244

EXHIBIT B APPROPRIATIONS COUNTY GENERAL FUND COTION 5 - NATURAL RESOURCES

	APPROPRIATIONS
AGRICULTURE AND HOME ECONOMICS	
1. Personal Services	27,852
2. Contractual Services	1,148
	29,000
AGRICULTURAL FAIR PRIZES	
7. Grants, Contributions and Donations	2,000
SOIL CONSERVATION	
1. Personal Services	3,700
2. Grants, Contributions and Donations	300
	4,000
COUNTY PARK	
1. Personal Services	46,000
2. Contractual Services	9,000
3. Supplies and Repair Parts	3,000
4. Materials	1,000
5. Fixed Charges	500
9. Capital Outlay	500
	60,000
FOREST FIRE PREVENTION	
7. Grants, Contributions and Donations	4,000
TOTAL NATURAL RESOURCES	<u>99,000</u>

•	
EXHIBIT TBP APPROPRIATIONS	
COUNTY GENERAL FUND SECTION 6 RECORDING AND PRESERVATION	OD DOGUVIDNIGS 1
	APPROPRIATIONS:
COUNTY-REGISTER	
2. Contractual Services	27,500
3.2 Supplies and Repair Parts:	11.500
5. Fixed Charges	1,500
9. Capital Outlay	1,000
	41,500
MICROFILM	
1. Personal Services	9,000
2. Contractual Services	500
3. Supplies and Repair Parts	1,000
5. Fixed Charges	<b>1</b> 50
° 9. Capital Outlay	39,350
	50,000
	91,500
TOTAL RECORDING AND PRESERVATION OF DOCUMENTS	91,500
	\$ .
	<b>`</b>
(52)	

EXHIBIT L'B"

APPROPRIATIONS

COUNTY GENERAL FUND 1...

SECTION 7 - HEALTH AND WELFARE

The state of the state of the state of the state of the state of the state of the state of the state of the state of the state of the state of the state of the state of the state of the state of the state of the state of the state of the state of the state of the state of the state of the state of the state of the state of the state of the state of the state of the state of the state of the state of the state of the state of the state of the state of the state of the state of the state of the state of the state of the state of the state of the state of the state of the state of the state of the state of the state of the state of the state of the state of the state of the state of the state of the state of the state of the state of the state of the state of the state of the state of the state of the state of the state of the state of the state of the state of the state of the state of the state of the state of the state of the state of the state of the state of the state of the state of the state of the state of the state of the state of the state of the state of the state of the state of the state of the state of the state of the state of the state of the state of the state of the state of the state of the state of the state of the state of the state of the state of the state of the state of the state of the state of the state of the state of the state of the state of the state of the state of the state of the state of the state of the state of the state of the state of the state of the state of the state of the state of the state of the state of the state of the state of the state of the state of the state of the state of the state of the state of the state of the state of the state of the state of the state of the state of the state of the state of the state of the state of the state of the state of the state of the state of the state of the state of the state of the state of the state of the state of the state of the state of the state of the state of the state of the state of the state of the state of the	PPROPRIATIONS
FOSTER HOME CARE	
2. Contractual Services	66,000
MENTALLY ILL AND PAUPER BURIALS	
1. Personal Services	27,800
2. Contractual Services	4,265
3. Supplies and Repair Parts	1,781
5. Fixed Charges	354
7. Grants, Contributions and Donations	800
	35,000
GENERAL RELIEF	
1. Personal Services	10,200
2. Contractual Services	1,100
3. Supplies and Repair Parts	200
7. Grants, Contributions and Donations	7,000
	18,500
FEDERAL FOOD STAMP PROGRAM	
2. Contractual Services	1,000
7. Grants, Contributions and Donations	64,066
	65,066
S.T.A.R. HOUSE	
7. Grants, Contributions and Donations	5,000

### EXHIBIT P APPROPRIATIONS COUNTY GENERAL FUND

7. Grants, Contributions and Donations Grants; Contributions and Donations 7. Grants, Contributions and Donations 600 THE BARONESS ERLANGER HOSPITAL 7. Grants, Contributions and Donations ... 64.10.2.2.000,000 THE CHILDREN'S HOME Grants, Contributions and Donations - 500 (60,000 WILLIAM L. BORK MEMORIAL HOSPITAL AND HAMILTON COUNTY NURSING HOME 900,000 Grants, Contributions and Donations STATE OF TENNESSEE-PUBLIC ASSISTANCE GRANTS 417,067 Grants, Contributions and Donations

EXHIBIT. "B"
APPROPRIATIONS
COUNTY GENERAL FUND
SECTION 7 - HEALTH AND WELFARE

#### <u>APPROPRIATIONS</u>

·		
STATE OF TENNESSEE-HO	OSPITAL SERVICE FOR INDIGENT	
	tributions and Donations	30,774
STATE OF TENNESSEE-MI	EDICAID PROGRAM	
7. Grants, Con	tributions and Donations	64,200
STATE OF TENNESSEE-C	RIPPLED CHILDREN'S SERVICE	
7. Grants, Con	tributions and Donations	28,719
HUMANE EDUCATIONAL S	OCIETY	
	twibutions and Donations	27,000

EXHIBIT P 5. Fixed Charges 9.) Capital Outlay TOTAL GENERAL ADMINISTRATION - OFFICE. GENERAL ADMINISTRATION - MAINTENANCE Personal Services / 57,879 28, 127 Contractual Services 2,710 Supplies and Repair Parts Fixed Charges 86 TOTAL GENERAL ADMINISTRATION - MAINTENANCE 88,802 SANITATION AND INSPECTION 81,461 Personal Services 7,195 Contractual Services 1,250 Supplies and Repair Parts 3. 810 Fixed Charges 2,013 9. Capital Outlay TOTAL SANITATION AND INSPECTION 92,729

# EXHIBIT "B" APPROPRIATIONS COUNTY GENERAL FUND SECTION 7 - HEALTH AND WELFARE

CHATTANOOGA-HAMILTON COUNTY HEALTH DEPARTMENT-cont'd.	APPROPRIATIONS
MATERNAL & CHILD CARE	
1. Personal Services	3,605
2. Contractual Services	619
3. Supplies and Repair Parts	61
5. Fixed Charges	109
TOTAL MATERNAL & CHILD CARE	4,394
NURSING DIVISION	
1. Personal Services	186,868
2. Contractual Services	17,374
3. Supplies and Repair Parts	11,476
5. Fixed Charges	1,122
9. Capital Outlay	5,354
TOTAL NURSING DIVISION	222,194
HEALTH EDUCATION	
1. Personal Services	29,986
2. Contractual Services	1,695
3. Supplies and Repair Parts	2,850
5. Fixed Charges	115
9. Capital Outlay	500
TOTAL HEALTH EDUCATION	35,146
STATISTICS	
1. Personal Services	25,187
2. Contractual Services	333
3. Supplies and Repair Parts	10
TOTAL HEALTH STATISTICS	25,530
. (57)	

SECTION 7 CHEALTH AND WELFARE  CHATTANOOGA HAMILTON COUNTY HEALTH DEPARTMENT CONT. APPROPRIATIONS  DENTAL HEALTH	
	51
1. Personal Services 1. 1. Personal Services	
2. Contractual Services 2. 2. 2. 2. 2. 2. 2. 2. 2. 2. 2. 2. 2.	
3. Supplies and Repair Parts 2.192 5. Fixed Charges 121	
9. Capital Outlay	
TOTAL DENTAL HEALTH	
VENERAL DISEASE CONTROL  1. Personal Services  12,014	
2. Contractual Services 1,400	
3. Supplies and Repair 2,570	
9. Capital Outlay 75	
TOTAL VENERAL DISEASE CONTROL 16,059	
LABORATORY	
2. Contractual Services 1,682	
3. Supplies and Repair Parts 210	
TOTAL LABORATORY 1,892	
IMMUNIZATION ASSISTANCE - SPECIAL PROGRAM	
1. Personal Services 29,240	
2. Contractual Services 7,082	
3. Supplies and Repair Parts 700	
5. Fixed Charges 3,600	
TOTAL IMMUNIZATION ASSISTANCE-SPECIAL PROGRAM 40,622	
' (58)	

# EXHIBIT "B" APPROPRIATIONS COUNTY GENERAL FUND SECTION 7 - HEALTH AND WELFARE

CHATTANOOGA-HAMILTON COUNTY HEALTH DEPARTMENT-cont.	A PPROPRIATION
CHATTANOOGA-HAMILTON COUNTY HEALTH DEPARTMENT CONC G.	111 1100 11111 1101
NEIGHBORHOOD SERVICES PROGRAM	
1. Personal Services	135,495
2. Contractual Services	14,940
3. Supplies and Repair Parts	11,000
9. Capital Outlay	<u> 565</u>
TOTAL NEIGHBORHOOD SERVICES PROGRAM	162,000
COUNTY WIDE FAMILY PLANNING	
1. Personal Services	93,880
2. Contractual Services	21,510
3. Supplies and Repair Parts	17,574
9. Capital Outlay	2,220
TOTAL COUNTY WIDE FAMILY PLANNING	135,184
TUBERCULOSIS CONTROL	
1. Personal Services	. 86,009
2. Contractual Services	8,179
3. Supplies and Repair Parts	6,850
5. Fixed Charges	250
9. Capital Outlay	3,650
TOTAL TUBERCULOSIS CONTROL	104,938
TOTAL CHATTANOOGA-HAMILTON COUNTY HEALTH DEPARTMENT	1,094,244
TOTAL HEALTH AND WELFARE	<u>5,073,170</u>

APPROPRIATIONS
COUNTY GENERAL FUND
SECTION 8 - PENSIONS

APPROPRIATIONS

EMPLOYEES RETIREMENT.

Grants - Contributions and Donations

260;000

COUNTY MATCHING FICA

7 Grants Contributions and Donations

210 000

RETIRED TEACHER'S SUPPLEMENT

7. Grants, Contributions and Donations 37,500

TOTAL PENSIONS

507,500

# EXHIBIT "B" APPROPRIATIONS COUNTY GENERAL FUND SECTION 9 - MISCELLANEOUS

	APPROPRIATIONS
COMMISSIONS TO COUNTY TRUSTEE	APPROPRIETA
1. Personal Services	157,000
SCENIC BEAUTIFUL COMMISSION 0	
. 7. Grants, Contributions and Donations	8,000
EMPLOYEES INSURANCE	
7. Grants, Contributions and Donations.	120,000
CAPITAL IMPROVEMENTS	
9. Capital Outlay	100,000
STORE ROOM	
1. Personal Services	7,500
2. Contractual Services	500
	8,000
OIL DEPARTMENT	
1. Personal Services	21,000
VETERANS' SERVICE OFFICER	
1. Personal Services	8,700
2. Contractual Services	1,170
3. Supplies and Repair Parts	<u>15</u>
	9,885
REGIONAL COUNCIL OF GOVERNMENT	
7. Grants, Contributions and Donations	<u>9,139</u>

<u> </u>		
1		
	EXHIBIT (B)	
	APPROPRIATIONS	
	COUNTY GENERAL FUND	
	SECTION 9 MISCELLANEOUS	
Mary Control		
		APPROPRIATIONS
7.	IR POLLUTION CONTROL	
	7. Grants, Contributions and Donations	26,740
10.	Grants Contributions and Donations	Care to the second second
	OUTHEAST TENNESSEE ECONOMIC DEVELOPMENT DISTRICT	THE STATE OF THE STATE OF THE STATE OF THE STATE OF THE STATE OF THE STATE OF THE STATE OF THE STATE OF THE STATE OF THE STATE OF THE STATE OF THE STATE OF THE STATE OF THE STATE OF THE STATE OF THE STATE OF THE STATE OF THE STATE OF THE STATE OF THE STATE OF THE STATE OF THE STATE OF THE STATE OF THE STATE OF THE STATE OF THE STATE OF THE STATE OF THE STATE OF THE STATE OF THE STATE OF THE STATE OF THE STATE OF THE STATE OF THE STATE OF THE STATE OF THE STATE OF THE STATE OF THE STATE OF THE STATE OF THE STATE OF THE STATE OF THE STATE OF THE STATE OF THE STATE OF THE STATE OF THE STATE OF THE STATE OF THE STATE OF THE STATE OF THE STATE OF THE STATE OF THE STATE OF THE STATE OF THE STATE OF THE STATE OF THE STATE OF THE STATE OF THE STATE OF THE STATE OF THE STATE OF THE STATE OF THE STATE OF THE STATE OF THE STATE OF THE STATE OF THE STATE OF THE STATE OF THE STATE OF THE STATE OF THE STATE OF THE STATE OF THE STATE OF THE STATE OF THE STATE OF THE STATE OF THE STATE OF THE STATE OF THE STATE OF THE STATE OF THE STATE OF THE STATE OF THE STATE OF THE STATE OF THE STATE OF THE STATE OF THE STATE OF THE STATE OF THE STATE OF THE STATE OF THE STATE OF THE STATE OF THE STATE OF THE STATE OF THE STATE OF THE STATE OF THE STATE OF THE STATE OF THE STATE OF THE STATE OF THE STATE OF THE STATE OF THE STATE OF THE STATE OF THE STATE OF THE STATE OF THE STATE OF THE STATE OF THE STATE OF THE STATE OF THE STATE OF THE STATE OF THE STATE OF THE STATE OF THE STATE OF THE STATE OF THE STATE OF THE STATE OF THE STATE OF THE STATE OF THE STATE OF THE STATE OF THE STATE OF THE STATE OF THE STATE OF THE STATE OF THE STATE OF THE STATE OF THE STATE OF THE STATE OF THE STATE OF THE STATE OF THE STATE OF THE STATE OF THE STATE OF THE STATE OF THE STATE OF THE STATE OF THE STATE OF THE STATE OF THE STATE OF THE STATE OF THE STATE OF THE STATE OF THE STATE OF THE STATE OF THE STATE OF THE STATE OF THE STATE OF THE STATE OF THE STATE OF THE STATE OF THE STATE OF THE STATE OF THE STATE OF THE STATE OF THE STATE OF THE STATE OF THE S
	7. Grants, Contributions and Donations	2,500
<u> </u>	DULT: COUNTY-WIDE LIBRARY SERVICE	e in a second
	1. Personal Services	39,300
		AN MARKET AND ADDITIONAL SECTION OF THE PARTY OF THE PARTY OF THE PARTY OF THE PARTY OF THE PARTY OF THE PARTY OF THE PARTY OF THE PARTY OF THE PARTY OF THE PARTY OF THE PARTY OF THE PARTY OF THE PARTY OF THE PARTY OF THE PARTY OF THE PARTY OF THE PARTY OF THE PARTY OF THE PARTY OF THE PARTY OF THE PARTY OF THE PARTY OF THE PARTY OF THE PARTY OF THE PARTY OF THE PARTY OF THE PARTY OF THE PARTY OF THE PARTY OF THE PARTY OF THE PARTY OF THE PARTY OF THE PARTY OF THE PARTY OF THE PARTY OF THE PARTY OF THE PARTY OF THE PARTY OF THE PARTY OF THE PARTY OF THE PARTY OF THE PARTY OF THE PARTY OF THE PARTY OF THE PARTY OF THE PARTY OF THE PARTY OF THE PARTY OF THE PARTY OF THE PARTY OF THE PARTY OF THE PARTY OF THE PARTY OF THE PARTY OF THE PARTY OF THE PARTY OF THE PARTY OF THE PARTY OF THE PARTY OF THE PARTY OF THE PARTY OF THE PARTY OF THE PARTY OF THE PARTY OF THE PARTY OF THE PARTY OF THE PARTY OF THE PARTY OF THE PARTY OF THE PARTY OF THE PARTY OF THE PARTY OF THE PARTY OF THE PARTY OF THE PARTY OF THE PARTY OF THE PARTY OF THE PARTY OF THE PARTY OF THE PARTY OF THE PARTY OF THE PARTY OF THE PARTY OF THE PARTY OF THE PARTY OF THE PARTY OF THE PARTY OF THE PARTY OF THE PARTY OF THE PARTY OF THE PARTY OF THE PARTY OF THE PARTY OF THE PARTY OF THE PARTY OF THE PARTY OF THE PARTY OF THE PARTY OF THE PARTY OF THE PARTY OF THE PARTY OF THE PARTY OF THE PARTY OF THE PARTY OF THE PARTY OF THE PARTY OF THE PARTY OF THE PARTY OF THE PARTY OF THE PARTY OF THE PARTY OF THE PARTY OF THE PARTY OF THE PARTY OF THE PARTY OF THE PARTY OF THE PARTY OF THE PARTY OF THE PARTY OF THE PARTY OF THE PARTY OF THE PARTY OF THE PARTY OF THE PARTY OF THE PARTY OF THE PARTY OF THE PARTY OF THE PARTY OF THE PARTY OF THE PARTY OF THE PARTY OF THE PARTY OF THE PARTY OF THE PARTY OF THE PARTY OF THE PARTY OF THE PARTY OF THE PARTY OF THE PARTY OF THE PARTY OF THE PARTY OF THE PARTY OF THE PARTY OF THE PARTY OF THE PARTY OF THE PARTY OF THE PARTY OF THE PARTY OF THE PARTY OF THE PARTY OF THE PARTY OF THE PARTY OF THE PARTY OF THE PARTY OF THE PART
,	2. Contractual Services,	1,000
	3. Supplies and Repair Parts	200
	5. Supplice and Repair lands	
	F Fired Charges	100
	5. Fixed Charges	
	0	<u>2,900</u>
	9. Capital Outlay	2,300
		13 500
		43,500
		*
(	COUNTY WORKHOUSE	i i i i i i i i i i i i i i i i i i i
	7. Grants, Contributions and Donations	<u>100,000</u>
		, <u>ā</u>
'	FEAM EVALUATION CENTER	
-		
	7. Grants, Contributions and Donations	10,000
	/ · Grands / Goner = 3 and = 5 and = 5 and = 5 and = 5 and = 5 and = 5 and = 5 and = 5 and = 5 and = 5 and = 5 and = 5 and = 5 and = 5 and = 5 and = 5 and = 5 and = 5 and = 5 and = 5 and = 5 and = 5 and = 5 and = 5 and = 5 and = 5 and = 5 and = 5 and = 5 and = 5 and = 5 and = 5 and = 5 and = 5 and = 5 and = 5 and = 5 and = 5 and = 5 and = 5 and = 5 and = 5 and = 5 and = 5 and = 5 and = 5 and = 5 and = 5 and = 5 and = 5 and = 5 and = 5 and = 5 and = 5 and = 5 and = 5 and = 5 and = 5 and = 5 and = 5 and = 5 and = 5 and = 5 and = 5 and = 5 and = 5 and = 5 and = 5 and = 5 and = 5 and = 5 and = 5 and = 5 and = 5 and = 5 and = 5 and = 5 and = 5 and = 5 and = 5 and = 5 and = 5 and = 5 and = 5 and = 5 and = 5 and = 5 and = 5 and = 5 and = 5 and = 5 and = 5 and = 5 and = 5 and = 5 and = 5 and = 5 and = 5 and = 5 and = 5 and = 5 and = 5 and = 5 and = 5 and = 5 and = 5 and = 5 and = 5 and = 5 and = 5 and = 5 and = 5 and = 5 and = 5 and = 5 and = 5 and = 5 and = 5 and = 5 and = 5 and = 5 and = 5 and = 5 and = 5 and = 5 and = 5 and = 5 and = 5 and = 5 and = 5 and = 5 and = 5 and = 5 and = 5 and = 5 and = 5 and = 5 and = 5 and = 5 and = 5 and = 5 and = 5 and = 5 and = 5 and = 5 and = 5 and = 5 and = 5 and = 5 and = 5 and = 5 and = 5 and = 5 and = 5 and = 5 and = 5 and = 5 and = 5 and = 5 and = 5 and = 5 and = 5 and = 5 and = 5 and = 5 and = 5 and = 5 and = 5 and = 5 and = 5 and = 5 and = 5 and = 5 and = 5 and = 5 and = 5 and = 5 and = 5 and = 5 and = 5 and = 5 and = 5 and = 5 and = 5 and = 5 and = 5 and = 5 and = 5 and = 5 and = 5 and = 5 and = 5 and = 5 and = 5 and = 5 and = 5 and = 5 and = 5 and = 5 and = 5 and = 5 and = 5 and = 5 and = 5 and = 5 and = 5 and = 5 and = 5 and = 5 and = 5 and = 5 and = 5 and = 5 and = 5 and = 5 and = 5 and = 5 and = 5 and = 5 and = 5 and = 5 and = 5 and = 5 and = 5 and = 5 and = 5 and = 5 and = 5 and = 5 and = 5 and = 5 and = 5 and = 5 and = 5 and = 5 and = 5 and = 5 and = 5 and = 5 and = 5 and = 5 and = 5 and = 5 and = 5 and = 5 and = 5 and = 5 and = 5 and = 5 and = 5 and = 5 and = 5 and = 5	
	SANITATION DEPARTMENT	<i>S</i> .
	DANTIATION DEFARIMENT	
	1 Panganal Carrigas	52,740
	1. Personal Services	52,140
		31

EXHIBIT: "B" APPROPRIATIONS COUNTY, GENERAL, FUND SECTION 9 - MISCELLANEOUS	
	<u>APPROPRIATIONS</u>
FIXED ASSETS	
1. Personal Services	15,420
2. Contráctual Services	750
3. Supplies and Repair Parts	230
	16,400
CHATTANOOGA AREA SAFETY COUNCIL	
. 7. Grants, Contributions and Donations	7,000
CHATTANOOGA PUBLIC LIBRARY	
7. Grants, Contributions and Donations	215,000
INSURANCE	
2. Contractual Services	<u>60,000</u>
TAX ON TIVOLI THEATER	
2. Contractual Services	7,305
CHATTANOOGA CONVENTION AND VISITORS BUREAU	
7. Grants, Contributions and Donations	20,000
GEORGIA-TENNESSEE REGIONAL HEALTH COMMISSION	
7. Grants, Contributions and Donations	<u>5,200</u>
TOTAL MISCELLANEOUS	999,409
TOTAL COUNTY GENERAL FUND APPROPRIATIONS	9,782,144

EXHIBIT OF

	EXHIBIP TEP
	APPROPRIATIONS TSTRICT ROAD FUND
	2000年,1964年,1967年,1967年,1967年,1967年,1967年,1967年,1967年,1967年,1967年,1967年,1967年,1967年,1967年,1967年,1967年,1967年,1
	<u>APPROPRIATIONS</u>
	6-700
1 Personal Services	
2. *Contractual Servic	es 170,000 2
3. Supplies and Repai	riparts
4 Materials.	125,500
	1,000
5. Fixed Charges	
TOTAL DISTRICT ROAD FUND	3 <u>42,849</u>
1	
	`(65)

RESOLUTION-TITLE-ADOPTING BUDGET COVERING THE FISCAL YEAR 1971-72 FOR HAMILTON COUNTY, TENNESSEE.

BUDGET FOR YEAR ENDING JUNE 30, 1972

June 28, 1971

ADOPTING BUDGET COVERING THE FISCAL YEAR 1971-72 AND FIXING THE TAX LEVY FOR THE YEAR 1971 FOR HAMILTON COUNTY, TENNESSEE.

BE IT RESOLVED, by the County Council of Hamilton County, Tennessee, in adjourned session assembled on June 28, 1971, that:

Pursuant to authority vested in Hamilton County Council the following Budget for the Fiscal Year ending June 30, 1972, is adopted by the Council for the Levy of Taxes sufficient to cover the Appropriation and Expenditures shown in said Budget.

In the absence of the exact official Tax Aggregate, which has not been completed, the estimated receipts from the 1971 Property Tax is based on Assessed Valuation of 96% of \$666,012,625.00.

BE IT FURTHER RESOLVED, that the County Council of Hamilton County, in adjourned ed Session assembled, hereby adopts for the Fiscal Year 1971-72 the Budget hereto attached and made a part of this Resolution. Said Resolution and Budget to be spread upon the Minutes of the Council and that there is hereby levied on each \$100.00 of Assessed Valuation of taxable property in Hamilton County for 1971 a tax levy of the following rates:

	Inside City of <u>Chattanooga</u>	Inside Other <u>Municipalities</u>	Outside all <u>Municipalities</u>
1969 Real & Personal Tax Levy			•
General Purpose School Fund	1.65	1.65	1.65
General Debt Service Fund	.61	.61	.61
Rural Debt Service Fund		.24	.24
County General Fund	.75	.75	.75
District Road Fund	.05	.05	.05
Pike Fund			.05
Total County Property T	ax 3.06	3.30	3.35

BE IT FURTHER ENACTED, that ithe taxes provided in Chapter 387 of the Tennessee Public Acts of 1971, and any amendments thereto, known as the "Business Tax Act", are hereby enacted, ordained and levied on the business, business activities, vocations, or occupations doing business or exercising a taxable privilege as provided by said Act, in Hamilton County, Tennessee, at the rates and in the manner prescribed by the said Act. The proceeds of the privilege taxes levied herein shall be apportioned in the following manner, viz: (1) Twenty-two percent (22%) of the total received shall be distributed to the County General Fund; and, (2) the balance of said funds shall be prorated to the various funds (including the General Fund) in the same manner as the property tax.

BE IT FURTHER RESOLVED, That this Resolution take effect from and after its passage, the public welfare requiring it.

Action taken _Approved

/s/ Chester L. Frost
MEMBER OF THE COUNTY COUNCIL

ON MOTION of Judge Frost, seconded by Councilman Mayfield, the foregoing

Resolution was Adopted on a Roll Call vote, with the members of the County Council voting

as follows: Councilman Long, "Aye"; Councilman Mayfield, "Aye"; Councilman Newell, "Nay";

Councilman Wilson, "Aye"; Judge Frost, "Aye". Total "Aye" votes-4. Total "Nay" votes-4.

STATEMENT BY CHESTER L. FROST, COUNTY JUDGE, WITH REFERENCE TO THE 1971-72 TAX RATE FOR HAMILTON COUNTY

The County Judge, the Members of the County Council, the County Manager, and the Director of Accounts and Budgets, have worked for sometime in preparing the Budget for the coming fiscal year. We have met a number of times, and have held open meetings and listened as courteously as we know how to the requests of our citizens representing various organizations. And, with minor exceptions, we must say that all who appeared made out a good case for the funds sought. However, being unable to give all that was requested, we have, to the best of our ability, given the various organizations and functions all that our limited revenue would permit.

This has been a most difficult budget to make, and we sincerely regret to announce the necessity for a tax increase this coming year. The levy must be increased 25¢ per \$100.00 of assessed valuation inside the City of Chattanooga as well as outside of said City limits. Hence, if you are a resident of the City of Chattanooga your tax rate will be \$3.06 for each \$100.00 of assessed valuation, If you are a resident of an incorporated area outside the City of Chattanooga your tax rate will be \$3.30 for each \$100.00 of assessed valuation, and if you are a resident of the unincorporated area of the County your tax rate will be \$3.35.

First: The increased tax rate resulted in part from our decision that it would be necessary this next fiscal year to issue some \$9,000,000.00 in bonds, and this would require an increase of 13¢ in our General Debt Service levy.

- a. The County Judge and Members of the Council determined after much study, that it would be necessary for us to make provisions to issue a minimum of \$6,000,000.00 in School Bonds during this next year. You will recall the Department of Education made a request which called for the issuance of some \$16,000,000.00 in General Obligation Bonds at this time. We realized the Department could use the total amount requested, but we felt this was too much of a burden for our citizens at this time inasmuch as this one issue alone would require a 24¢ tax increase.
- b. It was also determined that we must take affirmative action with reference to the building of a County Jail, and we have made provisions to issue some \$2,000,000.00 in Jail Bonds during this fiscal year. Sometime ago we made application for certain federal planning and construction funds, and we have great hopes we shall receive this assistance in providing this most important facility. Hamilton County cannot ignore this need any longer.
- c. The Council also agreed to the issuance this coming year of \$1,000,000.00 in General Obligation Bonds to match certain funds secured by the Trustees at Erlanger

Hospital, to the end that Children's Hospital may be transferred to the Erlanger site. Second: The other rate increase of 12¢ for each \$100.00 of assessed valuation was in the County General Fund levy. The fund balance and expected revenue this year would not permit us to continue to operate in this area of service without a tax increase. Inflation is a part of governmental experience just as it is in the individual and family life.

Of course, the original requests as presented to the Council would have required a substantial increase. However, after the public hearings and much deliberation, your County Council, felt that it was important at this time to try to hold the tax rate as low as possible, and this we have done. We believe the Budget as adopted makes provisions for improvements in many areas of service. However, it does not provide all that should be done in particular programs, nor does it emphasize one program to the detriment of others. It is our sincere thinking the Budget does provide proper foundation for continued good government, and does so without endangering the financial soundness of our County.

ON MOTION of Councilman Mayfield, seconded by Judge Frost, the Meeting was adjourned.

CHAIRMAN

STATE OF TENNESSEE )
COUNTY OF HAMILTON )

WEDNESDAY, JULY 7, 1971

BE IT REMEMBERED, That on this the 7th day of July, 1971, a Regular Meeting of the County Council was begun and held at the Courthouse, in the City of Chattanooga, when the following proceedings were had, to-wit:-

Present and presiding, the Honorable Chester L. Frost, Chairman.

The County Court Clerk called the Roll of the Council, and the following, constituting a Quorum, answered to their names: Councilman Long, Councilman Mayfield, Councilman Newell, Councilman Wilson and Judge Frost. Total present-5. Absent-0.

The Invocation was given by Reverend Charles Waters, Pastor of the East Lake Church of the Nazarene, who was County Chaplain for the day.

ON MOTION of Councilman Mayfield, seconded by Councilman Wilson, to dispense with the reading of the Minutes of the previous meeting, treat same as read, approved, made a matter of record and filed. The foregoing Motion was unanimously Adopted by Acclamation. Total present-5. Absent-0.

RESOLUTION-TITLE-REZONING FROM RURAL RESIDENTIAL TO LOCAL BUSINESS DISTRICT A TRACT OF LAND LOCATED IN THE 7700 BLOCK OF HIXSON PIKE, BEING ON THE EAST SIDE OF HIXSON PIKE ACROSS THE STREET FROM YARDUMAIN HARDWARE STORE. THIS TRACT BEGINS AT A POINT SOME 2000' NE OF THE NORTH LINE OF GOLD POINT CIRCLE ROAD, FRONTS 100' ON THE EAST LINE OF HIXSON PIKE AND EXTENDS SE BETWEEN PARRALLEL LINES FOR 200', BEING THE SOUTH 100' OF THE NEAL VANN TRACT.

BE IT RESOLVED, BY THE COUNTY COUNCIL OF HAMILTON COUNTY, TENNESSEE, IN SESSION ASSEMBLED:-

WHEREAS, Mr. Neal Vann petitioned The Chattanooga-Hamilton County Regional Planning Commission to rezone a tract of land located in the 7700 Block of Hixson Pike, and said Planning Commission after hearing recommended that said petition be denied; and

WHEREAS, Mr. Vann requested that the County Council consider said petition and notice has been published in a newspaper in general circulation in Hamilton County that the County Council would hold a public hearing on June 16, 1971, concerning the passage of this Resolution, as required by law, and such hearing having been held.

NOW, THEREFORE, BE IT RESOLVED, BY THE COUNTY COUNCIL OF HAMILTON COUNTY,
TENNESSEE, IN SESSION ASSEMBLED: That the Zoning Resolution of Hamilton County be amended to rezone from Rural Residential to Local Business District a tract of land located in
the 7700 Block of Hixson Pike, being on the East side of Hixson Pike across the street
from Yardumain Hardware Store. This tract begins at a point some 2000' NE of the North
line of Gold Point Circle Road, fronts 100' on the East line of Hixson Pike and extends
SE between parallel lines for 200', being the South 100' of the Neal Vann tract.

BE IT FURTHER RESOLVED, that this Resolution take effect from and after its passage, the public welfare requiring it.

/s/ Jack D. Mayfield
MEMBER OF THE COUNTY COUNCIL

ON MOTION of Councilman Mayfield, seconded by Councilman Newell, the foregoing Resolution was unanimously Adopted by Acclamation. Total present-5. Absent-0.

RESOLUTION-TITLE-REZONING FROM RURAL RESIDENTIAL AND AGRICULTURAL DISTRICT TO LOCAL BUSINESS DISTRICT A TRACT OF LAND LOCATED BETWEEN DAISY-DALLAS RD. AND N. PRAIRIE CIR. ON N. SIDE OF HIXSON PIKE. THIS TRACT BEGINS AT A POINT 200' NW OF THE N. LINE OF HIXSON PIKE AND 340' NE OF THE CENTERLINE OF DAISY-DALLAS RD., AND EXTENDS NORTHWESTWARDLY 100', THENCE NORTHEASTWARDLY SOME 550' TO THE S. LINE OF PROPOSED CHARLIE BROWN ACRES S/D, THENCE SOUTHWESTWARDLY ALONG SAID LINE FOR SOME 470' TO THE LIMITS OF THE EXISTING LOCAL BUS. ZONING, THENCE SOUTHWESTWARDLY ALONG THE EXISTING LOCAL BUS. LINE FOR SOME 700'.

BE IT RESOLVED, BY THE COUNTY COUNCIL OF HAMILTON COUNTY, TENNESSEE, IN SESSION ASSEMBLED:-

WHEREAS, Jim J. and Susie H. Eakin petitioned The Chattanooga-Hamilton County Regional Planning Commission to rezone a tract of land located between Daisy-Dallas Road and N. Prairie Circle and said Planning Commission after hearing recommended that said petition be denied; and

WHEREAS, Jim J. and Susie H. Eakin requested that the County Council consider said petition and notice has been published in a newspaper in general circulation in Hamilton County that the County Council would hold a public hearing on July 7, 1971, concerning the passage of this Resolution, as required by law, and such hearing having been held.

NOW, THEREFORE, BE IT RESOLVED, BY THE COUNTY COUNCIL OF HAMILTON COUNTY,
TENNESSEE, IN SESSION ASSEMBLED: That the Zoning Resolution of Hamilton County be amended to rezone from Rural Residential and agricultural district to Local Business District a tract of land located between Daisy-Dallas Road and North Prairie Circle on North side of Hixson Pike. This tract begins at a point 200' NW of the North line of Hixson Pike and 340' NE of the centerline of Daisy-Dallas Road, and extends Northwestwardly 100', thence Northeastwardly some 550' to the South line of proposed Charlie Brown Acres S/D, thence Southwestwardly along said line for some 470' to the limits of the existing Local Business zoning, thence Southwestwardly along the existing Local Business line for some 700'. Said rezoning is conditioned upon the Petitioner granting to the governing body of the necessary right-of-way needed in the widening of Daisy-Dallas Road.

BE IT FURTHER RESOLVED, that this Resolution take effect from and after its passage, the public welfare requiring it.

/s/ Luke Wilson
MEMBER OF THE COUNTY COUNCIL

ON MOTION of Councilman Wilson, seconded by Councilman Mayfield, the foregoing Resolution was unanimously Adopted by Acclamation. Total present-5. Absent-0.

RESOLUTION-TITLE-REZONING FROM RURAL RESIDENTIAL DISTRICT TO LOCAL BUSINESS DISTRICT A TRACT OF LAND LOCATED IN THE 6800 BLOCK OF SHALLOWFORD ROAD, BEING THE NORTHEAST INTERSECTION OF SHALLOWFORD ROAD AND HICKORY VALLEY ROAD. THIS TRACT FRONTS 150' ON THE NORTH LINE OF SHALLOWFORD ROAD, FRONTS 150' ON THE EAST LINE OF HICKORY VALLEY ROAD, AND EXTENDS SOUTHEASTWARDLY 150', THENCE SOUTHWESTWARDLY 150' TO SHALLOWFORD ROAD.

BE IT RESOLVED, BY THE COUNTY COUNCIL OF HAMILTON COUNTY, TENNESSEE, IN SESSION ASSEMBLED:-

WHEREAS, Title Guaranty and Trust Company, petitioned The Chattanooga-Hamilton County Regional Planning Commission to rezone a tract of land located in the 16800 Block of Shallowford Road, and said Planning Commission after hearing recommended that said petition be denied; and

WHEREAS, Title Guaranty and Trust Company requested that the County Council consider said petition and notice has been published in a newspaper in general circulation in Hamilton County that the County Council would hold a public hearing on July 7, 1971, concerning the passage of this Resolution, as required by law, and such hearing having been held.

NOW, THEREFORE, BE IT RESOLVED, BY THE COUNTY COUNCIL OF HAMILTON COUNTY,
TENNESSEE, IN SESSION ASSEMBLED: That the Zoning Resolution of Hamilton County be amended to rezone from Rural Residential District to Local Business District a tract of land located in the 6800 Block of Shallowford Road, being the Northeast intersection of Shallowford Road and Hickory Valley Road. This tract fronts 150' on the North line of Shallowford Road, fronts 150' on the East line of Hickory Valley Road, and extends Southeastwardly 150', thence Southwestwardly 150' to Shallowford Road.

BE IT FURTHER RESOLVED, that this Resolution take effect from and after its passage, the public welfare requiring it.

/s/ Frank Newell
MEMBER OF THE COUNTY COUNCIL

ON MOTION of Councilman Newell, seconded by Councilman Mayfield, the foregoing Resolution was unanimously Adopted by Acclamation. Total present-5. Absent-0.

RESOLUTION-TITLE-REZONING FROM AGRICULTURAL DISTRICT TO URBAN RESIDENTIAL DISTRICT A TRACT OF LAND LOCATED IN THE 4600 AND 4700 BLOCKS OF DONLYN LANE. LOTS 46, 47, 56, 58, 59, 60, 61, 62, 63, 64 AND 65, WEST DUPONT VILLAGE ADDITION AS SHOWN BY PLAT RECORDED IN PLAT BOOK 22, PAGE 60, REGISTER'S OFFICE OF HAMILTON COUNTY, TENNESSEE. LOTS 48, 49, 50, 51, 52, 53 AND 54, WEST DUPONT VILLAGE ADDITION AS SHOWN BY PLAT RECORDED IN PLAT BOOK 22, PAGE 60, REGISTER'S OFFICE OF HAMILTON COUNTY, TENNESSEE. ALSO AN UNDEVELOPED AREA BEGINNING AT THE NE CORNER OF LOT 46 AND EXTENDING NORTH 500' TO NE CORNER OF LOT 42, THENCE SW 340' TO THE EAST LINE OF A PROPOSED ROAD, THENCE SOUTH ALONG SAID ROAD FOR 280' TO NORTH LINE OF LOT 46.

BE IT RESOLVED, BY THE COUNTY COUNCIL OF HAMILTON COUNTY, TENNESSEE, IN SESSION ASSEMBLED:

WHEREAS, Messrs. Charles E. and Milton V. Tindell petitioned The Chattanooga-Hamilton County Regional Planning Commission to rezone a tract of land located in the

#### JULY TERM 1971

4600 and 4700 Blocks of Donlyn Lane; and said Planning Commission after hearing recommneded that said petition be approved; and

WHEREAS, Messrs. Tindell requested that the County Council consider said petition and notice has been published in a newspaper in general circulation in Hamilton County that the County Council would hold a public hearing on July 7, 1971, concerning the passage of this Resolution, as required by law, and such hearing having been held.

NOW, THEREFORE, BE IT RESOLVED, BY THE COUNTY COUNCIL OF HAMILTON COUNTY,

TENNESSEE, IN SESSION ASSEMBLED: That the Zoning Resolution of Hamilton County be amended to rezone from Agricultural District to Urban Residential District a tract of land located in the 4600 and 4700 Blocks of Donlyn Lane. Lots 46, 47, 56, 58, 59, 60, 61, 62, 63, 64 and 65, West Dupont Village Addition as shown by plat recorded in Plat Book 22, Page 60, Register's Office of Hamilton County, Tennessee. Lots 48, 49, 50, 51, 52, 53 and 54, West Dupont Village Addition as shown by plat recorded in Plat Book 22, Page 60, Register's Office of Hamilton County, Tennessee. Also an undeveloped area beginning at the NE corner of Lot 46 and extending North 500' to NE corner of Lot 42, thence SW 340' to the East line of a proposed road, thence South along said road for 280' to North line of Lot 46.

BE IT FURTHER RESOLVED, that this Resolution take effect from and after its passage, the public welfare requiring it.

/s/ Jack D. Mayfield@
MEMBER OF THE COUNTY COUNCIL

ON MOTION of Councilman Mayfield, seconded by Councilman Wilson, the foregoing Resolution was unanimously Adopted by Acclamation. Total present-5. Absent-0.

RESOLUTION-TITLE-REZONING FROM AGRICULTURAL DISTRICT TO WHOLESALE AND LIGHT INDUSTRIAL. DISTRICT A TRACT OF LAND LOCATED ON THE NORTH SIDE OF EAST CRABTREE ROAD, ACROSS THE STREET FROM DALLAS BAY AIRPORT. THIS TRACT BEGINS AT A POINT SOME 928' EAST OF THE EAST LINE OF HALE ROAD, FRONTS 90' ON THE NORTH LINE OF EAST CRABTREE ROAD AND EXTENDS NE 546', THENCE NW 405', THENCE SOUTH 424' TO EAST CRABTREE ROAD, THE POINT OF BEGINNING.

BE IT RESOLVED, BY THE COUNTY COUNCIL OF HAMILTON COUNTY, TENNESSEE, IN SESSION ASSEMBLED: -

WHEREAS, AGPRO, Inc., by D. Joe Gribble, petitioned The Chattanooga-Hamilton County Regional Planning Commission to rezone a tract of land located on the North side of East Crabtree Road, and said Planning Commission after hearing recommended that said petition be approved; and

WHEREAS, AGPRO, Inc., by D. Joe Gribble requested that the County Council consider said petition and notice has been published in a newspaper in general circulation in Hamilton County that the County Council would hold a public hearing on July 7, 1971, concerning the passage of this Resolution, as required by law, and such hearing having been held.

NOW, THEREFORE, BE IT RESOLVED, BY THE COUNTY COUNCIL OF HAMILTON COUNTY,

TENNESSEE, IN SESSION ASSEMBLED: That the Zoning Resolution of Hamilton County be amended to rezone from Agricultural District to Wholesale and Light Industrial District a tract of land located on the North side of East Crabtree Road, across the street from Dallas Bay Airport. This tract begins at a point some 928' East of the East line of Hale Road, fronts 90' on the North line of East Crabtree Road and extends NE 546', thence NW 405', thence South 424' to East Crabtree Road, the point of beginning.

BE IT FURTHER RESOLVED, that this Resolution take effect from and after its passage, the public welfare requiring it.

/s/ Bob Long
MEMBER OF THE COUNTY COUNCIL

ON MOTION of Councilman Long, seconded by Councilman Mayfield, the foregoing Resolution was unanimously Adopted by Acclamation. Total present-5. Absent-0.

RESOLUTION-TITLE-REZONING FROM AGRICULTURAL AND RURAL RESIDENTIAL DISTRICTS TO TOURIST COURT AND MOTEL DISTRICT A TRACT OF LAND LOCATED AT THE INTERSECTION OF I-75 AND HUNTER ROAD, BEING ON THE WEST SIDE OF WOLFTEVER CREEK. THIS TRACT BEGINS AT THE POINT WHERE THE CENTERLINE OF WOLFTEVER CREEK INTERSECTS WITH THE NORTHERN ROW LINE OF I-75, FRONT'S 1130.3' ON NORTHERN ROW LINE OF I-75, AND EXTENDS NW 100' ALONG EGRESS PT. OF HUNTER ROAD, THENCE SW SOME 25' TO HUNTER ROAD, FRONTS 1262' ON THE WEST LINE OF HUNTER ROAD AND EXTENDS SE 1557' TO THE CENTERLINE OF WOLFTEVER CREEK, THENCE SE ALONG THE CENTERLINE OF WOLFTEVER CREEK, THENCE SE

BE IT RESOLVED, BY THE COUNTY COUNCIL OF HAMILTON COUNTY, TENNESSEE, IN SESSION ASSEMBLED:

WHEREAS, Interchange Properties, Inc., petitioned The Chattanooga-Hamilton

County Planning Commission to rezone a tract of land located at the intersection of I-75

and Hunter Road, and said Planning Commission after hearing recommended that said petition be approved; and

WHEREAS, Interchange Properties, Inc. requested that the County Council consider said petition and notice has been published in a newspaper in general circulation in Hamilton County that the County Council would hold a public hearing on July 7, 1971, concerning the passage of this Resolution, as required by law, and such hearing having been held.

NOW, THEREFORE, BE IT RESOLVED, BY THE COUNTY COUNCIL OF HAMILTON COUNTY,
TENNESSEE, IN SESSION ASSEMBLED: That the Zoning Resolution of Hamilton County be
amended to rezone from Agricultural and Rural Residential Districts to Tourist Court and
Motel District a tract of land located at the intersection of I-75 and Hunter Road, being
on the West side of Wolftever Creek. This tract begins at the point where the centerline
of Wolftever Creek intersects with the Northern row line of I-75, fronts 1130.3' on
Northern row line of I-75, and extends NW 100' along egress pt. of Hunter Road, thence
SW some 25' to Hunter Road, fronts 1262' on the West line of Hunter Road and extends SE
1557' to the centerline of Wolftever Creek, thence SE along the centerline of Wolftever
Creek for 750'.

#### JULY TERM 1971

BE IT FURTHER RESOLVED, that this Resolution take effect from and after its passage, the public welfare requiring it.

/s/ Bob Long
MEMBER OF THE COUNTY COUNCIL

ON MOTION of Councilman Long, seconded by Councilman Mayfield, the foregoing Resolution was unanimously Adopted by Acclamation. Total present-5. Absent-0.

RESOLUTION-TITLE-REZONING FROM AGRICULTURAL DISTRICT TO LOCAL BUSINESS DISTRICT A TRACT OF LAND LOCATED IN THE 6300 BLOCK OF HIGHWAY 153, BEING ON THE EAST SIDE OF HIGHWAY 153, NORTH OF GRUBB ROAD. THIS TRACT BEGINS SOME 1900' NORTH OF GRUBB ROAD, FRONTS 362' ON THE EAST LINE OF HIGHWAY 153, AND EXTENDS EAST 375', THENCE SOUTH 264', THENCE WEST 100', THENCE SOUTH ALONG THE WESTERN LINE OF WEST WILDER ROAD FOR 101', THENCE WESTWARDLY 210' TO THE EAST LINE OF HIGHWAY 153, BEING A PART OF LOT 1 OF THE JESSE EVANS TRACT AND A PART OF LOT 2 OF THE CHANCERY DIVISION OF THE HOUSTON HIXSON ESTATE AS SHOWN BY PLAT OF RECORD IN BOOK U, VOLUME 2, PAGE 149, REGISTER'S OFFICE, HAMILTON COUNTY, TENNESSEE.

BE IT RESOLVED, BY THE COUNTY COUNCIL OF HAMILTON COUNTY, TENNESSEE IN SESSION ASSEMBLED:

WHEREAS, H. L. and Nancy L. Whitener petitioned The Chattanooga-Hamilton County Regional Planning Commission to rezone a tract of land located in the 6300 Block of Highway 153, and said Planning Commission after hearing recommended that said petition be denied; and

whereas, H. L. and Nancy L. Whitener requested that the County Council consider said petition and notice has been published in a newspaper in general circulation in Hamilton County that the County Council would hold a public hearing on July 7, 1971, concerning the passage of this Resolution, as required by law, and such hearing having been held.

NOW, THEREFORE, BE IT RESOLVED, BY THE COUNTY COUNCIL OF HAMILTON COUNTY,

TENNESSEE, IN SESSION ASSEMBLED: That the Zoning Resolution of Hamilton County be amended to rezone from Agricultural District to Local Business District a tract of land located in the 6300 Block of Highway 153, being on the East side of Highway 153, North of Grubb Road. This tract begins some 1900' North of Grubb Road, fronts 362' on the East line of Highway 153, and extends East 375', thence South 264', thence West 100', thence South along the Western line of West Wilder Road for 101', thence Westwardly 210' to the East line of Highway 153, being a part of Lot 1 of the Jesse Evans Tract and a part of Lot 2 of the Chancery Division of the Houston Hixson Estate as shown by Plat of Record in Book U, Volume 2, Page 149, Register's Office, Hamilton County, Tennessee.

BE IT FURTHER RESOLVED, that this Resolution take effect from and after its passage, the public welfare requiring it.

/s/ Luke Wilson
MEMBER OF THE COUNTY COUNCIL

ON MOTION of Councilman Wilson, seconded by Councilman Newell, the foregoing Resolution was unanimously Adopted by Acclamation. Total present-5. Absent-0.

RESOLUTION-TITLE-REZONING FROM AGRICULTURAL DISTRICT TO URBAN RESIDENTIAL DISTRICT A TRACT OF LAND LOCATED IN THE 7600 BLOCK OF GANN ROAD, BEING ON THE NORTH LINE OF GANN ROAD, ADJOINING THE PLEASANT GROVE BAPTIST CHURCH ON THE EAST. THIS TRACT BEGINS AT A POINT SOME 863' WEST OF THE WEST LINE OF MIDDLE VALLEY PIKE, FRONTS 1057.63' ON THE NORTH LINE OF GANN ROAD AND EXTENDS NE 912.87', THENCE SE 1280', THENCE SW 608.27', THENCE SE 238' TO THE NORTH LINE OF GANN ROAD.

BE IT RESOLVED, BY THE COUNTY COUNCIL OF HAMILTON COUNTY, TENNESSEE, IN SESSION ASSEMBLED:-

WHEREAS, Mr. John H. Sutton, Jr. petitioned The Chattanooga-Hamilton County Regional Planning Commission to rezone a tract of land in the 7600 Block of Gann Road, and said Planning Commission after hearing recommended that said petition be approved; and

WHEREAS, Mr. Sutton requested that the County Council consider said petition and notice has been published in a newspaper in general circulation in Hamilton County that the County Council would hold a public hearing on July 7, 1971, concerning the passage of this Resolution, as required by law, and such hearing having been held.

NOW, THEREFORE, BE IT RESOLVED, BY THE COUNTY COUNCIL OF HAMILTON COUNTY

TENNESSEE, IN SESSION ASSEMBLED: That the Zoning Resolution of Hamilton County be amended to rezone from Agricultural District to Urban Residential District a tract of land located in the 7600 Block of Gann Road, being on the North line of Gann Road, adjoining the Pleasant Grove Baptist Church on the East. This tract begins at a point some 863'

West of the West line of Middle Valley Pike, fronts 1057.63' on the North line of Gann Road and extends NE 912.87', thence SE 1280', thence SW 608.27', thence SE 238' to the North line of Gann Road.

BE IT FURTHER RESOLVED, that this Resolution take effect from and after its passage, the public welfare requiring it.

/s/ Luke Wilson
MEMBER OF THE COUNTY COUNCIL

ON MOTION of Councilman Wilson, seconded by Councilman Mayfield, the foregoing Resolution was unanimously Adopted by Acclamation. Total present-5. Absent-0.

RESOLUTION-TITLE-ACCEPTING BIDS OF VULCAN MATERIALS COMPANY, MID-STATE MATERIALS CO., INC. AND THE STONE MAN, INC. FOR A SIX MONTHS SUPPLY OF ROAD MATERIALS FOR THE HAMILTON COUNTY HIGHWAY DEPARTMENT.

BE IT RESOLVED, BY THE COUNTY COUNCIL OF HAMILTON COUNTY, TENNESSEE, IN SESSION ASSEMBLED:-

WHEREAS, in response to public advertisement bids were received for the purchase of a six months supply of road materials for the Hamilton County Highway Department; and

WHEREAS, the bids received were as follows:

Asphalt Emulsion (Vulcan Materials)

\$ 34.95 per ton

Asphalt Emulsion (Mid-State Materials)

\$.1450 per gal.

#### 

Crushed Stone (The Stone Man)

\$ 1.55 per ton

Hot Mix Asphalt (Vulcan Materials)

\$ 7.00 per ton

Cold Mix Asphalt (Vulcan Materials)

\$ 7.50 per ton

NOW, THEREFORE, BE IT RESOLVED BY THE COUNTY COUNCIL OF HAMILTON COUNTY,

TENNESSEE, IN SESSION ASSEMBLED: That the Purchasing Agent is hereby authorized to

accept the bids of the above companies for a six months supply of various road materials

and to purchase said materials at the supply point affording the most economical haul for
the County.

Same to be paid out of Highway Department budget.

BE IT FURTHER RESOLVED, that this Resolution take effect from and after its passage, the public welfare requiring it.

/s/. Luke Wilson

MEMBER OF THE COUNTY COUNCIL

ON MOTION of Councilman Wilson, seconded by Councilman Mayfield, the foregoing Resolution was unanimously Adopted on a Roll Call vote, with the following members of the County Council being present and voting "Aye": Councilman Long, Councilman Mayfield, Councilman Newell, Councilman Wilson and Judge Frost. Total present-5. Absent-0.

RESOLUTION-TITLE-ACCEPTING BID OF HAJOCA CORPORATION PLUMBING SUPPLIES FOR DAISY ELEMENTARY SCHOOL IN THE AMOUNT OF \$821.80.

BE IT RESOLVED, BY THE COUNTY COUNCIL OF HAMILTON COUNTY, TENNESSEE, IN SESSION ASSEMBLED:-

WHEREAS, in response to public advertisement bids were received for the purchase of plumbing supplies and,

WHEREAS, the bid of Hajoca Corporation was considered the lowest and best bid received.

NOW, THEREFORE, BELIT RESOLVED BY THE COUNTY COUNCIL OF HAMILTON COUNTY,

TENNESSEE IN SESSION ASSEMBLED: That the Purchasing Agent is hereby authorized to accept

the bid of Hajoca Corporation for plumbing supplies in the amount of \$821.80.

Same to be paid out of the County General Fund.

BE IT FURTHER RESOLVED: That this resolution take effect from and after its passage, the public welfare requiring it.

/s/ Bob Long
MEMBER OF THE COUNTY COUNCIL

ON MOTION of Councilman Long, seconded by Councilman Wilson, the foregoing Resolution was unanimously Adopted on a Roll Call vote, with the following members of the County Council being present and voting "Aye": Councilman Long, Councilman Mayfield, Councilman Newell, Councilman Wilson and Judge Frost. Total present-5. Absent-0.

ON MOTION of Councilman Newell, seconded by Councilman Wilson, that the salary of the Assessor of Property be increased by \$2,400.00 per year, pursuant to Section 67-311 of the Code of Tennessee. In discussion, it was noted that the said \$2,400.00 was in addition to the salary of \$18,900.00 set by Statute. The foregoing Motion was

unanimously Adopted on a Roll Call vote, with the following members of the County Council being present and voting "Aye": Councilman Long, Councilman Mayfield, Councilman Newell, Councilman Wilson and Judge Frost. Total present-5. Absent-0.

Judge Frost reported that some time ago the Hamilton County Election Commission submitted a letter wherein the Commissions of Election for Knox County asked for the loan of some 50 voting machines for their City Elections on November 4th and November 18, 1971. After due consideration, Mr. Frank Todd Meacham, Registrar for the Hamilton County Commissioners of Election was advised that said machines might be loaned to Knox County under the usual conditions that same would be transferred by an insured carrier and that said machines would be returned to Hamilton County in good condition. This loan is to be allowed with the provision that said machines are not needed at this particular time for any election in Hamilton County.

ON MOTION of Councilman Mayfield, seconded by Judge Frost, the Meeting was adjourned.

The second of the second of the second of the second of the second of the second of the second of the second of the second of the second of the second of the second of the second of the second of the second of the second of the second of the second of the second of the second of the second of the second of the second of the second of the second of the second of the second of the second of the second of the second of the second of the second of the second of the second of the second of the second of the second of the second of the second of the second of the second of the second of the second of the second of the second of the second of the second of the second of the second of the second of the second of the second of the second of the second of the second of the second of the second of the second of the second of the second of the second of the second of the second of the second of the second of the second of the second of the second of the second of the second of the second of the second of the second of the second of the second of the second of the second of the second of the second of the second of the second of the second of the second of the second of the second of the second of the second of the second of the second of the second of the second of the second of the second of the second of the second of the second of the second of the second of the second of the second of the second of the second of the second of the second of the second of the second of the second of the second of the second of the second of the second of the second of the second of the second of the second of the second of the second of the second of the second of the second of the second of the second of the second of the second of the second of the second of the second of the second of the second of the second of the second of the second of the second of the second of the second of the second of the second of the second of the second of the second of the second of the second of the second of the second of the second of the second of th

and the second of the second of the second of the second of the second of the second of the second of the second of the second of the second of the second of the second of the second of the second of the second of the second of the second of the second of the second of the second of the second of the second of the second of the second of the second of the second of the second of the second of the second of the second of the second of the second of the second of the second of the second of the second of the second of the second of the second of the second of the second of the second of the second of the second of the second of the second of the second of the second of the second of the second of the second of the second of the second of the second of the second of the second of the second of the second of the second of the second of the second of the second of the second of the second of the second of the second of the second of the second of the second of the second of the second of the second of the second of the second of the second of the second of the second of the second of the second of the second of the second of the second of the second of the second of the second of the second of the second of the second of the second of the second of the second of the second of the second of the second of the second of the second of the second of the second of the second of the second of the second of the second of the second of the second of the second of the second of the second of the second of the second of the second of the second of the second of the second of the second of the second of the second of the second of the second of the second of the second of the second of the second of the second of the second of the second of the second of the second of the second of the second of the second of the second of the second of the second of the second of the second of the second of the second of the second of the second of the second of the second of the second of the second of the second of the second of the second o

CHAIRMAN

#### 

STATE OF TENNESSEE )

WEDNESDAY, JULY 21, 1971

COUNTY OF HAMILTON )

BE IT REMEMBERED, That on this the 21st day of July, 1971, a Regular Meeting of the County Council was begun and held at the Courthouse, in the City of Chattanooga, when the following proceedings were had, to-wit:-

Present and presiding, the Honorable Chester L. Frost, Chairman.

The County Court Clerk called the Roll of the Council, and the following, constituting a Quorum, answered to their names: Councilman Long, Councilman Mayfield, Councilman Newell, Councilman Wilson and Judge Frost. Total present-5. Absent-0.

The Invocation was given by Reverend Grover Dunn, Pastor of the Soddy Community

Chapel Assembly of God, who was County Chaplain for the day.

ON MOTION of Councilman Mayfield, seconded by Councilman Wilson, to dispense with the reading of the Minutes of the previous meeting, treat same as read, approved, made a matter of record and filed. The foregoing Motion was unanimously Adopted by Acclamation. Total present-5. Absent-0.

A Resolution pertaining to drainage problems in and around the 2100-2300 Block of Tunnel Boulevard and Garner Road was presented by Mr. Lewis Kirby, a resident of said section. The matter was referred to the County Manager and the County Engineer for study, and to report back to the Council regarding same.

ON MOTION of Councilman Wilson, seconded by Councilman Newell, to defer any action on Resolution to Rézone (#65-Jack Crittenton) for thirty (30) days. The foregoing Motion was unanimously Adopted by Acclamation. Total present-5. Absent-0.

At the direction of Judge Frost, copies of the following Building Codes are to be filed with the County Court Clerk:

Southern Standard Plumbing Code of 1967 (3 copies)

Southern Standard Electrical Code of 1968 (3 copies)

Southern Standard Gas Code of 1969 (3 copies)

Southern Standard Building Code of 1969 (3 copies)

RESOLUTION-TITLE-ACCEPTING THE BID OF FORREST CATE FORD, INC. FOR ONE NEW 1971 MODEL FORD CUSTOM FOR THE COUNTY ENGINEER IN THE AMOUNT OF \$2649.16.

BE IT RESOLVED, BY THE COUNTY COUNCIL OF HAMILTON COUNTY, TENNESSEE, IN SESSION ASSEMBLED:-

WHEREAS, In response to public advertisement bids were received for the purchase of one new automobile and,

WHEREAS, the bid of Forrest Cate Ford, Inc. was considered the lowest and best bid received.

NOW THEREFORE BE IT RESOLVED BY THE COUNTY COUNCIL OF HAMILTON COUNTY,

TENNESSEE IN SESSION ASSEMBLED: That the Purchasing Agent is hereby authorized to

accept the bid of Forrest Cate Ford, Inc. for one new automobile in the amount of \$2649.16.

#### JULY TERM 1971

Same to be paid out of the County General Fund.

BE IT FURTHER RESOLVED: That this resolution take effect from and after its passage, the public welfare requiring it.

/s/ Luke Wilson
MEMBER OF THE COUNTY COUNCIL

ON MOTION of Councilman Wilson, seconded by Councilman Newell, the foregoing Resolution was unanimously Adopted on a Roll Call vote, with the following members of the County Council being present and voting "Aye": Councilman Long, Councilman Mayfield, Councilman Newell, Councilman Wilson and Judge Frost. Total present-5. Absent-0.

RESOLUTION-TITLE-ACCEPTING BID OF CHEVRON OIL COMPANY FOR A THREE MONTHS SUPPLY OF HIGHTEST GASOLINE FOR VARIOUS DEPARTMENTS OF HAMILTON COUNTY IN THE AMOUNT OF \$.1275 PER GALLON.

BE IT RESOLVED, BY THE COUNTY COUNCIL OF HAMILTON COUNTY, TENNESSEE, IN SESSION ASSEMBLED:-

WHEREAS, in response to public advertisement bids were received for the purchase of gasoline and,

WHEREAS, the bid of Chevron Oil Company was considered the lowest and best bid received.

NOW THEREFORE BE IT RESOLVED BY THE COUNTY COUNCIL OF HAMILTON COUNTY,

TENNESSEE IN SESSION ASSEMBLED: That the Purchasing Agent is hereby authorized to accept

the bid of Chevron Oil Company for a three months supply of hightest gasoline in the

amount of \$.1275 per gallon.

Same to be paid out of County General Fund.

BE IT FURTHER RESOLVED: That this resolution take effect from and after its passage, the public welfare requiring it.

/s/ Luke Wilson
MEMBER OF THE COUNTY COUNCIL

ON MOTION of Councilman Wilson, seconded by Councilman Newell, the foregoing Resolution was unanimously Adopted on a Roll Call vote, with the following members of the County Council being present and voting "Aye": Councilman Long, Councilman Mayfield, Councilman Newell, Councilman Wilson and Judge Frost. Total present-5. Absent-0.

RESOLUTION-TITLE-TO DECLARE GRUBB ROAD, LORI-LANE, AND TRUAN DRIVE DISTRICT ROADS.

BE IT RESOLVED, BY THE COUNTY COUNCIL OF HAMILTON COUNTY, TENNESSEE, IN SESSION ASSEMBLED:-

THAT, <u>Grubb Road</u> extending from the end of the present district road at Lori Lane in a southerly direction 0.08 of a mile to Truan Drive; that <u>Lori Lane</u> extending from Grubb Road in a westerly direction 0.06 of a mile to a turn-around; and that <u>Truan Drive</u> extending from Grubb Road in a westerly direction 0.08 of a mile to a turn-around, be declared district roads 2nd Class.

The above named roads are in the 3rd Civil District of Hamilton County, in Ivanwood Acres Subdivision, have a 4" stone base, and a 2" plant mix payement with asphalt curbs. Grubb Road has a 50' R/W - Lori Lane and Truan Drive have a 40' R/W. These roads were built by Thomas Brothers Construction Company for the developer: Mr. Robert Varner.

BE IT FURTHER RESOLVED, That this Resolution take effect from and after its passage, the public welfare requiring it.

/s/ Luke Wilson
MEMBER OF THE COUNTY COUNCIL

RESOLUTION-TITLE-TO DECLARE GYPSY LANE A DISTRICT ROAD.

BE IT RESOLVED, BY THE COUNTY COUNCIL OF HAMILTON COUNTY, TENNESSEE, IN SESSION ASSEMBLED: -

THAT, Gypsy Lane extending from Snow Hill Road in a northerly, easterly and southerly direction 0.60 of a mile to a turn-around, be declared a district road 2nd Class.

The above named road is in the 2nd Civil District in Springfield Acres Sub-division, on Ooltewah #2 Quadrangle, has a 50' right-of-way, a 4" stone base, a 2" plant mix pavement with open ditches and was built by Hulsey & Gamble Brothers for the developer: William J. Hulsey.

BE IT FURTHER RESOLVED, That this Resolution take effect from and after its passage, the public welfare requiring it.

/s/ Luke Wilson
MEMBER OF THE COUNTY COUNCIL

RESOLUTION-TITLE-TO DECLARE DELORES DRIVE A DISTRICT ROAD.

BE IT RESOLVED, BY THE COUNTY COUNCIL OF HAMILTON COUNTY, TENNESSEE, IN SESSION ASSEMBLED:-

THAT, Delores Drive extending from Winding Lane in a westerly direction 0.16 of a mile to a turn-around, be declared a district road 2nd Class.

The above named road is in the 3rd Civil District, in Anderson Place Subdivision, has a 50' R/W, a 4" stone base, a 2" plant mix pavement with asphalt curbs and was built by Stein Construction Company for the developers: Dixon & Maddox.

BE IT FURTHER RESOLVED, That this Resolution take effect from and after its passage, the public welfare requiring it.

/s/ Luke Wilson
MEMBER OF THE COUNTY COUNCIL

RESOLUTION-TITLE-TO DECLARE HOLLAND LANE A DISTRICT ROAD.

BE IT RESOLVED, BY THE COUNTY COUNCIL OF HAMILTON COUNTY, TENNESSEE IN SESSION ASSEMBLED:-

THAT, Holland Lane extending from South Concord Road in an easterly direction

0.14 of a mile to a turn-around, be declared a district road 2nd Class.

The above named road is in the 2nd Civil District in Leewood Hills Subdivision has a 50 R/W, a 4" stone base, a 2" plant mix pavement with asphalt curbs and was built by Brown Brothers Construction Company for the developer: Mr. James D. Lee.

BE IT FURTHER RESOLVED, That this Resolution take effect from and after its passage; the public welfare requiring it.

/s/ Luke Wilson .
MEMBER OF THE COUNTY COUNCIL

RESOLUTION-TITLE-TO DECLARE BLANCHE ROAD A DISTRICT ROAD.

BE IT RESOLVED, BY THE COUNTY COUNCIL OF HAMILTON COUNTY, TENNESSEE, IN SESSION ASSEMBLED:-

THAT, Blanche road extending from the end of the present district road in a northerly direction 0.10 of a mile to a turn-around, be declared a district road 5th Class.

The above named road is in the 2nd Civil District, on Ooltewah #2 Quadrangle, has a 40' R/W and is an old gravel road. (This road is also called Glover Lane.)

BE IT FURTHER RESOLVED, That this Resolution take effect from and after its passage, the public welfare requiring it.

/s/ Luke Wilson
MEMBER OF THE COUNTY COUNCIL

ON MOTION of Councilman Wilson, seconded by Councilman Mayfield, the foregoing five (5) Resolutions were unanimously Adopted by Acclamation. Total present-5. Absent-0.

ON MOTION of Councilman Newell, seconded by Councilman Wilson, to remove Mr.

Herbert Grant from the position of Warden at the Silverdale Workhouse. The foregoing

Motion was Adopted on a Roll Call vote, with the members of the County Council voting as

follows: Councilman Long, "Aye"; Councilman Mayfield, "Nay"; Councilman Newell, "Aye";

Councilman Wilson, "Aye"; Judge Frost, "Nay". Total "Aye" votes-3. Total "Nay" votes-2.

#### GRAND JURY REPORT

### April 1971

We found the Silverdale Workhouse to be a very well managed prison. All of the buildings and grounds are clean, neat and properly maintained. The kitchen area is unusually well kept and there was evidence that much fresh meats and wholesome foods are being served to the prisoners.

Warden Grant is to be highly commended for the manner in which he operates this facility. He has gone beyond the normal requirements of his duties to provide a program of rehabilitation and teaching for those who will avail themselves of such opportunities in order to develop constructive talents.

This man is absolutely honest and conscientious and shows a very deep concern for each of these prisoners who are his responsibility, and, in turn, the prisoners

#### $\underline{J} \underline{U} \underline{L} \underline{Y} \underline{T} \underline{E} \underline{R} \underline{M} \underline{1} \underline{9} \underline{7} \underline{1}$

speak complimentary of the care and consideration given to them.

He seems to face a continuous problem of preventing visitors from passing contraband, such as drugs, to the prisoners.

ON MOTION of Councilman Newell, seconded by Councilman Wilson, to employ Mr. Herbert Grant to be in charge of the sanitary land fill at Summit, at a salary of \$400.00 per month, effective July 26, 1971. The foregoing Motion was unanimously Adopted on a Roll Call vote, with the following members of the County Council being present and voting "Aye": Councilman Long, Councilman Mayfield, Councilman Newell, Councilman Wilson and Judge Frost. Total present-5. Absent-0.

ON MOTION of Councilman Newell, seconded by Councilman Wilson, to employ Mr. Carl Locke as Warden of the Silverdale Workhouse at a salary of \$700.00 per month, effective July 26, 1971. The foregoing Motion was Adopted on a Roll Call vote, with the members of the County Council voting as follows: Councilman Long, "Aye"; Councilman Mayfield, "Nay"; Councilman Newell, "Aye"; Councilman Wilson, "Aye"; Judge Frost, "Nay". Total "Aye" votes-3. Total "Nay" votes-2.

RESOLUTION-TITLE-ESTABLISHING REGULAR MEETING DATES AND TIMES OF COUNTY COUNCIL, AND MEETING DATES AND TIMES OF EXECUTIVE SESSIONS OF COUNCIL, AND RECOGNIZING COUNTY MANAGER'S DUTY TO REQUIRE PRESENCE OF COUNTY EMPLOYEES AT EXECUTIVE SESSIONS OF COUNTY COUNCIL.

WHEREAS, for a long period of time it has been difficult for members of the County Council to communicate with department heads in the County government, and

WHEREAS, it is felt a greater amount of time should be allotted to meetings between the County Council and department heads so as to coordinate all departments under our county manager form of government, and

WHEREAS, it is felt the people of Hamilton County will realize greater benefits and a more efficient government if the Council spends more time in meeting with the County Manager and department heads, now therefore

BE IT RESOLVED, by the County Council of Hamilton County, Tennessee, in Session assembled:

- 1. That the Regular Meetings of the County Council of Hamilton County shall be held in the Courthouse at 2:00 o'clock on the First and Third Wednesday afternoons every month.
- 2. That an executive session of the Hamilton County Council will be held in the Courthouse at 9:00 o'clock on the First and Third Wednesday mornings every month.
- 3. That the County Manager shall have in attendance at any and all executive sessions of the Council any County employees whose presence, in the opinion of the manager, is necessary to provide information and cooperative action between the County Council and all County departments.
- 4. That all prior resolutions in conflict with this resolution are hereby declared repealed, rescinded, null and void.

BE IT FURTHER RESOLVED, that this Resolution take effect on the fourth day of August, 1971, the public welfare requiring it.

ON MOTION of Councilman Newell, seconded by Councilman Wilson, the foregoing Resolution was unanimously Adopted on a Roll Call vote, with the following members of the County Council being present and voting "Aye": Councilman Long, Councilman Mayfield, Councilman Newell, Councilman Wilson and Judge Frost. Total present-5. Absent-0.

ON MOTION of Councilman Mayfield, seconded by Judge Frost, the Meeting was adjourned.

hister Stroot CHAIRMAN,

#### $\underline{A} \underline{U} \underline{G} \underline{U} \underline{S} \underline{T} \underline{T} \underline{E} \underline{R} \underline{M} \underline{1} \underline{9} \underline{7} \underline{1}$

STATE OF TENNESSEE )

COUNTY OF HAMILTON )

WEDNESDAY, AUGUST 4, 1971

BE IT REMEMBERED, That on this the 4th day of August, 1971, a Regular Meeting of the County Council was begun and held at the Courthouse, in the City of Chattanooga, when the following proceedings were had, to-wit:-

Present and presiding, the Honorable Chester L. Frost, Chairman.

The County Court Clerk called the Roll of the Council, and the following, constituting a Quorum, answered to their names: Councilman Long, Councilman Mayfield, Councilman Newell, Councilman Wilson and Judge Frost. Total present-5. Absent-0.

The Invocation was given by Reverend Lester Massey, Pastor of the Northside Presbyterian Church, who was County Chaplain for the day.

ON MOTION of Councilman Mayfield, seconded by Councilman Wilson, to dispense with the reading of the Minutes of the previous meeting, treat same as read, approved, made a matter of record and filed. The foregoing Motion was unanimously Adopted by Acclamation. Total present-5. Absent-0.

RESOLUTION-TITLE-REZONING FROM AGRICULTURAL TO RURAL RESIDENTIAL DISTRICT A TRACT OF LAND LOCATED IN THE 9300 BLOCK OF EAST BRAINERD ROAD, BEING ON THE NORTH SIDE OF E. BRAINERD EAST OF BANKS RD. THIS TRACT BEGINS AT A POINT SOME 1600'EAST OF BANKS RD., 340'NORTH OF THE CENTERLINE OF E. BRAINERD RD., AND EXTENDS NE 202' TO THE CENTERLINE OF T.V.A. TRANSMISSION LINE ROW, THENCE NW ALONG SAID CENTERLINE FOR 313.5', THENCE NE 601' THENCE SE 660', THENCE SW 1225' TO A POINT 340'NORTH OF THE CENTERLINE OF E. BRAINERD ROAD.

BE IT RESOLVED, BY THE COUNTY COUNCIL OF HAMILTON COUNTY, TENNESSEE, IN SESSION ASSEMBLED:-

WHEREAS, Capital Enterprise, Inc. petitioned The Chattanooga-Hamilton County
Regional Planning Commission to rezone a tract of land located in the 9300 Block of East
Brainerd Road, and said Planning Commission after hearing recommended that said petition
be approved; and

WHEREAS, Capital Enterprise, Inc. requested that the County Council consider said petition and notice has been published in a newspaper in general circulation in Hamilton County that the County Council would hold a public hearing on August 4, 1971, concerning the passage of this Resolution, as required by law, and such hearing having been held.

NOW, THEREFORE, BE IT RESOLVED, BY THE COUNTY COUNCIL OF HAMILTON COUNTY,
TENNESSEE, IN SESSION ASSEMBLED: That the Zoning Resolution of Hamilton County be
amended to rezone from Agricultural to Rural Residential District a tract of land located in the 9300 Block of East Brainerd Road, being on the North side of East Brainerd,
East of Banks Road. This tract begins at a point some 1600' East of Banks Road, 340'
North of the centerline of East Brainerd Road, and extends NE 202' to the centerline of
T.V.A. transmission line row, thence NW along said centerline for 313.5', thence NE 601'

thence SE 660', thence SW 1225' to a point 340' North of the centerline of East Brainerd Road.

BE IT FURTHER RESOLVED, that this Resolution take effect from and after its passage, the public welfare requiring it.

/s/ Bob Long
MEMBER OF THE COUNTY COUNCIL

ON MOTION of Councilman Long, seconded by Councilman Mayfield, the foregoing Resolution was unanimously Adopted by Acclamation. Total present-5. Absent-0.

RESOLUTION-TITLE-REZONING FROM AGRICULTURAL TO LOCAL BUSINESS DISTRICT A TRACT OF LAND LOCATED AT THE SW INTERSECTION OF I-24 AND PARK ROAD. THIS TRACT BEGINS AT A POINT WHERE PARK ROAD, NOT OPEN, INTERSECTS WITH THE WESTERN LINE OF I-24, FRONTS 374.62' ON THE WESTERN ROW OF I-24, THENCE SW, CONTINUING ALONG SAID ROW FOR 194.60', THENCE NE 420' TO THE SOUTH LINE OF PARK ROAD, NOT OPEN, THENCE NE ALONG SAID ROW FOR 150' TO THE POINT OF BEGINNING.

BE IT RESOLVED, BY THE COUNTY COUNCIL OF HAMILTON COUNTY, TENNESSEE, IN SESSION ASSEMBLED:-

WHEREAS, Mr. B. Lamar Rankin, Trustee petitioned The Chattanooga-Hamilton County Regional Planning Commission to rezone a tract of land located at the SW intersection of I-24 and Park Road, and said Planning Commission after hearing recommended that said petition be denied; and

WHEREAS, Mr. Rankin requested that the County Council consider said petition and notice has been published in a newspaper in general circulation in Hamilton County that the County Council would hold a public hearing on August 4, 1971, concerning the passage of this Resolution, as required by law, and such hearing having been held.

NOW, THEREFORE, BE IT RESOLVED, BY THE COUNTY COUNCIL OF HAMILTON COUNTY, TENNESSEE, IN SESSION ASSEMBLED: That the Zoning Resolution of Ham ilton County be amended to rezone from Agricultural to Local Business District a tract of land located at the SW intersection of I-24 and Park Road. This tract begins at a point where Park Road, not open, intersects with the Western line of I-24, fronts 374.62' on the Western row of I-24, thence SW, continuing along said row for 194.60', thence NE 420' to the South line of Park Road, not open, thence NE along said row for 150' to the point of beginning.

BE IT FURTHER RESOLVED, that this Resolution take effect from and after its passage, the public welfare requiring it.

/s/ Bob Long
MEMBER OF THE COUNTY COUNCIL

ON MOTION of Councilman Long, seconded by Councilman Newell, the foregoing Resolution was unanimously Adopted by Acclamation. Total present-5. Absent-0.

#### <u>A U G U S T T E R M 1 9 7 1</u>

RESOLUTION-TITLE-REZONING FROM RURAL RESIDENTIAL DISTRICT TO LOCAL BUSINESS DISTRICT A TRACT OF LAND LOCATED AT 8182 E. BRAINERD RD. BEING ON THE SOUTH SIDE OF E. BRAINERD RD., 100' WEST OF GRAY DR. THIS TRACT BEGINS AT A POINT 100' WEST OF THE WEST LINE OF GRAY DR., FRONTS 100' ON THE SOUTH LINE OF E. BRAINERD RD., AND EXTENDS SW BETWEEN PARALLEL LINES FOR 150', BEING THE NORTH 150' OF LOT'9 OF PITNERS ADDITION TO E. BRAINERD AS RECORDED BY PLAT BOOK 14, PAGE 10 IN THE REGISTER'S OFFICE OF HAMILTON COUNTY.

BE IT RESOLVED, BY THE COUNTY COUNCIL OF HAMILTON COUNTY, TENNESSEE, IN SESSION ASSEMBLED:-

WHEREAS, Mr. Ralph E. Young petitioned The Chattanooga-Hamilton County Regional Planning Commission to rezone a tract of land located at 8182 E. Brainerd Road, and said Planning Commission after hearing recommended that said petition be denied; and

WHEREAS, Mr. Young requested that the County Council consider said petition and notice has been published in a newspaper in general circulation in Hamilton County that the County Council would hold a public hearing on August 4, 1971, concerning the passage of this Resolution, as required by law, and such hearing having been held.

NOW, THEREFORE, BE IT RESOLVED, BY THE COUNTY COUNCIL OF HAMILTON COUNTY,
TENNESSEE, IN SESSION ASSEMBLED: That the Zoning Resolution of Hamilton County be amended to rezone from Rural Residential District to Local Business District a tract of land located at 8182 East Brainerd Road, being on the South side of East Brainerd Road, 100'
West of Gray Drive. This tract begins at a point 100' West of the West line of Gray
Drive, fronts 100' on the South line of E. Brainerd Road and extends SW between parallel lines for 150', being the North 150' of Lot 9 of Pitners Addition to East Brainerd as recorded by Plat Book 14, Page 10, in the Register's Office of Hamilton County.

BE IT FURTHER RESOLVED, that this Resolution take effect from and after its passage, the public welfare requiring it.

/s/ Jack D. Mayfield
MEMBER OF THE COUNTY COUNCIL

ON MOTION of Councilman Mayfield, seconded by Councilman Wilson, the foregoing Resolution was Adopted by Acclamation, with Councilman Long voting "Nay". Total present-5. Absent-0.

RESOLUTION-TITLE-REZONING FROM AGRICULTURAL DISTRICT TO LOCAL BUSINESS DISTRICT A TRACT OF LAND LOCATED AT THE SW INTERSECTION OF GADD ROAD AND HIGHWAY 153, BEING 175' WEST OF HIGHWAY 153. THIS TRACT BEGINS AT A POINT 175' WEST OF THE WEST LINE OF HIGHWAY 153, FRONTS 130' ON THE SOUTH LINE OF GADD ROAD AND EXTENDS SE BETWEEN PARALLEL LINES FOR 225'.

BE IT RESOLVED, BY THE COUNTY COUNCIL OF HAMILTON COUNTY, TENNESSEE, IN SESSION ASSEMBLED:-

WHEREAS, Mr. Michael A. Austin petitioned The Chattanooga-Hamilton County
Regional Planning Commission to rezone a tract of land located at the SW intersection of
Gadd Road and Highway 153, and said Planning Commission after hearing recommended that
said petition be approved; and

WHEREAS, Mr. Austin requested that the County Council consider said petition

#### $\underline{A} \ \underline{U} \ \underline{G} \ \underline{U} \ \underline{S} \ \underline{T} \qquad \underline{T} \ \underline{E} \ \underline{R} \ \underline{M} \qquad \underline{1} \ \underline{9} \ \underline{7} \ \underline{1}$

and notice has been published in a newspaper in general circulation in Hamilton County that the County Council would hold a public hearing on August 4, 1971, concerning the passage of this Resolution, as required by law;, and such hearing having been held.

NOW, THEREFORE, BE IT RESOLVED, BY THE COUNTY COUNCIL OF HAMILTON COUNTY,
TENNESSEE, IN SESSION ASSEMBLED: That the Zoning Resolution of Hamilton County be amended to rezone from Agricultural District to Local Business District a tract of land located at the SW intersection of Gadd Road and Highway 153, being 175' West of Highway 153.

This tract begins at a point 175' West of the West line of Highway 153, fronts 130' on the South line of Gadd Road and extends SE between parallel lines for 225'.

BE IT FURTHER RESOLVED, that this Resolution take effect from and after its passage, the public welfare requiring it.

/s/ Frank Newell
MEMBER OF THE COUNTY COUNCIL

ON MOTION of Councilman Newell, seconded by Councilman Mayfield, the foregoing Resolution was unanimously Adopted by Acclamation. Total present-5. Absent-0.

RESOLUTION-TITLE-RESOLUTION AUTHORIZING HAMILTON COUNTY, TENNESSEE, TO BORROW THE SUM OF SIX HUNDRED THOUSAND DOLLARS (\$600,000.00) OF WHICH SUM TWO HUNDRED THOUSAND DOLLARS (\$200,000.00) WILL BE BORROWED FROM AMERICAN NATIONAL BANK AND TRUST COMPANY OF CHATTANOOGA, CHATTANOOGA, TENNESSEE, TWO HUNDRED THOUSAND DOLLARS (\$200,000.00) FROM HAMILTON NATIONAL BANK OF CHATTANOOGA, CHATTANOOGA, TENNESSEE, AND TWO HUNDRED THOUSAND DOLLARS (\$200,000.00) FROM PIONEER BANK, CHATTANOOGA, TENNESSEE, SAID BORROWING TO BE UPON NOTES TO BE SIGNED BY THE COUNTY JUDGE AND THE COUNTY COURT CLERK OF SAID COUNTY WITH SEAL ATTACHED AND TO AUTHORIZE THE RENEWAL OF SUCH NOTES, IN ACCORDANCE WITH SECTIONS 5, 6 AND 7 OF CHAPTER 358 OF THE PUBLIC ACTS OF 1957 OF THE GENERAL ASSEMBLY OF THE STATE OF TENNESSEE.

(FOR PHOTOSTAT OF RESOLUTION SEE PAGES 292-A THROUGH 292-D)

ON MOTION of Judge Frost, seconded by Councilman Mayfield, the foregoing Resolution was unanimously Adopted on a Roll Call vote, with the following members of the County Council being present and voting "Aye": Councilman Long, Councilman Mayfield, Councilman Newell, Councilman Wilson and Judge Frost. Total present-5. Absent-0.

RESOLUTION-TITLE-AUTHORITY TO ACCEPT OFFER OF DR.

J. P. HOOVER TO PURCHASE LOT 15, WARD 11, FAIRFIELD

SUBDIVISION, REEVES TAX #118-22-1, AS SHOWN IN PLAT
BOOK 6, PAGE 38, IN THE REGISTER'S OFFICE OF HAMILTON
COUNTY, TENNESSEE, IN THE AMOUNT OF \$326.00.

BE IT RESOLVED, BY THE COUNTY COUNCIL OF HAMILTON COUNTY, TENNESSEE, IN SESSION ASSEMBLED:- \

WHEREAS, Lot 15, Ward 11, Fairfield Subdivision, Reeves Tax #118-22-1, as shown in Plat Book 6, Page 38, in the Register's Office of Hamilton County, Tennessee was purchased by Hamilton County and the City of Chattanooga on account of unpaid taxes; and

WHEREAS, the property has been appraised at a value of \$100.00; and WHEREAS, The Mayor and Commissioners of the City of Chattanooga have approved

RESOLUTION AUTHORIZING HAMILTON COUNTY, TENNESSEE, TO BORROW THE SUM OF SIX HUNDRED THOUSAND DOLLARS (\$600,000.00) OF WHICH SUM TWO HUNDRED THOU SAND DOLLARS (\$200,000.00) WILL BE BORROWED FROM AMERICAN NATIONAL BANK AND TRUST COMPANY OF CHATTANOOGA, CHATTANOOGA, TENNESSEE, TWO HUNDRED THOUSAND DOLLARS (\$200,000.00) FROM HAMILTON NATIONAL BANK OF CHATTANOOGA, CHATTANOOGA, TENNESSEE, AND TWO HUNDRED THOUSAND DOLLARS (\$200,000.00) FROM PIONEER BANK, CHATTANOOGA, TÉNNESSEE, SAID BORROWING TO BE UPON NOTES TO BE SIGNED BY THE COUNTY JUDGE AND THE COUNTY COURT CLERK OF SAID COUNTY WITH SEAL ATTACHED AND TO AUTHORIZE THE RENEWAL OF SUCH NOTES, IN ACCORDANCE WITH SECTIONS 5, 6 AND 7 OF CHAPTER 358 OF THE PUBLIC ACTS OF 1957 OF THE GENERAL ASSEMBLY OF THE STATE OF TENNESSEE.

BE IT RESOLVED by the County Council of Hamilton County,
Tennessee, in regular session assembled on Wednesday, August 4,
1971, that:

WHEREAS, by Sections 5, 6 and 7 of Chapter 358 of the Public Acts of 1957 of the General Assembly of the State of Tennessee,
Hamilton County is authorized to borrow, in its corporate capacity,
money for the purpose of meeting appropriations made for the
current fiscal year in anticipation of the collection of taxes
and revenues of such fiscal year, in amounts not exceeding Sixty
Per Cent (60%) of such appropriations, whenever, in the opinion of
the County Council of said County, such borrowing is necessary; and

WHEREAS, said County Council of Hamilton County, Tennessee, finds and determines that it is necessary at this time to borrow the sum of Six Hundred Thousand Dollars (\$600,000.00) (the same not exceeding Sixty Per Cent (60%) of such appropriations) to meet appropriations made for the current fiscal year in anticipation of the collection of taxes and revenues; and

WHEREAS, it can borrow said sum for said purpose from American National Bank and Trust Company of Chattanooga, Chattanooga, Tennessee, and Pioneer Bank, Chattanooga, Tennessee, and Hamilton National Bank of Chattanooga, Chattanooga, Tennessee, borrowing one-third of said sum from each of said Banks as hereinbelow set

• • • •

39

out on notes of Hamilton County, Tennessee, payable on or before Ninety (90) days after date of issuance and bearing interest from date of issuance at the rate of Four Per Cent (4%) per annum, which notes are to be executed and issued according to the terms and conditions of Sections 5, 6 and 7 of the Chapter 358 of the Public Acts of 1957 of the General Assembly of the State of Tennessee:

NOW THEREFORE, BE IT RESOLVED by the County Council of Hamilton County, Tennessee, in regular session assembled on the 4th day of August, 1971, that said Hamilton County be and it is hereby authorized and directed to issue and sell interest bearing tax anticipation notes in the aggregate amount of Six Hundred Thousand (\$600,000.00) Dollars, bearing interest from date of issue at the rate of Four Per Cent (4%) per annum, for the purpose of meeting appropriations made for the current fiscal year in anticipation of the collection of taxes and revenues of such fiscal year. Said notes shall mature on or before Ninety (90) Days after date of their issuance, at which time, in the judgment of the County Council, there will be sufficient funds in the County's treasury, derived from taxation for the current year, 1971, to pay same. But said notes may be renewed as hereinbelow provided. One of said notes shall be in the principal sum of Two Hundred Thousand (\$200,000.00) Dollars and shall be made payable to the order of the American National Bank and Trust Company of Chattanooga, Chattanooga, Tennessee, at its main office in Chattanooga, Tennessee; and one of said notes shall be in the principal sum of Two Hundred Thousand (\$200,000.00) Dollars and shall be made payable to the order of Hamilton National Bank of Chattanooga, Chattanooga, Tennessee, at its main office in Chattanooga; Tennessee, and one of said notes shall be in the principal sum of Two Hundred Thousand (\$200,000.00) Dollars and shall be made payable to the order of Pioneer Bank at its main office in Chattanooga, Tennessee.

Said notes shall be sold by the County Judge to said respective Banks for not less than par and accrued interest. The proceeds of said notes shall be paid to the County Trustee to be disbursed by him in meeting appropriations made for the current fiscal year in anticipation of the collection of taxes and revenues of such fisca year. Each of said notes shall certify, recite and declare: all conditions, acts and things required by law to exist, to have happened, and to have been performed precedent to and in the issuance of such note, exist, have happened and have been performed in regular and due form and time as required by law; that the indebtedness of Hamilton County, including such note, does not exceed any limitation imposed by law; and that taxes have heretofore been levied for the current year, 1971, upon all taxable property in said County. Each note shall further recite and declare that neither the principal nor interest of such note shall be taxed by the State of Tennessee or by any County or Municipality thereof.

BE IT FURTHER RESOLVED by the County Council of Hamilton
County, Tennessee, that the County Judge of Hamilton County,
Tennessee, and the County Court Clerk of said County be and they
are hereby authorized and directed to execute said notes in the
name of and for Hamilton County, Tennessee, with the seal of the
County attached thereto, as provided by Sections 5, 6 and 7 of
Chapter 358 of the Public Acts of 1957 of the General Assembly
of the State of Tennessee, and to deliver said respective notes
to the respective Banks to which the notes are payable upon
receiving from said Banks the consideration herein required therefor.

BE IT FURTHER RESOLVED BY the County Council that the County

Judge of Hamilton County, Tennessee, and the County Court Clerk of said County be and they are hereby authorized to execute and deliver to each of said respective Banks renewal note or renewal notes, with the seal of Hamilton County attached thereto, from time to time, for the purpose of renewing or extending the time for payment of the notes hereinabove authorized.

BE IT FURTHER RESOLVED that the funds borrowed as herein authorized shall be kept separate and apart from all other funds, and shall be paid out only on warrants of the County Judge of Hamilton County, Tennessee.

BE IT FURTHER RESOLVED that this resolution take effect from and after its passage, the public welfare requiring it.

COUNTY COUNCIL MEMBER

zon teken it Deproved

#### <u>AUGUST TERM 1971</u>

an offer of \$326.00 from Dr. J. P. Hoover.

NOW, THEREFORE, BE IT RESOLVED, THAT THE SAID OFFER OF \$326.00 be approved and the County Judge be authorized to join in a quitclaim deed of conveyance in accordance with the terms of said offer, subject to the redemption laws of the State of Tennessee.

BE IT FURTHER RESOLVED, that Hamilton County and the City of Chattanooga is authorized to proceed with the closing of the transaction and the collection of the consideration and after paying the State its share of the taxes, court costs and expenses of the sale, disburse the balance pro rata, based on the tax rates between the City of Chattanooga and Hamilton County.

BE IT FURTHER RESOLVED, that this Resolution take effect from and after its passage, the public welfare requiring it.

/s/ Jack D. Mayfield
MEMBER OF THE COUNTY COUNCIL

RESOLUTION-TITLE-AUTHORITY TO ACCEPT OFFER OF JEFFRIE DERAMUS AND WIFE, MARGARET DERAMUS TO PURCHASE LOT S70 OF 5, BLOCK 1; WARD 19; OAKVIEW SUBDIVISION, REEVES TAX #157-2-6, AS SHOWN IN PLAT BOOK 5, PAGE 69, IN THE REGISTER'S OFFICE OF HAMILTON COUNTY, TENNESSEE, IN THE AMOUNT OF \$100.00.

BE IT RESOLVED, BY THE COUNTY COUNCIL OF HAMILTON COUNTY, TENNESSEE, IN SESSION ASSEMBLED:-

WHEREAS, Lot S70 of 5, Block 1, Ward 19, Oakview Subdivision, Reeves Tax #157-2-6, as shown in Plat Book 5, Page 69, in the Register's Office of Hamilton County, Tennessee was purchased by Hamilton County and the City of Chattanooga on account of unpaid taxes; and

WHEREAS, the property has been appraised at a value of \$100.00; and 'WHEREAS, The Mayor and Commissioners of the City of Chattanooga have approved an offer of \$100.00 from Jeffrie DeRamus and wife, Margaret DeRamus.

NOW, THEREFORE, BE IT RESOLVED, that the said offer of \$100.00 be approved and the County Judge be authorized to join in a quitclaim deed of conveyance in accordance with the terms of said offer, subject to the redemption laws of the State of Tennessee.

BE IT FURTHER RESOLVED, that Hamilton County and the City of 'Chattanooga is authorized to proceed with the closing of the transaction and the collection of the consideration and after paying the State its share of the taxes, court costs and expenses of the sale, disburse the balance pro rata, based on the tax rates between the City of Chattanooga and Hamilton County.

BE IT FURTHER RESOLVED, that this Resolution take effect from and after its passage, the public welfare requiring it.

/s/ Jack D. Mayfield
MEMBER OF THE COUNTY COUNCIL

RESOLUTION-TITLE-AUTHORITY TO ACCEPT OFFER OF PERRY GLENWOOD NORRIS, SR. AND WIFE, LENA B. NORRIS TO PURCHASE PART OF LOT 23, LOOMIS TR., WARD 20, REEVES TAX #54-2-8 AND MORE PARTICULARLY DESCRIBED AS FOLLOWS:

TRACT I -- BEGINNING AT A POINT ON THE WESTERN SIDE OF FERN STREET 120 FEET MORE OR LESS NORTHWARDLY FROM THE NORTHWESTERN INTERSECTION OF FERN STREET WITH SOUTH STREET: THENCE NORTHWARDLY 80 FEET MORE OR LESS TO A POINT: THENCE WESTWARDLY AND PARALLEL TO SOUTH STREET 142 FEET MORE OR LESS TO A POINT: THENCE SOUTHWARDLY AND PARALLEL TO FERN STREET 80 FEET MORE OR LESS; THENCE EASTWARDLY 142 FEET AND PARALLEL TO SOUTH STREET TO SAID POINT ON FERN STREET THAT IS 120 FEET MORE OR LESS FROM THE NORTHWESTERN INTERSECTION OF FERN AND SOUTH STREETS.

TRACT II -- COMMENCING AT THE NORTHWESTERN INTERSECTION OF FERN AND SOUTH STREETS; THENCE 80 FEET,
MORE OR LESS NORTHWARDLY ALONG FERN STREET TO A POINT;
THENCE WESTWARDLY 47½ FEET AND PARALLEL TO SOUTH STREET
TO A POINT; THENCE SOUTHWARDLY 80 FEET TO FERN STREET
TO A POINT ON SOUTH STREET; THENCE EASTWARDLY 47½ FEET
ALONG SOUTH STREET TO THE POINT OF BEGINNING.

BE IT RESOLVED, BY THE COUNTY COUNCIL OF HAMILTON COUNTY, TENNESSEE, IN SESSION ASSEMBLED: --

WHEREAS, Part of Lot 23, Loomis Tr., Ward 20, Reeves Tax #54-2-8 and more particularly described as follows:

more or less Northwardly from the Northwestern intersection of Fern Street with South
Street; thence Northwardly 80 feet more or less to a point; thence Westwardly and parallel
to South Street 142 feet more or less to a point; thence Southwardly and parallel to
Fern Street 80 feet more or less; thence Eastwardly 142 feet and parallel to South
Street to said point on Fern Street that is 120 feet more or less from the Northwestern
intersection of Fern and South Streets.

Tract II -- Commencing at the Northwestern intersection of Fern and South Streets; thence 80 feet, more or less Northwardly along Fern Street to a point; thence Westwardly 47½ feet and parallel to South Street to a point; thence Southwardly 80 feet to Fern Street to a point on South Street; thence Eastwardly 47½ feet along South Street to the point of beginning, was purchased by Hamilton County and the City of Chattanooga on account of unpaid taxes; and

WHEREAS, said property has been appraised at a value of \$400.00; and WHEREAS, The Mayor and Commissioners of the City of Chattanooga have approved an offer of Perry Glenwood Norris, Sr. and wife, Lena B. Norris in the amount of \$455.31.

NOW, THEREFORE, BE IT RESOLVED, that the said offer of \$455.31 be approved and the County Judge be authorized to join in a quitclaim deed of conveyance in accordance with the terms of said offer, subject to the redemption laws of the State of Tennessee.

BE IT FURTHER RESOLVED, that Hamilton County and the City of Chattanooga is authorized to proceed with the closing of the transaction and the collection of the consideration and after paying the State its share of the taxes, court costs and expenses of the sale, disburse the balance pro rata, based on the tax rates between the City of Chattanooga and Hamilton County.

BE IT FURTHER RESOLVED, that this Resolution take effect from and after its passage, the public welfare requiring it.

#### $\underline{A} \ \underline{U} \ \underline{G} \ \underline{U} \ \underline{S} \ \underline{T} \qquad \underline{T} \ \underline{E} \ \underline{R} \ \underline{M} \qquad \underline{1} \ \underline{9} \ \underline{7} \ \underline{1}$

RESOLUTION-TITLE-AUTHORITY TO ACCEPT OFFER OF SEBA S. WELCH TO PURCHASE 1.9 ACRES MORE OR LESS ON GRASSHOPPER ROAD, REEVES NO. 3037-1-3 IN THE AMOUNT OF \$250.00.

BE IT RESOLVED, BY THE COUNTY COUNCIL OF HAMILTON COUNTY, TENNESSEE, IN SESSION ASSEMBLED:-

WHEREAS, 1.9 acres, more or less, on Grasshopper Road, Reeves No. 3037-1-3 was purchased by Hamilton County on account of unpaid taxes; and

WHEREAS, the property has been appraised at a value of \$250.00; and WHEREAS, Hamilton County has received an offer of \$250.00 from Seba S. Welch.

NOW, THEREFORE, BE IT RESOLVED, that the said offer of \$250.00 be approved and the County Judge be authorized to execute a quitclaim deed of conveyance in accordance with the terms of said offer, subject to the Redemption Laws of the State of Tennessee.

BE IT FURTHER RESOLVED, that the County Judge is authorized to proceed with the closing of the transaction and the collection of the consideration and after paying the state its share of the taxes, court costs and expenses of the sale, disburse the balance pro rata, based on the tax rate of Hamilton County.

BE IT FURTHER RESOLVED, that this Resolution take effect from and after its passage, the public welfare requiring it.....

/s/ Jack D. Mayfield
MEMBER OF THE COUNTY COUNCIL

RESOLUTION-TITLE-AUTHORITY TO ACCEPT OFFER OF ROY LEE GUNTER AND WIFE, JENNIE TO PURCHASE LOTS 20, 21, 22, AND 23, SIGNAL HILLS SUBDIVISION AS RECORDED IN PLAT BOOK 8, PAGE 5, IN THE REGISTER'S OFFICE OF HAMILTON COUNTY, TENNESSEE, REEVES NO. 1930A-2#3 AND 1930A-2-4 IN THE AMOUNT OF \$400.00.

BE IT RESOLVED, BY THE COUNTY COUNCIL OF HAMILTON COUNTY, TENNESSEE, IN SESSION ASSEMBLED:-

WHEREAS, Lots 20, 21, 22 and 23, Signal Hills Subdivision as recorded in Plat Book 8, Page 5, in the Register's Office of Hamilton County, Tennessee, Reeves No. 1930A-2-3 and 1930A-2-4 was purchased by Hamilton County on account of unpaid taxes; and

WHEREAS, said property has been appraised at a value of \$400.00; and WHEREAS, Hamilton County has received an offer of \$400.00 from Roy Lee Gunter and wife, Jennie.

NOW, THEREFORE, BE IT RESOLVED, that the said offer of \$400.00 be approved and the County Judge be authorized to execute a quitclaim deed of conveyance in accordance with the terms of said offer, subject to the redemption laws of the State of Tennessee.

BE IT FURTHER RESOLVED, that the County Judge is authorized to proceed with the closing of the transaction and the collection of the consideration and after paying the state its share of the taxes, court costs and expenses of the sale, disburse the balance pro rata, based on the tax rate of Hamilton County.

BE IT FURTHER RESOLVED, that this Resolution take effect from and after its passage, the public welfare requiring it.

/s/ Jack D. Mayfield
MEMBER OF THE COUNTY COUNCIL

#### AUGUST TERM 1971

RESOLUTION-TITLE-AUTHORITY TO ACCEPT OFFER OF JENNIE LEE GUNTER TO PURCHASE LOTS 10 AND 11, BLOCK 8, SIGNAL HILLS SUBDIVISION AS RECORDED IN PLAT BOOK 8, PAGE 5, IN THE REGISTER'S OFFICE OF HAMILTON COUNTY, TENNESSEE IN THE AMOUNT OF \$200.00. REEVES NO. 1920-2-6.

BE IT RESOLVED, BY THE COUNTY COUNCIL OF HAMILTON COUNTY, TENNESSEE, IN SESSION ASSEMBLED:-

WHEREAS, Lots 10 and 11, Block 8, Signal Hills Subdivision as recorded in Plat Book 8, Page 5, in the Register's Office of Hamilton County, Tennessee, Reeves No. 1920-2-6, was purchased by Hamilton County on account of unpaid taxes; and

WHEREAS, said property has been appraised at a value of \$200.00; and WHEREAS, Hamilton County has received an offer of \$200.00 from Jennie Lee Gunter.

NOW, THEREFORE, BE IT RESOLVED, that the said offer of \$400.00 be approved and the County Judge be authorized to execute a quitclaim deed of conveyance in accordance with the terms of said offer, subject to the redemption laws of the State of Tennessee.

BE IT FURTHER RESOLVED, that the County Judge is authorized to proceed with the closing of the transaction and the collection of the consideration and after paying the state its share of the taxes, court costs and expenses of the sale, disburse the balance pro rata, based on the tax rate of Hamilton County.

BE IT FURTHER RESOLVED, that this Resolution take effect from and after its passage, the public welfare requiring it.

/s/ Jack D. Mayfield
MEMBER OF THE COUNTY COUNCIL

RESOLUTION-TITLE-AUTHORITY TO ACCEPT OFFER OF MRS.
LUCY F. FORBES TO PURCHASE LOT 7, BLOCK C, WAYNE
COOK SUBDIVISION, LOOKOUT MOUNTAIN LAND CO. #2,
REEVES NO. 507-9-2 AND LOT 3, BLOCK 5, LOOKOUT LAND
CO. #2, REEVES NO. 504-27-13 AS RECORDED IN PLAT
BOOK 3, PAGE 32 IN THE REGISTER'S OFFICE OF HAMILTON
COUNTY, TENNESSEE IN THE AMOUNT OF \$375.00.

BE IT RESOLVED, BY THE COUNTY COUNCIL OF HAMILTON COUNTY, TENNESSEE, IN SESSION ASSEMBLED:-

WHEREAS, Lot 7, Block C, Wayne Cook Subdivision, Lookout Mountain Land Co. #2, Reeves No. 507-9-2 and Lot 2, Block 5, Lookout Land Co. #2, Reeves No. 504-27-13 as recorded in Plat Book 3, Page 32 in the Register's Office of Hamilton County, Tennessee was purchased by Hamilton County and the Town of Lookout Mountain, Tennessee on account of unpaid taxes; and

WHEREAS, said property has been appraised at a value of \$350.00; and WHEREAS, an offer of \$375.00 has been received from Mrs. Lucy F. Forbes.

NOW, THEREFORE, BE IT RESOLVED, that the said offer of \$375.00 be approved and the County Judge be authorized to join in a quitclaim deed of conveyance in accordance with the terms of said offer, subject to the redemption laws of the State of Tennessee.

BE IT FURTHER RESOLVED, that Hamilton County and the Town of Lookout Mountain is authorized to proceed with the closing of the transaction and the collection of the

#### <u>AUGUST TERM 1971</u>

consideration and after paying the State its share of the taxes, court costs and expenses of the sale, disburse the balance pro rata, based on the tax rates between The Town of Lookout Mountain and Hamilton County.

BE IT FURTHER RESOLVED, that this Resolution take effect from and after its passage, the public welfare requiring it.

/s/ Jack D. Mayfield
MEMBER OF THE COUNTY COUNCIL

RESOLUTION-TITLE-AUTHORITY TO ACCEPT OFFER OF JUANITA Z. VAUGHN TO PURCHASE LOTS 4 AND 5, BLOCK 5, LOOKOUT MOUNTAIN LAND CO. ADDITION #2, AS SHOWN IN PLAT BOOK 3, PAGE 32 IN THE REGISTER'S OFFICE OF HAMILTON COUNTY, TENNESSEE, REEVES NO. 504-27-14 & 15 IN THE AMOUNT OF \$150.00.

BE IT RESOLVED, BY THE COUNTY COUNCIL OF HAMILTON COUNTY, TENNESSEE, IN SESSION ASSEMBLED:-

WHEREAS, Lots 4 and 5, Block 5, Lookout Mountain Land Company Addition #2, as shown in Plat Book 3, Page 32 in the Register's Office of Hamilton County, Tennessee, Reeves No. 504-27-14 & 15 was purchased by Hamilton County and the Town of Lookout Mountain on account of unpaid taxes; and

WHEREAS, said property has been appraised at a value of \$150.00; and WHEREAS, an offer has been received in the amount of \$150.00 from Juanita Z. Vaughn.

NOW, THEREFORE, BE IT RESOLVED, that the said offer of \$150.00 be approved and the County Judge be authorized to execute a quitclaim deed of conveyance in accordance with the terms of said offer, subjects to the redemption laws of the State of Tennessee.

BE IT FURTHER RESOLVED, that Hamilton County and the Town of Lookout Mountain is authorized to proceed with the closing of the transaction and the collection of the consideration and after paying the state its share of the taxes, court costs and expenses of the sale, disburse the balance pro rata, based on the tax rates between the Town of Lookout Mountain and Hamilton County.

BE IT FURTHER RESOLVED, that this Resolution take effect from and after its passage, the public welfare requiring it.

/s/ Jack D. Mayfield
MEMBER OF THE COUNTY COUNCIL

RESOLUTION-TITLE-AUTHORITY TO ACCEPT OFFER OF CLYDE W. THOMPSON AND WIFE, PEARL THOMPSON TO PURCHASE LOTS 32, 33, 34, OLMSTEADS SUB. OF MINDEL PARK, WARD 11, BLOCK 2, REEVES TAX #117-9-20, 21-19, AS SHOWN IN PLAT BOOK 6, PAGE 7, IN THE REGISTER'S OFFICE OF HAMILTON COUNTY, TENNESSEE IN THE AMOUNT OF \$812.85.

BE IT RESOLVED, BY THE COUNTY COUNCIL OF HAMILTON COUNTY, TENNESSEE, IN SESSION ASSEMBLED:-

WHEREAS, Lots 32, 33, 34, Olmsteads Sub. of Mindel Park, Ward 11, Block 2, Reeves Tax #117-9-20, 21-19, as shown in Plat Book 6, Page 7, in the Register's Office of Hamilton County, Tennessee was purchased by Hamilton County and the City of Chattanooga on account of unpaid taxes; and

#### AUGUST TERM 1971

WHEREAS, said property has been appraised at a value of \$450.00; and WHEREAS, The Mayor and Commissioners of the City of Chattanooga have approved an offer of \$812.85 from Clyde W.Thompson and wife, Pearl Thompson.

NOW, THEREFORE, BE IT RESOLVED, that the said offer of \$812.85 be approved and the County Judge be authorized to join in a quitclaim deed of conveyance in accordance with the terms of said offer, subject to the redemption laws of the State of Tennessee.

BE IT FURTHER RESOLVED, that Hamilton County and the City of Chattanooga is authorized to proceed with the closing of the transaction and the collection of the consideration and after paying the State its share of the taxes, court costs and expenses of the sale, disburse the balance pro rata, based on the tax rates between the City of Chattanooga and Hamilton County.

BE IT FURTHER RESOLVED, that this Resolution take effect from and after its passage, the public welfare requiring it.

/s/ Jack D. Mayfield
MEMBER OF THE COUNTY COUNCIL

RESOLUTION-TITLE-AUTHORITY TO ACCEPT OFFER OF NATHAN E. TAYLOR AND WIFE, CAROLYN DIANE TAYLOR TO PURCHASE LOT 180, WARD 13, CEDAR HILLS MONTAGUE SUBDIVISION, REEVES TAX #168-6-6, AS SHOWN IN PLAT BOOK 6, PAGE 54, IN THE REGISTER'S OFFICE OF HAMILTON COUNTY, TENNESSEE IN THE AMOUNT OF \$351.00.

BE IT RESOLVED, BY THE COUNTY COUNCIL OF HAMILTON COUNTY, TENNESSEE, IN SESSION ASSEMBLED: -

WHEREAS, Lot 180, Ward 13, Cedar Hills Montague Subdivision, Reeves Tax #168-6-6, as shown in Plat Book 6, Page 54, in the Register's Office of Hamilton County, Tennessee was purchased by Hamilton County and the City of Chattanooga on account of unpaid taxes; and

WHEREAS, said property has been appraised at a value of \$200.00; and WHEREAS, The Mayor and Commissioners of the City of Chattanooga have approved an offer of \$351.00 from Nathan E. Taylor and wife, Carolyn Diane Taylor.

NOW, THEREFORE, BE IT RESOLVED, that the said offer of \$351.00 be approved and the county Judge be authorized to join in a quitclaim deed of conveyance in accordance with the terms of said offer, subject to the redemption laws of the state of Tennessee.

BE IT FURTHER RESOLVED, that Hamilton County and the City of Chattanooga is authorized to proceed with the closing of the transaction and the collection of the consideration and after paying the State its share of the taxes, court costs and expenses of the sale, disburse the balance pro rata, based on the tax rates between the City of Chattanooga and Hamilton County.

BE IT FURTHER RESOLVED, that this Resolution take effect from and after its passage, the public welfare requiring it.

/s/ Jack D. Mayfield
MEMBER OF THE COUNTY COUNCIL

### 

RESOLUTION-TITLE-AUTHORITY TO ACCEPT OFFER OF CLARENCE QUARTERMAN AND WIFE, FRANCES QUARTERMAN TO PURCHASE LOT 17, BLOCK 13, WARD 19, ARLINGTON PLACE, REEVES TAX NO. 178-25-16, AS SHOWN IN PLAT BOOK 4, PAGE 2, IN THE REGISTER'S OFFICE OF HAMILTON COUNTY, TENNESSEE IN THE AMOUNT OF \$300.00.

BE IT RESOLVED, BY THE COUNTY COUNCIL OF HAMILTON COUNTY, TENNESSEE, IN SESSION ASSEMBLED:-

WHEREAS, Lot 17, Block 13, Ward 19, Arlington Place, Reeves Tax No. 178-25-16, as shown in Plat Book 4, Page 2, in the Register's Office of Hamilton County, Tennessee was purchased by Hamilton County and the City of Chattanooga on account of unpaid taxes; and

WHEREAS, said property has been appraised at a value of \$300.00; and

WHEREAS, The Mayor and Commissioners of the City of Chattanooga have approved
an offer of \$300.00 from Clarence Quarterman and wife, Frances Quarterman.

NOW, THEREFORE, BE IT RESOLVED, that the said offer of \$300.00 be approved and the County Judge be authorized to join in a quitclaim deed of conveyance in accordance with the terms of said offer, subject to the redemption laws of the State of Tennessee.

BE IT FURTHER RESOLVED, that Hamilton County and the City of Chattanooga is authorized to proceed with the closing of the transaction and the collection of the consideration and after paying the State its share of the taxes, court costs and expenses of the sale, disburse the balance pro rata, based on the tax rates between the City of Chattanooga and Hamilton County.

BE IT FURTHER RESOLVED, that this Resolution take effect from and after its passage, the public welfare requiring it.

/s/ Jack D. Mayfield MEMBER OF THE COUNTY COUNCIL

RESOLUTION-TITLE-AUTHORITY TO ACCEPT OFFER OF RON A. MURPHY AND WIFE, KAGE MURPHY TO PURCHASE LOT 4, BLOCK 2, WARD 19, ARLINGTON PLAN, REEVES TAX #172-3-4, AS SHOWN IN PLAT BOOK 4, PAGE 5, IN THE REGISTER'S OFFICE OF HAMILTON COUNTY, TENNESSEE IN THE AMOUNT OF \$61.00.

BE IT RESOLVED, BY THE COUNTY COUNCIL OF HAMILTON COUNTY, TENNESSEE, IN SESSION ASSEMBLED:-

WHEREAS, Lot 4, Block 2, Ward 19, Arlington Plan, Reeves Tax #172-3-4, as shown in Plat Book 4, Page 5, in the Register's Office of Hamilton County, Tennessee was purchased by Hamilton County and the City of Chattanooga on account of unpaid taxes; and

WHEREAS, said property has been appraised at a value of \$50.00; and

WHEREAS, The Mayor and Commissioners of the City of Chattanooga have approved an offer of \$61.00 from Ron A. Murphy and wife, Kage Murphy.

NOW, THEREFORE, BE IT RESOLVED, that the said offer of \$61.00 be approved and the County Judge be authorized to join in a quitclaim deed of conveyance in accordance with the terms of said offer, subject to the redemption laws of the State of Tennessee.

BE IT FURTHER RESOLVED, that Hamilton County and the City of Chattanooga is a control of the closing of the transaction and the collection of the

1960) for the Arman Community of the first and Arman for the community of the first of the first of the first of the first of the first of the first of the first of the first of the first of the first of the first of the first of the first of the first of the first of the first of the first of the first of the first of the first of the first of the first of the first of the first of the first of the first of the first of the first of the first of the first of the first of the first of the first of the first of the first of the first of the first of the first of the first of the first of the first of the first of the first of the first of the first of the first of the first of the first of the first of the first of the first of the first of the first of the first of the first of the first of the first of the first of the first of the first of the first of the first of the first of the first of the first of the first of the first of the first of the first of the first of the first of the first of the first of the first of the first of the first of the first of the first of the first of the first of the first of the first of the first of the first of the first of the first of the first of the first of the first of the first of the first of the first of the first of the first of the first of the first of the first of the first of the first of the first of the first of the first of the first of the first of the first of the first of the first of the first of the first of the first of the first of the first of the first of the first of the first of the first of the first of the first of the first of the first of the first of the first of the first of the first of the first of the first of the first of the first of the first of the first of the first of the first of the first of the first of the first of the first of the first of the first of the first of the first of the first of the first of the first of the first of the first of the first of the first of the first of the first of the first of the first of the first

consideration and after paying the State its share of the taxes, court costs and expenses of the sale, disburse the balance pro rata, based on the tax rates between the City of Chattanooga and Hamilton County.

BE IT FURTHER RESOLVED, that this Resolution take effect from and after its passage, the public welfare requiring it.

/s/ Jack D. Mayfield
MEMBER OF THE COUNTY COUNCIL

RESOLUTION-TITLE-AUTHORITY TO ACCEPT OFFER OF DR. J. P. HOOVER TO PURCHASE LOT N. 5 OF 17, BLOCK 3, WARD 13, CURTIS SUBDIVISION, REEVES TAX #127-14-9 AS SHOWN IN PLAT BOOK 2, PAGE 12, IN THE REGISTER'S OFFICE OF HAMILTON COUNTY, TENNESSEE IN THE AMOUNT OF \$656.00.

BE IT RESOLVED, BY THE COUNTY COUNCIL OF HAMILTON COUNTY, TENNESSEE, IN SESSION ASSEMBLED:-

WHEREAS, Lot N. 5 of 17, Block 3, Ward 13, Curtis Subdivision, Reeves Tax #127-14-9 as shown in Plat Book 2, Page 12, in the Register's Office of Hamilton County, Tennessee was purchased by Hamilton County and the City of Chattanooga on account of unpaid taxes; and

WHEREAS, said property has been appraised at a value of \$100.00; and WHEREAS, The Mayor and Commissioners of the City of Chattanooga have approved an offer of \$656.00 from Dr. J. P. Hoover.

NOW, THEREFORE, BE IT RESOLVED, that the said offer of \$656.00 be approved and the County Judge be authorized to join in a quitclaim deed of conveyance in accordance with the terms of said offer, subject to the redemption laws of the State of Tennessee.

BE IT FURTHER RESOLVED, that Hamilton County and the City of Chattanooga is authorized to proceed with the closing of the transaction and the collection of the consideration and after paying the State its share of the taxes, court costs and expenses of the sale, disburse the balance pro rata, based on the tax rates between the City of Chattanooga and Hamilton County.

, BE IT FURTHER RESOLVED, that this Resolution take effect from and after its passage, the public welfare requiring it.

/s/ Jack D. Mayfield
MEMBER OF THE COUNTY COUNCIL

RESOLUTION-TITLE-AUTHORITY TO ACCEPT OFFER OF ALGIE M.
JOHNSON AND WIFE, CAROLYN L. JOHNSON, AND W. C. WHITE
AND WIFE, LINDA F. WHITE TO PURCHASE LOT N34 OF 57,
\$15 OF 57: N35 W106 OF 58, WARD 18, WARD-BATES-BRADFORD
SUBDIVISION, REEVES TAX #181-6-18, AS SHOWN IN PLAT
BOOK 8, PAGE 51, IN THE REGISTER'S OFFICE OF HAMILTON
COUNTY, TENNESSEE IN THE AMOUNT OF \$100.00.

BE IT RESOLVED, BY THE COUNTY COUNCIL OF HAMILTON COUNTY, TENNESSEE, IN SESSION ASSEMBLED:-

WHEREAS, Lot N34 of 57, S15 of 57; N35 W106 of 58, Ward 18, Ward-Bates-Bradford Subdivision, Reeves Tax #181-6-18, as shown Plat Book 8, Page 51, in the Register's Office of Hamilton County, Tennessee was purchased by Hamilton County and the City of

#### $\underline{A} \ \underline{U} \ \underline{G} \ \underline{U} \ \underline{S} \ \underline{T} \qquad \underline{T} \ \underline{E} \ \underline{R} \ \underline{M} \qquad \underline{1} \ \underline{9} \ \underline{7} \ \underline{1}$

Cgattanooga on account of unpaid taxes; and

WHEREAS, said property has been appraised at a value of \$100.00; and WHEREAS, The Mayor and Commissioners of the City of Chattanooga have approved an offer of \$100.00 from Algie M. Johnson and wife, Carolyn L. Johnson, and W. C.White and wife, Linda F.White.

NOW, THEREFORE, BE IT RESOLVED, that the said offer of \$100.00 be approved and the County Judge be authorized to join in a quitclaim deed of conveyance in accordance with the terms of said offer, subject to the redemption laws of the State of Tennessee.

BE IT FURTHER RESOLVED, that Hamilton County and the City of Chattanooga is authorized to proceed with the closing of the transaction and the collection of the consideration and after paying the State its share of the taxes, court costs and expenses of the sale, disburse the balance pro rata, based on the tax rates between the City of Chattanooga and Hamilton County.

BE IT FURTHER RESOLVED, that this Resolution take effect from and after its passage, the public welfare requiring it.

/s/ Jack D. Mayfield
MEMBER OF THE COUNTY COUNCIL

RESOLUTION-TITLE-AUTHORITY TO ACCEPT OFFER OF JAMES B. WILLIAMS AND WIFE, ALICE R. WILLIAMS, AND JAMES H. DILL, SR., AND WIFE, BETTY M. DILL TO PURCHASE LOTS 6 AND 26, BLOCK B, RIDGELAND TERRACE, WARD 13, AS SHOWN IN PLAT BOOK 12, PAGE 17, IN THE REGISTER'S OFFICE OF HAMILTON COUNTY, TENNESSEE IN THE AMOUNT OF \$150.00.

BE IT RESOLVED, BY THE COUNTY COUNCIL OF HAMILTON COUNTY, TENNESSEE, IN SESSION ASSEMBLED:-

WHEREAS, Lots 6 and 26, Block B, Ridgeland Terrace, Ward 13, as shown in Plat Book 12, Page 17, in the Register's Office of Hamilton County, Tennessee was purchased by Hamilton County and the City of Chattanooga on account of unpaid taxes; and

WHEREAS, said property has been appraised at a value of \$150.00; and

WHEREAS, The Mayor and Commissioners of the City of Chattanooga have approved an offer of \$150.00 from James B.Williams and wife, Alice R. Williams, and James H. Dill, Sr., and wife, Betty M. Dill.

NOW, THEREFORE, BE IT RESOLVED, that the said offer of \$150.00 be approved and the County Judge be authorized to join in a quitclaim deed of conveyance in accordance with the terms of said offer, subject to the redemption laws of the State of Tennessee.

BE IT FURTHER RESOLVED, that Hamilton County and the City of Chattanooga is authorized to proceed with the closing of the transaction and the collection of the consideration and after paying the State its share of the taxes, court costs and expenses of the sale, disburse the balance pro rata, based on the tax rates between the City of Chattanooga and Hamilton County.

BE IT FURTHER RESOLVED, that this Resolution take effect from and after its passage, the public welfare requiring it.

/s/ Jack D. Mayfield
MEMBER OF THE COUNTY COUNCIL

#### <u>AUGUST TERM 1971</u>

RESOLUTION-TITLE-AUTHORITY TO ACCEPT OFFER OF DR.

J. P. HOOVER TO PURCHASE LOTS 8, 9, 10, BLOCK 11,

WARD 11, OLMSTEAD SUBDIVISION OF MINDEL PARK,

REEVES TAX #117-22-8, 9, 10, AS SHOWN IN PLAT BOOK
6, PAGE 7, IN THE REGISTER'S OFFICE OF HAMILTON

COUNTY, TENNESSEE IN THE AMOUNT OF \$311.00.

BE IT RESOLVED, BY THE COUNTY COUNCIL OF HAMILTON COUNTY, TENNESSEE, IN SESSION ASSEMBLED:-

WHEREAS, Lots 8, 9, 10, Block 11, Ward 11, Olmstead Subdivision of Mindel Park,
Reeves Tax #117-22-8, 9, 10, as shown in Plat Book 6, Page 7, in the Register's Office
of Hamilton County, Tennessee was purchased by Hamilton County and the City of Chattanoog a
on account of unpaid taxes; and

WHEREAS, said property has been appraised at a value of \$300.00; and
WHEREAS, The Mayor and Commissioners of the City of Chattanooga have approved
an offer of \$311.00 from Dr. J. P. Hoover.

NOW, THEREFORE, BE IT RESOLVED, that the said offer of \$311.00 be approved and the County Judge be authorized to join in a quitclaim deed of conveyance in accordance with the terms of said offer, subject to the redemption laws of the State of Tennessee.

BE IT FURTHER RESOLVED, that Hamilton County and the City of Chattanooga is authorized to proceed with the closing of the transaction and the collection of the consideration and after paying the State its share of the taxes, court costs and expenses of the sale, disburse the balance pro rata, based on the tax rates between the City of Chattanooga and Hamilton County.

BE IT FURTHER RESOLVED, that this Resolution take effect from and after its passage, the public welfare requiring it.

/s/ Jack D. Mayfield
MEMBER OF THE COUNTY COUNCIL

RESOLUTION-TITLE-AUTHORITY TO ACCEPT OFFER OF DR.

J. P. HOOVER TO PURCHASE LOT 21, BLOCK 7, WARD 11,

OLMSTEADS SUBDIVISION OF MINDEL PARK, REEVES TAX

#117-23-32, AS SHOWN IN PLAT BOOK 6, PAGE 7, IN THE

REGISTER'S OFFICE OF HAMILTON COUNTY, TENNESSEE IN

THE AMOUNT OF \$111.00.

BE IT RESOLVED, BY THE COUNTY COUNCIL OF HAMILTON COUNTY, TENNESSEE, IN SESSION ASSEMBLED:-

WHEREAS, Lot 21, Block 7, Ward 11, Olmsteads Subdivision of Mindel Park, Reeves
Tax #117-23-32, as shown in Plat Book 6, Page 7, in the Register's Office of Hamilton
County, Tennessee was purchased by Hamilton County and the City of Chattanooga on account
of unpaid taxes; and

WHEREAS, said property has been appraised at a value of \$100.00; and WHEREAS, The Mayor and Commissioners of the City of Chattanooga have approved an offer of \$111.00 from Dr. J. P. Hoover.

NOW, THEREFORE, BE IT RESOLVED, that the said offer of \$111.00 be approved and the County Judge be authorized to join in a quitclaim deed of conveyance in accordance with the terms of said offer, subject to the redemption laws of the State of Tennessee.

### $\underline{\mathbf{A}} \ \underline{\mathbf{U}} \ \underline{\mathbf{G}} \ \underline{\mathbf{U}} \ \underline{\mathbf{S}} \ \underline{\mathbf{T}} \qquad \underline{\mathbf{T}} \ \underline{\mathbf{E}} \ \underline{\mathbf{R}} \ \underline{\mathbf{M}} \qquad \underline{\mathbf{1}} \ \underline{\mathbf{9}} \ \underline{\mathbf{7}} \ \underline{\mathbf{1}}$

BE IT FURTHER RESOLVED, that Hamilton County and the City of Chattanooga is authorized to proceed with the closing of the transaction and the collection of the consideration and after paying the State its share of the taxes, court costs and expenses of the sale, disburse the balance pro rata, based on the tax rates between the City of Chattanooga and Hamilton County.

BE IT FURTHER RESOLVED, that this Resolution take effect from and after its passage, the public welfare requiring it.

/s/ Jack D. Mayfield
'MEMBER OF THE COUNTY COUNCIL

RESOLUTION-TITLE-AUTHORITY TO ACCEPT OFFER OF

J. W.HONEYCUTT TO PURCHASE LOT 10, BLOCK 1,

WARD 13, DESABLA ADDITION, REEVES TAX #160-11-1,

AS SHOWN IN PLAT BOOK 6, PAGE 66, IN THE REGISTER'S

OFFICE OF HAMILTON COUNTY, TENNESSEE, IN THE AMOUNT

OF \$125.00.

BE IT RESOLVED, BY THE COUNTY COUNCIL OF HAMILTON COUNTY, TENNESSEE, IN SESSION ASSEMBLED:-

WHEREAS, Lot 10, Block 1, Ward 13, Desabla Addition, Reeves Tax #160-11-1, as shown in Plat Book 6, Page 66, in the Register's Office of Hamilton County, Tennessee was purchased by Hamilton County and the City of Chattanooga on account of unpaid taxes; and

WHEREAS, said property has been appraised at a value of \$100.00; and

WHEREAS, The Mayor and Commissioners of the City of Chattanooga have approved an offer of \$125.00 from J. W. Honeycutt.

NOW, THEREFORE, BE IT RESOLVED, that the said offer of \$125.00 be approved and the County Judge be authorized to join in a quitclaim deed of conveyance in accordance with the terms of said offer, subject to the redemption laws of the State of Tennessee.

BE IT FURTHER RESOLVED, that Hamilton County and the City of Chattanooga is authorized to proceed with the closing of the transaction and the collection of the consideration and after paying the State its share of the taxes, court costs and expenses of the sale, disburse the balance pro rata, based on the tax rates between the City of Chattanooga and Hamilton County.

BE IT FURTHER RESOLVED, that this Resolution take effect from and after its passage, the public welfare requiring it.

/s/ Jack D. Mayfield
MEMBER OF THE COUNTY COUNCIL

RESOLUTION-TITLE-AUTHORITY TO ACCEPT OFFER OF LEONARD DEFOREST ARNOLD AND WIFE, VIRGINIA ARMSTRONG ARNOLD, AND L. D. ARNOLD, TRUSTEE, TO PURCHASE LOT 77, WARD 13, RUOFFS #2 ADDITION, REEVES TAX #142-12-1, AS SHOWN IN PLAT BOOK 6, PAGE 57, IN THE REGISTER'S OFFICE OF HAMILTON COUNTY, TENNESSEE IN THE AMOUNT OF \$500.00.

BE IT RESOLVED, BY THE COUNTY COUNCIL OF HAMILTON COUNTY, TENNESSEE, IN SESSION ASSEMBLED:-

WHEREAS, Lot 77, Ward 13, Ruoffs #2 Addition, Reeves Tax #142-12-1, as shown in Plat Book 6, Page 57, in the Register's Office of Hamilton County, Tennessee was purchased by Hamilton County and the City of Chattanooga on account of unpaid taxes; and

WHEREAS, said property has been appraised at a value of \$500.00; and

WHEREAS, The Mayor and Commissioners of the City of Chattanooga have approved

an offer of \$500.00 from Leonard DeForest Arnold and wife, Virginia Armstrong Arnold,

and L. D.Arnold Trustee.

NOW, THEREFORE, BE IT RESOLVED, that the said offer of \$500.00 be approved and the County Judge be authorized to join in a quitclaim deed of conveyance in accordance with the terms of said offer, subject to the redemption laws of the State of Tennessee.

BE IT FURTHER RESOLVED, that Hamilton County and the City of Chattanooga is authorized to proceed with the closing of the transaction and the collection of the consideration and after paying the State its share of the taxes, court costs and expenses of the sale, disburse the balance pro rata, based on the tax rates between the City of Chattanooga and Hamilton County.

BE IT FURTHER RESOLVED, that this Resolution take effect from and after its passage, the public welfare requiring it.

/s/ Jack D. Mayfield
MEMBER OF THE COUNTY COUNCIL

RESOLUTION-TITLE-AUTHORITY TO ACCEPT OFFER OF CHARLES W. BRANDON TO PURCHASE LOTS 10 AND 11, THURMANS SUBDIVISION, WARD 18, REEVES TAX #182-4-5 AND #182-4-6, AS SHOWN IN PLAT BOOK 3, PAGE 29, IN THE REGISTER'S OFFICE OF HAMILTON COUNTY, TENNESSEE IN THE AMOUNT OF \$110.00.

BE IT RESOLVED, BY THE COUNTY COUNCIL OF HAMILTON COUNTY, TENNESSEE, IN SESSION ASSEMBLED:-

WHEREAS, Lots 10 and 11, Thurmans Subdivision, Ward 18, Reeves Tax #182-4-5 and #182-4-6, as shown in Plat Book 3, Page 29, in the Register's Office of Hamilton County, Tennessee was purchased by HamiltonCounty and the City of Chattanooga on account of unpaid taxes; and

WHEREAS, the property has been appraised at a value of \$100.00; and WHEREAS, The Mayor and Commissioners of the City of Chattanooga have approved an offer of \$110.00 from Charles W.Brandon.

NOW, THEREFORE, BE IT RESOLVED, that the said offer of \$110.00 be approved and the County Judge be authorized to join in a quitclaim deed of conveyance in accordance with the terms of said offer, subject to the redemption laws of the State of Tennessee.

BE IT FURTHER RESOLVED, that Hamilton County and the City of Chattanooga is authorized to proceed with the closing of the transaction and the collection of the consideration and after paying the State its share of the taxes, court costs and expenses of the sale, disburse the balance pro rata, based on the tax rates between the City of Chattanooga and Hamilton County.

BE IT FURTHER RESOLVED, that this Resolution take effect from and after its passage, the public welfare requiring it.

/s/ Jack D. Mayfield
MEMBER OF THE COUNTY COUNCIL

#### 

RESOLUTION-TITLE-AUTHORITY TO ACCEPT OFFER OF JOHN C. ELLIS TO PURCHASE LOT. S50. of A, WARD 13, CEDAR HILLS NO. 2, REEVES TAX #168-14-5, AS SHOWN IN PLAT BOOK 6, PAGE 19, IN THE REGISTER'S OFFICE OF HAMILTON COUNTY, TENNESSEE WHICH IS MORE PARTICULARLY DESCRIBED AS FOLLOWS: BEGINNING AT A POINT ON THE EAST LINE OF AVENUE "N" (FORMERLY STONE STREET) 100 FEET NORTH OF EAST 48TH STREET (FORMERLY 21ST STREET) THENCE NORTH-WARDLY AND ALONG THE EAST LINE OF AVENUE "N" A DISTANCE OF 50 FEET, THENCE EASTWARDLY AND PARALLEL WITH EAST 48TH STREET A DISTANCE OF 140 FEET TO THE WEST LINE OF A PUBLIC ALLEY, THENCE SOUTHWARDLY AND ALONG THE WEST LINE OF SAID PUBLIC ALLEY, A DISTANCE OF 50 FEET, THENCE WESTWARDLY AND PARALLEL TO EAST 48TH STREET A DISTANCE OF 140 FEET TO THE BEGINNING. AND BEING THE SOUTH 50 FEET OF THE SOUTH 100 FEET OF A TRACT OF GROUND HERETOFORE CONVEYED BY C. F. FROST AND HUSBAND TO V. A. AVAKIAN BY DEED REGISTERED IN BOOK "F", VOL. 18, PAGE 208, IN THE REGISTER'S OFFICE OF HAMILTON COUNTY, TENNESSEE, IN THE AMOUNT OF \$252.00.

BE IT RESOLVED, BY THE COUNTY COUNCIL OF HAMILTON COUNTY, TENNESSEE, IN SESSION ASSEMBLED:--

WHEREAS, Lot S50 of A, Ward 13, Cedar Hills No. 2, Reeves Tax #168-14-5, as shown in Plat Book 6, Page 19, in the Register's Office of Hamilton County, Tennessee which is more particularly described as follows: Beginning at a point on the East line of Avenue "N" (formerly Stone Street) 100 feet north of East 48th Street (formerly 21st Street) thence Northwardly and along the East line of Avenue "N" a distance of 50 feet, thence Eastwardly and parallel with East 48th Street a distance of 140 feet to the West line of a public alley, thence Southwardly and along the West line of said public alley, a distance of 50 feet, thence Westwardly and parallel to East 48th Street a distance of 140 feet to the beginning. And being the South 50 feet of the South 100 feet of a tract of ground heretofore conveyed by C. F. Frost and husband to V. A. Avakian by deed registered in book "F", Vol. 18, page 208 in the Register's Office of Hamilton County, Tennessee, was purchased by Hamilton County and the City of Chattanooga on account of unpaid taxes; and

WHEREAS, said property has been appraised at a value of \$100.00; and WHEREAS, The Mayor and Commissioners of the City of Chattanooga have approved an offer of \$252.00 from John C. Ellis.

NOW, THEREFORE, BE IT RESOLVED, that the said offer of \$252.00 be approved and the County Judge be authorized to join in a quitclaim deed of conveyance in accordance with the terms of said offer, subject to the redemption laws of the State of Tennessee.

BE IT FURTHER RESOLVED, that Hamilton County and the City of Chattanooga is authorized to proceed with the closing of the transaction and the collection of the consideration and after paying the State its share of the taxes, court costs and expenses of the sale, disburse the balance pro rata, based on the tax rates between the City of Chattanooga and Hamilton County.

BE IT FURTHER RESOLVED, That this Resolution take effect from and after its passage, the public welfare requiring it.

and the second second

/s/ Jack D. Mayfield
MEMBER OF THE COUNTY COUNCIL

#### 

RESOLUTION-TITLE-AUTHORITY TO ACCEPT OFFER OF DR.

J. P. HOOVER TO PURCHASE LOT 23, WARD 11, FAIRFIELDS' SUBDIVISION OF PART OF BROCK FARM, REEVES TAX #11815-6, AS SHOWN'IN PLAT BOOK 6, PAGE 38, IN THE REGISTER'S OFFICE OF HAMILTON COUNTY, TENNESSEE IN THE AMOUNT OF \$256.00.

BE IT RESOLVED, BY THE COUNTY COUNCIL OF HAMILTON COUNTY, TENNESSEE, IN SESSION ASSEMBLED:-

WHEREAS, Lot 23, Ward 11, Fairfields' Subdivision of Part of Brock Farm,

Reeves Tax #118-15-6, as shown in Plat Book 6, Page 38, in the Register's Office of

Hamilton County, Tennessee, was purchased by Hamilton County and the City of Chattanooga

on account of unpaid taxes; and

WHEREAS, said property has been appraised at a value of \$100.00; and WHEREAS, The Mayor and Commissioners of the City of Chattanooga have approved an offer of \$256.00 from Dr. J. P. Hoover.

NOW, THEREFORE, BE IT RESOLVED, that the said offer of \$256.00 be approved and the County Judge be authorized to join in a quitclaim deed of conveyance in accordance with the terms of said offer, subject to the redemption laws of the State of Tennessee.

BE IT FURTHER RESOLVED, that Hamilton County and the City of Chattanooga is authorized to proceed with the closing of the transaction and the collection of the consideration and after paying the State its share of the taxes, court costs and expenses of the sale, disburse the balance pro rata, based on the tax rates between the City of Chattanooga and Hamilton County.

BE IT FURTHER RESOLVED, that this Resolution take effect from and after its passage, the public welfare requiring it.

/s/ Jack D. Mayfield
MEMBER OF THE COUNTY COUNCIL

RESOLUTION-TITLE-AUTHORITY TO ACCEPT OFFER OF BOB GEORGE, INC. TO PURCHASE LOT WEST PART OF 50, WARD 18, WARD-BATES-BRADFORD SUBDIVISION, REEVES TAX NO. 181-6-17, AS SHOWN IN PLAT BOOK 8, PAGE 51, IN THE REGISTER'S OFFICE OF HAMILTON COUNTY, TENNESSEE IN THE AMOUNT OF \$60.50.

BE IT RESOLVED, BY THE COUNTY COUNCIL OF HAMILTON COUNTY, TENNESSEE, IN SESSION ASSEMBLED:-

WHEREAS, Lot West Part of 50, Ward 18, Ward-Bates-Bradford Subdivision Reeves
Tax No. 181-6-17, as shown in Plat Book 8, Page 51, in the Register's Office of Hamilton
County, Tennessee, was purchased by Hamilton County and the City of Chattanooga on account
of unpaid taxes; and

WHEREAS, said property has been appraised at a value of \$50.00; and WHEREAS, The Mayor and Commissioners of the City of Chattanooga have approved an offer of \$60.50 from Bob George, Inc.

NOW, THEREFORE, BE IT RESOLVED, that the said offer of \$60.50 be approved and the County Judge be authorized to join in a quitclaim deed of conveyance in accordance with the terms of said offer, subject to the redemption laws of the State of Tennessee.

#### <u>AUGUST TERM 1971</u>

BE IT FURTHER RESOLVED, that Hamilton County and the City of Chattanooga is authorized to proceed with the closing of the transaction and the collection of the consideration and after paying the State its share of the taxes, court costs and expenses of the sale, disburse the balance pro rata, based on the tax rates between the City of Chattanooga and Hamilton County.

BE IT FURTHER RESOLVED, that this Resolution take effect from and after its passage, the public welfare requiring it.

/s/ Jack D. Mayfield
MEMBER OF THE COUNTY COUNCIL

ON MOTION of Councilman Mayfield, seconded by Councilman Wilson, the foregoing twenty-three (23) Resolutions were unanimously Adopted on a Roll Call vote, with the following members of the County Council being present and voting "Aye": Councilman Long, Councilman Mayfield, Councilman Newell, Councilman Wilson and Judge Frost. Total present-5. Absent-0.

RESOLUTION-TITLE-TO DECLARE WEST FREEDOM CIRCLE, MIDDLE ROAD, EAST FREEDOM CIRCLE, AND FRIENDLY COURT DISTRICT ROADS.

BE IT RESOLVED, BY THE COUNTY COUNCIL OF HAMILTON COUNTY, TENNESSEE, IN SESSION ASSEMBLED:-

THAT, West Freedom Circle extending from Pine Ridge Road in a southerly direction 0.05 of a mile to Middle Road; that Middle Road extending from West Freedom Circle in a southerly direction 0.28 of a mile to East Freedom Circle; that East Freedom Circle extending from Middle Road in an easterly and southerly direction 0.31 of a mile back to Middle Road; and that Friendly Court extending from East Freedom Circle in a westerly direction 0.04 of a mile to a turn-around, be declared district roads 2nd Class.

The above named roads are in the 2nd Civil District, in Unit #1 of Maplewood Heights Subdivision, all have a 50' R/W except Friendly Court which has a 40' R/W, have a 4" stone base, a 2" plant mix pavement with asphalt curbs and were built by Stein Construction Company for the developer: Chamberlain Company.

BE IT FURTHER RESOLVED, That this Resolution take effect from and after its passage, the public welfare requiring it.

/s/ Bob Long
MEMBER OF THE COUNTY COUNCIL

ON MOTION of Councilman Long, seconded by Councilman Wilson, the foregoing Resolution was unanimously Adopted by Acclamation. Total present-5. Absent-0.

RESOLUTION-TITLE-TO DECLARE BAY HILL DRIVE, SEQUOYAH TERRACE AND JOSEPH TERRACE DISTRICT ROADS.

BE IT RESOLVED, BY THE COUNTY COUNCIL OF HAMILTON COUNTY, TENNESSEE, IN SESSION ASSEMBLED:-

THAT, Bay Hill Drive extending from Freeling Varner Road in an easterly and

#### AUGUST TERM 1971

southerly direction 0.29 of a mile to Joseph Terrace; that <u>Sequoyah Terrace</u> extending from Freeling Varner Road in a northeasterly direction 0.13 of a mile to Bay Hill Drive; and that <u>Joseph Terrace</u> extending from Freeling Varner Road in a northeasterly direction 0.11 of a mile to Bay Hill Drive, be declared district roads 2nd Class.

The above named roads are in the 3rd Civil District, in Unit #2 of Sequoyah Hills Subdivision, have a 50' R/W, a 4" stone base, a 2" plant mix pavement with asphalt curbs and were built by Brown Brothers Construction Company for the developer: Mr. Joe L. Rogers.

BE IT FURTHER RESOLVED, That this Resolution take effect from and after its passage, the public welfare requiring it.

/s/ Luke Wilson
MEMBER OF THE COUNTY COUNCIL

ON MOTION of Councilman Wilson, seconded by Councilman Newell, the foregoing Resolution was unanimously Adopted by Acclamation. Total present-5. Absent-0.

RESOLUTION-TITLE-TO REQUIRE PERMITS AND POSTING OF BONDS THROUGH THE COUNTY ENGINEER'S OFFICE BY ALL PERSONS, FIRMS, OR CORPORATIONS PRIOR TO ANY EXCAVATIONS BEING MADE IN A COUNTY ROAD: TO PROVIDE SPECIFICATIONS AND REGULATIONS FOR REPAIRS: TO PROVIDE FOR FORFEITURE OF BOND: AND TO PROVIDE FOR PROPER SAFEGUARDS FOR THE PUBLIC.

BE IT RESOLVED, BY THE COUNTY COUNCIL OF HAMILTON COUNTY, TENNESSEE, IN SESSION ASSEMBLED:--

THAT a permit shall be required from the County Engineer for each excavation in a County road before the work is commenced, and a sufficient bond posted as required by the County Engineer. Notice of such work shall be given the County Engineer's Office within forty-eight (48) hours of the time the work will be done. All permits shall be kept at the place of excavation while the work is being done and exhibited whenever called for by any person having an authority to examine the same. There shall be no more than one-half the width of any road opened or obstructed at any one time; tunneling shall not be allowed and no authorized underground construction shall be injured or interfered with. All portions of the road and shoulder excavated shall be put in as good condition as before excavation was made. The trench or excavation within the roads and shoulder areas shall be backfilled with 33-P crushed stone and thoroughly tamped within 48 hours, weather and time permitting, after making the connection or repairs. When an excavation is made in any paved road, where it is necessary to remove the paving, the person, firm or corporation to whom the permit was issued for such excavation shall leave a written notice with the County Engineer's Office and said notice shall state that the excavation has been properly filled, tamped and is ready for repaving. Whenever any person, firm or corporation making any excavation in a road fails to refill, in the proper manner as required by this Resolution, or fails to maintain the same for a period of one (1) year, then the County Engineer shall cause the work to be done and the cost thereof shall be charged against the person, firm or corporation to whom the permit was issued. If such

#### W. R. (BILL) NOBLES, TRUSTEE

HAMILTON COUNTY, TENNESSEE

ROOM 110 COURT HOUSE

June

19671

CHATTANOOGA, TENNESSEE 37402

REPORT FOR MONTH OF_

TRUSTEE'S OFFICE DEPARTMENT_ 10,868 26 OPENING BALANCE 2,278 17 TAX-LEVY 2% Commission 27,886 09 1% Commission  $\mathbf{D}\mathbf{0}$ DO DO DO

DO DO DO GENERAL RECEIPTS DÉTAIL ON BACK 41,032 52 5,795 00 WARRANTS PAID — DETAIL ON BACK -2% COMMISSION ON TAX COLLECTIONS 1% COMMISSION ON GENERAL RECEIPTS MISC. — DEBITS -TOTAL DEBITS 5,795 00

.,,,,,,,,,,,,,,,,,,,,,,,,,,,,,,,,,,,,,,	
THE VALUE TO THE	
Thereby Certify that the foregoing is a true report for	the above stated Department for the Month of
E Spine 1981	
Sworm to before the	W.R. Nolls
This Towco day of July , 1997	W. R. Nobles, Trustee, Hamilton County, Tennesse
Zarhumi V- Zlacam	

My Commission Expires July 9, 1973 Notary Public

NET CLOSING BALANCE

35,237 52

· · · · · · · · · · · · · · · · · · ·		
RECEIPTS DETAIL		
W. R. Nobles	1,575	
Katherine Holland	870	
Mary Eldridge	675	
Dorothy Smith DISBURSEMENTS DETAIL	<u>575</u>	00
Tot Murphy	575	00
Martha Donahue	575	00
Helen De Vore	525	00
Elnora Anderson	425	00
	5 <b>,</b> 795	00
	,	

#### W. R. (BILL) NOBLES, TRUSTEE

HAMILTON COUNTY, TENNESSEE

ROOM 110 COURT HOUSE

REPORT FOR MONTH OF_

CHATTANOOGA, TENNESSEE 37402

NOVEMBER

196_70

TRUSTEE'S OFFICE 59,014 64 OPENING BALANCE TAX-LEVY 43,416 70 2% Commission D010,562 08 1% Commission · DO · DO $\mathbf{D0}$ D0DOGENERAL RECEIPTS DETAIL ON BACK 112,993 42  ${\tt TOTAL} - {\tt CREDITS}$ WARRANTS PAID - DETAIL ON BACK -56,971 25 2% COMMISSION ON TAX COLLECTIONS 1% COMMISSION ON GENERAL RECEIPTS MISC. — DEBITS -TOTAL DEBITS 56,971 25 56,022 17 NET CLOSING BALANCE 50,000 00 Trustee's Investment Fund (Certificate of Deposit) 106,022 17

Notary Public My Commission Expires July 9, 1973.

**(** 

RECEIPTS DETAIL		
W. R. NOBLES	1,575	00
Katherine Holland	870	00
Mary Eldridge	. 675	00
Dorothy Smith	575	00
DISBURSEMENTS DETAIL		•
Tot Murphy	575	00
Helen DeVore	525	00
Martha Donahue	575	00
Elnora Anderson	425	00
Martha Gardenhire	400	00
Pam Robertson	400	00
Mary Reed	300	00
Certificate of Deposit #31680	50,00	0 00
Expenses Trustee's Meeting in Nashville	66	25
1970 Trustee's Dues for State Association	10	00
TOTAL	56,971	25
×		

Ç.

# W. R. (BILL) NOBLES, TRUSTEE HAMILTON COUNTY, TENNESSEE ROOM 110 COURT HOUSE CHATTANOOGA, TENNESSEE 374 32

DEPARTMENT Trustee's Office		
<ul> <li>(日本のできる)</li> <li>(日本のできる)</li> <li>(日本のできる)</li> <li>(日本のできる)</li> <li>(日本のできる)</li> <li>(日本のできる)</li> <li>(日本のできる)</li> <li>(日本のできる)</li> <li>(日本のできる)</li> <li>(日本のできる)</li> <li>(日本のできる)</li> <li>(日本のできる)</li> <li>(日本のできる)</li> <li>(日本のできる)</li> <li>(日本のできる)</li> <li>(日本のできる)</li> <li>(日本のできる)</li> <li>(日本のできる)</li> <li>(日本のできる)</li> <li>(日本のできる)</li> <li>(日本のできる)</li> <li>(日本のできる)</li> <li>(日本のできる)</li> <li>(日本のできる)</li> <li>(日本のできる)</li> <li>(日本のできる)</li> <li>(日本のできる)</li> <li>(日本のできる)</li> <li>(日本のできる)</li> <li>(日本のできる)</li> <li>(日本のできる)</li> <li>(日本のできる)</li> <li>(日本のできる)</li> <li>(日本のできる)</li> <li>(日本のできる)</li> <li>(日本のできる)</li> <li>(日本のできる)</li> <li>(日本のできる)</li> <li>(日本のできる)</li> <li>(日本のできる)</li> <li>(日本のできる)</li> <li>(日本のできる)</li> <li>(日本のできる)</li> <li>(日本のできる)</li> <li>(日本のできる)</li> <li>(日本のできる)</li> <li>(日本のできる)</li> <li>(日本のできる)</li> <li>(日本のできる)</li> <li>(日本のできる)</li> <li>(日本のできる)</li> <li>(日本のできる)</li> <li>(日本のできる)</li> <li>(日本のできる)</li> <li>(日本のできる)</li> <li>(日本のできる)</li> <li>(日本のできる)</li> <li>(日本のできる)</li> <li>(日本のできる)</li> <li>(日本のできる)</li> <li>(日本のできる)</li> <li>(日本のできる)</li> <li>(日本のできる)</li> <li>(日本のできる)</li> <li>(日本のできる)</li> <li>(日本のできる)</li> <li>(日本のできる)</li> <li>(日本のできる)</li> <li>(日本のできる)</li> <li>(日本のできる)</li> <li>(日本のできる)</li> <li>(日本のできる)</li> <li>(日本のできる)</li> <li>(日本のできる)</li> <li>(日本のできる)</li> <li>(日本のできる)</li> <li>(日本のできる)</li> <li>(日本のできる)</li> <li>(日本のできる)</li> <li>(日本のできる)</li> <li>(日本のできる)</li> <li>(日本のできる)</li> <li>(日本のできる)</li> <li>(日本のできる)</li> <li>(日本のできる)</li> <li>(日本のできる)</li> <li>(日本のできる)</li> <li>(日本のできる)</li> <li>(日本のできる)</li> <li>(日本のできる)</li> <li>(日本のできる)</li> <li>(日本のできる)</li> <li>(日本のでき</li></ul>	1	
OPENING BALANCE	39.095	51
TAX-LEVY: 2% Commission	185,475	
DO 1% Commission	10,357	03
DO		
DO		
DO		
DO		
DO		
DO		
GENERAL RECEIPTS DETAIL ON BACK		
TOTAL — CREDITS	234,928	39_
WARRANTS PAID — DETAIL ON BACK —	156,995	00
2% COMMISSION ON TAX COLLECTIONS		
1% COMMISSION ON GENERAL RECEIPTS		
MISC. — DEBITS —		
TOTAL DEBITS	156,995	00
NET CLOSING BALANCE Commission Account	77,933	39
Trustee's Investment Fund Balance	350,000	00
TOTAL	427,933	39

the foregoing is a true report for the above state! Department for the Month of_

RECEIPTS DETAIL			
	W: R: Nobles	1,575	00
<u> 50 - 100 - 100 - 100 - 100 - 100 - 100 - 100 - 100 - 100 - 100 - 100 - 100 - 100 - 100 - 100 - 100 - 100 - 100 - 100 - 100 - 100 - 100 - 100 - 100 - 100 - 100 - 100 - 100 - 100 - 100 - 100 - 100 - 100 - 100 - 100 - 100 - 100 - 100 - 100 - 100 - 100 - 100 - 100 - 100 - 100 - 100 - 100 - 100 - 100 - 100 - 100 - 100 - 100 - 100 - 100 - 100 - 100 - 100 - 100 - 100 - 100 - 100 - 100 - 100 - 100 - 100 - 100 - 100 - 100 - 100 - 100 - 100 - 100 - 100 - 100 - 100 - 100 - 100 - 100 - 100 - 100 - 100 - 100 - 100 - 100 - 100 - 100 - 100 - 100 - 100 - 100 - 100 - 100 - 100 - 100 - 100 - 100 - 100 - 100 - 100 - 100 - 100 - 100 - 100 - 100 - 100 - 100 - 100 - 100 - 100 - 100 - 100 - 100 - 100 - 100 - 100 - 100 - 100 - 100 - 100 - 100 - 100 - 100 - 100 - 100 - 100 - 100 - 100 - 100 - 100 - 100 - 100 - 100 - 100 - 100 - 100 - 100 - 100 - 100 - 100 - 100 - 100 - 100 - 100 - 100 - 100 - 100 - 100 - 100 - 100 - 100 - 100 - 100 - 100 - 100 - 100 - 100 - 100 - 100 - 100 - 100 - 100 - 100 - 100 - 100 - 100 - 100 - 100 - 100 - 100 - 100 - 100 - 100 - 100 - 100 - 100 - 100 - 100 - 100 - 100 - 100 - 100 - 100 - 100 - 100 - 100 - 100 - 100 - 100 - 100 - 100 - 100 - 100 - 100 - 100 - 100 - 100 - 100 - 100 - 100 - 100 - 100 - 100 - 100 - 100 - 100 - 100 - 100 - 100 - 100 - 100 - 100 - 100 - 100 - 100 - 100 - 100 - 100 - 100 - 100 - 100 - 100 - 100 - 100 - 100 - 100 - 100 - 100 - 100 - 100 - 100 - 100 - 100 - 100 - 100 - 100 - 100 - 100 - 100 - 100 - 100 - 100 - 100 - 100 - 100 - 100 - 100 - 100 - 100 - 100 - 100 - 100 - 100 - 100 - 100 - 100 - 100 - 100 - 100 - 100 - 100 - 100 - 100 - 100 - 100 - 100 - 100 - 100 - 100 - 100 - 100 - 100 - 100 - 100 - 100 - 100 - 100 - 100 - 100 - 100 - 100 - 100 - 100 - 100 - 100 - 100 - 100 - 100 - 100 - 100 - 100 - 100 - 100 - 100 - 100 - 100 - 100 - 100 - 100 - 100 - 100 - 100 - 100 - 100 - 100 - 100 - 100 - 100 - 100 - 100 - 100 - 100 - 100 - 100 - 100 - 100 - 100 - 100 - 100 - 100 - 100 - 100 - 100 - 100 - 100 - 100 - 100 - 100 - 100 - 100 - 100 - 100 - 100 - 100 - 100 - 100 - 100 - 100 - 100 - 100 -</u>	Katherine Holland	870	00
	Mary Eldridge	675	00
	Dorothy Smith	575	00
DISBURSEMENTS DETAIL	Tot Murphy	575	00
	Martha Donahue	575	00
	Helen DeVore	525	00
	Elnora Anderson	425	00
	Martha Gardenhire	400	00
	Sue Reed	400	00
and the second second second second second second second second second second second second second second second second second second second second second second second second second second second second second second second second second second second second second second second second second second second second second second second second second second second second second second second second second second second second second second second second second second second second second second second second second second second second second second second second second second second second second second second second second second second second second second second second second second second second second second second second second second second second second second second second second second second second second second second second second second second second second second second second second second second second second second second second second second second second second second second second second second second second second second second second second second second second second second second second second second second second second second second second second second second second second second second second second second second second second second second second second second second second second second second second second second second second second second second second second second second second second second second second second second second second second second second second second second second second second second second second second second second second second second second second second second second second second second second second second second second second second second second second second second second second second second second second second second second second second second second second second second second second second second second second second second second second second second second second second second second second second second second second second second second s	Pam Robertson	·400	00
<u> </u>	Hamilton Bank CD #31926	150,000	
		\$156,995	00
•			
		·	

## OFFICE OF CRIMINAL COURT CLERK HAMILTON COUNTY CLYDE M. SANDERS, CLERK July 9, 1971

TO: HONORABLE CHESTER L. FROST, COUNTY JUDGE, HAMILTON COUNTY, TENNESSEE

REPORT OF CLERK'S FEES COLLECTED AND DISBURSED BY THE OFFICE OF THE CRIMINAL COURT CLERK AND OFFICE OF CLERK OF THE COURT OF GENERAL SESSIONS, CRIMINAL DIVISION:

June 30. 1971 FROM: June 1, 1971 THRU:_

Reference is made to the cash receipts in the records of both offices, which show in detail each item of collection and the same are hereby made a part of this report.

\$ 1,486.90 8,633.78 1,116.07 \$ 11,236.75	\$ None 4,546.18
8,633.78 1,116.07	4,546.18
1,116.07	
	<b>\$</b> 4,546.18
\$ 11,236.75	<b>\$</b> 4,546.18
	•
<u>575.00</u>	
<u>550.00</u>	
575.00	
575.00	
575.00	
550.00	
	725.00
	625.00
	<u>550,00</u>
•	<u>550.00</u>
	550.00
	550.00
<u> </u>	
56.85	
25.25	*
6.99/-00	\$ 3,550.00
4,242.75	\$ 996.18
	875.00 675.00 550.00 575.00 575.00 575.00 575.00 575.00 575.00 550.00

ATE OF TENNESSEE)
UNTY OF HAMILTON)
Clyde M. Sanders, Clerk of the Criminal Court and Clerk of the iminal Division, Court of General Sessions, of said State and unity. do hereby certify the foregoing to be a true and correct party. do hereby certify the foregoing to be a true and correct party. for the Clerk's Fees collected and disbursed by me as such for period from June 1, 1971 through June 30, 1971.

CRIMINAL COURT CLERK

Sworn and subscribed to before me this 9th day of July, 19<u>71</u>

Notary Public

Codne My Commission Expires: 7-8-73 **(3)** 

#### OFFICE OF REGISTER

#### HAMILTON COUNTY, TENNESSEE

#### FEE-REPORT FOR JUNE 1971

Balance on hand June 188

Fees collected for Junes Recording fees State Fees

Total Collected

TOTAL RECEIPTS

sbursements:
Salaries:
R. H. Thurman
Betty Thigpen
Sarah DeFriese
Evelyn Stoner
Betty Friederichsen
Carm Pegram
Gail Stiles
Janet Conyers
Dorothy Brammer

Postmaster Robert Summar, C&M Kopi-King

-600.00 -600.00 515.00 440.00 405.00 1375.00 5965.00 5.48 9.50 11.20

TOTAL DISBURSEMENTS

Balance June 30, 1971

5,991.18

**\$17,**789**.**13

I certify that the foregoing is a true report for the month of June 1971.

Sworn to and subscribed before me this 6th day of

My Commission Expires Dec. 11, 1971

OFFICE OF REGISTER

HAMILTON COUNTY, TENNESSEE.

FEE REPORT FOR JULY 1971

Balance on hand July 1st

\$17,789.13

Fees collected for July: Recording fees State Fees

\$16,455.20 887.00

Total collected

17,342.20

TOTAL RECEIPTS

\$35,131.33

Disbursements:

·	
Salaries:	# 01
R. H. Thurman	<b>\$ 840.00</b>
Betty Thigpen	700.00
Sarah DeFriese	650.00
Evelyn Stoner	600.00
Betty Friederichsen	515.00
Carm Pegram	440.00
Gail Stiles	ЩO.00
Janet Conyers	405.00
Dorothy Brammer	1575.00
Doi colly blandor	6165.00
Dankwaston	6.92
Postmaster	25.00
Tenn. Assn. of Registers	25.00

TOTAL DISBURSEMENTS

6,196.92

Balance July 31, 1971 `

\$28,934.41

I certify that the foregoing is a true report for the month of July 1971.

Sorathy P. Brammer

Sworn to and subscribed before me, this it had ay of August 1971

My Commission Expires Dec. 11, 1974

ф. O ROBERT M. SUMMITT, JUDGE JAMES F. MORGAN, JUDGE JOE N. HUNTER, JUDGE DAVID TOM WALKER, JUDGE Circuit Court of Camillon County CHATTANOOGA, TENNESSEE LUCILE HIXSON, CLERK TO THE HONORABLE CHESTER FROST, JUDGE HAMILTON COUNTY, TENNESSEE Receipts for June, 1971 Balance Forwarded 25,839:06 DISBURSEMENTS:
To He Payno Cook
Re Et Ap Express Kerox Corp Governmental Guido
Bill Nobles, Trustee o Telo Refund
Chattanooga Printing & Engraving
To Ho Payno Coo
Xorox Goro XOTOX COTPO — Supplies
Burroughs Corpo — Supplies
To He Payno Coe
Eva Gall Ballay Judi th Brown 🐼 Anna Grawford Carolyn Crowe Hannah Hale Phoebe Hamilton Bettye Held Lucile Hixson Judith Howard Gertrude Hunnicut Vera Hutson, Margie: McGuffee Karen Teague Virginia M ses Pamela Ringley 00 5.00 Anne Rose
Donald Sneed
Louise Stone
Joan Talley
Paula Thompson Lois Whaley
Jo Ann Abercrombie
Marshall Gupton Jr. 5.00 EXCESS FEES

I, LUCILE HIXSON, Clerk of the Circuit Court and General Sessions
Court hereby certify that the foregoing is a true and correct copy of the receipts and disbursements of Circuit Court and Excess Fees from General Sessions Court.

Sworn to and subscribed before LUCILE HIXSON, CLERK day of July, 1971 25.00

### HUMANE EDUCATIONAL SOCIETY, INC. CHILDREN'S DEPARTMENT JUNE, 1971

Number of New Cases Investigated2	!
Number of New Cases Investigated	ŧ
Total Number of Cases Investigated	1
Number of Children Involved in New Cases 7	1
Number of Children Involved in Old Cases	.(
Total Number of Children Involved 8	ŧ
Number of Men and Women Involved in New Cases 2	ž
Number of Men and Women Involved in Old Cases	٤
Total Number of Men and Women Involved 3	į
Total Number of Warning's Issued	{
Total Number of Cases in Court	ŕ
Total Number of Families Given Emergency Relief 2	ŝ
assisting 71 Children and 35 Adults.	
Total Number of Referrals	
Total Number of Referrals	Ì
NATURE OF NEW CASES	
WILDRE OF WER CASES	
Abandoned Children	ł
Abandoned Children	Ť
Alleged Child Neglect	•
Destitute Circumstances	ż

## AUDIAND EDUCATIONAL SOCIETY, INC. AND ADDARMENT SERVICE REPOR GITY DIVISION JUNE, 1971

Number of New Cases Investigated		28
<b>了一个大大大大大大大大大大大大大大大大大大大大大大大大大大大大大大大大大大大大</b>		
Number of Animals/Involved	7.61	28)
Number of Animals in Normal Condition, Released to	Owners.	25
	A 1 1 1 1 1 1 1 1 1 1 1 1 1 1 1 1 1 1 1	
Number of Animals in Normal Condition, Released to		
Number of Znimals in Shelter and Pound June 1, 1971		43
Number of Animals Received During the Month	24.5	1200
Number of Animals Received During the Floring	TOTAL	1308
		The second second
Wumber of Animals Destroyed		1045,
Number of Animals Destroyed		110
	and the second second second second second second second second second second second second second second second second second second second second second second second second second second second second second second second second second second second second second second second second second second second second second second second second second second second second second second second second second second second second second second second second second second second second second second second second second second second second second second second second second second second second second second second second second second second second second second second second second second second second second second second second second second second second second second second second second second second second second second second second second second second second second second second second second second second second second second second second second second second second second second second second second second second second second second second second second second second second second second second second second second second second second second second second second second second second second second second second second second second second second second second second second second second second second second second second second second second second second second second second second second second second second second second second second second second second second second second second second second second second second second second second second second second second second second second second second second second second second second second second second second second second second second second second second second second second second second second second second second second second second second second second second second second second second second second second second second second second second second second second second second second second second second second second second second second s	
Number of Animals Released to Owner	م الله عبد حدد عدد الله عبد حدد الله عبد الله عبد الله عبد الله عبد الله الله عبد الله الله الله الله	100
Number of Animals in Shelter and Pound June 30, 197	1	53
	TOTAL	. 1308
Total Number of Cats Handled During the Month	and the same and the same and the same of the same of the same of the same of the same of the same of the same of the same of the same of the same of the same of the same of the same of the same of the same of the same of the same of the same of the same of the same of the same of the same of the same of the same of the same of the same of the same of the same of the same of the same of the same of the same of the same of the same of the same of the same of the same of the same of the same of the same of the same of the same of the same of the same of the same of the same of the same of the same of the same of the same of the same of the same of the same of the same of the same of the same of the same of the same of the same of the same of the same of the same of the same of the same of the same of the same of the same of the same of the same of the same of the same of the same of the same of the same of the same of the same of the same of the same of the same of the same of the same of the same of the same of the same of the same of the same of the same of the same of the same of the same of the same of the same of the same of the same of the same of the same of the same of the same of the same of the same of the same of the same of the same of the same of the same of the same of the same of the same of the same of the same of the same of the same of the same of the same of the same of the same of the same of the same of the same of the same of the same of the same of the same of the same of the same of the same of the same of the same of the same of the same of the same of the same of the same of the same of the same of the same of the same of the same of the same of the same of the same of the same of the same of the same of the same of the same of the same of the same of the same of the same of the same of the same of the same of the same of the same of the same of the same of the same of the same of the same of the same of the same of the same of the same of the same of the same of the same of the same of	519
Motel Sharkon of Dage Hendled Duming the Month		777
Total Number of Dogs Handled During the Month		///
Total Number of Other Animals Handled During the Mo		
	Total.	
Total Number of Ambulance Calls	egy was the min and the sale are the sale to the sale to the sale to the sale to the sale to the sale to the sale to the sale to the sale to the sale to the sale to the sale to the sale to the sale to the sale to the sale to the sale to the sale to the sale to the sale to the sale to the sale to the sale to the sale to the sale to the sale to the sale to the sale to the sale to the sale to the sale to the sale to the sale to the sale to the sale to the sale to the sale to the sale to the sale to the sale to the sale to the sale to the sale to the sale to the sale to the sale to the sale to the sale to the sale to the sale to the sale to the sale to the sale to the sale to the sale to the sale to the sale to the sale to the sale to the sale to the sale to the sale to the sale to the sale to the sale to the sale to the sale to the sale to the sale to the sale to the sale to the sale to the sale to the sale to the sale to the sale to the sale to the sale to the sale to the sale to the sale to the sale to the sale to the sale to the sale to the sale to the sale to the sale to the sale to the sale to the sale to the sale to the sale to the sale to the sale to the sale to the sale to the sale to the sale to the sale to the sale to the sale to the sale to the sale to the sale to the sale to the sale to the sale to the sale to the sale to the sale to the sale to the sale to the sale to the sale to the sale to the sale to the sale to the sale to the sale to the sale to the sale to the sale to the sale to the sale to the sale to the sale to the sale to the sale to the sale to the sale to the sale to the sale to the sale to the sale to the sale to the sale to the sale to the sale to the sale to the sale to the sale to the sale to the sale to the sale to the sale to the sale to the sale to the sale to the sale to the sale to the sale to the sale to the sale to the sale to the sale to the sale to the sale to the sale to the sale to the sale to the sale to the sale to the sale to the sale to the sale to the sale to the sale	€02
Total Number of Police Calls	F2 40 04 - 40 11 00 11 00 00 00 00 00 00 00	. 7
Total Number of Injured Calls		
Total Number of Night Calls	2.73 selv star son still and still over 1000 and 5000 and 1000 and 10	10
Total Number of Miles Driven by Trucks		

Respectfully submitted,

Milyh Eridson St.
Ralph E. Fidson, Sr.
Superintendent

#### HUMANE EDUCATIONAL SOCIETY, INC. ANIMAL DEPARTMENT SERVICE REPORT COUNTY DIVISION JUNE, 1971

Number of New Cases Investigated	14
Number of Animals Involved	14
Number of Animals in Normal Condition, Released to Owners	7
Number of Animals in Normal Condition, Released to Shelter and Dest.	
Number of Animals in Shelter and Pound June 1, 1971	26
Number of Animals Received During the MonthTOTAL	87 <u>3</u> 899
Number of Animals Destroyed	736
Number of Animals Placed in Homes	72
Number of Animals Released to Owner	74
Number of Animals in Shelter and Pound June 30, 1971 TOTAL	1.7 899
Total Number of Cats Handled During the Month	383
Total Number of Dogs Handled During the Month	513
Total Number of Other Animals Handled During the Month TOTAL	3 203
Total Number of Ambulance Calls	203
Total Number of Police Calls	€
Total Number of Injured Calls	9
Total Number of Night Calls	18
Total Number of Miles Driven by Trucks	724

Respectfully submitted,

Ralph E. Eidson, Sr. Superintendent

Havilton County Haveana Education County High	HAND PARK AVENUE		p <b>.7</b> 1	
SECADORI ATOM	LASI	TOTAL	YEARLY	ESTIMATE
ach Balanco gf 20 10 20 Reginning of Forted	MONTH	2;418;62	<b>श्रीप्रदेश</b>	THIS MONTH ▶3;121;6
come Other Than United Fend		C-227-201531-370		12182313
oproprietien from United Fund	# 19 9 6 2 # 30	20,270,20	F1512F500	SEROAATO
	652000000000000000000000000000000000000		Santa de L	
A SE OF EXPENDITURES SERVICE AND AND AN ARROW TO A SERVICE AND A SERVICE AND A SERVICE AND A SERVICE AND A SERVICE AND A SERVICE AND A SERVICE AND A SERVICE AND A SERVICE AND A SERVICE AND A SERVICE AND A SERVICE AND A SERVICE AND A SERVICE AND A SERVICE AND A SERVICE AND A SERVICE AND A SERVICE AND A SERVICE AND A SERVICE AND A SERVICE AND A SERVICE AND A SERVICE AND A SERVICE AND A SERVICE AND A SERVICE AND A SERVICE AND A SERVICE AND A SERVICE AND A SERVICE AND A SERVICE AND A SERVICE AND A SERVICE AND A SERVICE AND A SERVICE AND A SERVICE AND A SERVICE AND A SERVICE AND A SERVICE AND A SERVICE AND A SERVICE AND A SERVICE AND A SERVICE AND A SERVICE AND A SERVICE AND A SERVICE AND A SERVICE AND A SERVICE AND A SERVICE AND A SERVICE AND A SERVICE AND A SERVICE AND A SERVICE AND A SERVICE AND A SERVICE AND A SERVICE AND A SERVICE AND A SERVICE AND A SERVICE AND A SERVICE AND A SERVICE AND A SERVICE AND A SERVICE AND A SERVICE AND A SERVICE AND A SERVICE AND A SERVICE AND A SERVICE AND A SERVICE AND A SERVICE AND A SERVICE AND A SERVICE AND A SERVICE AND A SERVICE AND A SERVICE AND A SERVICE AND A SERVICE AND A SERVICE AND A SERVICE AND A SERVICE AND A SERVICE AND A SERVICE AND A SERVICE AND A SERVICE AND A SERVICE AND A SERVICE AND A SERVICE AND A SERVICE AND A SERVICE AND A SERVICE AND A SERVICE AND A SERVICE AND A SERVICE AND A SERVICE AND A SERVICE AND A SERVICE AND A SERVICE AND A SERVICE AND A SERVICE AND A SERVICE AND A SERVICE AND A SERVICE AND A SERVICE AND A SERVICE AND A SERVICE AND A SERVICE AND A SERVICE AND A SERVICE AND A SERVICE AND A SERVICE AND A SERVICE AND A SERVICE AND A SERVICE AND A SERVICE AND A SERVICE AND A SERVICE AND A SERVICE AND A SERVICE AND A SERVICE AND A SERVICE AND A SERVICE AND A SERVICE AND A SERVICE AND A SERVICE AND A SERVICE AND A SERVICE AND A SERVICE AND A SERVICE AND A SERVICE AND A SERVICE AND A SERVICE AND A SERVICE AND A SERVICE AND A SERVICE AND A SERVICE AND A SERVICE AND A SERVICE AND A SERVICE AND A SERVICE AND A SERVICE AND A SERVICE AND A SERVICE AND A SERVICE	15:741:60	27:250:72	202 Per 202 Per	63,769,2
cah Bulance WyDarfell, End of Portod	3,121,60	3,121,60		2,175.7
L.C. P.S. P. Sanda R.C. P.S. P. S. P. S. P. S. P. S. P. S. P. S. P. S. P. S. P. S. P. S. P. S. P. S. P. S. P. S. P. S. P. S. P. S. P. S. P. S. P. S. P. S. P. S. P. S. P. S. P. S. P. S. P. S. P. S. P. S. P. S. P. S. P. S. P. S. P. S. P. S. P. S. P. S. P. S. P. S. P. S. P. S. P. S. P. S. P. S. P. S. P. S. P. S. P. S. P. S. P. S. P. S. P. S. P. S. P. S. P. S. P. S. P. S. P. S. P. S. P. S. P. S. P. S. P. S. P. S. P. S. P. S. P. S. P. S. P. S. P. S. P. S. P. S. P. S. P. S. P. S. P. S. P. S. P. S. P. S. P. S. P. S. P. S. P. S. P. S. P. S. P. S. P. S. P. S. P. S. P. S. P. S. P. S. P. S. P. S. P. S. P. S. P. S. P. S. P. S. P. S. P. S. P. S. P. S. P. S. P. S. P. S. P. S. P. S. P. S. P. S. P. S. P. S. P. S. P. S. P. S. P. S. P. S. P. S. P. S. P. S. P. S. P. S. P. S. P. S. P. S. P. S. P. S. P. S. P. S. P. S. P. S. P. S. P. S. P. S. P. S. P. S. P. S. P. S. P. S. P. S. P. S. P. S. P. S. P. S. P. S. P. S. P. S. P. S. P. S. P. S. P. S. P. S. P. S. P. S. P. S. P. S. P. S. P. S. P. S. P. S. P. S. P. S. P. S. P. S. P. S. P. S. P. S. P. S. P. S. P. S. P. S. P. S. P. S. P. S. P. S. P. S. P. S. P. S. P. S. P. S. P. S. P. S. P. S. P. S. P. S. P. S. P. S. P. S. P. S. P. S. P. S. P. S. P. S. P. S. P. S. P. S. P. S. P. S. P. S. P. S. P. S. P. S. P. S. P. S. P. S. P. S. P. S. P. S. P. S. P. S. P. S. P. S. P. S. P. S. P. S. P. S. P. S. P. S. P. S. P. S. P. S. P. S. P. S. P. S. P. S. P. S. P. S. P. S. P. S. P. S. P. S. P. S. P. S. P. S. P. S. P. S. P. S. P. S. P. S. P. S. P. S. P. S. P. S. P. S. P. S. P. S. P. S. P. S. P. S. P. S. P. S. P. S. P. S. P. S. P. S. P. S. P. S. P. S. P. S. P. S. P. S. P. S. P. S. P. S. P. S. P. S. P. S. P. S. P. S. P. S. P. S. P. S. P. S. P. S. P. S. P. S. P. S. P. S. P. S. P. S. P. S. P. S. P. S. P. S. P. S. P. S. P. S. P. S. P. S. P. S. P. S. P. S. P. S. P. S. P. S. P. S. P. S. P. S. P. S. P. S. P. S. P. S. P. S. P. S. P. S. P. S. P. S. P. S. P. S. P. S. P. S. P. S. P. S. P. S. P. S. P. S. P. S. P. S. P. S. P. S. P. S. P. S. P. S. P. S. P. S. P. S. P. S. P. S. P. S. P. S. P. S. P. S. P. S. P. S. P. S. P. S. P		CHIRAL AND PARAMETERS OF		
PPPROPRIATIONS 中央主席中国中央工作社会大学中央工作社会大学、中央工作社会社会社会社会社会社会社会社会社会社会社会社会社会社会社会社会社会社会社会	12333:37	8.000.02		316.333.3
PROPERTY AND THE THE PROPERTY OF THE PROPERTY OF THE PROPERTY OF THE PROPERTY OF THE PROPERTY OF THE PROPERTY OF THE PROPERTY OF THE PROPERTY OF THE PROPERTY OF THE PROPERTY OF THE PROPERTY OF THE PROPERTY OF THE PROPERTY OF THE PROPERTY OF THE PROPERTY OF THE PROPERTY OF THE PROPERTY OF THE PROPERTY OF THE PROPERTY OF THE PROPERTY OF THE PROPERTY OF THE PROPERTY OF THE PROPERTY OF THE PROPERTY OF THE PROPERTY OF THE PROPERTY OF THE PROPERTY OF THE PROPERTY OF THE PROPERTY OF THE PROPERTY OF THE PROPERTY OF THE PROPERTY OF THE PROPERTY OF THE PROPERTY OF THE PROPERTY OF THE PROPERTY OF THE PROPERTY OF THE PROPERTY OF THE PROPERTY OF THE PROPERTY OF THE PROPERTY OF THE PROPERTY OF THE PROPERTY OF THE PROPERTY OF THE PROPERTY OF THE PROPERTY OF THE PROPERTY OF THE PROPERTY OF THE PROPERTY OF THE PROPERTY OF THE PROPERTY OF THE PROPERTY OF THE PROPERTY OF THE PROPERTY OF THE PROPERTY OF THE PROPERTY OF THE PROPERTY OF THE PROPERTY OF THE PROPERTY OF THE PROPERTY OF THE PROPERTY OF THE PROPERTY OF THE PROPERTY OF THE PROPERTY OF THE PROPERTY OF THE PROPERTY OF THE PROPERTY OF THE PROPERTY OF THE PROPERTY OF THE PROPERTY OF THE PROPERTY OF THE PROPERTY OF THE PROPERTY OF THE PROPERTY OF THE PROPERTY OF THE PROPERTY OF THE PROPERTY OF THE PROPERTY OF THE PROPERTY OF THE PROPERTY OF THE PROPERTY OF THE PROPERTY OF THE PROPERTY OF THE PROPERTY OF THE PROPERTY OF THE PROPERTY OF THE PROPERTY OF THE PROPERTY OF THE PROPERTY OF THE PROPERTY OF THE PROPERTY OF THE PROPERTY OF THE PROPERTY OF THE PROPERTY OF THE PROPERTY OF THE PROPERTY OF THE PROPERTY OF THE PROPERTY OF THE PROPERTY OF THE PROPERTY OF THE PROPERTY OF THE PROPERTY OF THE PROPERTY OF THE PROPERTY OF THE PROPERTY OF THE PROPERTY OF THE PROPERTY OF THE PROPERTY OF THE PROPERTY OF THE PROPERTY OF THE PROPERTY OF THE PROPERTY OF THE PROPERTY OF THE PROPERTY OF THE PROPERTY OF THE PROPERTY OF THE PROPERTY OF THE PROPERTY OF THE PROPERTY OF THE PROPERTY OF THE PROPERTY OF THE PROPERTY OF THE PROPERTY OF THE PROPERTY OF THE PROPERTY OF THE PROPERTY OF THE PROPERTY		ļ	CAN DESCRIPTION	1. 1. 1. 1. 1. 1. 1. 1. 1. 1. 1. 1. 1. 1
	A 5 (2) (3) (4) (4)	Same of the state of	6 1 1 1 1 1 1 1 1 1 1 1 1 1 1 1 1 1 1 1	
THEN INCOME STORY IN A SERVICE STORY OF THE SERVICE		Mental entreso	1 28 H W 10 CO	53/54/95 F. 182
og Tog Solos at the Solos at the Solos at the Solos at the Solos at the Solos at the Solos at the Solos at the Solos at the Solos at the Solos at the Solos at the Solos at the Solos at the Solos at the Solos at the Solos at the Solos at the Solos at the Solos at the Solos at the Solos at the Solos at the Solos at the Solos at the Solos at the Solos at the Solos at the Solos at the Solos at the Solos at the Solos at the Solos at the Solos at the Solos at the Solos at the Solos at the Solos at the Solos at the Solos at the Solos at the Solos at the Solos at the Solos at the Solos at the Solos at the Solos at the Solos at the Solos at the Solos at the Solos at the Solos at the Solos at the Solos at the Solos at the Solos at the Solos at the Solos at the Solos at the Solos at the Solos at the Solos at the Solos at the Solos at the Solos at the Solos at the Solos at the Solos at the Solos at the Solos at the Solos at the Solos at the Solos at the Solos at the Solos at the Solos at the Solos at the Solos at the Solos at the Solos at the Solos at the Solos at the Solos at the Solos at the Solos at the Solos at the Solos at the Solos at the Solos at the Solos at the Solos at the Solos at the Solos at the Solos at the Solos at the Solos at the Solos at the Solos at the Solos at the Solos at the Solos at the Solos at the Solos at the Solos at the Solos at the Solos at the Solos at the Solos at the Solos at the Solos at the Solos at the Solos at the Solos at the Solos at the Solos at the Solos at the Solos at the Solos at the Solos at the Solos at the Solos at the Solos at the Solos at the Solos at the Solos at the Solos at the Solos at the Solos at the Solos at the Solos at the Solos at the Solos at the Solos at the Solos at the Solos at the Solos at the Solos at the Solos at the Solos at the Solos at the Solos at the Solos at the Solos at the Solos at the Solos at the Solos at the Solos at the Solos at the Solos at the Solos at the Solos at the Solos at the Solos at the Solos at the Solos at the Solos at the Solos at th	860:00	16,903,50 1,550,00	Marine Marine State Control of the Control of the Control of the Control of the Control of the Control of the Control of the Control of the Control of the Control of the Control of the Control of the Control of the Control of the Control of the Control of the Control of the Control of the Control of the Control of the Control of the Control of the Control of the Control of the Control of the Control of the Control of the Control of the Control of the Control of the Control of the Control of the Control of the Control of the Control of the Control of the Control of the Control of the Control of the Control of the Control of the Control of the Control of the Control of the Control of the Control of the Control of the Control of the Control of the Control of the Control of the Control of the Control of the Control of the Control of the Control of the Control of the Control of the Control of the Control of the Control of the Control of the Control of the Control of the Control of the Control of the Control of the Control of the Control of the Control of the Control of the Control of the Control of the Control of the Control of the Control of the Control of the Control of the Control of the Control of the Control of the Control of the Control of the Control of the Control of the Control of the Control of the Control of the Control of the Control of the Control of the Control of the Control of the Control of the Control of the Control of the Control of the Control of the Control of the Control of the Control of the Control of the Control of the Control of the Control of the Control of the Control of the Control of the Control of the Control of the Control of the Control of the Control of the Control of the Control of the Control of the Control of the Control of the Control of the Control of the Control of the Control of the Control of the Control of the Control of the Control of the Control of the Control of the Control of the Control of the Control of the Control of the Control of the Control of the Control of the C	900:00
nimais Adopted (4.1) 1.1.1.1.1.1.1.1.1.1.1.1.1.1.1.1.1		950 50		200.00
und Ross Spot Granoous and Fofunds A. A. A. A. A. A. A. A. A. A. A. A. A.		310550 -239318	1,200.00	40.00
ofence First of Joriod (1988)	6.067.33	2,418:62	3335,00	3,121.60
SUP-OTAL ACENCY INCOME	8,863,20	~30°372°32	51,135,00	5,946,9
alled Fund Allesphen				
GRAND TOTAL RECEIPTS	8,863,20	30,372.32	51,135.00	5.944.9
	-			
O DESCRIPTION				
O DESCRIPTION  Gelar Tags of \$ 2.00 Each 423	846 00	16,868,00		900.00
placament Togs of \$ .50 Euch 28	14.00	35,50		200.00
omplimentery Tags Inlay Tags				
TOTAL TAGS . 451	860.00	16,903,50	29,000.00	900.00
	_			
		<u> </u>		
		<u></u>		

AMILTON COUNTY - PAGE 2				
SINERASERUCZIO	ACTUAL	ACTUAL	YEARLY	BUDGET
	THIS MONTH	TO DATE	TO DATE	NIKON SHIP
SALARIES AND WAGES				
mfrezional Baltides	3,272,50	19,089.54 261,98	40,560.00	3,300.0
Montania Fund	45,08	261,98	1,000,00	
TOTAL	3,317,58	19,351,52	41,560,00	3,345.0
			\v.\	
SERVICE AND SUPPLIES				
riophone and Telegraph	27,17	138.71	27000	nagatynag pró mina i sika demoksilianat i jast
isting and Stationary		285_£3_		12_1
oulage ther Office Supplice		26.72	55.00	
oto Expenso		10.84		
out Expanso	133.44	191.12	350.00	7.50.0
YCTA1	20.85 181.77	_1_081.66 _1_738.68	2,100.00 3,625.00	15.0 177.0
FIXED CHARGES				
ormitty		106.86	250.00	20.0
(5)		198.40	375.00	married area 60 Station
1823	170.17		1,600,00	170.0
carpres.	1,986,03		7,700.00	15.0
aliensi Duas		5.57	25,00	
olier cad Found	51.26	478.70	975_00	
onoral Espano		1.28,54	300.00	12.0
TCTAL	2,220.62	5.011.11	5,225.00	242.0
REPAIRS AND REPLACEMENTS				and the brightest deposits, described a de-
opolis to Fernishings and Equipment	16.44	286.92	125.00	
ov Equipment		13.58	600.00	
pain to Euliding		20.96	1.000.00	
onkaci)	5.19	149.10	200.00	51
udit wer	~			dans : mobulous M.a. Il V. Mana, adva.
Total.	2363	470.56	1,925.00	5.1
Fuelicit: and education				
avel end Convention			200.00	Marie Lagrage Edgerity Wildy Prints ( Alban Street Patrick)
ALANEKAS RESEP				
cito7 to Shara-Firms Commo		er ma s Rumana t era y minerala kurtanapig ja yea	The state of the state of the state of the state of the state of the state of the state of the state of the state of the state of the state of the state of the state of the state of the state of the state of the state of the state of the state of the state of the state of the state of the state of the state of the state of the state of the state of the state of the state of the state of the state of the state of the state of the state of the state of the state of the state of the state of the state of the state of the state of the state of the state of the state of the state of the state of the state of the state of the state of the state of the state of the state of the state of the state of the state of the state of the state of the state of the state of the state of the state of the state of the state of the state of the state of the state of the state of the state of the state of the state of the state of the state of the state of the state of the state of the state of the state of the state of the state of the state of the state of the state of the state of the state of the state of the state of the state of the state of the state of the state of the state of the state of the state of the state of the state of the state of the state of the state of the state of the state of the state of the state of the state of the state of the state of the state of the state of the state of the state of the state of the state of the state of the state of the state of the state of the state of the state of the state of the state of the state of the state of the state of the state of the state of the state of the state of the state of the state of the state of the state of the state of the state of the state of the state of the state of the state of the state of the state of the state of the state of the state of the state of the state of the state of the state of the state of the state of the state of the state of the state of the state of the state of the state of the state of the state of the state of the state of the s	og vinnsen. I mendel sil til dennam "egynelle sin i di men n
nor Foliaf				namen i samulua ju g tendana manan ju ja j
Other supplies and expenditures				
applies Perchased for Rosels		675.75	516.00	
en's TOTAL Uniforms Total		63.10 687.85	225.00 841.00	The second second second second second second second second second second second second second second second second second second second second second second second second second second second second second second second second second second second second second second second second second second second second second second second second second second second second second second second second second second second second second second second second second second second second second second second second second second second second second second second second second second second second second second second second second second second second second second second second second second second second second second second second second second second second second second second second second second second second second second second second second second second second second second second second second second second second second second second second second second second second second second second second second second second second second second second second second second second second second second second second second second second second second second second second second second second second second second second second second second second second second second second second second second second second second second second second second second second second second second second second second second second second second second second second second second second second second second second second second second second second second second second second second second second second second second second second second second second second second second second second second second second second second second second second second second second second second second second second second second second second second second second second second second second second second second second second second second second second second second second second second second second second second second second second second second second secon
				and additional reliable factors and the second second second second second second second second second second second second second second second second second second second second second second second second second second second second second second second second second second second second second second second second second second second second second second second second second second second second second second second second second second second second second second second second second second second second second second second second second second second second second second second second second second second second second second second second second second second second second second second second second second second second second second second second second second second second second second second second second second second second second second second second second second second second second second second second second second second second second second second second second second second second second second second second second second second second second second second second second second second second second second second second second second second second second second second second second second second second second second second second second second second second second second second second second second second second second second second second second second second second second second second second second second second second second second second second second second second second second second second second second second second second second second second second second second second second second second second second second second second second second second second second second second second second second second second second second second second second second second second second second second second second second second second second second second second second second second second second second second second second second second second second second second second second second second seco
C.MAID TOTAL BISTURSTMENTS	5,741,60	27 250 22	52 666 00	2 260 2

# MUNAND EDUCATIONAL SOCIETY, INC. CHTY DIVISION ANIMAL DEPARTMENT SERVICE REPORT APRIL, 1971

nher of New Cases Investigated =	•		
nker of Animals Involved			
ider of Animals in Hornal Conditi	on, Released to	Omers —	<del>dada</del>
nharase dinimals in Romal Consis	ond Released Co	Sielter and	deside
sies alsol derid aladina lossa	Co heelth best	. & Report He	col ave=
Nor of Anthals in Sieller and Ro		All and the second	Security Market
AND CONTRACTOR OF THE PARTY OF THE PARTY OF THE PARTY OF THE PARTY OF THE PARTY OF THE PARTY OF THE PARTY OF THE PARTY OF THE PARTY OF THE PARTY OF THE PARTY OF THE PARTY OF THE PARTY OF THE PARTY OF THE PARTY OF THE PARTY OF THE PARTY OF THE PARTY OF THE PARTY OF THE PARTY OF THE PARTY OF THE PARTY OF THE PARTY OF THE PARTY OF THE PARTY OF THE PARTY OF THE PARTY OF THE PARTY OF THE PARTY OF THE PARTY OF THE PARTY OF THE PARTY OF THE PARTY OF THE PARTY OF THE PARTY OF THE PARTY OF THE PARTY OF THE PARTY OF THE PARTY OF THE PARTY OF THE PARTY OF THE PARTY OF THE PARTY OF THE PARTY OF THE PARTY OF THE PARTY OF THE PARTY OF THE PARTY OF THE PARTY OF THE PARTY OF THE PARTY OF THE PARTY OF THE PARTY OF THE PARTY OF THE PARTY OF THE PARTY OF THE PARTY OF THE PARTY OF THE PARTY OF THE PARTY OF THE PARTY OF THE PARTY OF THE PARTY OF THE PARTY OF THE PARTY OF THE PARTY OF THE PARTY OF THE PARTY OF THE PARTY OF THE PARTY OF THE PARTY OF THE PARTY OF THE PARTY OF THE PARTY OF THE PARTY OF THE PARTY OF THE PARTY OF THE PARTY OF THE PARTY OF THE PARTY OF THE PARTY OF THE PARTY OF THE PARTY OF THE PARTY OF THE PARTY OF THE PARTY OF THE PARTY OF THE PARTY OF THE PARTY OF THE PARTY OF THE PARTY OF THE PARTY OF THE PARTY OF THE PARTY OF THE PARTY OF THE PARTY OF THE PARTY OF THE PARTY OF THE PARTY OF THE PARTY OF THE PARTY OF THE PARTY OF THE PARTY OF THE PARTY OF THE PARTY OF THE PARTY OF THE PARTY OF THE PARTY OF THE PARTY OF THE PARTY OF THE PARTY OF THE PARTY OF THE PARTY OF THE PARTY OF THE PARTY OF THE PARTY OF THE PARTY OF THE PARTY OF THE PARTY OF THE PARTY OF THE PARTY OF THE PARTY OF THE PARTY OF THE PARTY OF THE PARTY OF THE PARTY OF THE PARTY OF THE PARTY OF THE PARTY OF THE PARTY OF THE PARTY OF THE PARTY OF THE PARTY OF THE PARTY OF THE PARTY OF THE PARTY OF THE PARTY OF THE PARTY OF THE PARTY OF THE PARTY OF THE PARTY OF THE PARTY OF THE PARTY OF THE PARTY OF THE PARTY OF THE PARTY OF THE PARTY OF THE PARTY OF THE PARTY OF THE PARTY OF THE PARTY OF THE PARTY OF THE PARTY OF THE PARTY OF THE PARTY OF THE PARTY OF	T 67 (a) 17 (37 (a) 1	A CONTRACTOR OF THE CONTRACTOR OF THE CONTRACTOR OF THE CONTRACTOR OF THE CONTRACTOR OF THE CONTRACTOR OF THE CONTRACTOR OF THE CONTRACTOR OF THE CONTRACTOR OF THE CONTRACTOR OF THE CONTRACTOR OF THE CONTRACTOR OF THE CONTRACTOR OF THE CONTRACTOR OF THE CONTRACTOR OF THE CONTRACTOR OF THE CONTRACTOR OF THE CONTRACTOR OF THE CONTRACTOR OF THE CONTRACTOR OF THE CONTRACTOR OF THE CONTRACTOR OF THE CONTRACTOR OF THE CONTRACTOR OF THE CONTRACTOR OF THE CONTRACTOR OF THE CONTRACTOR OF THE CONTRACTOR OF THE CONTRACTOR OF THE CONTRACTOR OF THE CONTRACTOR OF THE CONTRACTOR OF THE CONTRACTOR OF THE CONTRACTOR OF THE CONTRACTOR OF THE CONTRACTOR OF THE CONTRACTOR OF THE CONTRACTOR OF THE CONTRACTOR OF THE CONTRACTOR OF THE CONTRACTOR OF THE CONTRACTOR OF THE CONTRACTOR OF THE CONTRACTOR OF THE CONTRACTOR OF THE CONTRACTOR OF THE CONTRACTOR OF THE CONTRACTOR OF THE CONTRACTOR OF THE CONTRACTOR OF THE CONTRACTOR OF THE CONTRACTOR OF THE CONTRACTOR OF THE CONTRACTOR OF THE CONTRACTOR OF THE CONTRACTOR OF THE CONTRACTOR OF THE CONTRACTOR OF THE CONTRACTOR OF THE CONTRACTOR OF THE CONTRACTOR OF THE CONTRACTOR OF THE CONTRACTOR OF THE CONTRACTOR OF THE CONTRACTOR OF THE CONTRACTOR OF THE CONTRACTOR OF THE CONTRACTOR OF THE CONTRACTOR OF THE CONTRACTOR OF THE CONTRACTOR OF THE CONTRACTOR OF THE CONTRACTOR OF THE CONTRACTOR OF THE CONTRACTOR OF THE CONTRACTOR OF THE CONTRACTOR OF THE CONTRACTOR OF THE CONTRACTOR OF THE CONTRACTOR OF THE CONTRACTOR OF THE CONTRACTOR OF THE CONTRACTOR OF THE CONTRACTOR OF THE CONTRACTOR OF THE CONTRACTOR OF THE CONTRACTOR OF THE CONTRACTOR OF THE CONTRACTOR OF THE CONTRACTOR OF THE CONTRACTOR OF THE CONTRACTOR OF THE CONTRACTOR OF THE CONTRACTOR OF THE CONTRACTOR OF THE CONTRACTOR OF THE CONTRACTOR OF THE CONTRACTOR OF THE CONTRACTOR OF THE CONTRACTOR OF THE CONTRACTOR OF THE CONTRACTOR OF THE CONTRACTOR OF THE CONTRACTOR OF THE CONTRACTOR OF THE CONTRACTOR OF THE CONTRACTOR OF THE CONTRACTOR OF THE CONTRACTOR OF THE CONTRACTOR OF THE CONTRACTOR OF THE CONTRACTOR OF THE CONTRACTOR OF THE CONTRACTOR	
nlor of Animals Received During C			
Not of Anthels Destroyed			
iler (of Animals Placed in homes s			104
nber of Animals Released to Other			77.
mber of Animals in shelter and Po	und April 30, 1	271	
		***Tota	al. 4.8
tal Number of Catsillandled During	The Month	4	2
tal Number of Dogs Landled During	the Months		5
tal Number of Other Animal's Handl	ed During the 1	Ionth	** Acc 0** Now 002 002 004 014
(1 horse, 1 rooster, 1 monley, 2	rats	Tota	$\overline{8}$
tal Number of Ambulance Calls			5
tal Number of Police Calls		· · · · · · · · · · · · · · · · · · ·	of the 18/2 two and 18/2 th 2
tal Number of Injured Calls		1	to and this opposite day the other
		•	
tal Number of Night Calls	- No. 100 Per der der der der der der der der de des des des des de	e gay des aux une sem uns aus sur arround aus u	m dem dem dege stat dags dem bend
tal Number of Miles Driven by Tru	cks	20 Mars 400 Mars 200 Mars 200 Mars 400 Mars 400 Mars 400 Mars 400 Mars 400 Mars 400 Mars 400 Mars 400 Mars 400 Mars 400 Mars 400 Mars 400 Mars 400 Mars 400 Mars 400 Mars 400 Mars 400 Mars 400 Mars 400 Mars 400 Mars 400 Mars 400 Mars 400 Mars 400 Mars 400 Mars 400 Mars 400 Mars 400 Mars 400 Mars 400 Mars 400 Mars 400 Mars 400 Mars 400 Mars 400 Mars 400 Mars 400 Mars 400 Mars 400 Mars 400 Mars 400 Mars 400 Mars 400 Mars 400 Mars 400 Mars 400 Mars 400 Mars 400 Mars 400 Mars 400 Mars 400 Mars 400 Mars 400 Mars 400 Mars 400 Mars 400 Mars 400 Mars 400 Mars 400 Mars 400 Mars 400 Mars 400 Mars 400 Mars 400 Mars 400 Mars 400 Mars 400 Mars 400 Mars 400 Mars 400 Mars 400 Mars 400 Mars 400 Mars 400 Mars 400 Mars 400 Mars 400 Mars 400 Mars 400 Mars 400 Mars 400 Mars 400 Mars 400 Mars 400 Mars 400 Mars 400 Mars 400 Mars 400 Mars 400 Mars 400 Mars 400 Mars 400 Mars 400 Mars 400 Mars 400 Mars 400 Mars 400 Mars 400 Mars 400 Mars 400 Mars 400 Mars 400 Mars 400 Mars 400 Mars 400 Mars 400 Mars 400 Mars 400 Mars 400 Mars 400 Mars 400 Mars 400 Mars 400 Mars 400 Mars 400 Mars 400 Mars 400 Mars 400 Mars 400 Mars 400 Mars 400 Mars 400 Mars 400 Mars 400 Mars 400 Mars 400 Mars 400 Mars 400 Mars 400 Mars 400 Mars 400 Mars 400 Mars 400 Mars 400 Mars 400 Mars 400 Mars 400 Mars 400 Mars 400 Mars 400 Mars 400 Mars 400 Mars 400 Mars 400 Mars 400 Mars 400 Mars 400 Mars 400 Mars 400 Mars 400 Mars 400 Mars 400 Mars 400 Mars 400 Mars 400 Mars 400 Mars 400 Mars 400 Mars 400 Mars 400 Mars 400 Mars 400 Mars 400 Mars 400 Mars 400 Mars 400 Mars 400 Mars 400 Mars 400 Mars 400 Mars 400 Mars 400 Mars 400 Mars 400 Mars 400 Mars 400 Mars 400 Mars 400 Mars 400 Mars 400 Mars 400 Mars 400 Mars 400 Mars 400 Mars 400 Mars 400 Mars 400 Mars 400 Mars 400 Mars 400 Mars 400 Mars 400 Mars 400 Mars 400 Mars 400 Mars 400 Mars 400 Mars 400 Mars 400 Mars 400 Mars 400 Mars 400 Mars 400 Mars 400 Mars 400 Mars 400 Mars 400 Mars 400 Mars 400 Mars 400 Mars 400 Mars 400 Mars 400 Mars 400 Mars 400 Mars 400 Mars 400 Mars 400 Mars 400 Mars 400 Mars 400 Mars 400 Mars 400 Mars 400	5,0

Respectfully submitted,

Ralph E. Eidson, Sr. Superintendent

# LUMANE EDUCATIONAL SOCIETY, INC. COUNTY DIVISION ANIMAL DEPARTMENT SERVICE REPORT APRIL, 1971

Number of New Cases Investigated	
Number of Animals Involved	15
Number of Animals in Normal Condition, Released to Owners	5
Number of Animals in Normal Condition, Released to Shelter and Dest	9
Number of Animals Died, Heads sent to Health Dept. & Report Negative	1
Number of Animals in Shelter and Pound April 1, 1971	. 9
Number of Animals Received During the Month Total	553 562
Number of Animals Destroyed	383
Number of Animals Placed in Homes	67
Number of Animals Released to Owner	54
Number of Animals in Shelter and Pound April 30, 1971Total	<u>58</u> 562
Total Number of Cats Handled During the Month	105
	562
Total Number of Ambulance Calls	280
Total Number of Police Calls	4
Total Number of Injured Calls	2
Total Number of Night Calls	13
Total Number of Miles Driven by Trucks 5,	364

Respectfully sulmitted,

A MANG 6 de Son Ralpy L. Ridson, Sr. Superintendent

0			
	OHIGIOR EL OLEVATA	<u> </u>	
		SIRIII	engger van de ske
	HAMILTON COUNTY, TENNIESS	300	
	FINANCIAL STATEMENT FOR MONTH OF June	1971	
		t Day	n 458.86
	Opening Cash Balance	The could be always	<u> </u>
	Receipts		
	County Misdemeanor Costs Waiting on Courts	\$568 <b>:</b> 00	
		11,658,50	
	Summoning Jurors  State—Felony Costs  Criminal Court—Fees	2:076:36	
	Criminal Court—Fees.  Criminal Court, Sessions Division—Fees.	548 44	
		2.1.708.82 <del>{</del>	8
1 1 1 1 1	Circuit Court, Sessions Division—Fees	12:526:74	
	Circuit Court—Fees Circuit Court, Sessions Division—Fees Chancery Court—Fees Returning Prisoners	443:09	
	Boarding Federal Prisoners  Boarding XXX Prisoners Army A. W. O. L.	496:00	
	Roarding Red Rank - White Oak Prisoners	230 . 00	
	Ex Officio Allowance	37,500,00° 552,25	
	RECORDED Anowalics  RECORDED Anowalics  Recorded Anowalics  Recorded Anowalics  Recorded Anowalics  Recorded Anowalics  Recorded Anowalics  Recorded Anowalics  Recorded Anowalics  Recorded Anowalics  Recorded Anowalics  Recorded Anowalics  Recorded Anowalics  Recorded Anowalics  Recorded Anowalics  Recorded Anowalics  Recorded Anowalics  Recorded Anowalics  Recorded Anowalics  Recorded Anowalics  Recorded Anowalics  Recorded Anowalics  Recorded Anowalics  Recorded Anowalics  Recorded Anowalics  Recorded Anowalics  Recorded Anowalics  Recorded Anowalics  Recorded Anowalics  Recorded Anowalics  Recorded Anowalics  Recorded Anowalics  Recorded Anowalics  Recorded Anowalics  Recorded Anowalics  Recorded Anowalics  Recorded Anowalics  Recorded Anowalics  Recorded Anowalics  Recorded Anowalics  Recorded Anowalics  Recorded Anowalics  Recorded Anowalics  Recorded Anowalics  Recorded Anowalics  Recorded Anowalics  Recorded Anowalics  Recorded Anowalics  Recorded Anowalics  Recorded Anowalics  Recorded Anowalics  Recorded Anowalics  Recorded Anowalics  Recorded Anowalics  Recorded Anowalics  Recorded Anowalics  Recorded Anowalics  Recorded Anowalics  Recorded Anowalics  Recorded Anowalics  Recorded Anowalics  Recorded Anowalics  Recorded Anowalics  Recorded Anowalics  Recorded Anowalics  Recorded Anowalics  Recorded Anowalics  Recorded Anowalics  Recorded Anowalics  Recorded Anowalics  Recorded Anowalics  Recorded Anowalics  Recorded Anowalics  Recorded Anowalics  Recorded Anowalics  Recorded Anowalics  Recorded Anowalics  Recorded Anowalics  Recorded Anowalics  Recorded Anowalics  Recorded Anowalics  Recorded Anowalics  Recorded Anowalics  Recorded Anowalics  Recorded Anowalics  Recorded Anowalics  Recorded Anowalics  Recorded Anowalics  Recorded Anowalics  Recorded Anowalics  Recorded Anowalics  Recorded Anowalics  Recorded Anowalics  Recorded Anowalics  Recorded Anowalics  Recorded Anowalics  Recorded Anowalics  Recorded Anowalics  Recorded Anowalics  Recorded Anowalics  Recorded Anowalics  Recorded Anowalics  Record	274.50	
	Miscellaneous Alcabolic Officer Salary	525:00	
	Total Receipts	·	\$ 60,325.20
	Total Available Cash		\$ 60,783.56
	Disbursements:	F1 F05 F0	
	SalariesAutomobile Allowance	51,735,50 240,00	
4 2	Provisions Provisions		
\$ ²²	Automobile RepairsGas and Oil	435.07	
* * * * * * * * * * * * * * * * * * *	Tires and Tubes	539.19	
	XXXXXXXXXXXXXXXXXXXXXXXXXXXXXXXXXXXXXX	520.00 119.25	
	Office Expense		
	Sanitation Expense	488.70	
	Returning PrisonersRadio Service	400.70	
	Other Expense (Specify Below)	22.00	
	Title & Lic. for Patrol Car	22.00	
	Total Disbursements		\$ 54.099.71
	Closing Cash Balance		\$ 6,683.85
	Surplus or (Deficit)	المراد المراد المراد المراد المراد المراد المراد المراد المراد المراد المراد المراد المراد المراد المراد المراد المراد المراد المراد المراد المراد المراد المراد المراد المراد المراد المراد المراد المراد المراد المراد المراد المراد المراد المراد المراد المراد المراد المراد المراد المراد المراد المراد المراد المراد المراد المراد المراد المراد المراد المراد المراد المراد المراد المراد المراد المراد المراد المراد المراد المراد المراد المراد المراد المراد المراد المراد المراد المراد المراد المراد المراد المراد المراد المراد المراد المراد المراد المراد المراد المراد المراد المراد المراد المراد المراد المراد المراد المراد المراد المراد المراد المراد المراد المراد المراد المراد المراد المراد المراد المراد المراد المراد المراد المراد المراد المراد المراد المراد المراد المراد المراد المراد المراد المراد المراد المراد المراد المراد المراد المراد المراد المراد المراد المراد المراد المراد المراد المراد المراد المراد المراد المراد المراد المراد المراد المراد المراد المراد المراد المراد المراد المراد المراد المراد المراد المراد المراد المراد المراد المراد المراد المراد المراد المراد المراد المراد المراد المراد المراد المراد المراد المراد المراد المراد المراد المراد المراد المراد المراد المراد المراد المراد المراد المراد المراد المراد المراد المراد المراد المراد المراد المراد المراد المراد المراد المراد المراد المراد المراد المراد المراد المراد المراد المراد المراد المراد المراد المراد المراد المراد المراد المراد المراد المراد المراد المراد المراد المراد المراد المراد المراد المراد المراد المراد المراد المراد المراد المراد المراد المراد المراد المراد المراد المراد المراد المراد المراد المراد المراد المراد المراد المراد المراد المراد المراد المراد المراد المراد المراد المراد المراد المراد المراد المراد المراد المراد المراد المراد المراد المراد المراد المراد المراد المراد المراد المراد المراد المراد المراد المراد المراد المراد المراد المراد المراد المراد المراد المراد المراد المراد المراد المراد المراد المراد المراد المراد المراد المراد المراد المراد المراد المراد المراد المراد المراد المراد المراد المراد المراد المراد المراد ال	\$
	Signed	مه رسی ا	<b>₩</b>
		1. 11	Sheriff-
	Sworn to and subscribed to before me, this the	· · · · · · · · · · · · · · · · · · ·	///
	7/ day of feily 1971	2	
	()	coned M	· / aune
	•••	Cou	nty Court Clerk
	The same of the same of the same of the same of the same of the same of the same of the same of the same of the same of the same of the same of the same of the same of the same of the same of the same of the same of the same of the same of the same of the same of the same of the same of the same of the same of the same of the same of the same of the same of the same of the same of the same of the same of the same of the same of the same of the same of the same of the same of the same of the same of the same of the same of the same of the same of the same of the same of the same of the same of the same of the same of the same of the same of the same of the same of the same of the same of the same of the same of the same of the same of the same of the same of the same of the same of the same of the same of the same of the same of the same of the same of the same of the same of the same of the same of the same of the same of the same of the same of the same of the same of the same of the same of the same of the same of the same of the same of the same of the same of the same of the same of the same of the same of the same of the same of the same of the same of the same of the same of the same of the same of the same of the same of the same of the same of the same of the same of the same of the same of the same of the same of the same of the same of the same of the same of the same of the same of the same of the same of the same of the same of the same of the same of the same of the same of the same of the same of the same of the same of the same of the same of the same of the same of the same of the same of the same of the same of the same of the same of the same of the same of the same of the same of the same of the same of the same of the same of the same of the same of the same of the same of the same of the same of the same of the same of the same of the same of the same of the same of the same of the same of the same of the same of the same of the same of the same of the same of the same of the same of the sa	in the second	and the second
		4.5	

# EMPLOYEE STOP THE SHERIFF FOR JUNE, 1971

		•	eg.
4	B. Q. Ever	Sherifff 9 B	<b>375.00</b>
	Marry & Schoolfield	Co-Ordinator	450.00
	Mary G. Sivley	Staff Secretary	210.00
	Marguerite M. White	Ass t. Bookkeeper	555-00
	Aubrey Halley	Utility Clerk	365-00°
œ,	Robert O'Dell	Dispatcher	460.00
	oudith K. Rigles	Dispatcher	435.00
	Louise Twyman	Discordance	485.00
	Grover & Fuller	Chef Chiles	535.00
	Harry Bible	<b>Caffles</b>	515.00
	Robert L. Mowery	<b>Uaffler</b>	515.00
	Ralph Murphy	Caffler	500.00
	Henry L. Patterson	<b>Caffer</b>	<b>515.00</b>
	Wiley Perkinson	<b>laftler</b>	515.00
	Shellby Robers	<b>Caffler</b>	515.00
	Young M. Thomas	(affler -	SIB-00
	Harley Stoe	<b>Gailer</b>	<b>515.00</b>
	Charlotte Bolden	Matron	365:00
٠.	Jewel Hardaway	Matron	365.00
	Mary Hunter	Matron	140.00
	Pauline Westbrooks	Materon	365,00
i	Edward & Russell	Giffes Deputy	875.00
	A. B. McGullough	Accord Coner Deputy	605 00
7. 	Rober & Cornish	Gifef of Detectives	660:00
	Thomas Beavers	Detective	570:00
	Earl H. Gant	Detective	570:00
-	Stanley Lewis	Detective	570:00
	Carl Locke	Detective	570:00
٠	Oscar McMillian	Detective	∄570±00∦
É	Wmy-Robbs	Detective	570.00
~	Clarence Schroyer	Detective The Total	570.00 570.00
: i	Meta Caracia de la companya de la companya de la companya de la companya de la companya de la companya de la companya de la companya de la companya de la companya de la companya de la companya de la companya de la companya de la companya de la companya de la companya de la companya de la companya de la companya de la companya de la companya de la companya de la companya de la companya de la companya de la companya de la companya de la companya de la companya de la companya de la companya de la companya de la companya de la companya de la companya de la companya de la companya de la companya de la companya della companya della companya de la companya della companya della companya della companya della companya della companya della companya della companya della companya della companya della companya della companya della companya della companya della companya della companya della companya della companya della companya della companya della companya della companya della companya della companya della companya della companya della companya della companya della companya della companya della companya della companya della companya della companya della companya della companya della companya della companya della companya della companya della companya della companya della companya della companya della companya della companya della companya della companya della companya della companya della companya della companya della companya della companya della companya della companya della companya della companya della companya della companya della companya della companya della companya della companya della companya della companya della companya della companya della companya della companya della companya della companya della companya della companya della companya della companya della companya della companya della companya della companya della companya della companya della companya della companya della companya della companya della companya della companya della companya della companya della companya della companya della companya della co	Detective	570 00 8
	Howard Shutters	Detective Willer Willer	£570.00
	C.QL. Westbrooks	Detective A Part of the Detective A Part of the Detective A Part of the Detective A Part of the Detective A Part of the Detective A Part of the Detective A Part of the Detective A Part of the Detective A Part of the Detective A Part of the Detective A Part of the Detective A Part of the Detective A Part of the Detective A Part of the Detective A Part of the Detective A Part of the Detective A Part of the Detective A Part of the Detective A Part of the Detective A Part of the Detective A Part of the Detective A Part of the Detective A Part of the Detective A Part of the Detective A Part of the Detective A Part of the Detective A Part of the Detective A Part of the Detective A Part of the Detective A Part of the Detective A Part of the Detective A Part of the Detective A Part of the Detective A Part of the Detective A Part of the Detective A Part of the Detective A Part of the Detective A Part of the Detective A Part of the Detective A Part of the Detective A Part of the Detective A Part of the Detective A Part of the Detective A Part of the Detective A Part of the Detective A Part of the Detective A Part of the Detective A Part of the Detective A Part of the Detective A Part of the Detective A Part of the Detective A Part of the Detective A Part of the Detective A Part of the Detective A Part of the Detective A Part of the Detective A Part of the Detective A Part of the Detective A Part of the Detective A Part of the Detective A Part of the Detective A Part of the Detective A Part of the Detective A Part of the Detective A Part of the Detective A Part of the Detective A Part of the Detective A Part of the Detective A Part of the Detective A Part of the Detective A Part of the Detective A Part of the Detective A Part of the Detective A Part of the Detective A Part of the Detective A Part of the Detective A Part of the Detective A Part of the Detective A Part of the Detective A Part of the Detective A Part of the Detective A Part of the Detective A Part of the Detective A Part of the Detective A Part of the Detect	(570.00 \$570.00)
1	Howard Snutters Ck Dx Westbrooks Cohn D. Holt Roy Hale Wm Robinson Cames Arrowood	Captain	600.00 600.00
Ť.	Roy Hale	Captain ( )	600.00
×	Wms Robinson	Captain	2600.00 x
	James Arrowood	Patrol Sergeant	570.00 m
7	Thomas Carmer 19 19 19 19 19 19 19 19 19 19 19 19 19	Patrol Sergeant	570.00°
Ų	Charles U. Shelton	Patrol Sergeant	4570.00
Š,	Marion J. Wilkey	Patrol Sergeant	,361.00°
*	- Robert F. Burkhart 👫 🤼 🤭	Patrolman	g535.00°
	Daniel E. Collins	Patrolman	<b>535'.00</b>
1	Homer Dawson	Patrolman	510.00
2	Robert Davis	Patrolman	.535.00,
	Sammy Dave	Patrolman	535.00
	Eben De Armond	Patrolman	210.00
	Buford Duggan	Patrolman	70.00
		Patrolman	140.00
	Dennis Huckabee	Patrolman	535.00
	Clyde Hullander		*535.00¢
	Max V. Hilton	Patrolman	535.00
	Sam James		535.00
	Melvin K. Johnson	Patrolman	535.00
	Thomas R. Johnson	Patrolman	535.00
	James O. Lane	Patrolman	535.00
	Bobby J. Leamon	Patrolman	510.00
	Marshall A. Lutes	Patrolman	495.00
S	Donald A. McCullough	Patrolman	535.00
	Fletcher D. Miller	Patrolman	535.00
	David Minnich	Patrolman	535.00
	R. L. Monger	Patrolman	535.00
	Bill Newell	Patrolman	267.50
	Fred Paul	Patrolman	535.00 ⁻
	Wm. E. Peace	Patrolman	535.00
	Ervin O. Partridge	Patrolman	535.00

		<u> </u>
Page 42-	•	<b>4</b> 0 €.
PAYROLIA FORB	me 1641 (Cantingal)	, to so
EMPLOYEE S OF THE SHERIFF FOR J	UNE TOTAL TOTAL	
	0	jana 00
Foster Phillips	Patrolman	555.00
Thomas Ratledge	Patrolman	535-00
Randall, Rich	Patrolman	535.00
Douglas Rutherford	Patrolman	<b>500.00</b> , °
Doughas Authorition	Patrolman	535 <del>1</del> 00 "
Fred Stafford	Patrolman	2021-00
Galvin Sivley		555.00
O. Harvey Steele	Patrolman	
Donald Thompson	Patrolman	510-00
Militan Wolfes	Patrolman	535.00
Willie Turner	Patrolman	535.00
Chester Westfield	Pat rolman	535.00
	Patrolman	555.00
James Wilken		535.00
B. A. Wilson	Patrolman	
Com Wilte	Patrolman	70.00
Bill Uren	Patrolman	535.00
Joe Bush	Patrolman -	<b>949-60</b> °
James Hardy	Patrolman	210.00
Claude Kersey	Court Offices	535.00
O O Games	Courts Officers	533400
B B Com	Process Server	460.00
* A L Dempsey		· 460.00
Win B. Drew	Process Server	460.00
James G. Holder	Process Server	
Bryant Turner	Process Server	433-433
Donald Allen	Special Officer	70.00 . %
Gack Balley	Special Officer	70.00
	Special Officer	70.00
James Brothers	Special Officer	70.00
Owen Burns		70.00
Blake Burton	Special Officer	
R. Frank Clark	Special Officer	<del>20-00</del>
Frank Coulter	Special Officer	70±00
Com B. Grawford	Special Officer	20.00
Terry Cars	Special Officer	70.00
	Special Officer	70.00
Win El Desha Co	Special Officer	70.00
Witchell Durham	शिवनहार त्राम्लक	
W. H. Garner	Special Officer	70.00
Wm. A. Goodman	Special Officer	<b>70.00</b>
George Hixson	Special Officer	70.00
James (), Hudson	Special Officer.	70.00
B. W. Canaway	Special Officer	70.00
	Special Officer	70.00
Wayne Johnson	Special Officer	70.00
Karey W. Kaley		
John Lanham	Special Officer	70.00
Kenneth Lee	Special Officer	770±000 ** \
Melvin Lovelady	Special Officer	770-00
Fdward Es Robinson	Special Officer	70:00
Leslie Satterfield	Special Offices	70.00
	Special Officer Special Officer	70.00
Oliver To Standifer	Special Officer	
Duther Tilley		
Wm Kay Robert Allen	Social Childer	mitor) 140.00
Robert Allen	Special Officer (Ua	mitor) 315.00
John Allison Harry Cooke E Jonah Harris		570:00
Harry Cooke	Givin Officer	570.00
F Jonah Harris	GIVII Officer	570.00
Theodore Hyatte	Givil Officer	570,00
Theodore myades	Givin Officer	570.00
W. J. Moore		
M. L. Price	Givil, Officers	570.00
E. J. Self Market	Givin Officers	570.00
Shelton Swafford	··· Givil Officer	570.00
Harry Weddle, Sr.	Givili Officer	570 00
		<b>4.</b> 2.51.735.50
Patrick, C. Hatfield	Alcoholic Officer	520,00
Fatrick) 5. Hatrielu		
		\$ 52,255.50
	Ioini Payroll	
	4. 地名美国德里特	

		No.
	REPORT OF DAVID M. RAMSEY, COUNTY COURT CLERK	
	FOR THE MONTH OF JUNE / 1971	
	David M. Ramsey \$ 1,375.00	
	Estil Varner 640.00 740.00 575.00	
-51	Mary Ella Foster 575.00 Donald Hixson, 640.00	
	Everett Schaerer 640.00	
	Edna Wiseman 550.00 Theresa Stanley 550.00	
	Minnie H. Wade, 525:00	
	Carolyn Williams 550.00	
3	Ruth E. Schmid Barbara Adams 525.00	
	Betty R: Lynch 525.00	
	Ray Fisher 525.00 Walter Newman 525.00	
	T.Gordon Baker 640.00 Carolyn Baggett 525.00	
	Dorothy Bowling 525.00	
	Betty Sutherland 525.00	
	Gwendolyn Fletcher 475.00 Frances Marlowe 550.00	•
	TOTAL REGULARS \$ 13,725.00	
	OTHER DISBURSEMENTS:	
	Extra Auto Clerks \$ 1,277.75	
	Auto Expense 350.00	
	Travel Expense 73.00 Refunded Fees 220.00	
	Postage 40.00 Mobile Home Inspector 200.00	
	. 2,160.75	
	, TOTAL OTHER	
	TOTAL DISBURSEMENTS \$ 15,885.75	
	FEES FOR JUNE, 1971 20,367.98	
	FEES FOR JUNE, 1971 20,367.98 PREVIOUSLY REPORTED FEES 29,163.54	
	TOTAL \$ 49,531.52	
1	LESS DISBURSEMENTS 15,885.75	
	TOTAL EXCESS FEES \$ 33,645.77	
1		
	This is to certify that this is a true and	
	correct report of the receipts and disburse-	
	ments for this period.	
	DAVID M. RAMSEY-COUNTY COURT CLERK	

# REPORT OF DAVID M. RAMSEY, COUNTY COURT CLERK

#### FOR THE MONTH OF JULY, 1971

Service and the service and the service and the service and the service and the service and the service and the service and the service and the service and the service and the service and the service and the service and the service and the service and the service and the service and the service and the service and the service and the service and the service and the service and the service and the service and the service and the service and the service and the service and the service and the service and the service and the service and the service and the service and the service and the service and the service and the service and the service and the service and the service and the service and the service and the service and the service and the service and the service and the service and the service and the service and the service and the service and the service and the service and the service and the service and the service and the service and the service and the service and the service and the service and the service and the service and the service and the service and the service and the service and the service and the service and the service and the service and the service and the service and the service and the service and the service and the service and the service and the service and the service and the service and the service and the service and the service and the service and the service and the service and the service and the service and the service and the service and the service and the service and the service and the service and the service and the service and the service and the service and the service and the service and the service and the service and the service and the service and the service and the service and the service and the service and the service and the service and the service and the service and the service and the service and the service and the service and the service and the service and the service and the service and the service and the service and the service and the service and th		
David M. Ramsey		6 17 <u>212 700</u>
Estil Varner		640.00
Joseph Tocco	•	740.00
Mary Ella Foster		<b>575</b> .00
Donald Hixson		640.00
Everett Schaerer		640.00
Edna Wiseman		<b>550.00</b>
Theresa Stanley		550.00
Minnie H. Wade		<b>525-00</b>
Kittie B:Wallace		<b>525.00</b>
Carolyn Williams		<b>3.550.00</b>
Ruth Eb Schmid		
Barbara Adams		
Betty Rb Bynch		<b>525-00</b>
Ray Fisher		525.00 ·
Walter Newman		<b>525:00</b>
T:Gordon Baker.		640:00
Carolyn Baggett		525:00
Dorothy Bowling		525 <b>:00</b>
Lilyan M. Lucas		** 550.00 ·
Betty Sutherland		525.00
Gwendolyn Fletche	r	475.00
Frances Marlowe .		550.00
		The state of the state of the state of the state of the state of the state of the state of the state of the state of the state of the state of the state of the state of the state of the state of the state of the state of the state of the state of the state of the state of the state of the state of the state of the state of the state of the state of the state of the state of the state of the state of the state of the state of the state of the state of the state of the state of the state of the state of the state of the state of the state of the state of the state of the state of the state of the state of the state of the state of the state of the state of the state of the state of the state of the state of the state of the state of the state of the state of the state of the state of the state of the state of the state of the state of the state of the state of the state of the state of the state of the state of the state of the state of the state of the state of the state of the state of the state of the state of the state of the state of the state of the state of the state of the state of the state of the state of the state of the state of the state of the state of the state of the state of the state of the state of the state of the state of the state of the state of the state of the state of the state of the state of the state of the state of the state of the state of the state of the state of the state of the state of the state of the state of the state of the state of the state of the state of the state of the state of the state of the state of the state of the state of the state of the state of the state of the state of the state of the state of the state of the state of the state of the state of the state of the state of the state of the state of the state of the state of the state of the state of the state of the state of the state of the state of the state of the state of the state of the state of the state of the state of the state of the state of the state of the state of the state of the state of the s
	TOTAL REGULARS	-\$13,925.00
Carried Late of the State of	1000	
OTHER DISBURSEMEN	TS:	
San San San San San San San San San San		

Extra Auto Clerks - \$1,781.82
Auto Expense - \$250.00
Refunded Fees - 6.00
FICA Tax - 33.16
Check Printing - ...29.06

TOTAL OTHER 2,100.04

TOTAL DISBURSEMENTS \$ 16,025.04

FEES FOR JULY, 1971 17,673.86
FEES PREVIOUSLY REPORTED 33,645.77

TOTAL- \$51,319.63

TOTAL EXCESS FEES \$ 35,294.59

This is to certify that this is a true and correct report of the receipts and disbursements for this period.

DAVID M. RAMSEY-COUNTY COURT CLERK

person, firm or corporation refuses to pay the charges set by the County Engineer, then the charge will be made against the bond of the person, firm, or corporation as heretofore provided.

BE IT FURTHER RESOLVED that it is hereby required that for every excavation made on County property, proper safeguards shall be provided against injury to the public. Barricades shall completely encircle all open excavations or trenches. When approved by the County Engineer, steel plates of sufficient strength may be used to cover excavation to prevent blocking of streets.

BE IT FURTHER RESOLVED that this Resolution take effect from and after its passage, the Public Welfare requiring it.

/s/ Frank Newell
MEMBER OF THE COUNTY COUNCIL

ON MOTION of Councilman Newell, seconded by Councilman Long, the foregoing Resolution was unanimously Adopted by Acclamation. Total present-5. Absent-0.

ON MOTION of Councilman Mayfield, seconded by Councilman Wilson, that the Reports of the various County Officials and County Institutions be accepted, treat same as read, approved, made a matter of record and filed. Total present-5. Absent-0.

(FOR PHOTOSTATS SEE PAGES 309-A THROUGH 309-X)

ON MOTION of Councilman Wilson, seconded by Councilman Newell, that Attorney
Leon Davis, one of the assistant County Attorneys, be discharged from this position,
and be paid two weeks severance salary. The foregoing Motion was Adopted on a Roll Call
vote, with the members of the County Council voting as follows: Councilman Long, "Aye";
Councilman Mayfield, "Nay"; Councilman Newell, "Aye"; Councilman Wilson, "Aye"; Judge
Frost, "Nay". Total "Aye" votes-3. Total "Nay" votes-2.

ON MOTION of Councilman Wilson, seconded by Councilman Long, that Ward Crutchfield be employed as an assistant County Attorney to replace Leon Davis, at a salary of \$6,900.00 per year.

ON MOTION of Councilman Mayfield to amend the above Motion that the hiring of a replacement for Mr. Davis be taken under advisement for thirty (30) days.

On a Roll Call vote the Motion to Amend made by Councilman Mayfield was defeated, with the members of the County Council voting as follows: Councilman Long, "Nay"; Councilman Mayfield, "Aye"; Councilman Newell, "Nay"; Councilman Wilson, "Nay"; Judge Frost, "Aye". Total "Aye" votes-2. Total "Nay" votes-3.

On a Roll Call vote, Ward Crutchfield was employed as an Assistant County Attorney, with the members of the County Council voting as follows: Councilman Long, "Aye"; Councilman Mayfield, "Nay"; Councilman Newell, "Aye"; Councilman Wilson, "Aye"; Judge Frost, "Nay". Total "Aye" votes-3. Total "Nay" votes-2.

#### AUGUST TERM 1971

#### AMENDMENTS--HAMILTON COUNTY ZONING REGULATIONS

Members of the Hamilton County Council heretofore met with the Staff of the Chattanooga-Hamilton County Regional Planning Commission and discussed in depth the need for certain amendments to the Hamilton County Zoning Regulations. The proposed amendments were presented to Members of the Council this day in final form, and on motion of Judge Frost, seconded by Councilman Wilson, and by unanimous vote the County Council authorized the County Manager to have the proper advertisement made giving notice of said proposed amendments, as is required by law, to-wit:

- To regulate outdoor shows, performances, festivals, exhibitions, racing events, and other gatherings, for purposes of entertainment and/or participations tions of an assembled groups of persons.
- 2. Apartment-Townhouse District
- 3. Multi-family District (allows Mobile Home Parks)
- 4. Area Exceptions for Townhouses, Condominiums, and Cooperative Apartments.
- 5. Conditional Permit Regulations for High-rise Multi-family Structures
- 6. Mobile Home ParkRegulations
- 7. Travel Trailer Camp Regulations
- 8. Amendments to the "Definitions" Section
- 9. Planned Unit Development
- 10. Flood Plain Regulations

ON MOTION of Judge Frost, seconded by Councilman Wilson, the foregoing Motion was unanimously Adopted by Acclamation. Total present-5. Absent-0.

ON MOTION of Councilman Mayfield, seconded by Judge Frost, the Meeting was adjourned.

CHAIRMAN

STATE OF TENNESSEE )

COUNTY OF HAMILTON )

WEDNESDAY, AUGUST 18, 1971

BE IT REMEMBERED, That on this the 18th day of August, 1971, a Regular Meeting of the County Council was begun and held at the Courthouse, in the City of Chattanooga, when the following proceedings were had, to-wit:-

Present and presiding, the Honorable Chester L. Frost, Chairman.

The County Court Clerk called the Roll of the Council, and the following, constituting a Quorum, answered to their names: Councilman Long, Councilman Mayfield, Councilman Newell, Councilman Wilson and Judge Frost. Total present-5. Absent-0.

The Invocation was given by Reverend Donald A. Givens, Pastor of the St. Elmo Avenue Baptist Church, who was County Chaplain for the day.

ON MOTION of Councilman Mayfield, 'seconded by Councilman Wilson, to dispense with the reading of the Minutes of the previous Meeting, treat same as read, approved, made a matter of record and filed. The foregoing Motion was unanimously Adopted by Acclamation. Total present-5. Absent-0.

ON MOTION of Councilman Mayfield, seconded by Councilman Wilson, to refer to the County Engineer for his investigation the complaint of Mr. Herman Strother, property owner, on the overflow of Falling Water Creek. The County Engineer will report back to the County Council. The foregoing Motion was unanimously Adopted by Acclamation. Total present-5. Absent-0.

RESOLUTION-TITLE-REZONING FROM AGRICULTURAL DISTRICT
TO LOCAL BUSINESS DISTRICT A TRACT OF LAND LOCATED AT
5427 HIXSON PIKE, BEING ON THE NORTH SIDE OF HIXSON
PIKE AND THE WEST LINE OF SKILLERN DRIVE. LOT 4 OF
GADD AND SKILLERNS SUBDIVISION OF LOTS 1 THRU 4 OF THE LONG HIXSON SUBDIVISION AS SHOWN BY PLAT OF RECORD IN
PLAT BOOK 15, PAGE 78, IN THE REGISTER'S OFFICE,
HAMILTON COUNTY, TENNESSEE.

BE IT RESOLVED, BY THE COUNTY COUNCIL OF HAMILTON COUNTY, TENNESSEE, IN SESSION ASSEMBLED:-

WHEREAS, Mr. Jack E. Crittenden petitioned The Chattanooga-Hamilton County'
Regional Planning Commission to rezone a tract of land located at 5427 Hixson Pike, and
said Planning Commission after hearing recommended that said petition be approved; and

WHEREAS, Mr. Crittenden requested that the County Council consider said petition and notice has been published in a newspaper in general circulation in Hamilton County that the County Council would hold a public hearing on July 21, 1971, concerning the passage of this Resolution as required by law, and such hearing having been held.

NOW, THEREFORE, BE IT RESOLVED, BY THE COUNTY COUNCIL OF HAMILTON COUNTY,

TENNESSEE, IN SESSION ASSEMBLED: That the Zoning Resolution of Hamilton County be amended to rezone from Agricultural District to Local Business District a tract of land located at 5427 Hixson Pike, being on the North side of Hixson Pike and the West line of

#### <u>AUGUST TERM 1971</u>

Skillern Drive. Lot 4 of Gadd and Skillerns Subdivision of Lots 1 thru 4 of the Long
Hixson Subdivision as shown by Plat of Record in Plat Book 15, Page 78, in the Register's
Office of Hamilton County, Tennessee.

BE IT FURTHER RESOLVED, that this Resolution take effect from and after its passage, the public welfare requiring it.

/s/ Bob Long
MEMBER OF THE COUNTY COUNCIL

ON MOTION of Councilman Long, seconded by Councilman Mayfield, the foregoing Resolution was unanimously Adopted by Acclamation. Total present-5. Absent-0.

RESOLUTION-TITLE-REZONING FROM AGRICULTURAL DISTRICT TO TOURIST COURT AND MOTEL DISTRICT A TRACT OF LAND LOCATED ON THE SOUTH LINE OF SUE DRIVE, SOME .2 MILES EAST OF GREEN SHANTY ROAD. THIS TRACT BEGINS AT A POINT IN THE WEST LINE OF THE SW QUARTER OF SECTION 30, TWP 4, R. 3W, 429° SOUTH OF THE CENTERLINE OF SAID SECTION AND EXTENDS SW ALONG THE WESTERN LINE OF SECTION 30, FOR 684.5°, THENCE SE, BETWEEN PARALLEL LINES, FOR 940°. EXCLUDING THEREFROM A 30° ROW ON THE WESTERN LINE AND THE ROW OF SUE DR. WHICH CROSSES SAID PROPERTY.

. BE IT RESOLVED, BY THE COUNTY COUNCIL OF HAMILTON COUNTY, TENNESSEE, IN SESSION ASSEMBLED:-

WHEREAS, Mr. Joseph W. Oliver petitioned the Chattanooga-Hamilton County
Regional Planning Commission to rezone a tract of land located on the South line of Sue
Drive, some .2 miles East of Green Shanty Road, and said Planning Commission after hearing recommended that said petition be denied; and

WHEREAS, Mr. Oliver requested that the County Council consider said petition and notice has been published in a newspaper in general circulation in Hamilton County that the County Council would hold a public hearing on August 18, 1971, concerning the passage of this Resolution, as required by law, and such hearing having been held.

NOW, THEREFORE, BE IT RESOLVED, BY THE COUNTY COUNCIL OF HAMILTON COUNTY,

TENNESSEE, IN SESSION ASSEMBLED: That the Zoning Resolution of Hamilton County be amended to rezone from Agricultural District to Tourist Court and Motel District a tract of land located on the South line of Sue Drive, some .2 miles East of Green Shanty Road. This tract begins at a point in the West line of the SW Quarter of Section 30, TWP 4, R.3W,

429' South of the centerline of said Section and extends SW along the Western line of Section 30, for 684.5', thence SE, between parallel lines, for 940'. Excluding therefrom a 30' row on the Western line and the row of Sue Drive which crosses said property.

BE IT FURTHER RESOLVED, that this resolution take effect from and after its passage, the public welfare requiring it.

/s/ Chester L. Frost
MEMBER OF THE COUNTY COUNCIL

Action taken ____DENIED

ON MOTION of Judge Frost, seconded by Councilman Wilson, the foregoing Resolution was unanimously <u>DENIED</u> by Acclamation. Total present-5. Absent-0.

#### - ' <u>AUGUST TERM</u> '1971

ON MOTION of Judge Frost, seconded by Councilman Newell, to employ Mr. Donald Eugene Downey as County Auditor, at a salary of \$14,000 00 per year. The foregoing Motion was unanimously Adopted on a Roll Call vote, with the following members of the County Council being present and voting "Aye": Councilman Long, Councilman Mayfield, Councilman Newell, Councilman Wilson and Judge Frost. Total present-5. Absent-0.

RESOLUTION-TITLE-ADOPTING AGREEMENT WITH TENNESSEE VALLEY AUTHORITY RELATING TO HIGHWAY ADJUSTMENTS IN, AROUND, AND NEAR THE SEQUOYAH NUCLEAR PLANT.

BE IT RESOLVED, BY THE COUNTY COUNCIL OF HAMILTON COUNTY, TENNESSEE, IN SESSION ASSEMBLED:-

whereas, the Tennessee Valley Authority is engaged in the construction of a new nuclear electric power generating plant, known as the Sequoyah Nuclear Plant at a site opposite approximate river mile 484.5 on the Tennessee River (Chickamauga Reservoir); and

WHEREAS, this is a tremendous undertaking that will involve the changing and improving of certain streets and highways. The construction, maintenance, and operation of an access railroad and highway will result in the closing or taking or adverse effect upon certain roads, streets, highways, located wholly or partly within Hamilton County and the City of Soddy-Daisy, Tennessee; and

WHEREAS, Hamilton County is entering into an agreement with the Tennessee

Valley Authority concerning the performance of road, and highway construction and/or

relocation work made necessary by the construction of the access railroad and highway;

and

wherein the Tennessee Valley Authority will at its own expense perform certain work herein. A copy of said contract is on file in the County Court Clerk's Office.

NOW, THEREFORE, BE IT RESOLVED THAT THE COUNTY COUNCIL, hereby enters into said agreement, and authorizes the County Judge and the County Manager to execute the formal contract to carry out this agreement.

and the second section of the Contract Con-

the contract of the second second second second second second second second second second second second second

/s/ Chester L. Frost
MEMBER OF THE COUNTY COUNCIL

ON MOTION of Judge Frost, seconded by Councilman Wilson, the foregoing Resolution was unanimously Adopted on a Roll Call vote, with the following members of the Council being present and voting "Aye": Councilman Long, Councilman Mayfield, Councilman Newell, Councilman Wilson and Judge Frost. Total present-5. Absent-0.

RESOLUTION-TITLE-AWARDING BID FOR FIRE, THEFT AND LIABILITY INSURANCE TO HARTFORD INSURANCE COMPANY ON COUNTY VEHICLES IN THE AMOUNT OF \$25,463.00.

BE IT RESOLVED, BY THE COUNTY COUNCIL OF HAMILTON COUNTY, TENNESSEE, IN SESSION ASSEMBLED:-

WHEREAS, Hartford Insurance Company has made a bid through Caldwell and Associates in accordance with the law for fire, theft and liability insurance on County vehicles.

# $\underline{\mathbf{A}} \ \underline{\mathbf{U}} \ \underline{\mathbf{G}} \ \underline{\mathbf{U}} \ \underline{\mathbf{S}} \ \underline{\mathbf{T}} \ \underline{\mathbf{T}} \ \underline{\mathbf{E}} \ \underline{\mathbf{R}} \ \underline{\mathbf{M}} \ \underline{\mathbf{M}} \ \underline{\mathbf{M}} \ \underline{\mathbf{M}} \ \underline{\mathbf{M}} \ \underline{\mathbf{M}} \ \underline{\mathbf{M}} \ \underline{\mathbf{M}} \ \underline{\mathbf{M}} \ \underline{\mathbf{M}} \ \underline{\mathbf{M}} \ \underline{\mathbf{M}} \ \underline{\mathbf{M}} \ \underline{\mathbf{M}} \ \underline{\mathbf{M}} \ \underline{\mathbf{M}} \ \underline{\mathbf{M}} \ \underline{\mathbf{M}} \ \underline{\mathbf{M}} \ \underline{\mathbf{M}} \ \underline{\mathbf{M}} \ \underline{\mathbf{M}} \ \underline{\mathbf{M}} \ \underline{\mathbf{M}} \ \underline{\mathbf{M}} \ \underline{\mathbf{M}} \ \underline{\mathbf{M}} \ \underline{\mathbf{M}} \ \underline{\mathbf{M}} \ \underline{\mathbf{M}} \ \underline{\mathbf{M}} \ \underline{\mathbf{M}} \ \underline{\mathbf{M}} \ \underline{\mathbf{M}} \ \underline{\mathbf{M}} \ \underline{\mathbf{M}} \ \underline{\mathbf{M}} \ \underline{\mathbf{M}} \ \underline{\mathbf{M}} \ \underline{\mathbf{M}} \ \underline{\mathbf{M}} \ \underline{\mathbf{M}} \ \underline{\mathbf{M}} \ \underline{\mathbf{M}} \ \underline{\mathbf{M}} \ \underline{\mathbf{M}} \ \underline{\mathbf{M}} \ \underline{\mathbf{M}} \ \underline{\mathbf{M}} \ \underline{\mathbf{M}} \ \underline{\mathbf{M}} \ \underline{\mathbf{M}} \ \underline{\mathbf{M}} \ \underline{\mathbf{M}} \ \underline{\mathbf{M}} \ \underline{\mathbf{M}} \ \underline{\mathbf{M}} \ \underline{\mathbf{M}} \ \underline{\mathbf{M}} \ \underline{\mathbf{M}} \ \underline{\mathbf{M}} \ \underline{\mathbf{M}} \ \underline{\mathbf{M}} \ \underline{\mathbf{M}} \ \underline{\mathbf{M}} \ \underline{\mathbf{M}} \ \underline{\mathbf{M}} \ \underline{\mathbf{M}} \ \underline{\mathbf{M}} \ \underline{\mathbf{M}} \ \underline{\mathbf{M}} \ \underline{\mathbf{M}} \ \underline{\mathbf{M}} \ \underline{\mathbf{M}} \ \underline{\mathbf{M}} \ \underline{\mathbf{M}} \ \underline{\mathbf{M}} \ \underline{\mathbf{M}} \ \underline{\mathbf{M}} \ \underline{\mathbf{M}} \ \underline{\mathbf{M}} \ \underline{\mathbf{M}} \ \underline{\mathbf{M}} \ \underline{\mathbf{M}} \ \underline{\mathbf{M}} \ \underline{\mathbf{M}} \ \underline{\mathbf{M}} \ \underline{\mathbf{M}} \ \underline{\mathbf{M}} \ \underline{\mathbf{M}} \ \underline{\mathbf{M}} \ \underline{\mathbf{M}} \ \underline{\mathbf{M}} \ \underline{\mathbf{M}} \ \underline{\mathbf{M}} \ \underline{\mathbf{M}} \ \underline{\mathbf{M}} \ \underline{\mathbf{M}} \ \underline{\mathbf{M}} \ \underline{\mathbf{M}} \ \underline{\mathbf{M}} \ \underline{\mathbf{M}} \ \underline{\mathbf{M}} \ \underline{\mathbf{M}} \ \underline{\mathbf{M}} \ \underline{\mathbf{M}} \ \underline{\mathbf{M}} \ \underline{\mathbf{M}} \ \underline{\mathbf{M}} \ \underline{\mathbf{M}} \ \underline{\mathbf{M}} \ \underline{\mathbf{M}} \ \underline{\mathbf{M}} \ \underline{\mathbf{M}} \ \underline{\mathbf{M}} \ \underline{\mathbf{M}} \ \underline{\mathbf{M}} \ \underline{\mathbf{M}} \ \underline{\mathbf{M}} \ \underline{\mathbf{M}} \ \underline{\mathbf{M}} \ \underline{\mathbf{M}} \ \underline{\mathbf{M}} \ \underline{\mathbf{M}} \ \underline{\mathbf{M}} \ \underline{\mathbf{M}} \ \underline{\mathbf{M}} \ \underline{\mathbf{M}} \ \underline{\mathbf{M}} \ \underline{\mathbf{M}} \ \underline{\mathbf{M}} \ \underline{\mathbf{M}} \ \underline{\mathbf{M}} \ \underline{\mathbf{M}} \ \underline{\mathbf{M}} \ \underline{\mathbf{M}} \ \underline{\mathbf{M}} \ \underline{\mathbf{M}} \ \underline{\mathbf{M}} \ \underline{\mathbf{M}} \ \underline{\mathbf{M}} \ \underline{\mathbf{M}} \ \underline{\mathbf{M}} \ \underline{\mathbf{M}} \ \underline{\mathbf{M}} \ \underline{\mathbf{M}} \ \underline{\mathbf{M}} \ \underline{\mathbf{M}} \ \underline{\mathbf{M}} \ \underline{\mathbf{M}} \ \underline{\mathbf{M}} \ \underline{\mathbf{M}} \ \underline{\mathbf{M}} \ \underline{\mathbf{M}} \ \underline{\mathbf{M}} \ \underline{\mathbf{M}} \ \underline{\mathbf{M}} \ \underline{\mathbf{M}} \ \underline{\mathbf{M}} \ \underline{\mathbf{M}} \ \underline{\mathbf{M}} \ \underline{\mathbf{M}} \ \underline{\mathbf{M}} \ \underline{\mathbf{M}} \ \underline{\mathbf{M}} \ \underline{\mathbf{M}} \ \underline{\mathbf{M}} \ \underline{\mathbf{M}} \ \underline{\mathbf{M}} \ \underline{\mathbf{M}} \ \underline{\mathbf{M}} \ \underline{\mathbf{M}} \ \underline{\mathbf{M}} \ \underline{\mathbf{M}} \ \underline{\mathbf{M}} \ \underline{\mathbf{M}} \ \underline{\mathbf{M}} \ \underline{\mathbf{M}} \ \underline{\mathbf{M}} \ \underline{\mathbf{M}} \ \underline{\mathbf{M}} \ \underline{\mathbf{M}} \ \underline{\mathbf{M}} \ \underline{\mathbf{M}} \ \underline{\mathbf{M}} \ \underline{\mathbf{M}} \ \underline{\mathbf{M}} \ \underline{\mathbf{M}} \ \underline{\mathbf{M}} \ \underline{\mathbf{M}} \ \underline{\mathbf{M}} \ \underline{\mathbf{M}} \ \underline{\mathbf{M}} \ \underline{\mathbf{M}} \ \underline{\mathbf{M}} \ \underline{\mathbf{$

NOW THEREFORE, BE IT RESOLVED BY THE COUNTY COUNCIL IN SESSION ASSEMBLED: That the bid of Hartford Insurance Company in the amount of \$25,463.00 be accepted.

BE IT FURTHER RESOLVED, That this Resolution take effect from and after its passage, the public welfare requiring it.

United to the mostle wide of the Louisian

/s/ Luke Wilson
MEMBER OF THE COUNTY COUNCIL

ON MOTION of Councilman Wilson, seconded by Councilman Mayfield, the foregoing Resolution was unanimously Adopted on a Roll Call vote, with the following members of the County Council being present and voting "Aye": Councilman Long, Councilman Mayfield, Councilman Newell, Councilman Wilson and Judge Frost. Total present-5. Absent-0.

ON MOTION of Judge Frost, seconded by Councilman Mayfield, that Mr. Hugh O. Maclellan, Jr. be appointed to the Juvenile Court Commission for a period of three (3) years. The foregoing Motion was unanimously Adopted by Acclamation. Total present-5. Absent-0.

ON MOTION of Councilman Long, seconded by Councilman Wilson, to authorize the County Manager to advertise for bids for the sale of surplus property of the Department of Education, located on Bonny Oaks Drive. The foregoing Motion was unanimously Adopted by Acclamation. Total present-5. Absent-0.

tot in 1895 de di alle 1862 di medicale in 2000 dei dan di alle delle Aben di

ON MOTION of Councilman Mayfield, seconded by Councilman Wilson, to grant the request of Dr. Sam McConnell for the approval of the Council to notify the Hamilton County Board of Education, that if it were determined necessary suit might be brought in the name of Hamilton County, to challenge the validity of a Chattanooga annexation proposal which would leave certain schools in the area under the county's jurisdiction. The foregoing Motion was unanimously Adopted by Acclamation. Total present-5. Absent-0.

Superintendent Sam McConnell met in executive session with the Members of the County Council today to discuss the order being entered in case of State of Tennessee, ex rel., J. L. Roberts, et al., Plaintiffs, versus City of Chattanooga, Tennessee, et al., Defendants, No. 11077-J in the Circuit Court of Hamilton County, Tennessee, Division II.

Sup. McConnell advised the Council he felt like the City Commission was attempting to turn certain City schools over to the Hamilton CountyBoard of Education to operate without submitting the question to the people of the City as is required by law. He further felt that such action would involve the Hamilton County Board of Education in the present Federal Court lawsuit wherein the City Schools are under the orders of the Court to follow a plan approved by the Court.

There was a question as to whether the Hamilton County Board of Education could proceed into a Court of competent jurisdiction to determine whether the order in said case was valid under the existing law. Dr. McConnell indicated he would like to have the approval of the Council to notify the Hamilton County Board of Education that if it were determine necessary said suit might be brought in the name of Hamilton County.

and the state of the grade that is also and and we also the

#### $\underline{A} \ \underline{U} \ \underline{G} \ \underline{U} \ \underline{S} \ \underline{T} \qquad \underline{T} \ \underline{E} \ \underline{R} \ \underline{M} \qquad \underline{1} \ \underline{9} \ \underline{7} \ \underline{1}$

It was the unanimous vote of the Council to grant Supt. McConnell this authority. This means that the Board of Education as well as Hamilton County may file appropriate Court action to determine the validity of the action so taken.

RESOLUTION-TITLE-ACCEPTING BID OF FORREST CATE FORD, INC. FOR ONE NEW 1971 MODEL 4 DOOR SEDAN FOR THE ALCOHOLIC REHABILITATION OFFICER IN THE AMOUNT OF \$3098.37.

BE IT RESOLVED, BY THE COUNTY COUNCIL OF HAMILTON COUNTY, TENNESSEE, IN SESSION ASSEMBLED:-

WHEREAS, in response to public advertisement bids were received for the purchase of one new automobile and,

WHEREAS, the bid of Forrest Cate Ford was considered the lowest and best bid received.

NOW THEREFORE BE IT RESOLVED BY THE COUNTY COUNCIL OF HAMILTON COUNTY,
TENNESSEE IN SESSION ASSEMBLED: That the Purchasing Agent is hereby authorized to
accept the bid of Forrest Cate Ford for one new automobile in the amount of \$3098.37.

Same to be paid out of the County General Fund.

BE IT FURTHER RESOLVED: That this resolution take effect from and after its passage, the public welfare requiring it.

and place the Mark and the properties of the control of the State of the State of the State of the State of the State of the State of the State of the State of the State of the State of the State of the State of the State of the State of the State of the State of the State of the State of the State of the State of the State of the State of the State of the State of the State of the State of the State of the State of the State of the State of the State of the State of the State of the State of the State of the State of the State of the State of the State of the State of the State of the State of the State of the State of the State of the State of the State of the State of the State of the State of the State of the State of the State of the State of the State of the State of the State of the State of the State of the State of the State of the State of the State of the State of the State of the State of the State of the State of the State of the State of the State of the State of the State of the State of the State of the State of the State of the State of the State of the State of the State of the State of the State of the State of the State of the State of the State of the State of the State of the State of the State of the State of the State of the State of the State of the State of the State of the State of the State of the State of the State of the State of the State of the State of the State of the State of the State of the State of the State of the State of the State of the State of the State of the State of the State of the State of the State of the State of the State of the State of the State of the State of the State of the State of the State of the State of the State of the State of the State of the State of the State of the State of the State of the State of the State of the State of the State of the State of the State of the State of the State of the State of the State of the State of the State of the State of the State of the State of the State of the State of the State of the State of the State of

/s/ Luke Wilson

MEMBER OF THE COUNTY COUNCIL

ON MOTION of Councilman Wilson, seconded by Councilman Newell, the foregoing Resolution was unanimously Adopted on a Roll Call vote, with the following members of the County Council being present and voting "Aye": Councilman Long, Councilman Mayfield, Councilman Newell, Councilman Wilson and Judge Frost. Total present-5. Absent-0.

RESOLUTION-TITLE-ACCEPTING BID OF CHATTANOOGA PAPER AND WOODENWARE CO. FOR PAPER PRODUCTS FOR HAMILTON COUNTY STORES FOR:

'2400 CS. PAPER TOWELS AT \$2.98 CS.

300 CS. #1068 SERVICE ROLL TOILET SHEETS AT \$9.81 CS. 100 CS. #154 TWO FOLD TOILET TISSUE AT \$10.55 CS.

BE IT RESOLVED, BY THE COUNTY COUNCIL OF HAMILTON COUNTY, TENNESSEE, IN SESSION ASSEMBLED:-

WHEREAS, in response to public advertisement bids were received for the purchase of Paper Products.

NOW THEREFORE BE IT RESOLVED BY THE COUNTY COUNCIL OF HAMILTON COUNTY,
TENNESSEE IN SESSION ASSEMBLED: That the Purchasing Agent is hereby authorized to accept
the bid of Chattanooga Paper and Woodenware Co. for Paper Products.

Same to be paid out of County General Fund.

BE IT FURTHER RESOLVED: That this resolution take effect from and after its passage, the public welfare requiring it.

/s/ Luke Wilson
MEMBER OF THE COUNTY COUNCIL

#### AUGUST TERM 1971

ON MOTION of Councilman Wilson, seconded by Councilman Newell, the foregoing Resolution was unanimously Adopted on a Roll Call Vote, with the following members of the County Council being present and voting "Aye": Councilman Long, Councilman Mayfield, Councilman Newell, Councilman Wilson and Judge Frost. Total present-5. Absent-0.

RESOLUTION-TITLE-ACCEPTING BID OF THURMAN BRYANT ELECTRIC SUPPLY FOR THE PURCHASE OF VARIOUS LIGHT BULBS.

Post of the Control Administration of the State of the Control of the Control

BE IT RESOLVED, BY THE COUNTY COUNCIL OF HAMILTON COUNTY, TENNESSEE, IN SESSION ASSEMBLED:-

WHEREAS, in response to public advertisement bids were received for the purchase of Various sizes of Light Bulbs.

WHEREAS, the bid of Thurman Bryant Electric Company was considered the lowest and best bid received.

NOW THEREFORE BE IT RESOLVED BY THE COUNTY COUNCIL OF HAMILTON COUNTY,

TENNESSEE IN SESSION ASSEMBLED: That the Purchasing Agent is hereby authorized to accept

the bid of Thurman Bryant Electric Company for Various Sizes of Light Bulbs in the amount

of \$7926.36. This bid meet specifications.

Same to be paid out of County General Fund.

BE IT FURTHER RESOLVED: That this resolution take effect from and after its passage, the public welfare requiring it.

/s/ Luke Wilson
MEMBER OF THE COUNTY COUNCIL

ON MOTION of Councilman Wilson, seconded by Councilman Mayfield, the foregoing Resolution was unanimously Adopted on a Roll Call vote, with the following members of the County Council being present and voting "Aye": Councilman Long, Councilman Mayfield, Councilman Newell, Councilman Wilson and Judge Frost. Total present-5. Absent-0.

RESOLUTION-TITLE-ACCEPTING THE BID OF BEN O'NEAL AND COMPANY FOR HEATING EQUIPMENT IN THE AMOUNT OF \$2,651.04.

BE IT RESOLVED, BY THE COUNTY COUNCIL OF HAMILTON COUNTY, TENNESSEE, IN SESSION ASSEMBLED:-

WHEREAS, a bid has been received to supply heating equipment for the various offices at the Hamilton County Court House (list attached).

NOW, THEREFORE, BE IT RESOLVED, that the Purchasing Agent is hereby authorized to accept the bid. Same to be paid out of the Capital Outlay Fund.

BE IT FURTHER RESOLVED, that this Resolution take effect from and after its passage, the public welfare requiring it.

/s/ Frank Newell
MEMBER OF THE COUNTY COUNCIL

ON MOTION of Councilman Newell, seconded by Councilman Wilson, the foregoing
Resolution was unanimously Adopted on a Roll Call vote, with the following members of
the County Council being present and voting "Aye": Councilman Long, Councilman Mayfield,

#### AUGUST TERM 1971

Councilman Newell, Councilman Wilson and Judge Frost. Total present-5. Absent-0.

BEN O'NEAL AND COMPANY

QUOTATION

Manufacturers Representatives

Post Office Box 5

Plumbing * Heating * Air Conditioning * Ventilating Chattanooga, Tenn. 37401

Hamilton County Maintenance Dept. Job Hamilton County Court House Location

.. Bid Date. 5/12/71

Architect Engineer

Complying with request we are pleased to quote you as follows:

#### JUDGE FRANKS OFFICE

1 - 5' Section Sterling 12" Hi-Pak Baseboard Radiation

#### and the state of the state of the state of the state of the state of the state of the state of the state of the state of the state of the state of the state of the state of the state of the state of the state of the state of the state of the state of the state of the state of the state of the state of the state of the state of the state of the state of the state of the state of the state of the state of the state of the state of the state of the state of the state of the state of the state of the state of the state of the state of the state of the state of the state of the state of the state of the state of the state of the state of the state of the state of the state of the state of the state of the state of the state of the state of the state of the state of the state of the state of the state of the state of the state of the state of the state of the state of the state of the state of the state of the state of the state of the state of the state of the state of the state of the state of the state of the state of the state of the state of the state of the state of the state of the state of the state of the state of the state of the state of the state of the state of the state of the state of the state of the state of the state of the state of the state of the state of the state of the state of the state of the state of the state of the state of the state of the state of the state of the state of the state of the state of the state of the state of the state of the state of the state of the state of the state of the state of the state of the state of the state of the state of the state of the state of the state of the state of the state of the state of the state of the state of the state of the state of the state of the state of the state of the state of the state of the state of the state of the state of the state of the state of the state of the state of the state of the state of the state of the state of the state of the state of the state of the state of the state of the state of the state of the state of t CIRCUIT COURT CLERK PRIVATE OFFICE

1 - 5' Section-Sterling 12" Hi-Pak Baseboard Radiation :

# SESSIONS COURT (ROOM 10)

1 - 14' Section Sterling 12" Hi-Pak Baseboard Radiation

#### ARCH TRIMBLE TAX ASSESSORS PRIVATE OFFICE

1 - 14'-11" Section Sterling 12" Hi-Pak Baseboard Radiation

#### NEXT OFFICE TO ARCH. TRIMBLE'S

1 - 7'-5" Section Sterling 12" Hi-Pak Baseboard Radiation

## BILL NOBLES OFFICE ...

1 - 14'-11" Section Sterling 12" Hi-Pak Baseboard Radiation

#### TRUSTEE'S MAIN OFFICE

60 Ft. - SB- Sterling (Sterwyn) Wall Hung Radiation

#### COUNTY COURT CLERKS OFFICE UNDER WINDOW

1 - 11'-2汽" Section SB - Sterling (Sterwyn) Wall Hung Radiation

## COUNTY COURT CLERKS LARGE OFFICE

1 - 19' - 10" Section SB Sterling (Sterwyn) Wall Hung Radiation

The first of the second second second second second second second second second second second second second second second second second second second second second second second second second second second second second second second second second second second second second second second second second second second second second second second second second second second second second second second second second second second second second second second second second second second second second second second second second second second second second second second second second second second second second second second second second second second second second second second second second second second second second second second second second second second second second second second second second second second second second second second second second second second second second second second second second second second second second second second second second second second second second second second second second second second second second second second second second second second second second second second second second second second second second second second second second second second second second second second second second second second second second second second second second second second second second second second second second second second second second second second second second second second second second second second second second second second second second second second second second second second second second second second second second second second second second second second second second second second second second second second second second second second second second second second second second second second second second second second second second second second second second second second second second second second second second second second second second second second second second second second second second second second second second second second second second second

## CHANCERY COURT - MAIN COURT ROOM

2 - 12' Sections SB Sterling (Sterwyn) Wall Hung Radiation

#### CLERK AND MASTERS OFFICE

a the appearance of the

61 Ft. - SB Sterling (Sterwyn) Wall Hung Radiation

#### CIRCUIT COURT CLERK (LUCILLE HIXSON)

Statement and the first property of the contract of the contract of the contract of the contract of the contract of the contract of the contract of the contract of the contract of the contract of the contract of the contract of the contract of the contract of the contract of the contract of the contract of the contract of the contract of the contract of the contract of the contract of the contract of the contract of the contract of the contract of the contract of the contract of the contract of the contract of the contract of the contract of the contract of the contract of the contract of the contract of the contract of the contract of the contract of the contract of the contract of the contract of the contract of the contract of the contract of the contract of the contract of the contract of the contract of the contract of the contract of the contract of the contract of the contract of the contract of the contract of the contract of the contract of the contract of the contract of the contract of the contract of the contract of the contract of the contract of the contract of the contract of the contract of the contract of the contract of the contract of the contract of the contract of the contract of the contract of the contract of the contract of the contract of the contract of the contract of the contract of the contract of the contract of the contract of the contract of the contract of the contract of the contract of the contract of the contract of the contract of the contract of the contract of the contract of the contract of the contract of the contract of the contract of the contract of the contract of the contract of the contract of the contract of the contract of the contract of the contract of the contract of the contract of the contract of the contract of the contract of the contract of the contract of the contract of the contract of the contract of the contract of the contract of the contract of the contract of the contract of the contract of the contract of the contract of the contract of the contra 26 Ft. - SB Sterling (Sterwyn) wall hung radiation

#### TAX ASSESSORS OFFICE UNDER WINDOW

13 Ft. - SB Sterling (Sterwyn) Wall hung radiation

the state of the state of the state of the state of the state of the state of the state of the state of the state of the state of the state of the state of the state of the state of the state of the state of the state of the state of the state of the state of the state of the state of the state of the state of the state of the state of the state of the state of the state of the state of the state of the state of the state of the state of the state of the state of the state of the state of the state of the state of the state of the state of the state of the state of the state of the state of the state of the state of the state of the state of the state of the state of the state of the state of the state of the state of the state of the state of the state of the state of the state of the state of the state of the state of the state of the state of the state of the state of the state of the state of the state of the state of the state of the state of the state of the state of the state of the state of the state of the state of the state of the state of the state of the state of the state of the state of the state of the state of the state of the state of the state of the state of the state of the state of the state of the state of the state of the state of the state of the state of the state of the state of the state of the state of the state of the state of the state of the state of the state of the state of the state of the state of the state of the state of the state of the state of the state of the state of the state of the state of the state of the state of the state of the state of the state of the state of the state of the state of the state of the state of the state of the state of the state of the state of the state of the state of the state of the state of the state of the state of the state of the state of the state of the state of the state of the state of the state of the state of the state of the state of the state of the state of the state of the state of the state of the state of the state of the s ALL THE ABOVE RADIATION FOR THE NET PRICE OF \$2,651.04

F. O. B. FACTORY WITH FREIGHT ALLOWED TO CHATTANOOGA

TERMS: NET 30 DAYS

RESOLUTION-TITLE-AUTHORIZING THE COUNTY MANAGER TO APPLY FOR FUNDS UNDER THE EMERGENCY EMPLOYMENT ACT.

BE IT RESOLVED, BY THE COUNTY COUNCIL OF HAMILTON COUNTY, TENNESSEE, IN

#### <u>AUGUST TERM 1971</u>

WHEREAS, unemployment is a serious problem in Hamilton County; and
WHEREAS, the departments of the government of Hamilton County need additional
manpower; and

WHEREAS, the Emergency Employment Act of 1971 is designed to provide jobs to the unemployed in public agencies with manpower shortages; and

WHEREAS, County Judge Frost and County Manager Roberts have verified that Hamilton County qualifies for \$121,200 under the guidelines of the Emergency Employment Act of 1971.

BE IT RESOLVED, that County Manager Roberts is authorized to inventory the personnel needs of the departments of the government of Hamilton County, as well as the agencies to which it contributes support; to determine the areas of greatest manpower need and the jobs that can best be provided within the guidelines of the legislation; to prepare and submit to the U. S. Department of Labor an application for Initial Funding in the amount of \$24,240 by August 26,1971; and to prepare and present to the Hamilton County Council an Application Package for Balance of Funds by September 15, 1971.

BE IT FURTHER RESOLVED, that this Resolution take effect from and after its passage, the public welfare requiring it.

/s/ Jack D. Mayfield
MEMBER OF THE COUNTY COUNCIL

ON MOTION of Councilman Mayfield, seconded by Councilman Wilson, the foregoing Resolution was unanimously Adopted on a Roll Call vote, with the following members of the County Council being present and voting "Aye": Councilman Long, Councilman Mayfield, Councilman Wewell, Councilman Wilson and Judge Frost. Total present-5. Absent-0.

RESOLUTION-TITLE-TO DECLARE DOGWOOD DRIVE AND WILLOWPOINT LANE DISTRICT ROADS.

BE IT RESOLVED, BY THE COUNTY COUNCIL OF HAMILTON COUNTY, TENNESSEE, IN SESSION ASSEMBLED:-

THAT, <u>Dogwood Drive</u> extending from the end of the present district road in a northerly direction 0.07 of a mile to Willowpoint Lane; and that <u>Willowpoint Lane</u> extending from Dogwood Drive in a westerly direction 0.21 of a mile to a turn-around, be declared district roads 2nd Class.

The above named roads are in the 2nd Civil District, in Willow Point Subdivision, have a 50' R/W, a 4" stone base, a triple surface asphalt paving and were built by Lonas Construction Company for the developer: Mr. Raymond Spain.

BE IT FURTHER RESOLVED, That this Résolution take effect from and after its passage, the public welfare requiring it.

/s/ Luke Wilson
MEMBER OF THE COUNTY COUNCIL

RESOLUTION-TITLE-TO DECLARE LEDFORD LANE A DISTRICT ROAD.

'BE IT RESOLVED, BY THE COUNTY COUNCIL OF HAMILTON COUNTY, TENNESSEE, IN SESSION ASSEMBLED:-

### AUGUST TERM 1971

THAT, Ledford Lane extending from School Drive in a westerly direction 0.13 of a mile to a dead end, be declared a district road 5th Class.

The above named road is in the 3rd Civil District, on Daisy #7 Quadrangle, has a 40' R/W and is an old chert road near the old Hixson High School.

BE IT FURTHER RESOLVED, That this Resolution take effect from and after its passage, the public welfare requiring it.

/s/ Luke Wilson
MEMBER OF THE COUNTY COUNCIL

ON MOTION of Councilman Wilson, seconded by Councilman Mayfield, the foregoing two (2) Resolutions were unanimously Adopted by Acclamation. Total present-5. Absent-0.

RESOLUTION-TITLE-TO ABANDON A DRAINAGE EASEMENT BETWEEN TWO LOTS.

BE IT RESOLVED, BY THE COUNTY COUNCIL OF HAMILTON COUNTY, TENNESSEE, IN SESSION ASSEMBLED:-

THAT, due to one owner, Mr. Bruce C. Wilhoit, buying Lot #5 and the north half of Lot #6 in Lakebrook Heights Subdivision and desiring to build a house across the original line between these two lots, the 10 foot drainage easement astride this line be abandoned as it is not needed for drainage purposes.

BE IT FURTHER RESOLVED, That this Resolution take effect from and after its passage, the public welfare requiring it.

/s/ Luke Wilson
MEMBER OF THE COUNTY COUNCIL

ON MOTION of Councilman Wilson, seconded by Councilman Mayfield, the foregoing Resolution was unanimously Adopted by Acclamation. Total present-5. Absent-0.

ON MOTION of Councilman Mayfield, seconded by Judge Frost, the Meeting was adjourned.

and the contract of the contract of the contract of the contract of the contract of the contract of the contract of the contract of the contract of the contract of the contract of the contract of the contract of the contract of the contract of the contract of the contract of the contract of the contract of the contract of the contract of the contract of the contract of the contract of the contract of the contract of the contract of the contract of the contract of the contract of the contract of the contract of the contract of the contract of the contract of the contract of the contract of the contract of the contract of the contract of the contract of the contract of the contract of the contract of the contract of the contract of the contract of the contract of the contract of the contract of the contract of the contract of the contract of the contract of the contract of the contract of the contract of the contract of the contract of the contract of the contract of the contract of the contract of the contract of the contract of the contract of the contract of the contract of the contract of the contract of the contract of the contract of the contract of the contract of the contract of the contract of the contract of the contract of the contract of the contract of the contract of the contract of the contract of the contract of the contract of the contract of the contract of the contract of the contract of the contract of the contract of the contract of the contract of the contract of the contract of the contract of the contract of the contract of the contract of the contract of the contract of the contract of the contract of the contract of the contract of the contract of the contract of the contract of the contract of the contract of the contract of the contract of the contract of the contract of the contract of the contract of the contract of the contract of the contract of the contract of the contract of the contract of the contract of the contract of the contract of the contract of the contract of the contra

CHAIRMAN

### <u>SEPTEMBER TERM 1971</u>

STATE OF TENNESSEE )

WEDNESDAY, SEPTEMBER 1,1971

COUNTY OF HAMILTON )

BE IT REMEMBERED, That on this the 1st day of September, 1971, a Regular Meeting of the County Council was begun and held at the Courthouse, in the City of Chattanooga, when the following proceedings were had, to-wit:-

Present and presiding, the Honorable Chester L. Frost, Chairman.

The County Court Clerk called the Roll of the Council, and the following, constituting a Quorum, answered to their names: Councilman Long, Councilman Newell, Councilman Wilson and Judge Frost. Councilman Mayfield was absent. Total present-4.

Absent-1.

The Invocation was given by Reverend R. Thomas Cheely, Pastor of First

Presbyterian Church of Soddy, Tennessee, who was County Chaplain for the day.

ON MOTION of Councilman Newell, seconded by Councilman Wilson, to dispense with the reading of the Minutes of the previous meeting, treat same as read, approved, made a matter of record and filed. The foregoing Motion was unanimously Adopted by Acclamation. Total present-4. Absent-0.

ON MOTION of Councilman Long, seconded by Councilman Newell, to defer any action on Resolution #95 (North Hill Land Company) for 30 days, which will be the meeting on October 1, 1971. (No one being present to represent said land company.) The foregoing Motion was unanimously Adopted by Acclamation. Total present-4. Absent-1.

RESOLUTION-TITLE-REZONING FROM RURAL RESIDENTIAL TO LOCAL BUSINESS DISTRICT A TRACT OF LAND LOCATED AT 1324 GADD ROAD, BEING ON THE SOUTH SIDE OF GADD ROAD 154' WEST OF THE INTERSECTION OF GADD AND SCHOOL ROADS. THIS TRACT BEGINS AT A POINT 150' WEST OF THE WEST LINE OF SCHOOL ROAD, FRONTS 85' ON THE SOUTH LINE OF GADD ROAD, THENCE SE 209.9', THENCE SE 43.8', THENCE NE 70.7', THENCE NW 151.9' TO GADD ROAD, BEING LOT 2 OF GADD ROAD ADDITION.

BE IT RESOLVED, BY THE COUNTY COUNCIL OF HAMILTON COUNTY, TENNESSEE, IN SESSION ASSEMBLED:-

WHEREAS, Mr. C. L. Smith petitioned The Chattanooga-Hamilton County Regional Planning Commission to rezone a tract of land located at 1324 Gadd Road, and said Planning Commission after hearing recommended that said petition be denied; and

WHEREAS, Mr. Smith requested that the County Council consider said petition and notice has been published in a newspaper in general circulation in Hamilton County that the County Council would hold a public hearing on September 1, 1971, concerning the passage of this Resolution, as required by law, and such hearing having been held.

NOW, THEREFORE, BE IT RESOLVED, BY THE COUNTY COUNCIL OF HAMILTON COUNTY, TENNESSEE, IN SESSION ASSEMBLED: That the Zoning Resolution of Hamilton County be amended to rezone from Rural Residential to Local Business District a tract of land

#### $\underline{S} \underline{E} \underline{P} \underline{T} \underline{E} \underline{M} \underline{B} \underline{E} \underline{R} \underline{M} \underline{T} \underline{E} \underline{R} \underline{M} \underline{1} \underline{9} \underline{7} \underline{1}$

located at 1324 Gadd Road, being on the South side of Gadd Road 154' West of the intersection of Gadd and School Roads. This tract begins at a point 150' West of the West line of School Road, fronts 85' on the South line of Gadd Road, thence SE 209.9', thence SE 43.8', thence NE 70.7', thence NW 151.9' to Gadd Road, being Lot 2 of Gadd Road Addition.

BE IT FURTHER RESOLVED, that this Resolution take effect from and after its passage, the public welfare requiring it.

/s/	Rol	pert	E.	Long	<u> </u>
					COUNCIL

Action	taken	DENIED
--------	-------	--------

ON MOTION of Councilman Long, seconded by Councilman Wilson, the foregoing Resolution was unanimously <u>DENIED</u> by Acclamation. Total present-4. Absent-1.

RESOLUTION-TITLE-REZONING FROM AGRICULTURAL TO LOCAL BUSINESS DISTRICT A TRACT OF LAND LOCATED AT THE NE INTERSECTION OF TALLENT ROAD AND MCDONALD ROAD. THIS TRACT FRONTS 210' ON THE EAST LINE OF MCDONALD ROAD, FRONTS 210' ON THE NORTH LINE OF TALLENT ROAD AND EXTENDS NE 210', THENCE NW 210' TO MCDONALD ROAD.

BE IT RESOLVED, BY THE COUNTY COUNCIL OF HAMILTON COUNTY, TENNESSEE, IN SESSION ASSEMBLED:-

WHEREAS, Mr. James L. Hudgins petitioned The Chattanooga-Hamilton County

Regional Planning Commission to rezone a tract of land located at the NE intersection

of Tallent Road and McDonald Road, and said Planning Commission after hearing recommended that said petition be approved, and

WHEREAS, Mr. Hudgins requested that the County Council consider said petition and notice has been published in a newspaper in general circulation in Hamilton County that the County Council would hold a public hearing on September 1, 1971, concerning the passage of this Resolution, as required by law, and such hearing having been held.

NOW, THEREFORE, BE IT RESOLVED, BY THE COUNTY COUNCIL OF HAMILTON COUNTY,
TENNESSEE, IN SESSION ASSEMBLED: That the Zoning Resolution of Hamilton County be
amended to rezone from Agricultural District to Local Business District a tract of land
located at the NE intersection of Tallent Road and McDonald Road. This tract fronts 210'
on the East line of McDonald Road, fronts 210' on the North line of Tallent Road and
extends NE 210', thence NW 210' to McDonald Road.

BE IT FURTHER RESOLVED, that this Resolution take effect from and after its passage, the public welfare requiring it.

/s/ Luke Wilson
MEMBER OF THE COUNTY COUNCIL

ON MOTION of Councilman Wilson, seconded by Councilman Newell, the foregoing Resolution was unanimously Adopted by Acclamation. Total present-4. Absent-1.

ON MOTION of Councilman Newell, seconded by Councilman Wilson, to pass and defer any action on Resolution #101 (Kenneth Irwin) for 30 days. (Mr. Irwin not being present). The foregoing Motion was unanimously Adopted by Acclamation. Total present-4. Absent-1.

ON MOTION of Councilman Wilson, seconded by Councilman Newell, to pass and defer any action on Resolution #109 (Suburban Homes) to rezone, for sixty (60) days. (No one being present to represent said Suburban Homes). The foregoing Motion was unanimously Adopted by Acclamation. Total present-4. Absent-1.

ON MOTION of Councilman Wilson, seconded by Councilman Long, to pass and defer any action on Resolution #110 (Suburban Homes) to rezone, for thirty (30) days. (No one being present to represent said Suburban Homes). The foregoing Motion was unanimously Adopted by Acclamation. Total present-4. Absent-1.

RESOLUTION-TITLE-ACCEPTING BID OF AFCO CONSTRUCTION COMPANY FOR CONSTRUCTION OF "TRUSTY'S SHACK" AT THE SILVERDALE WORKHOUSE IN THE SUM OF \$14,400.00.

BE IT RESOLVED, BY THE COUNTY COUNCIL OF HAMILTON COUNTY, TENNESSEE, IN SESSION ASSEMBLED:-

'WHEREAS, there is an urgent need for a "Trusty's Shack" at the Silverdale Workhouse, and the County Council has heretofore asked Maintenance Supervisor Robert L. Frank to prepare the specifications, and secure bids from Contractors for the costs of same; and

WHEREAS, there is a degree of urgency for this particular facility at this time, and the Council has bids from four Contractors to consider.

NOW THEREFORE, BE IT RESOLVED BY THE COUNTY COUNCIL OF HAMILTON COUNTY,

TENNESSEE, IN SESSION ASSEMBLED: That the lowest bid being the bid of Afco Construction

Company in the amount of \$14,400.00 be accepted for the construction of this facility in

accordance with the specifications therefor.

BE IT FURTHER RESOLVED that the Afco' Construction Company be required to enter into a formal contract with Hamilton County to build said facility in accordance with the specifications herein mentioned.

BE IT FURTHER RESOLVED, that this Resolution take effect from and after its passage, the public welfare requiring it.

/s/ Chester L. Frost
MEMBER OF THE COUNTY COUNCIL

ON MOTION of Judge Frost, seconded by Councilman Long, the foregoing Resolution was unanimously Adopted on a Roll Call vote, with the following members of the County Council being present and voting "Aye": Councilman Long, Councilman Newell, Councilman Wilson and Judge Frost. Councilman Mayfield was absent. Total present-4. Absent-0.

#### <u>SEPTEMBER TERM 1971</u>

RESOLUTION-TITLE-AUTHORITY TO ACCEPT OFFER OF S. N. & W. R. HETZLER TO PURCHASE LOT 24, BLOCK N, WARD 17, FRAZIER & COLVILLE, REEVES TAX #39-13-9, AS SHOWN IN PLAT BOOK 4, PAGE 26, IN THE REGISTER'S OFFICE OF HAMILTON COUNTY, TENNESSEE IN THE AMOUNT OF \$200.00.

BE IT RESOLVED, BY THE COUNTY COUNCIL OF HAMILTON COUNTY, TENNESSEE, IN SESSION ASSEMBLED:-

WHEREAS, Lot 24, Block N. Ward 17, Frazier & Colville, Reeves Tax #39-13-9, as shown in Plat Book 4, Page 26, in the Register's Office of Hamilton County, Tennessee was purchased by Hamilton County and the City of Chattanooga on account of unpaid taxes; and

WHEREAS, said property has been appraised at a value of \$200.00; and

WHEREAS, The Mayor and Commissioners of the City of Chattanooga have approved an offer of \$200.00 from S. N. & W. R. Hetzler.

NOW, THEREFORE, BE IT RESOLVED, that the said offer of \$200.00 be approved and the County Judge be authorized to join in a quitclaim deed of conveyance in accordance with the terms of said offer, subject to the redemption laws of the State of Tennessee.

BE IT FURTHER RESOLVED, that Hamilton County and the City of Chattanooga is authorized to proceed with the closing of the transaction and the collection of the consideration and after paying the State its share of the taxes, court costs and expenses of the sale, disburse the balance pro rata, based on the tax rates between the City of Chattanooga and Hamilton County.

BE IT FURTHER RESOLVED, that this Resolution take effect from and after its passage, the public welfare requiring it.

/s/ Frank Newell
MEMBER OF THE COUNTY COUNCIL

RESOLUTION-TITLE-AUTHORITY TO ACCEPT OFFER OF DEAN LOWRANCE AND WIFE, PATRICIA LOWRANCE TO PURCHASE ORIGINAL LOT NO. 1 OF DESABLA HOME PLACE, LOTS 9 AND 10 AND LOTS 6 AND 7, BLOCK 4, OF E. B. ANDERSON'S SUB OF LOT 2, DESABLA HOME PLACE, WARD 13, AS SHOWN IN PLAT BOOK 5, PAGE 9, IN THE REGISTER'S OFFICE OF HAMILTON COUNTY, TENNESSEE, REEVES TAX #153-7-2 IN THE AMOUNT OF \$255.00.

BE IT RESOLVED, BY THE COUNTY COUNCIL OF HAMILTON COUNTY, TENNESSEE, IN SESSION ASSEMBLED:-

WHEREAS, Original Lot No. 1 of DeSabla Home Place, Lots 9 and 10 and Lots 6 and 7, Block 4, of E. B. Anderson's Sub of Lot 2, DeSabla Home Place, Ward 13, as shown in Plat Book 5, Page 9, in the Register's Office of Hamilton County, Tennessee, Reeves Tax #153-7-2 was purchased by Hamilton County and the City of Chattanooga on account of unpaid taxes; and

WHEREAS, said property has been appraised at a value of \$200.00; and WHEREAS, The Mayor and Commissioners of the City of Chattanooga have approved an offer of \$255.00 from Dean Lowrance and wife, Patricia Lowrance.

NOW, THEREFORE, BE IT RESOLVED, that the said offer of \$255.00 be approved and the County Judge be authorized to join in a quitclaim deed of conveyance in accordance with the terms of said offer, subject to the redemption laws of the State of Tennessee.

BE IT FURTHER RESOLVED, that Hamilton County and the City of Chattanooga is authorized to proceed with the closing of the transaction and the collection of the consideration and after paying the State its share of the taxes, court costs and expenses of the sale, disburse the balance pro rata, based on the tax rates between the City of Chattanooga and Hamilton County.

BE IT FURTHER RESOLVED, that this Resolution take effect from and after its passage, the public welfare requiring it.

/s/ Frank Newell
MEMBER OF THE COUNTY COUNCIL

RESOLUTION-TITLE-AUTHORITY TO ACCEPT OFFER OF DR.

J. P. HOOVER TO PURCHASE LOT 12, WARD 12, WOOLSONS

#1, REEVES TAX #20-16-3, AS SHOWN IN PLAT BOOK 2,

PAGE 20, IN THE REGISTER'S OFFICE OF HAMILTON COUNTY,

TENNESSEE IN THE AMOUNT OF \$101.00.

BE IT RESOLVED, BY THE COUNTY COUNCIL OF HAMILTON COUNTY, TENNESSEE, IN SESSION ASSEMBLED:-

WHEREAS, Lot 12, Ward 12, Woolsons #1, Reeves Tax #20-16-3, as shown in Plat Book 2, Page 20, in the Register's Office of Hamilton County, Tennessee was purchased by Hamilton County and the City of Chattanooga on account of unpaid taxes; and

WHEREAS, said property has been appraised at a value of \$100.00; and

WHEREAS, The Mayor and Commissioners of the City of Chattanooga have approved an offer of \$101.00 from Dr. J. P. Hoover.

NOW, THEREFORE, BE IT RESOLVED, that the said offer of \$101.00 be approved and the County Judge be authorized to join in a quitclaim deed of conveyance in accordance with the terms of said offer, subject to the redemption laws of the State of Tennessee.

BE IT FURTHER RESOLVED, that Hamilton County and the City of Chattanooga is authorized to proceed with the closing of the transaction and the collection of the consideration and after paying the State its share of the taxes, court costs and expenses of the sale, disburse the balance pro rata, based on the tax rates between the City of Chattanooga and Hamilton County.

BE IT FURTHER RESOLVED, that this Resolution take effect from and after its passage, the public welfare requiring it.

/s/ Frank Newell
MEMBER OF THE COUNTY COUNCIL

RESOLUTION-TITLE-AUTHORITY TO ACCEPT OFFER OF W. F. HETZLER AND WIFE, MARY D., AND W. F. HETZLER, JR. AND JOHN PETER HETZLER TO PURCHASE LOT 6, BLOCK 3, WARD 13, ANDERSONS E5 OF LOT 2, DESABLA, REEVES TAX NO. 152-40-3, AS SHOWN IN PLAT BOOK 8, PAGE 12, IN THE REGISTER'S OFFICE OF HAMILTON COUNTY, TENNESSEE IN THE AMOUNT OF \$100.00.

BE IT RESOLVED, BY THE COUNTY COUNCIL OF HAMILTON COUNTY, TENNESSEE, IN SESSION ASSEMBLED:-

WHEREAS, Lot 6, Block 3, Ward 13, Andersons E5 of Lot 2, DeSabla, Reeves Tax

No. 152-40-3, as shown in Plat Book 8, Page 12, in the Register's Office of Hamilton

County, Tennessee was purchased by Hamilton County and the City of Chattanooga on account

of unpaid taxes; and

WHEREAS, said property has been appraised at a value of \$100.00; and

WHEREAS, The Mayor and Commissioners of the City of Chattanooga have approved

an offer of \$100.00 from W. F. Hetzler and wife, Mary D., and W. F. Hetzler, Jr. and John

Peter Hetzler.

NOW, THEREFORE, BE IT RESOLVED, that the said offer of \$100.00 be approved and the County Judge be authorized to join in a quitclaim deed of conveyance in accordance with the terms of said offer, subject to the redemption laws of the State of Tennessee.

BE IT FURTHER RESOLVED, that Hamilton County and the City of Chattanooga is authorized to proceed with the the closing of the transaction and the collection of the consideration and after paying the State its share of the taxes, court costs and expenses of the sale, disburse the balance pro rata, based on the tax rates between the City of Chattanooga and Hamilton County.

BE IT FURTHER RESOLVED, that this Resolution take effect from and after its passage, the public welfare requiring it.

/s/ Frank Newell
MEMBER OF THE COUNTY COUNCIL

RESOLUTION-TITLE-AUTHORITY TO ACCEPT OFFER OF CHARLES F. KEY, TRUSTEE, TO PURCHASE LOT 51, AND S. PT. OF 52, LOOMIS TR., WARD 20, REEVES TAX #54-2-3, AS SHOWN IN PLAT BOOK 27 PAGE 16, IN THE REGISTER'S OFFICE OF HAMILTON COUNTY, TENNESSEE IN THE AMOUNT OF \$1,000.00.

BE IT RESOLVED, BY THE COUNTY COUNCIL OF HAMILTON COUNTY, TENNESSEE, IN SESSION ASSEMBLED:-

WHEREAS, Lot 51 and S. Pt. of 52, Loomis Tr., Ward 20, Reeves Tax #54-2-3, as shown in Plat Book 2, Page 16, in the Register's Office of Hamilton County, Tennessee was purchased by Hamilton County and the City of Chattanooga on account of unpaid taxes; and

WHEREAS, said property has been appraised at a value of \$800.00; and
WHEREAS, The Mayor and Commissioners of the City of Chattanooga have approved
an offer of \$1,000.00 from Charles F. Key, Trustee.

NOW, THEREFORE, BE IT RESOLVED, that the said offer of \$1,000.00 be approved and the County Judge be authorized to join in a quitclaim deed of conveyance in accordance with the terms of said offer, subject to the redemption laws of the State of Tennessee.

BE IT FURTHER RESOLVED, that Hamilton County and the City of Chattanooga is authorized to proceed with the closing of the transaction and the collection of the consideration and after paying the State its share of the taxes, court costs and expenses of the sale, disburse the balance pro rata, based on the tax rates between the City of Chattanooga and Hamilton County.

BE IT FURTHER RESOLVED, that this Resolution take effect from and after its passage, the public welfare requiring it.

#### $\underline{S} \underline{E} \underline{P} \underline{T} \underline{E} \underline{M} \underline{B} \underline{E} \underline{R} \underline{T} \underline{E} \underline{R} \underline{M} \underline{1} \underline{9} \underline{7} \underline{1}$

RESOLUTION-TITLE-AUTHORITY TO ACCEPT OFFER OF SCOTT-SCHROEDER LANDSCAPE COMPANY, INC., TO PURCHASE LOT 22, WARD 11, BLACHLEYS SUBDIVISION OF RIDGEDALE, REEVES TAX #106-23-6, AS SHOWN IN PLAT BOOK 1, PAGE 16, IN THE REGISTER'S OFFICE OF HAMILTON COUNTY, TENNESSEE IN THE AMOUNT OF \$235.00.

BE IT RESOLVED, BY THE COUNTY COUNCIL OF HAMILTON COUNTY, TENNESSEE, IN SESSION ASSEMBLED:-

WHEREAS, Lot 22, Ward 11, Blachleys Subdivision of Ridgedale, Reeves Tax #106-23-6, as shown in Plat Book 1, Page 16, in the Register's Office of Hamilton County,

Tennessee was purchased by Hamilton County and the City of Chattanooga on account of unpaid taxes; and

WHEREAS, said property has been appraised at a value of \$200.00; and WHEREAS, The Mayor and Commissioners of the City of Chattanooga have approved an offer of \$235.00 from Scott-Schroeder Landscape Company, Inc.

NOW, THEREFORE, BE IT RESOLVED, that the said offer of \$235.00 be approved and the County Judge be authorized to join in a quitclaim deed of conveyance in accordance with the terms of said offer, subject to the redemption laws of the State of Tennessee.

BE IT FURTHER RESOLVED, that Hamilton County and the City of Chattanooga is authorized to proceed with the closing of the transaction and the collection of the consideration and after paying the State its share of the taxes, court costs and expenses of the sale, disburse the balance pro rata, based on the tax rates between the City of Chattanooga and Hamilton County.

BE IT FURTHER RESOLVED, that this Resolution take effect from and after its passage, the public welfare requiring it.

/s/ Frank Newell
MEMBER OF THE COUNTY COUNCIL

RESOLUTION - TITLE - AUTHORITY TO ACCEPT OFFER OF DR. J. P. HOOVER TO PURCHASE LOT S70 N220 OF B, DOTY TR., BEING AN UNRECORDED SUBDIVISION, WARD 19, REEVES TAX #172-2-2 IN THE AMOUNT OF \$1,000.00.

BE IT RESOLVED, BY THE COUNTY COUNCIL OF HAMILTON COUNTY, TENNESSEE, IN SESSION ASSEMBLED:-

WHEREAS, Lot S70 N220 of B, Doty Tr., being an unrecorded subdivision, Ward 19, REEVES TAX #172-2-2 was purchased by Hamilton County and the City of Chattanooga on account of unpaid taxes; and

WHEREAS, said property has been appraised at a value of \$1,000.00; and WHEREAS, The Mayor and Commissioners of the City of Chattanooga have approved an offer of \$1,000.00 from Dr. J. P. Hoover.

NOW, THEREFORE, BE IT RESOLVED, that the said offer of \$1,000.00 be approved and the County Judge be authorized to join in a quitclaim deed of conveyance in accordance with the terms of said offer, subject to the redemption laws of the State of Tennessee.

BE IT FURTHER RESOLVED, that Hamilton County and the City of Chattanooga is authorized to proceed with the closing of the transaction and the collection of the consideration and after paying the State its share of the taxes, court costs and expenses

#### <u>S E P T E M B E R T E R M 1 9 7 1</u>

of the sale, disburse the balance pro rata, based on the tax rates between the City of Chattanooga, and Hamilton County.

BE IT FURTHER RESOLVED, that this Resolution take effect from and after its passage, the public welfare requiring it.

/s/ Frank Newell
MEMBER OF THE COUNTY COUNCIL

RESOLUTION-TITLE-AUTHORITY TO ACCEPT OFFER OF DEAN LOWRANCE AND WIFE, PATRICIA LOWRANCE TO PURCHASE LOTS 8 AND 9, WARD 13, E. B. ANDERSON'S SUB. OF LOT 2, DESABLA HOME PLACE, REEVES TAX #161-1-1, AS SHOWN IN PLAT BOOK 6, PAGE 27, IN THE REGISTER'S OFFICE OF HAMILTON COUNTY, TENNESSEE IN THE AMOUNT OF \$155.00.

BE IT RESOLVES, BY THE COUNTY COUNCIL OF HAMILTON COUNTY, TENNESSEE, IN SESSION ASSEMBLED:-

WHEREAS, Lots 8 and 9, Ward 13, E. B. Anderson's Sub. of Lot 2, DeSabla Home Place, Reeves Tax #161-1-1, as shown in Plat Book 6, Page 27, in the Register's Office of Hamilton County, Tennessee was purchased by Hamilton County and the City of Chattanooga on account of unpaid taxes; and

WHEREAS, said property has been appraised at a value of \$100.00; and WHEREAS, The Mayor and Commissioners of the City of Chattanooga have approved an offer of \$155.00 from Dean Lowrance and wife, Patricia Lowrance.

NOW, THEREFORE, BE IT RESOLVED, that the said offer of \$155.00 be approved and the County Judge be authorized to join in a quitclaim deed of conveyance in accordance with the terms of said offer, subject to the redemption laws of the State of Tennessee.

BE IT FURTHER RESOLVED, that Hamilton County and the City of Chattanooga is authorized to proceed with the closing of the transaction and the collection of the consideration and after paying the State its share of the taxes, court costs and expenses of the sale, disburse the balance pro rata, based on the tax rates between the City of Chattanooga and Hamilton County.

BE IT FURTHER RESOLVED, that this Resolution take effect from and after its passage, the public welfare requiring it.

/s/ Frank Newell
MEMBER OF THE COUNTY COUNCIL

RESOLUTION - TITLE - AUTHORITY TO ACCEPT OFFER OF RUFUS J. HAWKINS AND WIFE, PRISCILLA J. HAWKINS TO PURCHASE LOT 3, BLOCK 22, WARD 12, MISS. HEIGHTS, REEVES TAX NO. 43-25-3, AS SHOWN IN PLAT BOOK 5, PAGE 29, IN THE REGISTER'S OFFICE OF HAMILTON COUNTY, TENNESSEE IN THE AMOUNT OF \$125.00.

BE IT RESOLVED, BY THE COUNTY COUNCIL OF HAMILTON COUNTY, TENNESSEE, IN SESSION ASSEMBLED:-

WHEREAS, Lot 3, Block 22, Ward 12, Miss. Heights, Reeves Tax No. 43-25-3 was purchased by Hamilton County and the City of Chattanooga on account of unpaid taxes; and

WHEREAS, said property has been appraised at a value of \$125.00; and

WHEREAS, The Mayor and Commissioners of the City of Chattanooga have approved an offer of \$125.00 from Rufus J. Hawkins and wife, Priscilla J. Hawkins.

NOW, THEREFORE, BE IT RESOLVED, that the said offer of \$125.00 be approved and the County Judge be authorized to join in a quitclaim deed of conveyance in accordance with the terms of said offer, subject to the redemption laws of the State of Tennessee.

BE IT FURTHER RESOLVED, that Hamilton County and the City of Chattanooga is authorized to proceed with the closing of the transaction and the collection of the consideration and after paying the State its share of the taxes, court costs and expenses of the sale, disburse the balance pro rata, based on the tax rates between the City of Chattanooga and Hamilton County.

BE IT FURTHER RESOLVED, that this Resolution take effect from and after its passage, the public welfare requiring it.

/s/ ' Frank Newell
MEMBER OF THE COUNTY COUNCIL

RESOLUTION - TITLE - AUTHORITY TO ACCEPT OFFER OF 'S. N. HETZLER, JR. AND WIFE, VIRGINIA L. HETZLER TO PURCHASE LOT 76, WARD 17, SPEARS ADDITION, REEVES TAX #29-2-3, AS SHOWN IN PLAT BOOK 1, PAGE 27, IN THE REGISTER'S OFFICE OF HAMILTON COUNTY, TENNESSEE IN THE AMOUNT OF \$100.00.

BE IT RESOLVED, BY THE COUNTY COUNCIL OF HAMILTON COUNTY, TENNESSEE, IN SESSION ASSEMBLED:-

WHEREAS, Lot 76, Ward 17, Spears Addition, Reeves Tax #29-2-3, as shown in Plat Book 1, Page 27, in the Register's Office of Hamilton County, Tennessee was purchased by Hamilton County and the City of Chattanooga on account of unpaid taxes; and

WHEREAS, said property has been appraised at a value of \$100.00; and WHEREAS, The Mayor and Commissioners of the City of Chattanooga have approved an offer of \$100.00 from S. N. Hetzler, Jr. and wife, Virginia L. Hetzler.

NOW, THEREFORE, BE IT RESOLVED, that the said offer of \$100.00 be approved and the County Judge be authorized to join in a quitclaim deed of conveyance in accordance with the terms of said offer, subject to the redemption laws of the State of Tennessee.

BE IT FURTHER RESOLVED, that Hamilton County and the City of Chattanooga is authorized to proceed with the closing of the transaction and the collection of the consideration and after paying the State its share of the taxes, court costs and expenses of the sale, disburse the balance pro rata, based on the tax rates between the City of Chattanooga and Hamilton County.

BE IT FURTHER RESOLVED, that this Resolution take effect from and after its passage, the public welfare requiring it.

/s/ Frank Newell
MEMBER OF THE COUNTY COUNCIL

ON MOTION of Councilman Newell, seconded by Councilman Wilson, the ten (10) foregoing Resolutions were Adopted on a Roll Call vote, with the following members of the County Council being present and voting "Aye": Councilman Long, Councilman Newell, Councilman Wilson and Judge Frost. Councilman Mayfield was absent. Total present-4.

Absent-1.

#### <u>SEPTEMBER TERM 1971</u>

RESOLUTION - TITLE - TO AMEND THE SCHOOL FUND BUDGET BY ADDING THE FOLLOWING:

P.I.P. PROGRAM \$31,938.00

BE IT RESOLVED, BY THE COUNTY COUNCIL OF HAMILTON COUNTY, TENNESSEE, IN SESSION ASSEMBLED:-

WHEREAS, Federal Funds are available or will be available in the current fiscal year.

NOW, THEREFORE, BE IT RESOLVED, BY THE COUNTY COUNCIL OF HAMILTON COUNTY, TENNESSEE, IN SESSION ASSEMBLED: That the School Fund Budget be amended by adding:

P.I.P Program - \$31,938.00.

BE IT FURTHER RESOLVED, that this Resolution take effect from and after its passage, the public welfare requiring it.

/s/ Chester L. Frost
MEMBER OF THE COUNTY COUNCIL

ON MOTION of Judge Frost, seconded by Councilman Wilson, the foregoing

Resolution was unanimously Adopted on a Roll Call vote, with the following members of the

County Council being present and voting "Aye": Councilman Long, Councilman Newell,

Councilman Wilson and Judge Frost. Councilman Mayfield was absent. Total present-4.

Absent-1.

RESOLUTION - TITLE - TO DECLARE RANDALL COURT A DISTRICT ROAD.

BE IT RESOLVED, BY THE COUNTY COUNCIL OF HAMILTON COUNTY, TENNESSEE, IN SESSION ASSEMBLED: -

THAT, Randall Court extending from West Crabtree Road in a northerly direction 0.06 of a mile to a turn-around, be declared a district road 2nd class.

The above named road is in the 3rd Civil District, in Randall Court Subdivision, has a 40' R/W, ag4"gstone base, a 2" plant mix pavement with asphalt curbs and was built by Herman Thomas for the developers: Jim Stanley and W. G. Smith.

BE IT FURTHER RESOLVED, That this Resolution take effect from and after its passage, the public welfare requiring it.

/s/ Luke Wilson
MEMBER OF THE COUNTY COUNCIL

RESOLUTION - TITLE - TO DECLARE SHERIDA LANE A DISTRICT ROAD.

BE IT RESOLVED, BY THE COUNTY COUNCIL OF HAMILTON COUNTY, TENNESSEE, IN SESSION ASSEMBLED:-

THAT, Sherida Lane leading from Wooten Road in an easterly and southerly direction 0.10 of a mile to a turn-around, be declared a district road 2nd Class.

The above named road is in the 2nd Civil District in Farr's Addition to Bay View Subdivision, has a 50' R/W, a 4" stone base, a 2" plant mix pavement with asphalt curbs and was built by Thomas Brothers Construction Company for the developers: Mr.

Frank Farr & Mr. Lonnie Speed.

BE IT FURTHER RESOLVED, That this Resolution take effect from and after its passage, the public welfare requiring it.

/s/` Luke Wilson
MEMBER OF THE COUNTY COUNCIL

RESOLUTION - TITLE - TO DECLARE EDGEWOOD DRIVE AND LYNN ROAD DISTRICT ROADS.

BE IT RESOLVED, BY THE COUNTY COUNCIL OF HAMILTON COUNTY, TENNESSEE, IN SESSION ASSEMBLED:_

THAT, Edgewood Drive leading from the end of the present district road at Freeman Ridge Road in a westerly direction 0.08 of a mile to a dead end; and that Lynn Road leading from Edgewood Drive in a northerly direction 0.10 of a mile to the Sequatchie County Line, be declared district roads 5th Class.

The above named roads are in the 3rd Civil District, on Signal Mountain near the Sequatchie County Line, have 50' rights-of-way and are old gravel roads.

BE IT FURTHER RESOLVED, That this Resolution take effect from and after its passage, the public welfare requiring it.

/s/ Luke Wilson
MEMBER OF THE COUNTY COUNCIL

ON MOTION of Councilman Wilson, seconded by Councilman Newell, the foregoing three (3) Resolutions were unanimously Adopted by Acclamation. Total present-4.

Absent-1.

ON MOTION of Councilman Wilson, seconded by Councilman Long, that Councilman Newell be elected to serve as Vice-Chairman of the County Council for the term of one

(1) year, effective September 1, 1971. The foregoing Motion was unanimously Adopted by Acclamation. Total present-4. Absent-1.

ON MOTION of Councilman Newell, seconded by Judge Frost, the Meeting was adjourned. It being noted that the September 15th meeting will begin at 10:00 A. M. for the purpose of holding necessary hearing on changes in zoning regulations.

CHAIRMAN

#### <u>S E P T E M B E R T E R M 1 9 7 1</u>

STATE OF TENNESSEE )
COUNTY OF HAMILTON )

WEDNESDAY, SEPTEMBER 15, 1971

BE IT REMEMBERED, That on this the 15th day of September, 1971, a Regular Meeting of the County Council was begun and held at the Courthouse, in the City of Chattanooga, when the following proceedings were had, to-wit:-

Present and presiding, the Honorable Chester L. Frost, Chairman.

The County Court Clerk called the Roll of the Council, and the following, constituting a Quorum, answered to their names: Councilman Long, Councilman Mayfield, Councilman Newell, Councilman Wilson and Judge Frost. Total present-5. Absent-0.

The Invocation was given by the Reverend James A. Smalling, Pastor of the Tyner United Methodist Church who was Chaplain for the day.

At the opening of the meeting Judge Frost announced that this part of the regular County Council Meeting had been set aside for the public hearing on the proposed amendments to the Hamilton County Zoning Regulations. He then called on the Executive Director of the Chattanooga Hamilton County Regional Planning Commission to present the amendments again to the County Council and to the citizens in attendance at the Public Hearing.

After a hearing on each of said amendments and a full discussion thereon,

Judge Frost made a Motion that the following listed amendments be Adopted as a part of

the zoning regulations for Hamilton County, viz:

- 1. An amendment to regulate outdoor shows, performances, festivals, exhibitions, racing events, and other gatherings, for purposes of entertainment and/or participation of an assembled group of persons.
- 2. An amendment to create a new district to allow and regulate the development of APARTMENTS and TOWNHOUSES:
- 3. An amendment to create a new district to allow and regulate MULTI-FAMILY developments, including MOBILE HOME PARKS.
- 4. An amendment to specify certain AREA EXCEPTIONS relating to the development of townhouses, condominiums, and cooperative apartments.
- 5. An amendment to specify conditions to be met before a Conditional Permit may be issued for HIGH-RISE MULTI-FAMILY structures.
- 6. An amendment to specify conditions to be met before a Conditional Permit may be issued for the development of a MOBILE HOME PARK.
- 7. An amendment to specify conditions to be met before a Conditional Permit may be issued for the development of a TRAVEL TRAILER CAMP.
- 8. Amendments to the definitions sections of the Zoning Regulations relating to:

  Mobile Home, Travel Trailer, Mobile Home Park, Travel Trailer Camp, Fireproof

  Construction, and Fire-Resistive Construction.

- 9. An amendment to regulate development in areas specified as FLOODABLE AREAS according to the 100-year flood elevation, and to regulate and restrict development in areas specified as the VALLEY ZONE.
- 10. An amendment to provide for special exceptions permits for PLANNED UNIT

  DEVELOPMENTS in the Urban Residence and Rural Residence Districts; defining

  the uses permitted, limiting the density of development, establishing the

  design standards, and establishing the procedures for obtaining approval of a

  Planned Unit Development.

(FOR PHOTOSTAT OF AMENDMENT TO ZONING REGULATIONS SEE PAGES 333-376)

ON MOTION of Judge Frost, seconded by Councilman Long, the foregoing Amendments to the Zoning Regulations for Hamilton County were unanimously Adopted on a Roll Call vote, with the following members of the County Council being present and voting "Aye": Councilman Long, Councilman Mayfield, Councilman Newell, Councilman Wilson and Judge Frost. Total present-5. Absent-0.

then

Judge Frost/made a Motion that Amendment No. 3 listed above be referred back to the Planning Commission to the end that same might be amended in keeping with the thinking of the County Council.

ON MOTION of Judge Frost, seconded by Councilman Wilson, the foregoing Motion was unanimously Adopted on a Roll Call vote, with the following members of the County Council being present and voting "Aye": Councilman Long, Councilman Mayfield, Councilman Newell, Councilman Wilson and Judge Frost. Total present-5. Absent-0.

ON MOTION of Councilman Newell the Meeting Recessed until 2:00 P. M. this afternoon.

* * * * * .

#### 2:00 P. M. Meeting All Present

ON MOTION of Councilman Mayfield, seconded by Councilman Newell, to dispense with the reading of the Minutes of the previous meeting, treat same as read, approved, made a matter of record and filed. The foregoing Motion was unanimously Adopted by Acclamation. Total present-5. Absent-0.

# A PROPOSED AMENDMENT TO THE HAMILTON COUNTY ZONING REGULATIONS

TO REGULATE OUTDOOR SHOWS, PERFORMANCES, FESTIVALS, EXHIBITIONS, RACING EVENTS, AND OTHER GATHERINGS, FOR PURPOSES OF ENTERTAINMENT AND/OR PARTICIPATION OF AN ASSEMBLED GROUP OF PERSONS.

#### INTRODUCTION

In response to the County Council's resolution dated November 4, 1970, regarding "Rock Festivals", the staff of the Chattanooga-Hamilton County Regional Planning Commission submits this report as a recommendation of amendments to be made to the Hamilton County Zoning Regulations.

#### PURPOSE

The purpose of this report is to introduce proposals which would provide

Hamilton County with more comprehensive controls and regulations of activities
that could attract fairly large groups of persons and/or material.

#### PROBLEMS

Although the County Council specifically requested a study and recommendations concerning "rock festivals", the staff has expanded the study to include other activities which could cause problems similar to those associated with "rock or music festivals". For instance, the staff has received inquiries concerning cross-country motorcycle races to be held on adequate acreage located in the "outlying areas of Hamilton County. The inquirer spoke of creating facilities to accommodate many spectators. Without proper controls or regulations, the

noise, dust sanitation, and medical problems associated with such an undertaking could present serious problems to the surrounding property owners, spectators, and participants.

The adoption of the following proposals could ensure that adequate controls could be maintained over any and all activities that would tend to attract large crowds.

Specifically, the staff is proposing the following amendments to the Hamilton County Zoning Regulations:

- 1. Under SECTION 4A DISTRICT AGRICULTURAL DISTRICT REGULATIONS, add the following:
  - 401.35 Amusement Resorts (See Sections 1304.3224 and 1304.32241)
- 2. Under SECTION 6C DISTRICT RURAL RESIDENTIAL DISTRICT REGULATIONS, delete the following:
  - 601.31 Amusement Resorts (See Section 1304.3224)
- Under SECTION 13 ADMINISTRATION AND ENFORCEMENT,
   Section 1304.322, add 401.35 so as to make Section 1304.322 read:
   1304.322 Conditional Permits as Specified in Sections 401.3,
   401.35, 501.3, 601.3, 701.3, 801.1, and 1101.2
- 4. Delete the existing wording of Section 1304. 3224 (see Addendum, page 11) and replace with the following:
  - 1304. 3224 Amusement Resorts (Permanent Facilities) to

include shows, concerts, racing events, fairs, or any other such use which is staged for the entertainment and/or participation of an assembled group of persons at or on locations where structures, buildings, and/or other facilities necessary for the public welfare are provided. A revocable Conditional Permit may be granted by the Chattanooga-Hamilton County Regional Planning Commission on condition that the proposed use and/or related activities or method of operation will not be detrimental to the surrounding area or to the public health or welfare. The approval of a Conditional Permit may allow both continuous or intermittent operation or use provided that the conditions of the permit are met.

So that the Planning Commission may evaluate the effect of the proposed use and its effect on the surrounding area and on the public health and welfare, the applicant(s) shall submit the following information with the application for a Conditional Permit.

Six copies of a site plan showing the following:

a. Location of all buildings and an explanation of their use(s).

garan garangan bangan s

- b. Location of pedestrian and vehicular entrance and exit points.
- c. Location and size of all parking areas and traffic circulation routes.
- d. Location, type, and number of health, medical, and sanitary facilities approved by the Chattanooga-Hamilton County Health Department.

The permit may be revoked by the Hamilton County Judge, Chattanooga-Hamilton County Health Department, or Hamilton County Sheriff, where it appears that the use, its method of operation, or effect is in fact seriously detrimental to the character of the surrounding area, and such revocation shall not be cause for action against the Chattanooga-Hamilton County Regional Planning Commission, any other county agency, or the Sheriff, who is charged with the enforcement of this resolution.

5. Under SECTION 13 - ADMINISTRATION AND ENFORCEMENT, add the following:

1304.32241 Amusement Resorts (Temporary Facilities) to include shows, concerts, racing events, fairs, or any other such use that is staged for the

entertainment and/or participation of an assembled group of persons where structures or buildings or other facilities necessary for the public welfare are not in existance.

A revocable Conditional Permit may be issued by
the Planning Commission on an adequate tract of land,
located within an Agricultural District and either
serviced by public roads, or by an approved ingress
and egress from a public road. The approval of a
Conditional Permit may allow either continuous or
intermittent operation or use provided that the conditions of the permit are met.

So that the Planning Commission may evaluate the effect of the proposed use and its effect on the surrounding area and on the public health, safety, and welfare, the applicant(s) shall submit the following information with the application for a Conditional Permit:

- a. A detailed description of the intended use or purpose for requesting a Conditional Permit.
- b. The names and addresses of the property owners and officials sponsoring, owning, or directing the proposed event or use.

- c. The number of persons expected to attend.
- d. The calendar dates and time of the event.
- e. The submission of six (6) copies of a map drawn to a scale of 1"=100", showing the following information:
  - 1) A location map drawn to a scale of 1"=2000' showing the location of the tract in relation to the surrounding area, and showing all roads, with names, servicing the tract.
  - 2) Property lines of the tract.
  - 3) Location of proposed event within the tract.
  - 4) Location of entrance and exit points on all access and service roads.
  - 5) Location of parking areas and all internal vehicle circulation routes.
  - 6) Location of medical facilities if required by the Chattanooga-Hamilton County Health Department.
  - 7) Location of water supplied including drinking water.
  - 8) Location of fire-fighting equipment.
  - 9) Location of toilet and other sanitary facilities.
  - 10) Location of sheltered areas, including overnight facilities, if any.

- f. Six (6) copies of an operational plan, approved by the Hamilton County Sheriff, pertaining to traffic, parking, entrance and exit points, and public safety. The following minimum requirements shall be met:
  - Sufficient parking space to store and allow circulation of the greatest anticipated number of vehicles to be at the event at any time.
  - 2) Guards or policemen, to be supplied by the applicant and approved by the Hamilton County Sheriff's Department.
- g. Six (6) copies of an operational plan, approved by the Chattanooga-Hamilton County Health Department, concerning medical facilities. The following minimum requirements shall be met:

#### 1) Toilets

- a) Portable toilets sufficient in number and as approved by the Health Department.
- b) Facilities will be provided for both sexes and so labeled.
- c) Latrines or slit trenches will be acceptable providing the location, design, method of screening, and number are approved by the Health Department prior to construction.

- 2) Water * (All water to be from an approved source)
  - a) Potable water under pressure and from an approved supply is preferred. Drinking fountains and/or faucets will be located in strategic places throughout the area.
  - b) When water under pressure is not available, , portable water tanks, coolers, and other means of dispensing water which meets with Health Department approval will be acceptable if approved in advance.

#### 3) Food

a) All catering trucks, concession stands, or any other devices used for sale, dispensing or preparation of food and beverage must be approved by the Health Department prior to the opening of the event.

#### 4) Trash and Solid Waste

a) Covered trash containers will be provided
 as required by the Health Department.

^{*}Normally, for any overnight accommodations, 2 gallons of water per person is the minimal volume of water needed in a 24-hour period.

- b) Concession stands or other food and beverage services will provide covered trash containers for their respective facilities.
- c) Trash containers must be emptied daily or more frequently, if necessary.
- d) Large commercial type "dumpsters" will be acceptable for collection stations if location is approved by the Health Department.

#### 5) Aid Stations

- a) At least one Registered Nurse or Nurses
  will be on duty at all times, as required by
  the Health Department.
- b) A licensed Medical Doctor and sufficient ambulance service will be on call if required by the Health Department.
- c) Tentage and cots will be provided for an aid station when a mobile medical unit is not available if such is required by the Health Department.

#### 6) Clean-Up

a) Area must be left in a manner acceptable
by the Health Department--trash and
debris to be removed and slit trenches
covered.

check payable to Hamilton County, of sufficient amount to ensure that the conditions of the permit are.

met and for the restoration of the tract (including collection and disposition of solid waste, rebuilding of damaged facilities, etc.) following the termination of the event.

A permit may be revoked by the County Judge,

Chattanooga-Hamilton County Health Department,

or Hamilton County Sheriff where it appears that:

- The application is materially false or purposely misleading, and such fact was not earlier discovered despite due diligence prior to such time.
- 2) The number of persons reasonably expected to attend is unexpectedly greater than the number initally projected, and the applicant(s) is (are) unable to provide sufficient monies to ensure adequate police protection or is unable, by reason of such increase, to provide proportionately greater sanitary, water, food, and other health facilities.
- 3) New or substantially changed conditions have arisen so as to imperil or materially endanger the public health, morals, safety, or welfare.

The granting of approval of a Conditional

Permit shall not constitute a representation,
guarantee, or warranty of any kind or nature

by Hamilton County or the Chattanooga-Hamilton

County Regional Planning Commission, by any
officer or employee thereof, or the Sheriff and/or

any of his deputies of the practicability of the
intended use, the safety of spectators or participants and shall create no liability upon or cause
of action against such public body, official, or
employee for any damage that may result to
persons or property.

#### **ADDENDUM**

1304.3224

Amusement Resorts

A revocable conditional permit may be granted on condition that access, vehicle parking space, type of building and amusement devices installed, water and sewage disposal plant, proposed yard areas, and other characteristics of the proposed development which affect the public interest and the character of the district in which located is approved by the Board or the Chattanooga-Hamilton County Regional Planning Commission, as the case may be. The permit so given may be revoked on 30 days notice after a public hearing at which evidence is produced that the method of operation is in fact seriously detrimental to the character of the neighborhood; and such revocation shall not be cause for action against the Board or the Chattanooga-Hamilton County Regional Planning Commission, as the case may be, or any other county agency charged with the enforcement of this Resolution.

August, . 1971

## A PROPOSED AMENDMENT TO THE HAMILTON COUNTY ZONING REGULATIONS FLOOD PLAIN REGULATIONS

#### INTRODUCTION -

In an effort to control developments in floodable areas of Hamilton County, the Chattanooga-Hamilton County Regional Planning Commission submits this report as a recommendation of amendments to be made to the Hamilton County Zoning Regulations.

#### PURPOSE

The purpose of this proposed amendment is to regulate development in areas specified by the Tennessee Valley Authority as floodable areas (according to the calculated 100-year flood elevation); and to regulate and restrict development in the areas specified by the Tennessee Valley Authority as the Valley Zone necessary to carry the bulk of the flood water resulting from the 100-year flood.

To accomplish this purpose, we need to be more specific in the regulation of land subject to flooding so as to protect the potential residents that are contemplating purchasing real estate in areas that are subject to flooding, and to protect other citizens who might be affected by this semi-controlled development in areas subject to periodic flooding.

1

The adoption of the following proposals would assist in the control of developments in the floodable areas of Hamilton County. Specifically, the amendments proposed by the Chattanooga-Hamilton County Regional Planning Commission to the Hamilton County Zoning Regulations are as follows:

- Amend <u>Section 2. Definitions</u>. by the addition of the following subsections, words, and figures:
  - High Water Stage: . The high water stage for the Tennessee River 211.1 (Nickajack Lake) and its tributaries shall be that elevation determined by the Tennessee Valley Authority as the 100-year flood elevation as shown on the charts: High Water Profiles, Tennessee River, vicinity of Chattanooga, Tennessee (TVA, May 1969); High Water Profiles Chattanooga and Dry Creeks in vicinity of Chattanooga, Tennessee (TVA, November 1969); High Water Profiles Lookout Creek vicinity of Chattanooga, Tennessee (TVA, May 1969); High Watter Profiles Mountain Creek, vicinity of Chattanooga, Tennessee (TVA, May 1969); . High Water Profiles Stringers Branch at Red Bank-White Oak, Tennessee (TVA, May 1969); High Water Profiles North Chickamauga Creek, vicinity of Chattanooga, Tennessee (TVA, May 1969); High Water Profiles South Chickamauga Creek, vicinity of Chattanooga, Tennessee (TVA, May 1969); High Water Profiles West Chickamauga Creek and Spring Creek, vicinity of Chattanooga, Tennessee (TVA, May 1969); and any other applicable profiles as completed by the Tennessee Valley Authority.

- Lowest Habitable Floor: The lowest habitable floor shall be taken to mean the lowest floor of any structure used for human habitation, excluding floors of garages or floors of rooms used exclusively for mechanical equipment, storage, etc. The elevation of such lowest habitable floor shall be measured at the bottom of the floor joist if said floor is constructed of wood; or the top surface of a concrete slab, or other comparable floor material not subject to damage by flood waters.
- 218.2 Materially Increase the High Water Stage: Materially increasing the high water stage shall be taken to mean raising the height of the 100-year flood by one-half (1/2) of one (1) foot at any point in the distance one thousand (1,000) feet upstream of the proposed building or fill, after the adoption of this amendment.
- 218.3 Minimum Building Site: The minimum building site is the area bounded by the building footings and/or foundation.
- 2. By amending Section 3. Establishing Districts and District Boundaries and Limiting the Uses of Property Therein. by striking the existing subsection 301. Division into Eight Districts. and all paragraphs, words, and figures thereof; and substituting in lieu thereof, the following:

#### 301. Division into Nine Districts

In order to regulate, restrict, and segregate the uses of land, buildings, and structures, and to regulate and restrict the height and bulk of buildings and the area of yards and other open spaces about buildings and to regulate and restrict the density of population, the unincorporated territory of Hamilton County is hereby divided into nine (9) districts, as follows:

- A Agricultural District
- B Urban Residential District
- C Rural Residential District
- D Tourist Court and Motel District
- E Local Business District
- F General Business District
- G Wholesale and Light Industrial District
- H Industrial District
- I Valley Zone
- 3. By amending Subsection 302. with reference to the Official Zoning Map, on file in the Hamilton County Engineer's office, by the addition thereto the following maps, on which the V-1 Valley Zone has been superimposed:

The Tennessee Valley Authority prepared one (1) inch equals one-hundred (100) feet Chattanooga Flood Control Topographic maps; the Tennessee Valley Authority prepared one (1) inch equals four-hundred (400) feet screenline positives; and the

Tennessee Valley Authority prepared one (1) inch equals two-thousand (2,000) feet quadrangles--Chattanooga 105 SE;

Fairmont 105 NE; Fort Oglethorpe 106 NE; Hooker 106 NW;

Daisy 112 NW; East Chattanooga 112 SW; and East Ridge

113 NW; the largest scale map governing in area of duplication.

4. By deleting the title and wording of Subsection 1204.7, and substituting in lieu thereof the following title, wording, and figures:

#### 1204.7 Minimum Elevation Regulations

No residence or structure intended for human habitation shall be erected unless its lowest habitable floor is at an elevation equal to or greater than the high water stage at the point of construction. The minimum building site for said structure shall be at an elevation which is not lower than two (2) feet below the high water stage at the point of construction.

5. And, by creating a new Section 18-I -- V-1 Valley Zone. containing the following subsections, words, figures, and paragraphs:

#### 2001. Purpose

The Valley Zone is established for the purpose of maintaining the capability of the Tennessee River (Nickajack Lake) and the Chickamauga Lake, their tributaries, and adjacent lands to drain flood waters; for the purpose of protecting the river,

lake, creek channels, streams, and flood plains from encroachment, so that flood heights and flood damage will not be increased; to provide necessary regulations for the protection of the public health and safety; and to reduce the financial burdens imposed upon the community by floods and the inundation of land.

#### 2002. Permitted Uses

also be permitted in the various zoning districts shall

also be permitted in the portions of such zoning districts lying

within the V-1 Valley Zone subject to all applicable height,

yard area, setback, off-street parking, or other regulations

applicable in such zone; provided, however, that no fill or

structure shall be permitted (under penalty of law, as set out in

Subsection 1303.2 of the Zoning Ordinance) until a special permit

therefor has been issued by the Board of Zoning Appeals.

The Chattanooga-Hamilton County Regional Planning

Commission shall adopt and publish criteria, procedures,

and standards for the issuance of such special permits in
the V-1 Valley Zone.

## PROPOSED AMENDMENTS HAMILTON COUNTY ZONING REGULATIONS

Enclosed are the following proposed amendments to the Hamilton County Zoning Regulations:

		Page
1.	Apartment-Townhouse District	1
2.	Multi-Family District (allows Mobile Home Parks)	4
3.	Area Exceptions for Townhouses, Condominiums, and Cooperative Apartments	5
4.	Condition Permit Regulations for High-Rise Multi-Family Structures	6
5.	Mobile Home Park Regulations	. 7
6.	Travel Trailer Camp Regulations	11
7.	New Definitions	13

# ·PROPOSED AMENDMENT HAMILTON COUNTY ZONING REGULATIONS Apartment-Townhouse District

Delete 501.31 and 1304.3223, and add the following:

#### SECTION 18 - APARTMENT-TOWNHOUSE DISTRICT

1801. Use Regulations

1801.1 Principal Uses Permitted

1801.11 All principal uses that are permitted in B and C Districts (Urban Residence and Rural Residence), and uses specified in Section 501.3 under the conditions specified therein.

Apartments, Condominiums, and Townhouses

1801.2 Accessory Uses Permitted

Buildings, structures, and uses customarily incident to any of the above uses, when located on the same lot or tract, and not involving the conduct of a business, subject to the regulations and restrictions of Sections 12 and 13.

Additional Uses Permitted, upon conditional permit of the Board of Appeals, subject to the principles and limitations prescribed by Section 1304.32.

1801.31 Public utility buildings and structures (See Section 1304.3226).

1801.32 Fire halls, sub-stations, water towers, booster pumping stations, and telephone exchanges.

1802. Height Regulations

Except as provided in Sections 12 and 13, and in special conditional permits, no building shall exceed two and one-half stories, or 35 feet in height.

1803. Area Regulations

1803.1 Minimum Lot Area

Except as provided in Sections 12 and 13, and in special conditional permits, the minimum lot area shall be:

10,000 square feet for one-family dwellings,

10,000 square feet for two-family dwellings,

50,000 square feet for multi-family dwellings of not more that 16 dwelling units. An additional lot area of 3,000 square feet shall be required for each additional dwelling unit. The Health Department may limit the number of bedrooms and washing machines, on the basis of effective capacity of the proposed sewage disposal facilities, to produce a density lower than given by the above requirements.

#### 1803.2 Percentage of Lot Occupancy

No dwelling shall occupy more than 35% of its lot, and no building shall occupy more than 50% of its lot.

#### 1803.3 Front Yard Required

Except as provided in Sections 12 and 13, there shall be on each lot a front yard of a minimum depth of 25 feet.

#### 1803.4 Side Yard Required

Except as provided in Sections 12 and 13, there shall be on each side of each lot a side yard of a minimum depth of 25 feet.

#### 1803.5 Rear Yard Required

Except as provided in Sections 12 and 13, there shall be a rear yard of a minimum depth of 25 feet.

#### 1803.6 Distance Between Buildings

Where more than one permanent building is located on the same plot of ground, the buildings shall be built of fire resistive construction, and be twenty (20) feet apart; or the buildings shall be thirty (30) feet apart if not of fire resistive construction.

No permanent building shall have more than 4 contiguous apartment units that are not separated by fireproof construction.

#### 1804. Regulations for Multi-Family Dwellings

#### 1804.1 Location

The main vehicle entrance to the apartment(s) shall be on an existing collector street, or on or within 500 feet (measured along the street) of an existing major street (as designated on the General Plan adopted by the Chattanooga-Hamilton County Regional Planning Commission).

#### 1804.2 Off-Street Parking

There shall be at least one and one-half (1 1/2) off-street parking spaces for each dwelling unit in rental units and two (2) off-street parking spaces for each dwelling unit in owner-occupied units. All parking areas and driveways shall be paved. No parking areas will be allowed which require the use of a dedicated street to maneuver into or out of.

#### 1804.3 Water Supply and Sewage Disposal

The water supply and the proposed method of sewage disposal shall be approved in writing by the Chattanooga-Hamilton County Health Department before a building permit may be issued.

#### 1804.4 Signs

Only one sign shall be permitted for each multi-family development, and it shall be set back from the property lines in conformance with the yard requirements. It shall not exceed twenty (20) square feet in area. If illuminated, the sign shall be indirectly lit in such a way that the light source cannot be seen from any public way or adjoining property. The lighting intensity shall not exceed 25 footcandles at the face of the sign. No flashing or intermittent lights, or moving parts, will be permitted.

#### 1804.5 Recreation Space

Each multi-family development shall have 8% of the site devoted to outdoor recreation, developed, maintained, and equipped by the owner. No vehicle parking spaces or driveways shall be allowed in the recreation space. The recreation space may include parts of the required yards, but not more than 50% of the required yards shall be counted in the computation for the space.

## PROPOSED AMENDMENT HAMILTON COUNTY ZONING REGULATIONS Multi-Family District

#### Section 19 - MULTI-FAMILY DISTRICT (new)

1901.	Use Regulations

#### 1901.1 Principal Uses Permitted

- 1901.11 All uses that are permitted in the B and C Districts, Section 18-Apartment-Townhouse District, and uses specified in Section 501.3, under the conditions specified therein.
- 1901.2 Accessory Uses Permitted

  Signature All accessory uses permitted in Section 18-Apartment-Townhouse District.
- 1901.3 Additional Uses Permitted, upon conditional permit of the Board of Appeals, Subject to the principles and limitations prescribed by Section 1304.32.
- 1901.31 All additional uses permitted in Section 18-Apartment-Townhouse District.
- 1901.32 Mobile Home Parks (See Section 1304.3222)
- 1902. Height Regulations

Except as provided in Sections 12 and 13, and in special conditional permits, as described in Section 1802, no building shall exceed two and one-half (2 1/2) stories, or 35 feet in height.

1903. Area Regulations

All area regulations specified in Section 18-Apartment-Townhouse District.

- 1903.1 Minimum acreage of mobile home parks shall be 10 acres.
- 1904. Regulations for Multi-Family Dwellings

All regulations specified in Section 18-Apartment-Townhouse District.

1203. Area Exceptions

1203.8 For townhouses that are sold individually in the Apartment-Townhouse (new) and the Multi-Family Districts, the side yard requirements may be eliminated on the side or sides adjacent to another townhouse. The lot area for individual townhouses shall be at least 2,500 square feet. However, a total site area of 50,000 square feet will still be required.

where we are a syconomy by a superaction of all the syconomy and the second of the second of the second of the second of the second of the second of the second of the second of the second of the second of the second of the second of the second of the second of the second of the second of the second of the second of the second of the second of the second of the second of the second of the second of the second of the second of the second of the second of the second of the second of the second of the second of the second of the second of the second of the second of the second of the second of the second of the second of the second of the second of the second of the second of the second of the second of the second of the second of the second of the second of the second of the second of the second of the second of the second of the second of the second of the second of the second of the second of the second of the second of the second of the second of the second of the second of the second of the second of the second of the second of the second of the second of the second of the second of the second of the second of the second of the second of the second of the second of the second of the second of the second of the second of the second of the second of the second of the second of the second of the second of the second of the second of the second of the second of the second of the second of the second of the second of the second of the second of the second of the second of the second of the second of the second of the second of the second of the second of the second of the second of the second of the second of the second of the second of the second of the second of the second of the second of the second of the second of the second of the second of the second of the second of the second of the second of the second of the second of the second of the second of the second of the second of the second of the second of the second of the second of the second of the second of the second of the second of the second of the sec

1203.9 For Condominiums and Cooperative Apartments in the Apartment-(new) Townhouse and the Multi-Family Districts, the yard requirements shall apply to the total building or buildings and not to the individual units. 1304.3223 (delete the existing section and add this section) High-Rise Multi-Family Structures

A conditional permit may be granted by the Board of Appeals for the construction of structures exceeding 2 1/2 stories and 35 feet in the Apartment-Townhouse District, in the Multi-Family District, and in Planned Unit Developments, provided the following conditions are met:

- 1. There is at least a six-inch water line serving the site.
- 2. Fire hydrants are installed so that all buildings can be reached with a 250-foot hose.
- 3. There is an internal fire protection system in each structure over 2 1/2 stories or 35 feet, consisting of at least:
  - Enough 4-inch standpipes, with 1 1/2-inch reducers, on each floor so that a 100-foot hose will reach to within 30 feet of all parts of the floor area. A 6-inch standpipe is required for all buildings over 75 feet in height.
  - b. 100 feet of 1 1/2-inch hose, with nozzle, attached to each standpipe on each floor and mounted on a pin rack.
  - c. Two ABC-type fire extinguishers installed on each floor near the pin racks.
  - d. Each standpipe shall be equipped with a siamese fire department inlet connection located on a street front of the building.
- 4. The structure should be built of fireproof construction.
- 5. The stairwell doors shall be of fireproof construction and open directly out of the main hallways.
- 6. Exit lights shall be placed at all doors leading out of the buildings and at stairwells. All doors that are used as a means of egress from a building shall swing outward and shall be equipped with panic bars.
- 7. The total number of dwelling units may not exceed the density allowed in that district.
- 8. For every one foot of additional height over 35 feet, the structure shall be set back one additional foot from all property and/or building lines, as specified elsewhere in these regulations.

### PROPOSED MOBILE HOME PARK REGULATIONS

Delete the existing "Section 1304.3222 Tourist Courts" and add the following:

1304.3222 Mobile Home Parks

A permit may be granted for a mobile home park in the Multi-Family District, under the conditions listed below:

#### (1) Location

The main entrance to the mobile home park shall be on an existing collector street, or on or within 500 feet (measured along the street) of a major street (as designated on the General Plan adopted by the Chattanooga-Hamilton County Regional Planning Commission).

#### (2) Mobile Home Plot Requirements

Mobile home plots shall be clearly defined and mobile homes parked so that there will be at least 15 feet of clear space between mobile homes or any attachment, such as a garage or porch, 15 feet between mobile homes and any building or structure, and at least 15 feet between any mobile home and the mobile home park property line, or the inside edge of the greenbelt planting strip, if that type of screening is used. (See (9) a and b.)

The individual plot sizes for mobile home spaces shall be determined as follows:

- Minimum width shall be equal to the width of the mobile home, plus twenty (20) feet.
- b. Minimum depth--with end parking of an automobile-shall be equal to the length of the mobile home, plus
  thirty (30) feet.
- c. Minimum depth--with side or driveway parking--shall be equal to the length of the trailer, plus twenty (20) feet.

In no case shall the minimum width be less than 28 feet and the minimum depth less than 55 feet, and such spaces shall be used for parking mobile homes no larger than 8 feet wide and 35 feet long.

- d. Distance across drives: The minimum distance between mobile homes, measured across any driveways, shall be thirty-six (36) feet.
- e. If fences are used to separate plots, no mobile home may be parked within ten (10) feet of a fence.
- f. In no case shall there be over a two-foot (2') difference in elevation from one end of the mobile home pad to the other.

#### (3). Density

The density of mobile homes within the park shall not exceed eight (8) mobile homes per acre.

#### (4) Parking Mobile Homes

No mobile home plot shall be so laid out that it requires backing or turning by the mobile home or its transport vehicle in a public right-of-way to place it in its permanent position.

#### (5) Driveways in the Mobile Home Park

Driveways shall be at least twenty-four (24) feet wide. The driveways shall be constructed with a four-inch (4") base of crushed stone and a surface of asphaltic concrete at least two (2) inches thick, or a double bituminous surface treatment.

#### (6) Off-Street Parking

There shall be 1 1/2 off-street parking spaces per mobile home plot. At least one parking space shall be located adjacent to or on each plot.

#### (7) Recreation Space

Each mobile home park shall have 8% of the total park area (exclusive of plots, driveway, and planting strips) devoted to outdoor recreation, and maintained and equipped by the park owner.

#### (8) Signs

Only one sign shall be permitted for each mobile home park, and it shall be set back twenty-five (25) feet from the front property line. It shall not exceed twenty (20) square feet in area. If illuminated, the sign shall be indirectly lit in such a way that the light source cannot be seen from any public way or adjoining property. The lighting intensity shall not exceed 25 foot-candles at the face of the sign. No flashing or intermittent lights will be permitted.

#### (9) Screening

The mobile home park shall be screened on all lot lines by one of the methods given below, as selected by the owner. The requirements may be reduced or eliminated by the Board of Appeals in those parts of the perimeter where the screen would create a traffic hazard.

- a. A greenbelt planting strip, not less than fifteen (15) feet in width. Such greenbelt shall be composed of at least:
  - One row of deciduous and evergreen trees, spaced not more than fifteen (15) feet apart, at least eight (8) feet tall, and with a minimum trunk diameter of one and one-half (1 1/2) inches at planting, and
  - One row of shrubs, with a ratio of two deciduous to one evergreen shrub, spaced an average of five (5) feet apart. Such shrubs shall be a minimum of thirty (30) inches in height at planting and expected to grow to a height of eight (8) feet in 3 or 4 full growing seasons.
- b. Natural vegetation can be retained if it meets the intent of this section, or supplemented to meet the intent of this section.
- c. A slight obscuring screen (either solid or veil block, or some form of fence that is at least 50% opaque) at least six (6) feet high.

#### (10) Storage Building(s)

There shall be a covered storage area not less than 16 square feet in floor area, and not less than 6 feet high for each mobile home plot. This storage area can be in the form of:

- a. Community storage building(s) containing bins; to be covered, lighted, and sidewalled; constructed out of any suitable building material; to be maintained and equipped by the park owner.
- b. A small storage building, to be covered and sidewalled, for each mobile home plot; constructed out of any suitable building material.
- c. A joint use of part of a recreation building through additions to the recreation building.

### (11) Compliance with the Tennessee Trailer Court Act

All mobile home parks shall comply with all the regulations of the Tennessee Trailer Court Act, T.C.A. Sections 53-3201 -53-3220.

## (12) Special Procedures for Applying for a Conditional Permit for a Mobile Home Park

Each applicant for a Conditional Permit for a Mobile Home Park shall submit to the Board of Appeals, two copies of a site plan drawn to a scale no smaller than 1" = 50', and showing the following:

- a. Name of the actual or beneficial owner(s)
- b. Location of the tract
- c. Tract boundaries and acreage
- d. Drainage and contours at 5' intervals
- e. The number, location, and size of all mobile home plots
- f. Driveways, parking spaces, sidewalks or foot paths, patios, and runways
- g. Buildings, noting type of material to be used and purpose of building
- h. Size and location of nearest public water line
- i. Type and location of sewage disposal facilitiesj. Recreation space
- k. Screening
- 1. Distance to the nearest fire department that can provide service to the mobile home park

The Board of Appeals shall submit one copy of the site plan to the Chattanooga-Hamilton County Health Department for their review, approval, and specified limitations on the number of mobile home plots and separate washing machines that can be allowed, based upon the capacity of the sewage disposal facilities. The Health Department's written review must be received by the Board of Appeals before action can be taken upon the request for a permit.

## PROPOSED AMENDMENT HAMILTON COUNTY ZONING REGULATIONS Travel Trailer Camps

#### Section 7D - District - TOURIST COURT AND MOTEL

701.32

Travel Trailer Camps. (See Section 1304. 3229)

1304.3229 (new)

Travel Trailer Camps

A permit may be granted to develop and operate a camp for travel trailers and other camping facilities, under the conditions listed below:

- (a) The owner shall submit to the Board of Appeals a site plan of the proposed camp, drawn to a scale no smaller than 1" = 50' and showing:
  - (1) Name of the actual or beneficial owner(s)
    - (2) Location of the tract
    - (3) Tract boundaries and acreage
  - (4) The number and general location of the trailer stands
  - (5) Driveways and parking spaces
  - (6) Size and location of the nearest public water line that is approved by the Health Department (if used)
  - (7) Type and location of sewage disposal facilities
  - (8) Rest rooms and shower facilities
- (b) There shall be no more than 10 trailer or tent stands per acre.

  There shall be at least 20 feet between all trailers with their tow vehicle and any other trailer or tow vehicle. There shall be at least 20 feet between all tents.
- (c) There shall not be more than one sign for each travel trailer camp, and it shall be set back 35 feet from the street. It shall not exceed twenty (20) square feet in area. If illuminated, the sign shall be indirectly lit in such a way that the light source cannot be seen from any public way or adjoining property. The lighting intensity shall not exceed 25 foot-candles at the face of the sign. No flashing or intermittent lights will be permitted.
- (d) No trailer or tent may be located within:
  - 35 feet of the front property line 25 feet of the rear property line, and 15 feet of the side property lines.

- (e) There may be one, but not more than one, small food market located on the Travel Trailer Camp site. It shall have no more than 1,000 square feet in floor area, and be in business to serve the transients of the camp.
- (f) There may be one, but not more than one, structure containing a launderette and/or dry cleaning establishment. This building shall be located on the site and shall contain no more than 600 square feet in floor area. Such building shall be heated, lighted, sidewalled, and covered.
- (g) All travel trailer camps shall comply with the requirements of the Tennessee Trailer Court Act, T.C.A. Sections 53-3201 thru 53-3220, regarding water supply, sewage disposal facilities, refuse storage, collection, and disposal.

SECTION 2 - DEFINITIONS

- Mobile Home: Any vehicle used, or so constructed as to permit its being used as a conveyance upon the public streets or highways and duly licensable as such, and constructed in such a manner as will permit occupancy thereof as a dwelling or sleeping place for one (1) or more persons, and designed for long-term occupancy and to be moved relatively infrequently.
- 224 b. Travel Trailer: Any vehicle used, or so constructed as to permit its being used as a conveyance upon the public streets or highways and duly licensable as such, and constructed in such a manner as will permit occupancy thereof as a dwelling or sleeping place for one (1) or more persons, and designed for short-term occupancy, for frequent and/or extensive travel, and for recreational and vacation use, including camper trucks and self-propelled campers, etc.
- 225 a. Mobile Home Park: Any plot of land upon which two or more mobile homes, occupied for dwelling or sleeping purposes, are located.
- Travel Trailer Camp: Any plot of land upon which two or more travel trailers are located and used as temporary living or sleeping quarters.

  The occupants of such camps may not remain in the same trailer camp more than 90 days.

(Delete the existing Sections 224 and 225 and add the above.)

(New Definitions)

364

- Fireproof Construction: Fireproof construction is one which meets at least the Fire Protection Requirements, Type I-Fireproof, Table 602.5, Southern Standard Building Code, as amended.
- Fire-Resistive Construction: Fire-resistive construction is one which meets at least the Fire Protective Requirements, Type II-Fire-Resistive, Table 603.5, Southern Standard Building Code, as amended.

PROPOSED

PLANNED UNIT DEVELOPMENT

FOR

HAMILTON COUNTY

ZONING REGULATIONS

### HAMILTON COUNTY ZONING REGULATIONS PLANNED UNIT DEVELOPMENT

A STATE OF THE STATE OF THE STATE OF THE STATE OF THE STATE OF THE STATE OF THE STATE OF THE STATE OF THE STATE OF THE STATE OF THE STATE OF THE STATE OF THE STATE OF THE STATE OF THE STATE OF THE STATE OF THE STATE OF THE STATE OF THE STATE OF THE STATE OF THE STATE OF THE STATE OF THE STATE OF THE STATE OF THE STATE OF THE STATE OF THE STATE OF THE STATE OF THE STATE OF THE STATE OF THE STATE OF THE STATE OF THE STATE OF THE STATE OF THE STATE OF THE STATE OF THE STATE OF THE STATE OF THE STATE OF THE STATE OF THE STATE OF THE STATE OF THE STATE OF THE STATE OF THE STATE OF THE STATE OF THE STATE OF THE STATE OF THE STATE OF THE STATE OF THE STATE OF THE STATE OF THE STATE OF THE STATE OF THE STATE OF THE STATE OF THE STATE OF THE STATE OF THE STATE OF THE STATE OF THE STATE OF THE STATE OF THE STATE OF THE STATE OF THE STATE OF THE STATE OF THE STATE OF THE STATE OF THE STATE OF THE STATE OF THE STATE OF THE STATE OF THE STATE OF THE STATE OF THE STATE OF THE STATE OF THE STATE OF THE STATE OF THE STATE OF THE STATE OF THE STATE OF THE STATE OF THE STATE OF THE STATE OF THE STATE OF THE STATE OF THE STATE OF THE STATE OF THE STATE OF THE STATE OF THE STATE OF THE STATE OF THE STATE OF THE STATE OF THE STATE OF THE STATE OF THE STATE OF THE STATE OF THE STATE OF THE STATE OF THE STATE OF THE STATE OF THE STATE OF THE STATE OF THE STATE OF THE STATE OF THE STATE OF THE STATE OF THE STATE OF THE STATE OF THE STATE OF THE STATE OF THE STATE OF THE STATE OF THE STATE OF THE STATE OF THE STATE OF THE STATE OF THE STATE OF THE STATE OF THE STATE OF THE STATE OF THE STATE OF THE STATE OF THE STATE OF THE STATE OF THE STATE OF THE STATE OF THE STATE OF THE STATE OF THE STATE OF THE STATE OF THE STATE OF THE STATE OF THE STATE OF THE STATE OF THE STATE OF THE STATE OF THE STATE OF THE STATE OF THE STATE OF THE STATE OF THE STATE OF THE STATE OF THE STATE OF THE STATE OF THE STATE OF THE STATE OF THE STATE OF THE STATE OF THE STATE OF THE STATE OF THE STATE OF THE STATE OF THE STATE OF THE STATE OF THE STATE OF THE STA

AN AMENDMENT TO THE HAMILTON COUNTY ZONING REGULATIONS AS AMENDED, BY PROVIDING SPECIAL EXCEPTIONS TO THE RURAL RESIDENTIAL DISTRICT AND THE URBAN RESIDENTIAL DISTRICT, SO AS TO PERMIT THE PLANNED UNIT DEVELOPMENT OF CERTAIN TRACTS OF LAND WITHIN SAID ZONES ON CERTAIN CONDITIONS; DEFINE THE USES PERMITTED UNDER SUCH SPECIAL EXCEPTIONS; LIMITING THE DENSITY OF DEVELOPMENT; ESTABLISHING DESIGN STANDARDS; AND ESTABLISHING PROCEDURES FOR OBTAINING APPROVAL OF A PLANNED UNIT DEVELOPMENT.

SECTION 1. BE IT ORDAINED BY THE COUNTY COUNCIL OF HAMILTON COUNTY, TENNESSEE, That the Zoning Regulations be, and the same is hereby amended as follows:

- By adding to Section 2. Definitions. The following words and figures:
  - "232. Planned Unit Development. A Planned Unit Development is a completely planned residential development, professionally designed as a unit, and approved by the Hamilton County Council on a site of not less than ten (10) acres."
  - "233. Townhouse. A townhouse is a single-family dwelling unit attached by fireproof common walls to other similar type units, each unit having an open space for light, air, and access in the

front and rear. There shall be not less than four (4) nor more than twelve (12) such units connected together."

2. That Section 5B - <u>Urban Residence District</u>. be amended by adding thereto the following words and figures:

"501.4 Special Exceptions for Planned Unit Development:

Flexibility in the arrangement of residential uses may be permitted by the County Council as special exceptions in any Urban Residence District, provided that the minimum size of any tract of land sought to be used for the planned unit shall be ten (10) acres and that a desirable environment through the use of good design procedures is assured, allowing flexibility in individual yard requirements to provide for multi-family dwelling units, townhouses, and two-family units, except that such use or uses shall require a Special Conditions Permit under the terms of Section 2008 of these Regulations."

3. That Section 6C - Rural Residence District. be amended by adding the following words and figures:

"601.4 Special Exceptions for Planned Unit Development:

Flexibility in the arrangement of residential uses may be permitted by the County Council as special exceptions in any Rural Residence District, provided that the minimum size of any tract of land sought to be used for the planned unit shall be ten (10) acres and that a desirable environment through the use of good design procedures is assured, allowing flexibility in individual yard requirements to

provide for multi-family dwelling units, townhouses, and two-family units, except that such use or uses shall require a Special Conditions

Permit under the terms of Section 2008 of these Regulations."

4. That a new section, Section 20. Planned Unit Development., be added in the following words and figures:

#### SECTION 20. PLANNED UNIT DEVELOPMENT

#### 2001. Purpose

The purpose of the Planned Unit Development (sometimes hereinafter referred to as PUD) is to provide the opportunities to create more desirable environments through the application of flexible and diversified land development standards under a comprehensive plan and program professionally prepared. The Planned Unit Development is intended to be used to encourage the application of new techniques and technology to community development which will result in superior living or development arrangements with lasting values. It is further intended to achieve economies in land development, maintenance, street systems, and utility networks while providing building groupings for privacy, usable attractive open spaces, safe circulation, and the general well-being of the inhabitants.

#### 2002. PUD Regulations

#### 2002.1 Location

There shall be one classification of a Planned Unit Development.

A PUD may be located in a Rural Residence or an Urban Residence District. Permitted Uses in PUD's: Single-family dwellings; Two-family dwellings; Apartment houses, townhouses; Schools; Parks, playgrounds, and community buildings; Golf courses, except driving ranges, miniature courses, "Par 3" courses, and other similar commercial operations; Fire halls and other public buildings; Churches; Accessory uses and buildings customarily incident and subordinate to the above. Height and Area Regulations No building shall exceed two and one-half (2 1/2) stories or thirtyfive (35) feet in height, except as provided in Section 1304. 3223. The minimum development site for PUD shall be at least ten (10) acres. No free-standing building shall be closer than twenty (20) feet to any other free-standing building if built of fire resistive construction, or twenty-five (25) feet if not built of fire-resistive construction, and

2002.2

2002.21

2002.22

2002.23

2002.24

2002.25

2002.26

2002.27

2002.28

2002.29

2002.3

2002.31

2002.32

2002.33

no closer than twenty-five (25) feet to the exterior property line.

#### 2202. 4 Off-Street Parking Regulations

Off-street parking shall be provided on a site adjacent to the building in accordance with the following requirements:

- 2002.41 There shall be at least two spaces per dwelling unit for townhouses, duplexes, and single-family dwellings.
- 2002.42 There shall be at least one and one-half (1 1/2) spaces per dwelling unit for apartment houses.
- 2002.43 There shall be at least one space for every three seats in the main auditorium of churches and other public buildings.
- 2002.44 Parking spaces for parks, playgrounds, and community buildings in the development may be required according to the design of the Planned Unit Development.

#### 2002.5 General Provisions

2002.51 A PUD will be shown on the zoning map when the Final PUD Plan has been approved by the Planning Commission. A PUD may be located within an area zoned Rural Residence or Urban Residence, as delineated on the zoning maps of Hamilton County.

#### 2003. Development Standards and Site Improvements

#### 2003.1 Minimum Elevations

- 2003.11 All lots shall have a building area above the 100-year flood stage as delineated on the maps and profiles drawn by T. V. A. and on file in the Planning Commission office.
- 2003.12 Streets may not be at an elevation less than one (1) foot below the flood level given above.

2003.2	Site	Impr	ove	eme	ents

- All dedicated public streets shall be constructed in accordance with the Hamilton County Subdivision Regulations on rights-of-way having a minimum width of 50 feet.
- There shall be constructed sidewalks, or an equivalent paved internal pedestrial circulation system. The minimum width of such sidewalks shall be four (4) feet. No sidewalks or other internal paved areas shall be located within a public right-of-way.
- 2003. 23 Curbs and gutters shall be constructed on all dedicated public streets.
- Storm drainage structures shall be constructed in accordance with plans and specifications approved by the County Engineer.
- There shall be a sanitary sewer system, utilizing a package sewage treatment plant, septic tanks, or tying into an existing municipal sewer, and approved by the Chattanooga-Hamilton County Health Department and the County Engineer.
- 2003. 3 Building Construction

  No multi-family structure in a PUD shall have more than four (4)

  continguous apartment units that are not separated by fire proof

  construction.
- 2004. Computation of Density
- The maximum number of dwelling units in a PUD shall be computed by multiplying the gross acreage to be developed by 7.0, excluding any area to be developed as a church or school.
- 2005. Open Space Resuirements

On-site usable recreation and open space shall be provided. Such area shall be set aside for open space or recreation purposes only.

It is intended to serve the residents of the PUD, and should therefore be easily accessible to them. If the PUD is to be of individually-owned units, then this space shall be maintained in common ownership, established in the appropriate legal manner.

2005.2 Said open space shall be maintained in one of the following methods:

- a. by the developer or management authority of the PUD;
- b. by a Home Owner's Association established by deed restrictions;

2006. Staging

- 2006.1 The applicant may elect to develop the site in successive stages in a manner indicated in the Planned Unit Development Plan; however, each such stage shall be substantially complete within itself.
- 2006. 2 The Planning Commission may recommend that the County Council require that development be done in stages if public facilities are not adequate to service the entire development initially.
- 2007. Changes and Modifications
- 2007. 1 Major changes in the Planned Unit Development after it has been adopted shall be considered the same as a new petition and shall be made in accordance with the procedures specified in this Section.

#### 2007.2 Minor Changes

- 2007. 21 Minor changes in the Planned Unit Development Plan may be approved by the Planning Commission provided that such changes:
  - a. do not increase the densities;
  - b. do not change the outside (exterior) boundaries;
  - c. do not change any use;
  - do not materially change the location or amount of land devoted to specific land uses;
  - e. do not significantly change the exterior appearance from those shown on any plans which may be submitted or presented by the developer.
- 2007.22 Minor changes may include, but are not limited to: minor shifting of the location of buildings, proposed streets, public or private ways, utility easements, parks or other public open spaces, or other features of the plan.
- 2008. Application Procedure for Planned Unit Development
- Development, the developer shall submit a <u>Preliminary Planned</u>

  <u>Unit Development Plan</u> to the Chattanooga-Hamilton County Regional

  Planning Commission for its review and recommendation to the

  Hamilton County Council. The <u>Preliminary PUD Plan</u> shall be

  drawn at a minimum scale of one inch equals one hundred feet (1" = 100"),

  and shall:

- a. define the location, size, accessibility, and existing zoning
   of the proposed site;
- b. indicate the surrounding type of development and land use;
- set forth the type of development proposed, the density of the
   proposed development, and the location of all structures, parking
   areas, and open space;
- d. show a plan for streets, thoroughfares, public utilities, school, and other public or community uses.
- e. In addition to the above, the Planning Commission or the County

  Council may require such other additional information as may

  be determined necessary to adequately review the proposed

  development.
- 2008.2 The Planning Commission shall hold a public hearing on the proposed Preliminary PUD Plan. Notice and publication of such public hearings shall conform to the procedures used by the Chattanooga-Hamilton County Regional Planning Commission.
- 2008.3 Upon the approval or disapproval by the Planning Commission, the

  Preliminary PUD Plan shall be submitted to the County Council for

  consideration, public hearing (in accordance with the procedures for
  and amendment as specified in Section 1306. 2) and action. The

  recommendation of the Planning Commission shall be accompanied
  by a report stating the reasons for the approval or disapproval of
  the Preliminary PUD Plan, with specific reference to, but not limited
  to, the following conditions:

- a. The property adjacent to the area included in the plan will not be adversely effected.
- b. The plan is consistent with the intent and purpose of these

  Regulations to promote public health, safety, morals, and
  general welfare.
- c. That the buildings shall be used only for single-family dwellings, two-family dwellings, or multi-family dwellings, and the usual accessory uses such as private or storage garages, storage space, and for community activities, including school and/or churches.
- d. There is a need for such development in the proposed location.
- e. There is reasonable assurance that development will proceed according to the spirit and letter of the approved plans.
- Upon approval by the County Council of the <u>Preliminary PUD Plan</u>,
  the County Council shall direct the issuance of a Special Conditions
  Permit to develop a Planned Unit Development to the owner-developer,
  subject to the approval of the <u>Final PUD Plan</u> by the ChattanoogaHamilton County Regional Planning Commission.
- No building permits shall be issued until after approval of the

  Final PUD Plan by the Planning Commission. The building commissioner shall revoke any permit issued in reliance upon said plan as finally approved at such time as it becomes obvious that such plan is not being complied with.
- 2008.6 No Preliminary PUD Plan shall be approved by the County Council unless

2008.8

it is first submitted to and approved by the Chattanooga-Hamilton County Regional Planning Commission or, if disapproved, shall receive the favorable vote of a majority of the entire membership of the Hamilton County Council.

Upon approval by the County Council, the developer shall then complete a Final PUD Plan for review by the Chattanooga-Hamilton

County Planning Commission. The Final PUD Plan shall conform to the Preliminary PUD Plan and shall include the following items, if applicable: such items, and in such format, as may be required according to procedures adopted and published by the Chattanooga-Hamilton County Regional Planning Commission.

Any Special Conditions Permit shall expire twelve (12) months from and after its issuance if the development as planned has not been adhered to or is not being adhered to; provided however, that for good cause shown said Special Conditions Permit may be extended by the County Council for additional periods not to exceed one (1) year.

RESOLUTION-TITLE-REZONING FROM AGRICULTURAL DISTRICT TO RURAL RESIDENTIAL DISTRICT A TRACT OF LAND LOCATED AT 1519 THRASHER PIKE, BEING ON THE N. SIDE OF THRASHER PIKE, W. OF THE GANNS-MIDDLE VALLEY SCHOOL. THIS TRACT BEGINS SOME 2200' W. OF MIDDLE VALLEY PIKE AT A POINT 340' N. OF THE C/L OF THRASHER PIKE, PARALLELS SAID PIKE FOR 314', AND EXTENDS NE 1182', THENCE SE 314', THENCE SW 1185' TO THE POINT OF BEGINNING, BEING A PART OF LOT 1 OF FRED LOVELADY ESTATE.

BE IT RESOLVED, BY THE COUNTY COUNCIL OF HAMILTON COUNTY, TENNESSEE, IN SESSION ASSEMBLED:-

WHEREAS, Mr. Odius L. Elsea petitioned The Chattanooga-Hamilton County Regional Planning Commission to rezone a tract of land located at 1519 Thrasher Pike, and said Planning Commission after hearing recommended that said petition be approved; and

whereas, Mr. Elsea requested that the County Council consider said appetition and notice has been published in a newspaper in general circulation in Hamilton County that the County Council would hold a public hearing on September 15, 1971, concerning the passage of this Resolution, as required by law, and such hearing having been held.

NOW, THEREFORE, BE IT RESOLVED, BY THE COUNTY COUNCIL OF HAMILTON COUNTY,
TENNESSEE, IN SESSION ASSEMBLED: That the Zoning Resolution of Hamilton County be amended to rezone from Agricultural District to Rural Residential District a tract of land
located at 1519 Thrasher Pike, being on the North side of Thrasher Pike, West of the
Ganns-Middle Valley School. This tract begins some 2200' West of Middle Valley Pike at
a point 340' North of the centerline of Thrasher Pike, parallels said Pike for 314', and
extends NE 1182', thence SE 314', thence SW1185' to the point of beginning, being a part
of Lot 1 of Fred Lovelady Estate.

BE IT FURTHER RESOLVED, that this Resolution take effect from and after its passage, the public welfare requiring it.

/s/ Jack D. Mayfield
MEMBER OF THE COUNTY COUNCIL

ON MOTION of Councilman Mayfield, seconded by Councilman Wilson, the foregoing Resolution was unanimously Adopted by Acclamation. Total present-5. Absent-0.

ON MOTION of Councilman Long, seconded by Councilman Mayfield, that Mrs.

Phillip Rhodes be named to the Juvenile Court Commission to replace Mr. Arvin Reingold who resigned, effective September 7, 1971. The foregoing Motion was unanimously Adopted by Acclamation. Total present-5. Absent-0.

Judge Chester Frost 'Hamilton County Court House' Chattanooga, Tennessee 37402

Dear Judge Frost:

Mr. Arvin Reingold has resigned from the Commission. At todays meeting three (3) persons were nominated for the Council's consideration. They were:

Mr. Syd Carpenter Mr. Ed Dieter

Mrs. Phillip Rhodes
We would appreciate the Council's attention to this matter at their earliest
Cordially,

cc: Mr. Bob Long /convenience.

Mr. Jack Mayfield Mr. Frank Newell Mr. Luke Wilson

/s/ Bill WILLIAM F. KNOWLES President

#### <u>SEPTEMBER TERM 1971</u>

RESOLUTION-TITLE-AUTHORIZING THE COUNTY JUDGE TO EXECUTE QUIT CLAIM DEED TO THE CITY OF CHATTANOOGA TRANSFERRING THE COUNTY'S INTEREST IN A TAX LOT LOCATED AT DODSON AVENUE AND WILSON STREET.

BE IT RESOLVED, BY THE COUNTY COUNCIL OF HAMILTON COUNTY, TENNESSEE, IN SESSION ASSEMBLED:-

WHEREAS, the City Commission of Chattanooga has requested the County Council to transfer the interest of the County in a tax lot located at Dodson Avenue and Wilson Street, as is shown on attached map.

NOW, THEREFORE BE IT RESOLVED BY THE COUNTY COUNCIL, that the County Judge be hereby authorized to execute a quit claim deed transferring the interest of Hamilton County to the City of Chattanooga.

BE IT FURTHER RESOLVED that this resolution take effect from and after its passage, the public welfare requiring it. (FOR PHOTOSTAT OF MAP SEE PAGE 378-A.)

/s/ Jack D. Mayfield
MEMBER OF THE COUNTY COUNCIL

ON MOTION of Councilman Mayfield, seconded by Councilman Wilson, the foregoing Resolution was unanimously Adopted on a Roll Call vote, with the following members of the County Council being present and voting "Aye": Councilman Long, Councilman Mayfield Councilman Newell, Councilman Wilson and Judge Frost. Total present-5. Absent-0.

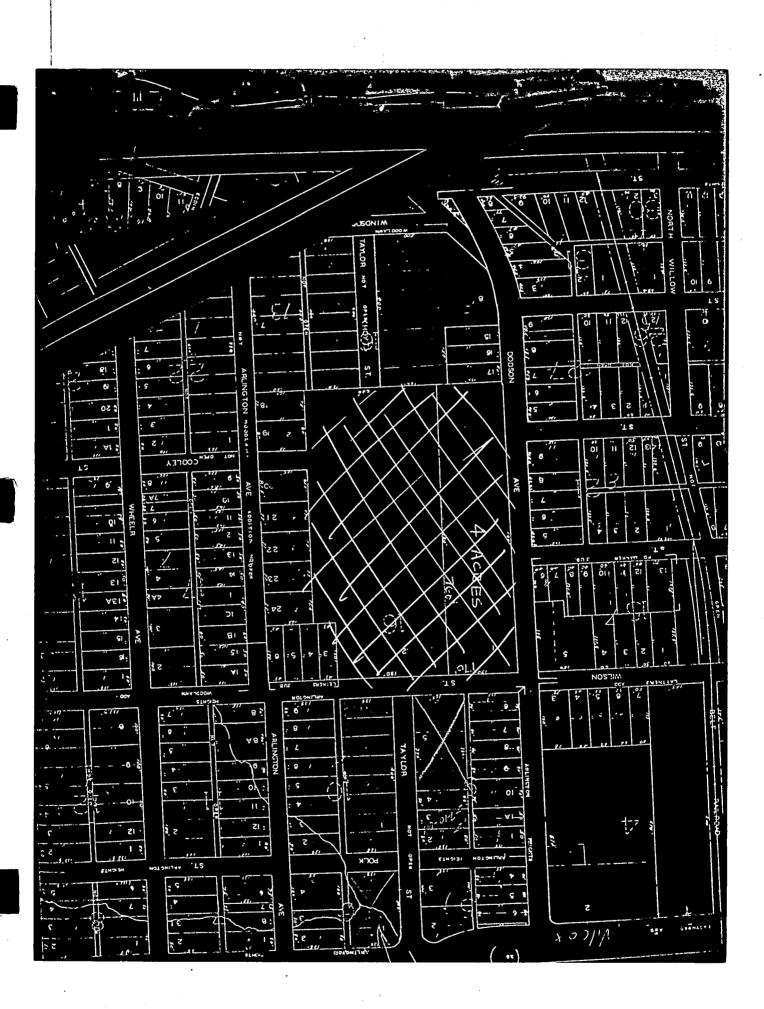
RESOLUTION-TITLE-ACCEPTING PROPOSAL OF DEPARTMENT OF HIGHWAYS OF THE STATE OF TENNESSEE RE: PROJECT, NO. F-060-1-(8) ROW, HAMILTON COUNTY

WHEREAS, the following proposal of the Department of Highways of the State of Tennessee has been submitted to the Hamilton County Council for action, to-wit:

"The DEPARTMENT OF HIGHWAYS of the State of Tennessee, hereinafter called "DEPARTMENT", proposes to construct a project designated as NO: F-060-1(8) ROW - in the COUNTY OF HAMILTON, provided the COUNTY will cooperate with the DEPARTMENT as set forth in this proposal, so that the general highway program be carried out in accordance with the intent of the General Assembly of the State.

Accordingly, if the COUNTY will agree:

- 1. That in the event any civil actions in cross-eminent domain are instituted by reason of the DEPARTMENT, or its contractor, going upon the right-of-way and easements, and constructing said project in accordance with the plans and as necessary to make the completed project functional, it will notify in writing, the DEPARTMENT'S Attorney, whose address is 812 State Highway Building, Nashville, Tennessee 37219, of the institution of each civil action, the complaint and all subsequent pleadings, with ten (10) days after the service of each of the same, under penalty of defending such actions and paying any judgments which result therefrom at its own expense; and
- 2. To close or otherwise modify any streets or other public ways as may be indicated on the plans, as provided by law; and
  - 3. To transfer or cause to be transferred to the DEPARTMENT, all land owned



.

.

by it or any of its instrumentalities, and it shall in any event include in the transfer all land heretofore conveyed to it by the Tennessee Valley Authority, as may be required for right-of-way and easement purposes; which land shall be free and clear of all encumbrances and encroachments, underground, on the surface of the land, and within the air-space above the same, with the exception that the responsibility for the removal, relocation or adjustment of any utility facilities is limited to the extent as necessary to allow construction of the project in accordance with all plans pertaining thereto; provided further, however, that all relocations and adjustments within the right-of-way shall be made in such manner and to such locations as are approved by the Regional Engineer of the DEPARTMENT. All of the foregoing shall be accomplished without cost to the DEPARTMENT.

- 4. To require all utilities to relinquish any wested rights in the right-of-way and easements and enter into agreements with the DEPARTMENT which are consistent with the policites and procedures of the DEPARTMENT relative to the accommodation of utilities within its right-of-way.
- 5. To cooperate with the DEPARTMENT by effecting the removal, relocation or adjustment of the facilities of any utility, public and private, without cost to the DEPARTMENT, which are located within the right-of-way of a street, alley or any other public way, as may be necessary to construct the project; and
- 6. That if any frontage roads are constructed by the DEPARTMENT as a result of the construction of this project, it will maintain such roads in the same manner as its streets are maintained, without cost to the DEPARTMENT; and
- 7. To prohibit parking on any part of the pavement between curbs of all curb and gutter sections of the project, unless authorized by the DEPARTMENT: and
- 8. Not to pass any Resolutions which would be in conflict with any of the above prescribed provisions; then

The DEPARTMENT, following the acceptance of this proposal will acquire the rights-of-way and easements necessary to construct the project in accordance with the plans and any amendments thereto, except as otherwise provided for herein, and thereafter accomplish the construction of the project, and defend any cross-eminent domain actions of which it has received the notices provided for herein.

The plans for the project hereinbefore identified by number are incorporated by reference thereto and shall be considered a part hereof, including any revisions or amendments thereto, provided a copy of each is furnish the COUNTY.

The acceptance of this proposal shall be evidenced by the passage of a proper Resolution which shall incorporate the same verbatim, at the next regularly scheduled meeting of the County Council.

IN WITNESS WHEREOF, the DEPARTMENT has caused this instrument to be executed by its duly authorized officials this the 27th day of August, 1971.

STATEGOF TENNESSEE
DEPARTMENT OF HIGHWAYS

By /s/ Robert F. Smith
Commissioner

By <u>/s/ Lewis Evans</u>
State Highway Engineer

APPROVED:

/s/ Henry H. Buckner, Jr.
Department Attorney

and;

WHEREAS, this is a most desirable project in that it will alleviate the traffic problem, and provide for greater safety for our people in this area.

NOW THEREFORE, BE IT RESOLVED THAT THE HAMILTON COUNTY COUNCIL, IN REGULAR SESSION ASSEMBLED on this day does hereby accept the proposal of the State of Tennessee as is set out herein.

BE IT FURTHER RESOLVED, That this Resolution take effect from and after its passage, the public welfare requiring it.

/s/ Jack D. Mayfield
MEMBER OF THE COUNTY COUNCIL

ON MOTION of Councilman Mayfield, seconded by Councilman Wilson, the foregoing Resolution was unanimously Adopted on a Roll Call vote, with the following members of the County Council being present and voting "Aye": Councilman Long, Councilman Mayfield, Councilman Newell, Councilman Wilson and Judge Frost. Total present-5. Absent-0.

RESOLUTION-TITLE-AUTHORIZING PAYMENT OF THE APPROPRIATION HERETOFORE MADE TO THE TEAM EVALUATION CENTER, INC., FOR 'THE FISCAL YEAR 1971-72, TO THE DEPARTMENT OF PUBLIC WELFARE, STATE OF TENNESSEE, IN ORDER TO MATCH CERTAIN FEDERAL FUNDS AVAILABLE FOR EVALUATION AND DIAGNOSTIC SERVICES.

BE IT RESOLVED, BY THE COUNTY COUNCIL OF HAMILTON COUNTY, TENNESSEE, IN SESSION ASSEMBLED:-

WHEREAS, the Hamilton County Council heretofore appropriated the sum of \$10,000.00 to the Team Evaluation Center, Inc., for the fiscal year of 1971-72; and

WHEREAS, the Team Evaluation Center, Inc., has requested that said appropriation be paid directly to the Department of Public Welfare, State of Tennessee, in order to match certain Federal funds that will permit far greater work in evaluation and diagnostic services; and

WHEREAS, in order to qualify for the Federal funds, and by agree through the Team Evaluation Center and the Public Welfare Department, a contract or an agreement needs to be entered into between the Hamilton County Council and the Department of Public Welfare, and then the said Department will contract with the Team Evaluation Center, Inc., to render the services in this area.

NOW, THEREFORE, IN REGULAR SESSION ASSEMBLED ON THIS DAY the County Council hereby accepts the proposal set out in said agreement, and authorizes the County Judge to execute same, and to pay the appropriation heretofore made to the Team Evaluation Center, Inc., over to the Department of Public Welfare, State of Tennessee.

Be it further resolved that this resolution take effect from and after its passage, the public welfare requiring it.

/s/Chester L. Frost
MEMBER OF THE COUNTY COUNCIL

The Honorable Chester Frost County Judge, Hamilton County Hamilton County Court House

Chattanooga, Tennessee

Dear Judge Frost:

In our previous informal discussions concerning the financing of the Team Evaluation Center, we agreed that the best way to accomplish this, since the Hamilton County Council would be unable to furnish the full amount requested, was to utilize the Council money for matching purposes. Recently you were informed by Mrs. Dobson that the Tennessee Department of Public Welfare was willing to match this money with Social Security Title IV-A funds.

This letter is to confirm formally our request that the Hamilton County Council furnish the \$10,000 budgeted for the Team Evaluation Center to the Tennessee Department of Public Welfare.

We deeply appreciate the interest and support of this program as demonstrated by you and other members of the Hamilton County Council. Utilizing the above mentioned arrangement we will now be able to fully fund the present requirements of Hamilton County. We shall keep you fully informed of our services to the citizens of Hamilton County.

Sincerely,

/s/ Dale M. Engstrom
Dale M. Engstrom, President
Board of Directors

ON MOTION of Judge Frost, seconded by Councilman Wilson, the foregoing Resolution was unanimously Adopted on a Roll Call vote, with the following members of the County Council being present and voting "Aye": Councilman Long, Councilman Mayfield, Councilman Newell, Councilman Wilson and Judge Frost. Total present-5. Absent-0.

LEGAL DEPARTMENT AUTHORIZED TO TAKE LEGAL ACTION IF NECESSARY TO ACQUIRE FOR PARKING FACILITIES FOR THE REGIONAL HEALTHCENTER THE PROPERTY LOCATED AT THE SOUTHWEST CORNER OF EAST 3RD STREET AND PALMETTO

Judge Frost stated that an appraisal had been made for subject property and that the spokesman for the Bush Family had indicated they could not consider the appraised price. He therefore made a motion that the Legal Department be authorized to acquire said property at the appraised price or through the Court's by the right of eminent domain.

ON MOTION of Judge Frost, seconded by Councilman Mayfield, to authorize the County Legal Department to take legal action if necessary to acquire for parking facilities for the Regional Health Center the property located at the southwest corner of East 3rd Street and Palmetto Street. The foregoing Motion was unanimously Adopted by Acclamation. Total present-5. Absent-0.

RESOLUTION-TITLE-AUTHORITY TO ACCEPT OFFER OF GAIL E. SHIPLEY TO PURCHASE LOTS 12, PT. OF 13, AND 35, BLOCK 2, CHAMLEE HEIGHTS, AS RECORDED IN PLAT BOOK 10, PAGE 23, IN THE REGISTER'S OFFICE OF HAMILTON COUNTY, TENNESSEE, REEVES TAX #3246-4-13 AND #3246-4-12 IN THE AMOUNT OF \$450.00.

BE IT RESOLVED, BY THE COUNTY COUNCIL OF HAMILTON COUNTY, TENNESSEE, IN SESSION ASSEMBLED:-

WHEREAS, Lots 12, Pt. of 13, and 35, Block 2, Chamlee Heights, as recorded in Plat Book 10, Page 23, in the Register's Office of Hamilton County, Tennessee, Reeves

Tax #3246-4-13 and #3246-4-12 was purchased by Hamilton County on account of unpaid taxes and

WHEREAS, said property has been appraised at a value of \$450.00; and WHEREAS, Hamilton County has received an offer of \$450.00 from Gail E.Shipley.

NOW, THEREFORE, BE IT RESOLVED, that the said offer of \$450.00 be approved and the County Judge be authorized to execute a Quitclaim Deed of conveyance in accordance with the terms of said offer, subject to the redemption laws of the State of Tennessee.

BE IT FURTHER RESOLVED, that the County Judge is authorized to proceed with the closing of the transaction and the collection of the consideration and after paying the state its share of the taxes, court costs and expenses of the sale, disburse the balance pro rata, based on the tax rate of Hamilton County.

BE IT FURTHER RESOLVED, that this Resolution take effect from and after its passage, the public welfare requiring it.

/s/ Frank Newell
MEMBER OF THE COUNTY COUNCIL

ON MOTION of Counc ilman Newell, seconded by Councilman Wilson, the foregoing Resolution was unanimously Adopted on a Roll Call vote, with the following members of the County Council being present and voting "Aye": Councilman Long, Councilman Mayfield, Councilman Newell, Councilman Wilson and Judge Frost. Total present-5. Absent-0.

RESOLUTION-TITLE-AUTHORITY TO ACCEPT OFFER OF J. R. JENKINS AND WIFE, ELIZABETH P. TO PURCHASE 60 X 50 LOT, REEVES TAX #1400B-2-2, SODDY, TENNESSEE, R. R. STREET IN THE AMOUNT OF \$100.00.

BE IT RESOLVED, BY THE COUNTY COUNCIL OF HAMILTON COUNTY, TENNESSEE, IN SESSION ASSEMBLED:-

WHEREAS, 60  $\times$  50 Lot, Reeves Tax #1400B-2-2, R. R. Street, Soddy, Tennessee was purchased by Hamilton County on account of unpaid taxes; and

WHEREAS, said property has been appraised at a value of \$100.00; and WHEREAS, Hamilton County has received an offer of \$100.00 from J. R. Jenkins and wife, Elizabeth P.

NOW, THEREFORE, BE IT RESOLVED, that the said offer of \$100.00 be approved and the County Judge be authorized to execute a quitclaim deed of conveyance in accordance with the terms of said offer, subject to the redemption laws of the State of Tennessee.

BE IT FURTHER RESOLVED, that the County Judge is authorized to proceed with the closing of the transaction and the collection of the consideration and after paying the state its share of the taxes, court costs and expenses of the sale, disburse the balance pro rata, based on the tax rate of Hamilton County.

BE IT FURTHER RESOLVED, that this Resolution take effect from and after its passage, the public welfare requiring it.

/s/ Frank Newell
MEMBER OF THE COUNTY COUNCIL

#### <u>S E P T E M B E R T E R M 1 9 7 1</u>

ON MOTION of Councilman Newell, seconded by Councilman Long, the foregoing Resolution was unanimously Adopted on a Roll Call vote, with the following members of the County Council being present and voting "Aye": Councilman Long, Councilman Mayfield, Councilman Newell, Councilman Wilson and Judge Frost. Total present-5. Absent-0.

RESOLUTION-TITLE-AUTHORITY TO ACCEPT OFFER OF LOUISE D. TAYLOR AND JAMES R. DENHAM AND CHARLES RAYMOND DENHAM TO PURCHASE 92 X IRREGULAR LOT, EVANS, TRACT 11, HARRISON PIKE, REEVES TAX #3223-11-21 IN THE AMOUNT OF \$1,250.00.

BE IT RESOLVED, BY THE COUNTY COUNCIL OF HAMILTON COUNTY, TENNESSEE, IN SESSION ASSEMBLED:-

WHEREAS, 92 x Irregular Lot, Evans, Tract 11, Harrison Pike, Reeves Tax #3223-11-21 was purchased by Hamilton County on account of unpaid taxes; and

WHEREAS, said property has been appraised at a value of \$1,250.00; and WHEREAS, Hamilton County has received an offer of \$1,250.00 from Louise D. Taylor, James R. Denham and Charles Raymond Denham.

NOW, THEREFORE, BE IT RESOLVED, that the said offer of \$1,250.00 be approved and the County Judge be authorized to execute a quitclaim deed of conveyance in accordance with the terms of said offer, subject to the Redemption Laws of the State of Tennessee.

BE IT FURTHER RESOLVED, that the County Judge is authorized to proceed with the closing of the transaction and the collection of the consideration and after paying the state its share of the taxes, court costs and expenses of the sale, disburse the balance pro rata, based on the tax rate of Hamilton County.

BE IT FURTHER RESOLVED, that this Resolution take effect from and after its passage, the public welfare requiring it.

/s/ Frank Newell

ON MOTION of Councilman Newell, seconded by Councilman Long, the foregoing Resolution was unanimously Adopted on a Roll Call vote, with the following members of the County Council being present and voting "Aye": Councilman Long, Councilman Mayfield, Councilman Newell, Councilman Wilson and Judge Frost. Total present-5. Absent-0.

RESOLUTION-TITLE-ACCEPTING BID OF BENTON OIL SERVICE FOR #2 HEATING OIL FOR THE SCHOOL TERM OF 1971-72 DELIVERED TO HAMILTON COUNTY SCHOOLS AND THE CHAMBLISS HOME IN THE AMOUNT OF \$.1325 PER GALLON.

BE IT RESOLVED, BY THE COUNTY COUNCIL OF HAMILTON COUNTY, TENNESSEE, IN SESSION ASSEMBLED: -

WHEREAS, in response to public advertisement bids were received for the purchase of #2 Heating Oil and,

WHEREAS, the bid of Benton Oil Service was considered the lowest and best bid received.

NOW THEREFORE BE IT RESOLVED BY THE COUNTY COUNCIL OF HAMILTON COUNTY,
TENNESSEE IN SESSION ASSEMBLED: That the Purchasing Agent is hereby authorized to accept

#### $\underline{S} \ \underline{E} \ \underline{P} \ \underline{T} \ \underline{E} \ \underline{M} \ \underline{B} \ \underline{E} \ \underline{R} \qquad \underline{T} \ \underline{E} \ \underline{R} \ \underline{M} \qquad \underline{T} \ \underline{E} \ \underline{R} \ \underline{M}$

the bid of Benton Oil Service for #2 Heating Oil in the amount of \$.1325 per gallon.

Same to be paid out of the County General Fund and the General Purpose School Fund.

. BE IT FURTHER RESOLVED: That this resolution take effect from and after its passage, the public welfare requiring it.

/s/ Frank Newell
MEMBER OF THE COUNTY COUNCIL

ON MOTION of Councilman Newell, seconded by Councilman Wilson, the foregoing Resolution was unanimously Adopted on a Roll Call vote, with the following members of the County Council being present and voting "Aye": Councilman Long, Councilman Mayfield, Councilman Newell, Councilman Wilson and Judge Frost. Total present-5. Absent-0.

RESOLUTION-TITLE-AUTHORIZING THE COUNTY MANAGER TO CONTRACT WITH THE U.S. DEPARTMENT OF LABOR FOR ADDITIONAL FUNDS UNDER THE EMERGENCY EMPLOYMENT ACT OF 1971.

BE IT RESOLVED, BY THE COUNTY COUNCIL OF HAMILTON COUNTY, TENNESSEE, IN SESSION ASSEMBLED:-

WHEREAS, the government of Hamilton County, Tennessee has been recognized by the U. S. Department of Labor as an eligible program agent to administer funds under the Emergency Employment Act of 1971, and

WHEREAS, the County Council authorized the County Manager to apply for initial funding under provisions of said Act, and

WHEREAS, the County Council contracted with the U. S. Department of Labor for \$23,874 in Emergency Employment Act funds on August 22, 1971, and

WHEREAS, Hamilton County qualifies for an additional grant of \$97,326 in Emergency Employment Act funds under U. S. Department of Labor guidelines, and

WHEREAS, the County Manager is meeting with EEA officials in Atlanta September 15 to complete the application for full funding, and

WHEREAS, the EEA Supervisor of the U.S. Department of Labor has requested that he be authorized to sign the application and other grant agreements to expedite full funding.

NOW, THEREFORE, BE IT RESOLVED, that the County Manager is authorized to sign the application and other grant agreements in behalf of the County Council of Hamilton County, Tennessee.

BE IT FURTHER RESOLVED, that this Resolution take effect from and after its passage, the public welfare requiring it.

/s/ Frank Newell
MEMBER OF THE COUNTY COUNCIL

ON MOTION of Councilman Newell, seconded by Councilman Wilson, the foregoing Resolution was unanimously Adopted by Acclamation. Total present-5. Absent-0.

#### <u>SEPTEMBER TERM 1971</u>

RESOLUTION-TITLE-TO DECLARE RANDALL COURT A DISTRICT ROAD.

BE IT RESOLVED, BY THE COUNTY COUNCIL OF HAMILTON COUNTY, TENNESSEE, IN SESSION ASSEMBLED:-

THAT, Randall Court extending from West Crabtree Road in a northerly direction 0.06 of a mile to a turn-around, be declared a district road 2nd Class.

The above named road is in the 3rd Civil District, in Randall Court Subdivision, has a 40' R/W, a 4" stone base, a 2" plant mix pavement with asphalt curbs and was built by Herman Thomas for the developers: Jim Stanley and W. G. Smith.

BE IT FURTHER RESOLVED, That this Resolution take effect from and after its passage, the public welfare requiring it.

/s/ Frank Newell
MEMBER OF THE COUNTY COUNCIL

ON MOTION of Councilman Newell, seconded by Councilman Wilson, the foregoing Resolution was unanimously Adopted by Accalmation. Total present-5. Absent-0.

RESOLUTION-TITLE-TO AMEND THE RESOLUTION PASSED ON AUGUST 4, 1971 TO REQUIRE PERMITS AND POSTING OF BONDS THROUGH THE COUNTY ENGINEER'S OFFICE BY ALL PERSONS, FIRMS OR CORPORATIONS PRIOR TO ANY EXCAVATIONS BEING MADE IN A COUNTY ROAD: TO PROVIDE SPECIFICATIONS: AND REGULATIONS FOR REPAIRS: TO PROVIDE FOR FORFEITURE OF BOND: AND TO PROVIDE FOR PROPER SAFEGUARDS FOR THE PUBLIC.

BE IT RESOLVED, BY THE COUNTY COUNCIL OF HAMILTON COUNTY, TENNESSEE, IN SESSION ASSEMBLED:-

That a permit shall be required from the County Engineer for each excavation in a County road before the work is commenced, and a sufficient bond posted as required by the County Engineer. Notice of such work shall be given the County Engineer's Office within forty-eight (48) hours of the time the work will be done. All permits shall be kept at the place of excavation while the work is being done and exhibited whenever called for by any person having an authority to *examine the same. There shall be no more than one-half the width of any road opened or obstructed at any one time; tunneling shall be allowed only after approval of the County Engineer. All portions of the road and shoulder excavated shall be put in as good condition as before excavation was made. The trench or excavation under all paved areas of the roads or within one (1) foot of the pavement or where there is a chance of the edges of the pavement breaking down or otherwise being damaged shall be backfilled with 33-P stone in layers not to exceed eight (8) inches and thoroughly tamped within forty-eight (48) hours, weather and time permitting, after making the connection or repairs. When an excavation is made in any paved road, where it is necessary to remove the paving, the person, firm or corporation to whom the permit was issued for such excavation shall leave a written notice with the County Engineer's Office and said notice shall state that the excavation has been properly filled, tamped and is ready for repaving. Whenever any person, firm or corporation making any excavation in a road fails to refill, in the proper manner as required by this Resolution, or fails to maintain the same for a period of one (1) year, then the County Engineer shall cause the work to be done and the cost thereof shall be charged against the person, firm or corporation to whom the permit was issued. If such person, firm or corporation refuses to pay the charges set by the County Engineer, then the charge will be made against the bond of the person, firm or corporation as heretofore provided.

BE IT FURTHER RESOLVED that it is hereby required that for every excavation made on County property, proper safeguards shall be provided against injury to the public. Barricades shall completely encircle all open excavations or trenches. When approved by the County Engineer, steel plates of sufficient strength may be used to cover excavation to prevent blocking of streets.

BE IT FURTHER RESOLVED that this Resolution take effect from and after its passage, the public welfare requiring it.

/s/ Frank Newell
MEMBER OF THE COUNTY COUNCIL

ON MOTION of Councilman Newell, seconded by Councilman Wilson, the foregoing Resolution was unanimously Adopted by Acclamation. Total present-5. Absent-0.

ON MOTION of Councilman Mayfield, seconded by Councilman Wilson, that the . Reports of the various County Officials and County Institutions be accepted, treat same as read, approved, made a matter of record and filed. The foregoing Motion was unanimously Adopted by Acclamation. Total present-5. Absent-0. (FOR PHOTOSTATS OF REPORTS SEE PAGES 387-402.)

ON MOTION of Councilman Wilson, seconded by Councilman Mayfield, the meeting was adjourned.

CHAIRMAN

٠.

#### W. R. (BILL) NOBLES, TRUSTEE

15

HAMILTON COUNTY, TENNESSEE

ROOM 110 COURT HOUSE
CHATTANOOGA, TENNESSEE 37402

REPORT FOR MONTH OF July 196_71

TRUSTEE'S OFFICE DEPARTMENT. 35,237 52 OPENING BALANCE 2,167 74 TAX-LEVY 2% Commission 1 % Commission 6,881 60 DO $\mathbf{DO}$ DO DO DODOGENERAL RECEIPTS DETAIL ON BACK  ${\tt TOTAL} - {\tt CREDITS}$ 44,286 86 5,795 00 WARRANTS PAID - DETAIL ON BACK 2% COMMISSION ON TAX COLLECTIONS 1% COMMISSION ON GENERAL RECEIPTS MISC. - DEBITS -5,795 00 TOTAL DEBITS 38,491 86 NET CLOSING BALANCE

Syon to before me.

Philipped Agreement for the Month of W. R. Nobles, Trustee, Hamilton County, Tennessee

Notary Public My Commission Expires July 9, 1973

RECEIPTS DETAIL		
W. R. Nobles	1,575	0.0
Katherine Holland	. 870	00
Mary Eldridge	679	00
Dorothy Smith	575	00
DISBURSEMENTS DETAIL		
Tot Murphy	575	00
Martha Donahue	575	99
Helen DeVore	525	00
Elnora Anderson	<u>425</u>	00
	5 <b>,</b> 795	00

The second second second second second second second second second second second second second second second second second second second second second second second second second second second second second second second second second second second second second second second second second second second second second second second second second second second second second second second second second second second second second second second second second second second second second second second second second second second second second second second second second second second second second second second second second second second second second second second second second second second second second second second second second second second second second second second second second second second second second second second second second second second second second second second second second second second second second second second second second second second second second second second second second second second second second second second second second second second second second second second second second second second second second second second second second second second second second second second second second second second second second second second second second second second second second second second second second second second second second second second second second second second second second second second second second second second second second second second second second second second second second second second second second second second second second second second second second second second second second second second second second second second second second second second second second second second second second second second second second second second second second second second second second second second second second second second second second second second second second second second second second second second second second second second second second second second secon

一般ない ないない はいまます

### W. R. (BILL) NOBLES, TRUSTEE

HAMILTON COUNTY, TENNESSEE

ROOM 110 COURT HOUSE CHATTANOOGA, TENNESSEE 37402

REPORT FOR MONTH OF August 196_71

Trustee's Office

DEPARTMENT_ 38,491 86 OPENING BALANCE 1,326 69 2% Commission TAX-LEVY 1% Commission 11,751 19  $\mathbf{DO}$ DO DO  $\mathbf{DO}$ DO DOGENERAL RECEIPTS DETAIL ON BACK TOTAL — CREDITS 51,569 74 WARRANTS PAID — DETAIL ON BACK — 5,881 00 2% COMMISSION ON TAX COLLECTIONS 1% COMMISSION ON GENERAL RECEIPTS MISC. — DEBITS -TOTAL DEBITS 5,881 00 45,688 74 NET CLOSING BALANCE

I hereby certify that the foregoing is a true report for the	the above stated Department for the Month of august
Sworn to before me	WIR WAR O.
This daysof Sept., 1984	W. R. Nobles, Trustee, Hamilton County, Tennessee
Notary Public My Commission Expires Ju	uly 9, 1973

RECEIPTS DETAIL		
W. R. Nobles	1,575	00_
Katherine Holland	870	00
Mary Eldridge	675	00
Dorothy Smith	575 575	00
DISBURSEMENTS DETAIL		
Tot Murphy	575	00
Martha Donahue	575	00
Helen De Vore	525	00_
Elnora Anderson	425	_00_
Financial Statement (Dorothy Brammer)	12	00
Gay Manufacturing Co.	74	00
	5,881	00
-		

# OFFICE OF CRIMINAL COURT CLERK HAMILTON COUNTY CLYDE M. SANDERS, CLERK August 6, 1971

TO: HONORABLE CHESTER L. FROST, COUNTY JUDGE, HAMILTON COUNTY, TENNESSEE

REPORT OF CLERK'S FEES COLLECTED AND DISBURSED BY THE OFFICE OF THE CRIMINAL COURT CLERK AND OFFICE OF CLERK OF THE COURT OF GENERAL SESSIONS, CRIMINAL DIVISION:

THRU: July 31, 1971 FROM: July 1, 1971

CRIMINAL COURT

SESSIONS COURT

Reference is made to the cash receipts in the records of both offices, which show in detail each item of collection and the same are hereby made a part of this report.

RECEIPTS:	CILITATIVAL COURT	02002-0110 000112
Balance of Fees on hand as of <u>July 1, 1971</u>	\$ 4,242.75	\$None
Receipts for July, 1971	6,626.16	4,901.16
Excess Fees from Court of General Sessions	996.18	
TOTALS:	<u>\$ 11,865.09</u>	<b>\$_4,901.16</b>
DISBURSEMENTS: Salaries:		
Clyde M. Sanders, Clerk	\$_1,575.00	
Leon Haley, Jr.	875.00	
Edna M. Camp	675.00	
Benton H. Pitts	550.00	
Sara M. Caperton	575.00	
Charles E.Crowe	550 •00	
James P. Turner	287.50	
B. Gary Harris Walter Goldston	600.00 575.00	
Gifford L. Fuller	550•00 550•00	
	375.00	
Garnett Prince, Jr.	377.00	725 00
Chas. H. Sutherland		725.00
Chas. H. McArthur		625,00
Floyd Wiggins		550.00
William Knowlen		<u>550.00</u>
Daniel Seebeck		550.00
Frank Coulter		<u>550,00</u>
Other:		
Railway Express Agency	9.50	
TOTALS:	\$ 7,197.00	<b>\$</b> 3,550.00
BALANCE OF FEES AS OF July 31, 1971	\$ 4,668.09	\$ 1,351.16

COUNTY OF HAMILTON)

I, Clyde M. Sanders, Clerk of the Criminal Court and Clerk of the Criminal Division, Court of General Sessions, of said State and Criminal Division, Court of General Sessions, of said State and Criminal Division, Court of General Sessions, of said State and Criminal Division, Court of General Sessions, of said State and Correct de bereby certify the foregoing to be a true and correct description. the Clerk's Fees collected and disbursed by me as such for: period from July 1, 1971 through

CRIMINAL COURT CLERK Sworn and subscribed to before me

this 6 day of August,

Lake Lamp

My commission expires:

Notary Public

JOE N. HUNTER, JUDGE

DAVID TOM WALKER, JUDGE

## Circuit Court of Hamilton County

CHATTANOOGA, TENNESSEE 37402

LUCILE HIXSON, CLERK

**(I)** 

TO THE HONORABLE CHESTER FROST, JUDGE HAMILTON COUNTY, TENNESSEE

Receipts for July, 1971 Balance Forwarded	<u>.</u>	\$19,944.52 12,277.18
DISBURSEMENTS:		32,221.70
T. H. Payne Co.	1.70	
Xerox Corp.	500.00	
Xerox Corp.	500.00 28.30	
Eva Gail Bailey	400.00	
Jill Berry	200.00	
Judith Brown	500.00	
Anna Crawford	500.00	
Carolyn Crowe	475.00	
Hannah Hale	<u>525</u> .00	
Phoebe Hamilton	575.00	
Bettye Held	575.00	
Lucile Hixson	1,575.00	
Judith Howard	725.00	
Gertrude Hunnicutt	725.00	
Vera Hutson	575.00	
Margie McGuffee	675.00	
Karen Monger	450.00	
Virginia Moses	500.00	
Pamela Ringley	525.00	
Anne Rose	675.00	
Donald Sneed	250.00	
Louise Stone	500.00	
Joan Talley	450.00	
Paula Thompson	500.00	
Lois Whaley	525.00	
	12,930.00	
EXCESS FEES		19,291.70

I, LUCILE HIXSON, Clerk of the Circuit Court and General Sessions Court hereby certify that the foregoing is a true and correct copy of the receipts and disbursements of Circuit Court and Excess Fees from General Sessions Court.

LECTLE HIXSON, CLERK

Sworn to and subscribed before me this 177 To day of August, 1971.

 $\frac{dmd}{D.C.}$ 

.g.,

#### OFFICE OF REGISTER

#### HAMILTON COUNTY, TENNESSEE

FEE REPORT FOR AUGUST 1971

\$28,934.41 Balance on hand August 1st Fees collected for August: \$15,984.90 887.50 Recording fees State Fees 16,872.40 \$45,806.81 TOTAL RECEIPTS Disbursements: Salaries: R. H. Thurman Betty Thigpen Sarah DeFriese 840.00 700.00 650.00 600.00 515.00 440.00 Evelyn Stoner
Betty Friederichsen
Carm Pegram
Gail Stiles 440.00 405.00 1575.00 Janet Conyers Dorothy Brammer 6165.00 6.44 Postmaster 40.00 Tenn. Assn. of Registers 6,211.44 TOTAL DISBURSEMENTS \$39,595.37

I.certify that the foregoing is a true report for the month of August 1971.

Balance 8-31-71

Sworn to and subscribed before me this 3rd day of September

ர் நூர் mmission Expires Dec. 11, 1971

# OFFICE OF CRIMINAL COURT CLERK HAMILTON COUNTY CLYDE M. SANDERS, CLERK September 3, 1971

TO: HONORABLE CHESTER L. FROST, COUNTY JUDGE, HAMILTON COUNTY, TENNESSEE

REPORT OF CLERK'S FEES COLLECTED AND DISBURSED BY THE OFFICE OF THE CRIMINAL COURT CLERK AND OFFICE OF CLERK OF THE COURT OF GENERAL SESSIONS, CRIMINAL DIVISION:

THRU: August 31, 1971 FROM: August 1, 1971

Reference is made to the cash receipts in the records of both offices, which show in detail each item of collection and the same are hereby made a part of this report.

Same are nerely made a part	<u>-</u>	
RECEIPTS: Balance of Fees on hand	CRIMINAL COURT	SESSIONS COURT
as of Aug. 1, 1971	\$ <u>4,668.09</u>	\$None
Receipts for Aug. 1981	1,076.95	3,854.74
Excess Fees from Court of General Sessions	1,351.16	
TOTALS:	\$ 7,096,20	\$ <u>3,854.74</u>
DISBURSEMENTS: Salaries:		
Clyde M. Sanders, Clerk	1,575.00	
Leon Haley, Jr.	875.00	
Edna M. Camp	675,00	
Benton H. Pitts	<u>550.00</u>	
Sara M. Caperton	575.00	
Chas. E. Crowe	550.00	
B. Gary Harris	600,00	
Walter A. Goldston	575.00	
Gifford L.Fuller	<u>550.00</u>	
Garnett Prince, Jr.	550.00	
Chas. H. Sutherland		725.00
Chas. H. McArthur		625.00
Floyd E.Wiggins		550.00
Daniel Seebeck		550.00
William L.Knowlen		550,00
Frank Coulter		550.00
Other:		
Railway Express Agency	19.06	
J.Ernest Taylor Ins.Agcy.		
Blanket Bond for Employes	254.00	
TOTALS:	7,348.06	\$ 3,550.00
BALANCE OF FEES AS OF August 31, 1971	\$ 251.86	· \$ 304.74

STATE OF TENNESSEE)
COUNTY OF HAMILTON)
I, Clyde M. Sanders, Clerk of the Criminal Court and Clerk of the
Criminal Division, Court of General Sessions, of said State and
Criminal Division, Court of General Sessions, of said State and
Criminal Division, Court of General Sessions, of said State and
Criminal Division, Court of General Sessions, of said State and
Criminal Division, Court of General Sessions, of said State and
Criminal Division, Court of General Sessions, of said State and
Criminal Division, Court of General Sessions, of said State and
Criminal Division, Court of General Sessions, of said State and
Criminal Division, Court of General Sessions, of said State and
Criminal Division, Court of General Sessions, of said State and
Criminal Division, Court of General Sessions, of said State and
Criminal Division, Court of General Sessions, of said State and
Criminal Division, Court of General Sessions, of said State and
Criminal Division, Court of General Sessions, of said State and
Criminal Division, Court of General Sessions, of said State and Criminal Division, Court of General Sessions, of said State and Criminal Division of Sessions, of Sessions, of Sessions, of Sessions, of Sessions, of Sessions, of Sessions, of Sessions, of Sessions, of Sessions, of Sessions, of Sessions, of Sessions, of Sessions, of Sessions, of Sessions, of Sessions, of Sessions, of Sessions, of Sessions, of Sessions, of Sessions, of Sessions, of Sessions, of Sessions, of Sessions, of Sessions, of Sessions, of Sessions, of Sessions, of Sessions, of Sessions, of Sessions, of Sessions, of Sessions, of Sessions, of Sessions, of Sessions, of Sessions, of Sessions, of Sessions, of Sessions, of Sessions, of Sessions, of Sessions, of Sessions, of Sessions, of Sessions, of Sessions, of Sessions, of Sessions, of Sessions, of Sessions, of Sessions, of Sessions, of Sessions, of Sessions, of Sessions, of Sessions, of Sessions, of Sessions, of Sessions, of Sessions, of Sessions, of Sessions, of Sessions, of Sessions, of Sessions, of Sessions, o County, do hereby certify the foregoing to be a true and correct report of the Clerk's Fees collected and disbursed by me as such Clerk for: period from August 1, 1971 thru August 31/1971.

CRIMINAL COURT CLERK

yorn and subscribed to before me ris 3rd day of September, 1971

Notary Public

My commission expires: 10 -8-72

JOE N. HUNTER, JUDGE

DAVID TOM WALKER, JUDGE

\$18,289.52 19,291.70

37,581.22

## Circuit Court of Hamilton County

CHATTANOOGA, TENNESSEE 37402

LUCILE HIXSON, CLERK

TO THE HONORABLE CHESTER FROST, JUDGE HAMILTON COUNTY, TENNESSEE Receipts for August, 1971

Balance Forwarded DISBURSEMENTS: R.E.A. Express Xerox Corporation 9.20 273.82 Chattanooga Rubber Stamp Co. J. Ernest Taylor Ins. - Bond Chattanooga Rubber Stamp Co. 30.00 436.00 10.00 Xerox Corporation Eva Gail Bailey Jill Berry Judith Brown 400.00 500.00 500.00 475.00

Anna Crawford Carolyn Crowe Hannah Hale Phoebe Hamilton 575.00 Bettye Held Lucile Hixson Judith Howard 575.00 575.00 725.00 Gertrude Hunnicutt Vera Hutson Margie McGuffee Karen Monger Winona Morgan Virginia Moses 450.00 150.00 5.00 Pamela Ringley Anne Rose Donald Sneed Louise Stone 500.00

Paula Thompson Lois Whaley 13,056.97

LUCILE HIXSON. Clerk of the Circuit Court and General Sessions Court hereby certify that the foregoing is a true and correct copy of the receipts and disbursements of Circuit Court and Excess Fees from General Sessions Court.

450.00

500.00

Sworn to and subscribed before me this ____ day of September, 1971.

Joan Talley

24,524.25

Ludie Hixson, Clerk

ROBERT M. SUMMITT, JUDGE

JAMES F. MORGAN, JUDGE

JOE N. HUNTER, JUDGE

DAVID TOM WALKER, JUDGE

24,524.25

### Circuit Court of Hamilton County

CHATTANOOGA, TENNESSEE 37402

LUCILE HIXSON, CLERK

REPORT OF LUCILE HIXSON, CIRCUIT COURT CLERK, FOR EXCESS FEES FOR THE PERIOD BEGINNING APRIL, 1971 AND ENDING AUGUST 31, 1971.

BALANCE FORWARDED \$20,031.99 RECEIPTS: \$17,994.13 17,115.04 17,606.76 19,944.52 18,289.52 APRIL, 1971 MAY, 1971 JUNE, 1971 JULY, 1971 AUGUSST, 1971 TOTAL 90,949.97 DI SBURSEMEN TS: APRIL, 1971 MAY, 1971 JUNE, 1971 JULY, 1971 AUGUST, 1971 33,881.22 13,027.64 13,561.88 12,930.00 13,056.97 86,457.71 TOTAL

I, LUCILE HIXSON, Clerk of Circuit Court and General Sessions Court hereby certify that the foregoing is a true and correct copy of the receipts and disbursements of Circuit Court and Excess Fees from General Sessions Court for the period of April 1, 1971 to September 1, 1971.

mule A CLERK CIRCUIT COURT AND GENERAL SESSIONS COURT

Sworn to and Subscribed before me this ____ day of September, 1971.

D. C.

#### FREMEN PERSONAL SCHOOL TONG COLVERN THE STATEMENT OF SAME ACTUAL STATEMENT OF SAME PROFESSIONAL STATEMENT OF SAME PROFESSIONAL STATEMENT OF SAME PROFESSIONAL STATEMENT OF SAME PROFESSIONAL STATEMENT OF SAME PROFESSIONAL STATEMENT OF SAME PROFESSIONAL STATEMENT OF SAME PROFESSIONAL STATEMENT OF SAME PROFESSIONAL STATEMENT OF SAME PROFESSIONAL STATEMENT OF SAME PROFESSIONAL STATEMENT OF SAME PROFESSIONAL STATEMENT OF SAME PROFESSIONAL STATEMENT OF SAME PROFESSIONAL STATEMENT OF SAME PROFESSIONAL STATEMENT OF SAME PROFESSIONAL STATEMENT OF SAME PROFESSIONAL STATEMENT OF SAME PROFESSIONAL STATEMENT OF SAME PROFESSIONAL STATEMENT OF SAME PROFESSIONAL STATEMENT OF SAME PROFESSIONAL STATEMENT OF SAME PROFESSIONAL STATEMENT OF SAME PROFESSIONAL STATEMENT OF SAME PROFESSIONAL STATEMENT OF SAME PROFESSIONAL STATEMENT OF SAME PROFESSIONAL STATEMENT OF SAME PROFESSIONAL STATEMENT OF SAME PROFESSIONAL STATEMENT OF SAME PROFESSIONAL STATEMENT OF SAME PROFESSIONAL STATEMENT OF SAME PROFESSIONAL STATEMENT OF SAME PROFESSIONAL STATEMENT OF SAME PROFESSIONAL STATEMENT OF SAME PROFESSIONAL STATEMENT OF SAME PROFESSIONAL STATEMENT OF SAME PROFESSIONAL STATEMENT OF SAME PROFESSIONAL STATEMENT OF SAME PROFESSIONAL STATEMENT OF SAME PROFESSIONAL STATEMENT OF SAME PROFESSIONAL STATEMENT OF SAME PROFESSIONAL STATEMENT OF SAME PROFESSIONAL STATEMENT OF SAME PROFESSIONAL STATEMENT OF SAME PROFESSIONAL STATEMENT OF SAME PROFESSIONAL STATEMENT OF SAME PROFESSIONAL STATEMENT OF SAME PROFESSIONAL STATEMENT OF SAME PROFESSIONAL STATEMENT OF SAME PROFESSIONAL STATEMENT OF SAME PROFESSIONAL STATEMENT OF SAME PROFESSIONAL STATEMENT OF SAME PROFESSIONAL STATEMENT OF SAME PROFESSIONAL STATEMENT OF SAME PROFESSIONAL STATEMENT OF SAME PROFESSIONAL STATEMENT OF SAME PROFESSIONAL STATEMENT OF SAME PROFESSIONAL STATEMENT OF SAME PROFESSIONAL STATEMENT OF SAME PROFESSIONAL STATEMENT OF SAME PROFESSIONAL STATEMENT OF SAME PROFESSIONAL STATEMENT OF SAME PROFESSIONAL STATEMENT OF SAME PROFESSI

THE ROOM OF THE CHAIN FREEDING CONTRACTOR OF THE CONTRACTOR OF THE CONTRACTOR OF THE CONTRACTOR OF THE CONTRACTOR OF THE CONTRACTOR OF THE CONTRACTOR OF THE CONTRACTOR OF THE CONTRACTOR OF THE CONTRACTOR OF THE CONTRACTOR OF THE CONTRACTOR OF THE CONTRACTOR OF THE CONTRACTOR OF THE CONTRACTOR OF THE CONTRACTOR OF THE CONTRACTOR OF THE CONTRACTOR OF THE CONTRACTOR OF THE CONTRACTOR OF THE CONTRACTOR OF THE CONTRACTOR OF THE CONTRACTOR OF THE CONTRACTOR OF THE CONTRACTOR OF THE CONTRACTOR OF THE CONTRACTOR OF THE CONTRACTOR OF THE CONTRACTOR OF THE CONTRACTOR OF THE CONTRACTOR OF THE CONTRACTOR OF THE CONTRACTOR OF THE CONTRACTOR OF THE CONTRACTOR OF THE CONTRACTOR OF THE CONTRACTOR OF THE CONTRACTOR OF THE CONTRACTOR OF THE CONTRACTOR OF THE CONTRACTOR OF THE CONTRACTOR OF THE CONTRACTOR OF THE CONTRACTOR OF THE CONTRACTOR OF THE CONTRACTOR OF THE CONTRACTOR OF THE CONTRACTOR OF THE CONTRACTOR OF THE CONTRACTOR OF THE CONTRACTOR OF THE CONTRACTOR OF THE CONTRACTOR OF THE CONTRACTOR OF THE CONTRACTOR OF THE CONTRACTOR OF THE CONTRACTOR OF THE CONTRACTOR OF THE CONTRACTOR OF THE CONTRACTOR OF THE CONTRACTOR OF THE CONTRACTOR OF THE CONTRACTOR OF THE CONTRACTOR OF THE CONTRACTOR OF THE CONTRACTOR OF THE CONTRACTOR OF THE CONTRACTOR OF THE CONTRACTOR OF THE CONTRACTOR OF THE CONTRACTOR OF THE CONTRACTOR OF THE CONTRACTOR OF THE CONTRACTOR OF THE CONTRACTOR OF THE CONTRACTOR OF THE CONTRACTOR OF THE CONTRACTOR OF THE CONTRACTOR OF THE CONTRACTOR OF THE CONTRACTOR OF THE CONTRACTOR OF THE CONTRACTOR OF THE CONTRACTOR OF THE CONTRACTOR OF THE CONTRACTOR OF THE CONTRACTOR OF THE CONTRACTOR OF THE CONTRACTOR OF THE CONTRACTOR OF THE CONTRACTOR OF THE CONTRACTOR OF THE CONTRACTOR OF THE CONTRACTOR OF THE CONTRACTOR OF THE CONTRACTOR OF THE CONTRACTOR OF THE CONTRACTOR OF THE CONTRACTOR OF THE CONTRACTOR OF THE CONTRACTOR OF THE CONTRACTOR OF THE CONTRACTOR OF THE CONTRACTOR OF THE CONTRACTOR OF THE CONTRACTOR OF THE CONTRACTOR OF THE CONTRACTOR OF THE CONTRACTOR OF THE CONTRACTOR OF THE CONTRACTOR OF THE CONTRACTOR OF THE	£.
PRESENT OF BENEVER DESCRIPTION OF A MENT OF THE RESERVE FOR THE PROPERTY CANDIDATES OF THE PROPERTY OF THE PROPERTY OF THE PROPERTY OF THE PROPERTY OF THE PROPERTY OF THE PROPERTY OF THE PROPERTY OF THE PROPERTY OF THE PROPERTY OF THE PROPERTY OF THE PROPERTY OF THE PROPERTY OF THE PROPERTY OF THE PROPERTY OF THE PROPERTY OF THE PROPERTY OF THE PROPERTY OF THE PROPERTY OF THE PROPERTY OF THE PROPERTY OF THE PROPERTY OF THE PROPERTY OF THE PROPERTY OF THE PROPERTY OF THE PROPERTY OF THE PROPERTY OF THE PROPERTY OF THE PROPERTY OF THE PROPERTY OF THE PROPERTY OF THE PROPERTY OF THE PROPERTY OF THE PROPERTY OF THE PROPERTY OF THE PROPERTY OF THE PROPERTY OF THE PROPERTY OF THE PROPERTY OF THE PROPERTY OF THE PROPERTY OF THE PROPERTY OF THE PROPERTY OF THE PROPERTY OF THE PROPERTY OF THE PROPERTY OF THE PROPERTY OF THE PROPERTY OF THE PROPERTY OF THE PROPERTY OF THE PROPERTY OF THE PROPERTY OF THE PROPERTY OF THE PROPERTY OF THE PROPERTY OF THE PROPERTY OF THE PROPERTY OF THE PROPERTY OF THE PROPERTY OF THE PROPERTY OF THE PROPERTY OF THE PROPERTY OF THE PROPERTY OF THE PROPERTY OF THE PROPERTY OF THE PROPERTY OF THE PROPERTY OF THE PROPERTY OF THE PROPERTY OF THE PROPERTY OF THE PROPERTY OF THE PROPERTY OF THE PROPERTY OF THE PROPERTY OF THE PROPERTY OF THE PROPERTY OF THE PROPERTY OF THE PROPERTY OF THE PROPERTY OF THE PROPERTY OF THE PROPERTY OF THE PROPERTY OF THE PROPERTY OF THE PROPERTY OF THE PROPERTY OF THE PROPERTY OF THE PROPERTY OF THE PROPERTY OF THE PROPERTY OF THE PROPERTY OF THE PROPERTY OF THE PROPERTY OF THE PROPERTY OF THE PROPERTY OF THE PROPERTY OF THE PROPERTY OF THE PROPERTY OF THE PROPERTY OF THE PROPERTY OF THE PROPERTY OF THE PROPERTY OF THE PROPERTY OF THE PROPERTY OF THE PROPERTY OF THE PROPERTY OF THE PROPERTY OF THE PROPERTY OF THE PROPERTY OF THE PROPERTY OF THE PROPERTY OF THE PROPERTY OF THE PROPERTY OF THE PROPERTY OF THE PROPERTY OF THE PROPERTY OF THE PROPERTY OF THE PROPERTY OF THE PROPERTY OF THE PROPERTY OF THE PROPERTY OF THE PROPERTY OF THE PROPERTY OF THE PROPERTY OF THE PRO	4
Facons of Asiash in Agrael Condition, Released to Constant	þ
because of heirale in Speral Condition, delegand to Shalter and Destance and Destance of	Ü
Troop of Inimake Fled, Scook com: to Health Dapts. & Rapura Regardive	ŝ
Therefore to definite in Shoulder and Royal Lagues T. 1971	S
Marcov of Androlla Thousand Mallag the Marthaum more academic of the Allendar Section 12. Androlla Thousand Andre 12. Andre 12. Andre 12. Andre 12. Andre 12. Andre 12. Andre 12. Andre 12. Andre 12. Andre 12. Andre 12. Andre 12. Andre 12. Andre 12. Andre 12. Andre 12. Andre 12. Andre 12. Andre 12. Andre 12. Andre 12. Andre 12. Andre 12. Andre 12. Andre 12. Andre 12. Andre 12. Andre 12. Andre 12. Andre 12. Andre 12. Andre 12. Andre 12. Andre 12. Andre 12. Andre 12. Andre 12. Andre 12. Andre 12. Andre 12. Andre 12. Andre 12. Andre 12. Andre 12. Andre 12. Andre 12. Andre 12. Andre 12. Andre 12. Andre 12. Andre 12. Andre 12. Andre 12. Andre 12. Andre 12. Andre 12. Andre 12. Andre 12. Andre 12. Andre 12. Andre 12. Andre 12. Andre 12. Andre 12. Andre 12. Andre 12. Andre 12. Andre 12. Andre 12. Andre 12. Andre 12. Andre 12. Andre 12. Andre 12. Andre 12. Andre 12. Andre 12. Andre 12. Andre 12. Andre 12. Andre 12. Andre 12. Andre 12. Andre 12. Andre 12. Andre 12. Andre 12. Andre 12. Andre 12. Andre 12. Andre 12. Andre 12. Andre 12. Andre 12. Andre 12. Andre 12. Andre 12. Andre 12. Andre 12. Andre 12. Andre 12. Andre 12. Andre 12. Andre 12. Andre 12. Andre 12. Andre 12. Andre 12. Andre 12. Andre 12. Andre 12. Andre 12. Andre 12. Andre 12. Andre 12. Andre 12. Andre 12. Andre 12. Andre 12. Andre 12. Andre 12. Andre 12. Andre 12. Andre 12. Andre 12. Andre 12. Andre 12. Andre 12. Andre 12. Andre 12. Andre 12. Andre 12. Andre 12. Andre 12. Andre 12. Andre 12. Andre 12. Andre 12. Andre 12. Andre 12. Andre 12. Andre 12. Andre 12. Andre 12. Andre 12. Andre 12. Andre 12. Andre 12. Andre 12. Andre 12. Andre 12. Andre 12. Andre 12. Andre 12. Andre 12. Andre 12. Andre 12. Andre 12. Andre 12. Andre 12. Andre 12. Andre 12. Andre 12. Andre 12. Andre 12. Andre 12. Andre 12. Andre 12. Andre 12. Andre 12. Andre 12. Andre 12. Andre 12. Andre 12. Andre 12. Andre 12. Andre 12. Andre 12. Andre 12. Andre 12. Andre 12. Andre 12. Andre 12. Andre 12. Andre 12. Andre 12. Andre 12. Andre 12. Andre 12. Andre 12. Andre 12. Andre 12. Andre 12. Andre 12	Course Co
The property by the boundary property of the second of the contraction of the second of the second of the second of the second of the second of the second of the second of the second of the second of the second of the second of the second of the second of the second of the second of the second of the second of the second of the second of the second of the second of the second of the second of the second of the second of the second of the second of the second of the second of the second of the second of the second of the second of the second of the second of the second of the second of the second of the second of the second of the second of the second of the second of the second of the second of the second of the second of the second of the second of the second of the second of the second of the second of the second of the second of the second of the second of the second of the second of the second of the second of the second of the second of the second of the second of the second of the second of the second of the second of the second of the second of the second of the second of the second of the second of the second of the second of the second of the second of the second of the second of the second of the second of the second of the second of the second of the second of the second of the second of the second of the second of the second of the second of the second of the second of the second of the second of the second of the second of the second of the second of the second of the second of the second of the second of the second of the second of the second of the second of the second of the second of the second of the second of the second of the second of the second of the second of the second of the second of the second of the second of the second of the second of the second of the second of the second of the second of the second of the second of the second of the second of the second of the second of the second of the second of the second of the second of the second of the second of the second of the second o	4.0
To rest to the first the first the first than the second of the second of the second of the second of the second of the second of the second of the second of the second of the second of the second of the second of the second of the second of the second of the second of the second of the second of the second of the second of the second of the second of the second of the second of the second of the second of the second of the second of the second of the second of the second of the second of the second of the second of the second of the second of the second of the second of the second of the second of the second of the second of the second of the second of the second of the second of the second of the second of the second of the second of the second of the second of the second of the second of the second of the second of the second of the second of the second of the second of the second of the second of the second of the second of the second of the second of the second of the second of the second of the second of the second of the second of the second of the second of the second of the second of the second of the second of the second of the second of the second of the second of the second of the second of the second of the second of the second of the second of the second of the second of the second of the second of the second of the second of the second of the second of the second of the second of the second of the second of the second of the second of the second of the second of the second of the second of the second of the second of the second of the second of the second of the second of the second of the second of the second of the second of the second of the second of the second of the second of the second of the second of the second of the second of the second of the second of the second of the second of the second of the second of the second of the second of the second of the second of the second of the second of the second of the second of the second of the second of the second of the second of the second o	Con
THE REPORT OF STATES AND THE TO COMES COMMENDED TO SERVICE AND ADDRESS OF THE PROPERTY OF THE PROPERTY OF THE PROPERTY OF THE PROPERTY OF THE PROPERTY OF THE PROPERTY OF THE PROPERTY OF THE PROPERTY OF THE PROPERTY OF THE PROPERTY OF THE PROPERTY OF THE PROPERTY OF THE PROPERTY OF THE PROPERTY OF THE PROPERTY OF THE PROPERTY OF THE PROPERTY OF THE PROPERTY OF THE PROPERTY OF THE PROPERTY OF THE PROPERTY OF THE PROPERTY OF THE PROPERTY OF THE PROPERTY OF THE PROPERTY OF THE PROPERTY OF THE PROPERTY OF THE PROPERTY OF THE PROPERTY OF THE PROPERTY OF THE PROPERTY OF THE PROPERTY OF THE PROPERTY OF THE PROPERTY OF THE PROPERTY OF THE PROPERTY OF THE PROPERTY OF THE PROPERTY OF THE PROPERTY OF THE PROPERTY OF THE PROPERTY OF THE PROPERTY OF THE PROPERTY OF THE PROPERTY OF THE PROPERTY OF THE PROPERTY OF THE PROPERTY OF THE PROPERTY OF THE PROPERTY OF THE PROPERTY OF THE PROPERTY OF THE PROPERTY OF THE PROPERTY OF THE PROPERTY OF THE PROPERTY OF THE PROPERTY OF THE PROPERTY OF THE PROPERTY OF THE PROPERTY OF THE PROPERTY OF THE PROPERTY OF THE PROPERTY OF THE PROPERTY OF THE PROPERTY OF THE PROPERTY OF THE PROPERTY OF THE PROPERTY OF THE PROPERTY OF THE PROPERTY OF THE PROPERTY OF THE PROPERTY OF THE PROPERTY OF THE PROPERTY OF THE PROPERTY OF THE PROPERTY OF THE PROPERTY OF THE PROPERTY OF THE PROPERTY OF THE PROPERTY OF THE PROPERTY OF THE PROPERTY OF THE PROPERTY OF THE PROPERTY OF THE PROPERTY OF THE PROPERTY OF THE PROPERTY OF THE PROPERTY OF THE PROPERTY OF THE PROPERTY OF THE PROPERTY OF THE PROPERTY OF THE PROPERTY OF THE PROPERTY OF THE PROPERTY OF THE PROPERTY OF THE PROPERTY OF THE PROPERTY OF THE PROPERTY OF THE PROPERTY OF THE PROPERTY OF THE PROPERTY OF THE PROPERTY OF THE PROPERTY OF THE PROPERTY OF THE PROPERTY OF THE PROPERTY OF THE PROPERTY OF THE PROPERTY OF THE PROPERTY OF THE PROPERTY OF THE PROPERTY OF THE PROPERTY OF THE PROPERTY OF THE PROPERTY OF THE PROPERTY OF THE PROPERTY OF THE PROPERTY OF THE PROPERTY OF THE PROPERTY OF THE PROPERTY OF THE PROPERTY OF THE PROPERTY OF THE PROPERTY OF THE	3
Thomas of Animals is Shother and Poens August 39, 1977	Section 1
Total Bulba, of the sended buring the south-sensensense access a communication of	ర
reset it ther of logs findled iming the Kontlementarian measure accommensus in the M	4
This is declar of Schop Animals Handled Assing the Monthe-Caraca - Animal Control (2 Spaces, 1 block 2 relibitor 1 pany)	6
్రాన్ స్ప్రామ్మ్మ్మ్మ్మ్మ్మ్మ్మ్మ్మ్మ్మ్మ్మ్మ్మ్మ	2
$\mathbb{C}_{\mathbb{Z}_2^{n}}$ . The $\mathbb{C}_{\mathbb{Z}_2^{n}}$ is the contraction of the section of $\mathbb{C}_{\mathbb{Z}_2^{n}}$ in $\mathbb{C}_{\mathbb{Z}_2^{n}}$ is the section of $\mathbb{C}_{\mathbb{Z}_2^{n}}$ in $\mathbb{C}_{\mathbb{Z}_2^{n}}$ in $\mathbb{C}_{\mathbb{Z}_2^{n}}$ in $\mathbb{C}_{\mathbb{Z}_2^{n}}$ in $\mathbb{C}_{\mathbb{Z}_2^{n}}$ in $\mathbb{C}_{\mathbb{Z}_2^{n}}$ in $\mathbb{C}_{\mathbb{Z}_2^{n}}$ in $\mathbb{C}_{\mathbb{Z}_2^{n}}$ in $\mathbb{C}_{\mathbb{Z}_2^{n}}$ in $\mathbb{C}_{\mathbb{Z}_2^{n}}$ in $\mathbb{C}_{\mathbb{Z}_2^{n}}$ in $\mathbb{C}_{\mathbb{Z}_2^{n}}$ in $\mathbb{C}_{\mathbb{Z}_2^{n}}$ in $\mathbb{C}_{\mathbb{Z}_2^{n}}$ in $\mathbb{C}_{\mathbb{Z}_2^{n}}$ in $\mathbb{C}_{\mathbb{Z}_2^{n}}$ in $\mathbb{C}_{\mathbb{Z}_2^{n}}$ in $\mathbb{C}_{\mathbb{Z}_2^{n}}$ in $\mathbb{C}_{\mathbb{Z}_2^{n}}$ in $\mathbb{C}_{\mathbb{Z}_2^{n}}$ in $\mathbb{C}_{\mathbb{Z}_2^{n}}$ in $\mathbb{C}_{\mathbb{Z}_2^{n}}$ in $\mathbb{C}_{\mathbb{Z}_2^{n}}$ in $\mathbb{C}_{\mathbb{Z}_2^{n}}$ in $\mathbb{C}_{\mathbb{Z}_2^{n}}$ in $\mathbb{C}_{\mathbb{Z}_2^{n}}$ in $\mathbb{C}_{\mathbb{Z}_2^{n}}$ in $\mathbb{C}_{\mathbb{Z}_2^{n}}$ in $\mathbb{C}_{\mathbb{Z}_2^{n}}$ in $\mathbb{C}_{\mathbb{Z}_2^{n}}$ in $\mathbb{C}_{\mathbb{Z}_2^{n}}$ in $\mathbb{C}_{\mathbb{Z}_2^{n}}$ in $\mathbb{C}_{\mathbb{Z}_2^{n}}$ in $\mathbb{C}_{\mathbb{Z}_2^{n}}$ in $\mathbb{C}_{\mathbb{Z}_2^{n}}$ in $\mathbb{C}_{\mathbb{Z}_2^{n}}$ in $\mathbb{C}_{\mathbb{Z}_2^{n}}$ in $\mathbb{C}_{\mathbb{Z}_2^{n}}$ in $\mathbb{C}_{\mathbb{Z}_2^{n}}$ in $\mathbb{C}_{\mathbb{Z}_2^{n}}$ in $\mathbb{C}_{\mathbb{Z}_2^{n}}$ in $\mathbb{C}_{\mathbb{Z}_2^{n}}$ in $\mathbb{C}_{\mathbb{Z}_2^{n}}$ in $\mathbb{C}_{\mathbb{Z}_2^{n}}$ in $\mathbb{C}_{\mathbb{Z}_2^{n}}$ in $\mathbb{C}_{\mathbb{Z}_2^{n}}$ in $\mathbb{C}_{\mathbb{Z}_2^{n}}$ in $\mathbb{C}_{\mathbb{Z}_2^{n}}$ in $\mathbb{C}_{\mathbb{Z}_2^{n}}$ in $\mathbb{C}_{\mathbb{Z}_2^{n}}$ in $\mathbb{C}_{\mathbb{Z}_2^{n}}$ in $\mathbb{C}_{\mathbb{Z}_2^{n}}$ in $\mathbb{C}_{\mathbb{Z}_2^{n}}$ in $\mathbb{C}_{\mathbb{Z}_2^{n}}$ in $\mathbb{C}_{\mathbb{Z}_2^{n}}$ in $\mathbb{C}_{\mathbb{Z}_2^{n}}$ in $\mathbb{C}_{\mathbb{Z}_2^{n}}$ in $\mathbb{C}_{\mathbb{Z}_2^{n}}$ in $\mathbb{C}_{\mathbb{Z}_2^{n}}$ in $\mathbb{C}_{\mathbb{Z}_2^{n}}$ in $\mathbb{C}_{\mathbb{Z}_2^{n}}$ in $\mathbb{C}_{\mathbb{Z}_2^{n}}$ in $\mathbb{C}_{\mathbb{Z}_2^{n}}$ in $\mathbb{C}_{\mathbb{Z}_2^{n}}$ in $\mathbb{C}_{\mathbb{Z}_2^{n}}$ in $\mathbb{C}_{\mathbb{Z}_2^{n}}$ in $\mathbb{C}_{\mathbb{Z}_2^{n}}$ in $\mathbb{C}_{\mathbb{Z}_2^{n}}$ in $\mathbb{C}_{\mathbb{Z}_2^{n}}$ in $\mathbb{C}_{\mathbb{Z}_2^{n}}$ in $\mathbb{C}_{\mathbb{Z}_2^{n}}$ in $\mathbb{C}_{\mathbb{Z}_2^{n}}$ in $\mathbb{C}_{\mathbb{Z}_2^{n}}$ in $\mathbb{C}_{\mathbb{Z}_2^{n}}$ in $\mathbb{C}_{\mathbb{Z}_2^{n}}$ in $\mathbb{C}_{\mathbb{Z}_2^{n}}$ in $\mathbb{C}_{\mathbb{Z}_2^{n}}$ in $\mathbb{C}_{\mathbb{Z}_2^{n}}$ in $\mathbb{C}_{\mathbb{Z}_2^{n}}$ in $\mathbb{C}_{\mathbb{Z}_2^{n}}$ in $\mathbb{C}_{\mathbb{Z}_2^{n}}$ in $\mathbb{C}_{\mathbb{Z}_2^{n}}$ in $\mathbb{C}_{\mathbb{Z}_2^{$	100
$\mathcal{E}(x, \hat{x})$ . The first $x \in \mathbb{R}^n$ and the first of the second constraints and the second constraints $x \in \mathbb{R}^n$ .	Ģ
TOTAL TO DESCRIPTION OF THE MEAN PROPERTY OF THE PROPERTY OF THE PROPERTY OF THE PROPERTY OF THE PROPERTY OF THE PROPERTY OF THE PROPERTY OF THE PROPERTY OF THE PROPERTY OF THE PROPERTY OF THE PROPERTY OF THE PROPERTY OF THE PROPERTY OF THE PROPERTY OF THE PROPERTY OF THE PROPERTY OF THE PROPERTY OF THE PROPERTY OF THE PROPERTY OF THE PROPERTY OF THE PROPERTY OF THE PROPERTY OF THE PROPERTY OF THE PROPERTY OF THE PROPERTY OF THE PROPERTY OF THE PROPERTY OF THE PROPERTY OF THE PROPERTY OF THE PROPERTY OF THE PROPERTY OF THE PROPERTY OF THE PROPERTY OF THE PROPERTY OF THE PROPERTY OF THE PROPERTY OF THE PROPERTY OF THE PROPERTY OF THE PROPERTY OF THE PROPERTY OF THE PROPERTY OF THE PROPERTY OF THE PROPERTY OF THE PROPERTY OF THE PROPERTY OF THE PROPERTY OF THE PROPERTY OF THE PROPERTY OF THE PROPERTY OF THE PROPERTY OF THE PROPERTY OF THE PROPERTY OF THE PROPERTY OF THE PROPERTY OF THE PROPERTY OF THE PROPERTY OF THE PROPERTY OF THE PROPERTY OF THE PROPERTY OF THE PROPERTY OF THE PROPERTY OF THE PROPERTY OF THE PROPERTY OF THE PROPERTY OF THE PROPERTY OF THE PROPERTY OF THE PROPERTY OF THE PROPERTY OF THE PROPERTY OF THE PROPERTY OF THE PROPERTY OF THE PROPERTY OF THE PROPERTY OF THE PROPERTY OF THE PROPERTY OF THE PROPERTY OF THE PROPERTY OF THE PROPERTY OF THE PROPERTY OF THE PROPERTY OF THE PROPERTY OF THE PROPERTY OF THE PROPERTY OF THE PROPERTY OF THE PROPERTY OF THE PROPERTY OF THE PROPERTY OF THE PROPERTY OF THE PROPERTY OF THE PROPERTY OF THE PROPERTY OF THE PROPERTY OF THE PROPERTY OF THE PROPERTY OF THE PROPERTY OF THE PROPERTY OF THE PROPERTY OF THE PROPERTY OF THE PROPERTY OF THE PROPERTY OF THE PROPERTY OF THE PROPERTY OF THE PROPERTY OF THE PROPERTY OF THE PROPERTY OF THE PROPERTY OF THE PROPERTY OF THE PROPERTY OF THE PROPERTY OF THE PROPERTY OF THE PROPERTY OF THE PROPERTY OF THE PROPERTY OF THE PROPERTY OF THE PROPERTY OF THE PROPERTY OF THE PROPERTY OF THE PROPERTY OF THE PROPERTY OF THE PROPERTY OF THE PROPERTY OF THE PROPERTY OF THE PROPERTY OF THE PROPERTY OF THE PROPERTY OF THE PROPERTY OF	8
TO THE STATE OF THE BALVET. BY THURSHED LINE IS LESS BUT AND SERVICE OF THE SERVICE OF THE SERVICE OF THE SERVICE OF THE SERVICE OF THE SERVICE OF THE SERVICE OF THE SERVICE OF THE SERVICE OF THE SERVICE OF THE SERVICE OF THE SERVICE OF THE SERVICE OF THE SERVICE OF THE SERVICE OF THE SERVICE OF THE SERVICE OF THE SERVICE OF THE SERVICE OF THE SERVICE OF THE SERVICE OF THE SERVICE OF THE SERVICE OF THE SERVICE OF THE SERVICE OF THE SERVICE OF THE SERVICE OF THE SERVICE OF THE SERVICE OF THE SERVICE OF THE SERVICE OF THE SERVICE OF THE SERVICE OF THE SERVICE OF THE SERVICE OF THE SERVICE OF THE SERVICE OF THE SERVICE OF THE SERVICE OF THE SERVICE OF THE SERVICE OF THE SERVICE OF THE SERVICE OF THE SERVICE OF THE SERVICE OF THE SERVICE OF THE SERVICE OF THE SERVICE OF THE SERVICE OF THE SERVICE OF THE SERVICE OF THE SERVICE OF THE SERVICE OF THE SERVICE OF THE SERVICE OF THE SERVICE OF THE SERVICE OF THE SERVICE OF THE SERVICE OF THE SERVICE OF THE SERVICE OF THE SERVICE OF THE SERVICE OF THE SERVICE OF THE SERVICE OF THE SERVICE OF THE SERVICE OF THE SERVICE OF THE SERVICE OF THE SERVICE OF THE SERVICE OF THE SERVICE OF THE SERVICE OF THE SERVICE OF THE SERVICE OF THE SERVICE OF THE SERVICE OF THE SERVICE OF THE SERVICE OF THE SERVICE OF THE SERVICE OF THE SERVICE OF THE SERVICE OF THE SERVICE OF THE SERVICE OF THE SERVICE OF THE SERVICE OF THE SERVICE OF THE SERVICE OF THE SERVICE OF THE SERVICE OF THE SERVICE OF THE SERVICE OF THE SERVICE OF THE SERVICE OF THE SERVICE OF THE SERVICE OF THE SERVICE OF THE SERVICE OF THE SERVICE OF THE SERVICE OF THE SERVICE OF THE SERVICE OF THE SERVICE OF THE SERVICE OF THE SERVICE OF THE SERVICE OF THE SERVICE OF THE SERVICE OF THE SERVICE OF THE SERVICE OF THE SERVICE OF THE SERVICE OF THE SERVICE OF THE SERVICE OF THE SERVICE OF THE SERVICE OF THE SERVICE OF THE SERVICE OF THE SERVICE OF THE SERVICE OF THE SERVICE OF THE SERVICE OF THE SERVICE OF THE SERVICE OF THE SERVICE OF THE SERVICE OF THE SERVICE OF THE SERVICE OF THE SERVICE OF THE SERVICE OF THE SERVICE OF THE SERVI	Û
్ <b>జెక్యాల్లన విచ్</b> రిక్షా కాటాలు దర్శాని	
Religio E. Michael Ser.	£°

C. 31 10 2 1 2 2

## RUMANU EDUCATIONAL SOCIETY, INC. COUNTY DIVISION ANIMAL DEPARTMENT SERVICE REPORT AUGUST 1971

Marker of the Usuas an established american an established and a second and a second and second and second and second and second and second and second and second and second and second and second and second and second and second and second and second and second and second and second and second and second and second and second and second and second and second and second and second and second and second and second and second and second and second and second and second and second and second and second and second and second and second and second and second and second and second and second and second and second and second and second and second and second and second and second and second and second and second and second and second and second and second and second and second and second and second and second and second and second and second and second and second and second and second and second and second and second and second and second and second and second and second and second and second and second and second and second and second and second and second and second and second and second and second and second and second and second and second and second and second and second and second and second and second and second and second and second and second and second and second and second and second and second and second and second and second and second and second and second and second and second and second and second and second and second and second and second and second and second and second and second and second and second and second and second and second and second and second and second and second and second and second and second and second and second and second and second and second and second and second and second and second and second and second and second and second and second and second and second and second and second and second and second and second and second and second and second and second and second and second and second and second and second and second and second and second and second and second and second and	33
Driver of Animals Involvedous assessment accommensus and accommensus assessment and accommensus and accommensus and accommensus and accommensus and accommensus and accommensus and accommensus and accommensus and accommensus and accommensus and accommensus and accommensus and accommensus and accommensus and accommensus and accommensus and accommensus and accommensus and accommensus and accommensus and accommensus and accommensus and accommensus and accommensus and accommensus and accommensus and accommensus and accommensus and accommensus and accommensus and accommensus and accommensus and accommensus and accommensus and accommensus and accommensus and accommensus and accommensus and accommensus and accommensus and accommensus and accommensus and accommensus and accommensus and accommensus and accommensus and accommensus and accommensus and accommensus and accommensus and accommensus and accommensus and accommensus and accommensus and accommensus and accommensus and accommensus and accommensus and accommensus and accommensus and accommensus and accommensus and accommensus and accommensus and accommensus and accommensus and accommensus and accommensus and accommensus and accommensus and accommensus and accommensus and accommensus and accommensus and accommensus and accommensus and accommensus and accommensus and accommensus and accommensus and accommensus and accommensus and accommensus and accommensus and accommensus and accommensus and accommensus and accommensus and accommensus and accommensus and accommensus and accommensus and accommensus and accommensus and accommensus and accommensus and accommensus and accommensus and accommensus accommensus and accommensus accommensus and accommensus accommensus accommensus and accommensus accommensus accommensus accommensus accommensus accommensus accommensus accommensus accommensus accommensus accommensus accommensus accommensus accommensus accommensus accommensus accommensus accommensus accommensus accommensus accommensus accommensus accommensus accommensus accommensu	13
Number of Animals in Morral Condition, Deleased to Owners	8
Number of Animals in Normal Condition, Released to Shelter and Dest.	4
Humber of Animals Died, Reads cont to Health Dept. & Report Negative	1
Number of Animals in Shelter and Found August 1, 1971, Pd. 23, Bd. 6	29
Number of Animals Received Daring the Month	885 914
lumber of Animals Restroyed	738
Harbor of Averals Flaced in Hores	91
Burbar of Animals Felamed to Godor-commonous semectors assessment as semiconstructions	59
Number of Ardmals in Sholter and Found August 31, 1971, Fd 26	26 974
Total Number of Cats Hanoled During the Nonth-	357
Total Muder of Dogs Henoled During the Monthermannon Communication of Popularia	562
Total Number of Other Animals Hendled During the month Total	914
Total Names of Ambulance Callsone-Chambers Callsone-Chambers Callsone-Chambers Callsone-Chambers Callsone-Chambers Callsone-Chambers Callsone-Chambers Callsone-Chambers Callsone-Chambers Callsone-Chambers Callsone-Chambers Callsone-Chambers Callsone-Chambers Callsone-Chambers Callsone-Chambers Callsone-Chambers Callsone-Chambers Callsone-Chambers Callsone-Chambers Callsone-Chambers Callsone-Chambers Callsone-Chambers Callsone-Chambers Callsone-Chambers Callsone-Chambers Callsone-Chambers Callsone-Chambers Callsone-Chambers Callsone-Chambers Callsone-Chambers Callsone-Chambers Callsone-Chambers Callsone-Chambers Callsone-Chambers Callsone-Chambers Callsone-Chambers Callsone-Chambers Callsone-Chambers Callsone-Chambers Callsone-Chambers Callsone-Chambers Callsone-Chambers Callsone-Chambers Callsone-Chambers Callsone-Chambers Callsone-Chambers Callsone-Chambers Callsone-Chambers Callsone-Chambers Callsone-Chambers Callsone-Chambers Callsone-Chambers Callsone-Chambers Callsone-Chambers Callsone-Chambers Callsone-Chambers Callsone-Chambers Callsone-Chambers Callsone-Chambers Callsone-Chambers Callsone-Chambers Callsone-Chambers Callsone-Chambers Callsone-Chambers Callsone-Chambers Callsone-Chambers Callsone-Chambers Callsone-Chambers Callsone-Chambers Callsone-Chambers Callsone-Chambers Callsone-Chambers Callsone-Chambers Callsone-Chambers Callsone-Chambers Callsone-Chambers Callsone-Chambers Callsone-Chambers Callsone-Chambers Callsone-Chambers Callsone-Chambers Callsone-Chambers Callsone-Chambers Callsone-Chambers Callsone-Chambers Callsone-Chambers Callsone-Chambers Callsone-Chambers Callsone-Chambers Callsone-Chambers Callsone-Chambers Callsone-Chambers Callsone-Chambers Callsone-Chambers Callsone-Chambers Callsone-Chambers Callsone-Chambers Callsone-Chambers Chambers Callsone-Chambers 70	
POISI TUBER OF TOTAL STATE CALLES CONTRACTOR DE CONTRACTOR DE CONTRACTOR DE CONTRACTOR DE CONTRACTOR DE CONTRACTOR DE CONTRACTOR DE CONTRACTOR DE CONTRACTOR DE CONTRACTOR DE CONTRACTOR DE CONTRACTOR DE CONTRACTOR DE CONTRACTOR DE CONTRACTOR DE CONTRACTOR DE CONTRACTOR DE CONTRACTOR DE CONTRACTOR DE CONTRACTOR DE CONTRACTOR DE CONTRACTOR DE CONTRACTOR DE CONTRACTOR DE CONTRACTOR DE CONTRACTOR DE CONTRACTOR DE CONTRACTOR DE CONTRACTOR DE CONTRACTOR DE CONTRACTOR DE CONTRACTOR DE CONTRACTOR DE CONTRACTOR DE CONTRACTOR DE CONTRACTOR DE CONTRACTOR DE CONTRACTOR DE CONTRACTOR DE CONTRACTOR DE CONTRACTOR DE CONTRACTOR DE CONTRACTOR DE CONTRACTOR DE CONTRACTOR DE CONTRACTOR DE CONTRACTOR DE CONTRACTOR DE CONTRACTOR DE CONTRACTOR DE CONTRACTOR DE CONTRACTOR DE CONTRACTOR DE CONTRACTOR DE CONTRACTOR DE CONTRACTOR DE CONTRACTOR DE CONTRACTOR DE CONTRACTOR DE CONTRACTOR DE CONTRACTOR DE CONTRACTOR DE CONTRACTOR DE CONTRACTOR DE CONTRACTOR DE CONTRACTOR DE CONTRACTOR DE CONTRACTOR DE CONTRACTOR DE CONTRACTOR DE CONTRACTOR DE CONTRACTOR DE CONTRACTOR DE CONTRACTOR DE CONTRACTOR DE CONTRACTOR DE CONTRACTOR DE CONTRACTOR DE CONTRACTOR DE CONTRACTOR DE CONTRACTOR DE CONTRACTOR DE CONTRACTOR DE CONTRACTOR DE CONTRACTOR DE CONTRACTOR DE CONTRACTOR DE CONTRACTOR DE CONTRACTOR DE CONTRACTOR DE CONTRACTOR DE CONTRACTOR DE CONTRACTOR DE CONTRACTOR DE CONTRACTOR DE CONTRACTOR DE CONTRACTOR DE CONTRACTOR DE CONTRACTOR DE CONTRACTOR DE CONTRACTOR DE CONTRACTOR DE CONTRACTOR DE CONTRACTOR DE CONTRACTOR DE CONTRACTOR DE CONTRACTOR DE CONTRACTOR DE CONTRACTOR DE CONTRACTOR DE CONTRACTOR DE CONTRACTOR DE CONTRACTOR DE CONTRACTOR DE CONTRACTOR DE CONTRACTOR DE CONTRACTOR DE CONTRACTOR DE CONTRACTOR DE CONTRACTOR DE CONTRACTOR DE CONTRACTOR DE CONTRACTOR DE CONTRACTOR DE CONTRACTOR DE CONTRACTOR DE CONTRACTOR DE CONTRACTOR DE CONTRACTOR DE CONTRACTOR DE CONTRACTOR DE CONTRACTOR DE CONTRACTOR DE CONTRACTOR DE CONTRACTOR DE CONTRACTOR DE CONTRACTOR DE CONTRACTOR DE CONTRACTOR DE CONTRACTOR DE CONTRACTOR DE CONTRACTOR DE CONTRACTOR DE CONTRACTOR	ę
Tokal Number of Injured Calls	77
Total Earlier of Islas Criven by Trucks ************************************	
Respectfully submitte	ed,
Enlyn E. Eldoon Sm.	ومج المغر

Superintendent

#### NUMANE EDUCATIONAL SOCIETY, INC. CHILDREE'S DEPARTMENT JULY, 1971

Husber of New Cases Investigated	28
Describer of the Conce Trace chierate	Ţ(
Total Number of Cases Investigated	38
Number of Children Involved in New Cases	54
Physical and Middleyer Translated in Old Cases manuscrope amount amount and	- 20
Total Number of Children Involved	74
humler of hen and Lomen Involved in New Cases	3"
Arrher of Ver and Venen Involved in Old Cases	13
Total Number of Men and Nomen Involved	5 (
Rotal Number of Warnings Issued	
Total Number of Pamilies Given Emergency Relief	29
assisting 63 children and 38 adults.	
Total Number of Referrals	2:
. NATURE OF NEW CASES	
ATTALACE MEAN A NAME OF A STATE OF A STATE OF A STATE OF A STATE OF A STATE OF A STATE OF A STATE OF A STATE OF A STATE OF A STATE OF A STATE OF A STATE OF A STATE OF A STATE OF A STATE OF A STATE OF A STATE OF A STATE OF A STATE OF A STATE OF A STATE OF A STATE OF A STATE OF A STATE OF A STATE OF A STATE OF A STATE OF A STATE OF A STATE OF A STATE OF A STATE OF A STATE OF A STATE OF A STATE OF A STATE OF A STATE OF A STATE OF A STATE OF A STATE OF A STATE OF A STATE OF A STATE OF A STATE OF A STATE OF A STATE OF A STATE OF A STATE OF A STATE OF A STATE OF A STATE OF A STATE OF A STATE OF A STATE OF A STATE OF A STATE OF A STATE OF A STATE OF A STATE OF A STATE OF A STATE OF A STATE OF A STATE OF A STATE OF A STATE OF A STATE OF A STATE OF A STATE OF A STATE OF A STATE OF A STATE OF A STATE OF A STATE OF A STATE OF A STATE OF A STATE OF A STATE OF A STATE OF A STATE OF A STATE OF A STATE OF A STATE OF A STATE OF A STATE OF A STATE OF A STATE OF A STATE OF A STATE OF A STATE OF A STATE OF A STATE OF A STATE OF A STATE OF A STATE OF A STATE OF A STATE OF A STATE OF A STATE OF A STATE OF A STATE OF A STATE OF A STATE OF A STATE OF A STATE OF A STATE OF A STATE OF A STATE OF A STATE OF A STATE OF A STATE OF A STATE OF A STATE OF A STATE OF A STATE OF A STATE OF A STATE OF A STATE OF A STATE OF A STATE OF A STATE OF A STATE OF A STATE OF A STATE OF A STATE OF A STATE OF A STATE OF A STATE OF A STATE OF A STATE OF A STATE OF A STATE OF A STATE OF A STATE OF A STATE OF A STATE OF A STATE OF A STATE OF A STATE OF A STATE OF A STATE OF A STATE OF A STATE OF A STATE OF A STATE OF A STATE OF A STATE OF A STATE OF A STATE OF A STATE OF A STATE OF A STATE OF A STATE OF A STATE OF A STATE OF A STATE OF A STATE OF A STATE OF A STATE OF A STATE OF A STATE OF A STATE OF A STATE OF A STATE OF A STATE OF A STATE OF A STATE OF A STATE OF A STATE OF A STATE OF A STATE OF A STATE OF A STATE OF A STATE OF A STATE OF A STATE OF A STATE OF A STATE OF A STATE OF A STATE OF A STATE OF A STATE OF A STATE OF A STATE OF A STATE OF A STATE O	
Destitute Circumstances	7
FILLOGOC CHILLO ANDRO	e
Alleged Assault on Minor	
Austioned Children	
Cavestigs thom for an Outside Agency	
Charles Branches Comment of the comment of the comment of the comment of the comment of the comment of the comment of the comment of the comment of the comment of the comment of the comment of the comment of the comment of the comment of the comment of the comment of the comment of the comment of the comment of the comment of the comment of the comment of the comment of the comment of the comment of the comment of the comment of the comment of the comment of the comment of the comment of the comment of the comment of the comment of the comment of the comment of the comment of the comment of the comment of the comment of the comment of the comment of the comment of the comment of the comment of the comment of the comment of the comment of the comment of the comment of the comment of the comment of the comment of the comment of the comment of the comment of the comment of the comment of the comment of the comment of the comment of the comment of the comment of the comment of the comment of the comment of the comment of the comment of the comment of the comment of the comment of the comment of the comment of the comment of the comment of the comment of the comment of the comment of the comment of the comment of the comment of the comment of the comment of the comment of the comment of the comment of the comment of the comment of the comment of the comment of the comment of the comment of the comment of the comment of the comment of the comment of the comment of the comment of the comment of the comment of the comment of the comment of the comment of the comment of the comment of the comment of the comment of the comment of the comment of the comment of the comment of the comment of the comment of the comment of the comment of the comment of the comment of the comment of the comment of the comment of the comment of the comment of the comment of the comment of the comment of the comment of the comment of the comment of the comment of the comment of the comment of the comment of the comment of the comment of the comm	

# HUMANE EDUCATIONAL SOCIETY, INC. CITY DIVISION ANIMAL DEPARTMENT SERVICE REPORT JULY, 1971

Number of New Cases, Investigated
Labor of Animels Involved
Durker of Indials in Normal Condition, Released to Owners
Needer of Animals in Normal Condition, Telegred to Shelter and Dett 5
Morder of Animals Died, leads sent to Realth Dept. & Pepert to cative 1
Number of Animals in Sheltor and Pourd July 1, 1971 10
Larles of Animals Received During the Month Tetal 1995
Led or of Animals Festroyed
Sunter of Frimule Flaced in Leves
Turker of mainals jolessed to tweer more more more as a common of the
Teacher of Inlada in Saulter and Pound Caly 21, 2171 Catal Salar 22
400 .1 lauder of Cuto Landles buring the Condb
Tobal length: or Dogs Camilacl Surday the Confi or commence of the TS2
Potel Agreem of Galar Animals handled Furrang the Morth Total 3912
Popular interference of the statement of the comment
Postal Date of the Calling Calling Campachine Financial Companies of the Calling Campachine Campachine Campachine Campachine Campachine Campachine Campachine Campachine Campachine Campachine Campachine Campachine Campachine Campachine Campachine Campachine Campachine Campachine Campachine Campachine Campachine Campachine Campachine Campachine Campachine Campachine Campachine Campachine Campachine Campachine Campachine Campachine Campachine Campachine Campachine Campachine Campachine Campachine Campachine Campachine Campachine Campachine Campachine Campachine Campachine Campachine Campachine Campachine Campachine Campachine Campachine Campachine Campachine Campachine Campachine Campachine Campachine Campachine Campachine Campachine Campachine Campachine Campachine Campachine Campachine Campachine Campachine Campachine Campachine Campachine Campachine Campachine Campachine Campachine Campachine Campachine Campachine Campachine Campachine Campachine Campachine Campachine Campachine Campachine Campachine Campachine Campachine Campachine Campachine Campachine Campachine Campachine Campachine Campachine Campachine Campachine Campachine Campachine Campachine Campachine Campachine Campachine Campachine Campachine Campachine Campachine Campachine Campachine Campachine Campachine Campachine Campachine Campachine Campachine Campachine Campachine Campachine Campachine Campachine Campachine Campachine Campachine Campachine Campachine Campachine Campachine Campachine Campachine Campachine Campachine Campachine Campachine Campachine Campachine Campachine Campachine Campachine Campachine Campachine Campachine Campachine Campachine Campachine Campachine Campachine Campachine Campachine Campachine Campachine Campachine Campachine Campachine Campachine Campachine Campachine Campachine Campachine Campachine Campachine Campachine Campachine Campachine Campachine Campachine Campachine Campachine Campachine Campachine Campachine Campachine Campachine Campachine Campachine Campachine Campachine Campachine Campachine Campachine Campach
Moself likely on the California Califo in months of the common of the common terms of the common of the common of the common of the common of the common of the common of the common of the common of the common of the common of the common of the common of the common of the common of the common of the common of the common of the common of the common of the common of the common of the common of the common of the common of the common of the common of the common of the common of the common of the common of the common of the common of the common of the common of the common of the common of the common of the common of the common of the common of the common of the common of the common of the common of the common of the common of the common of the common of the common of the common of the common of the common of the common of the common of the common of the common of the common of the common of the common of the common of the common of the common of the common of the common of the common of the common of the common of the common of the common of the common of the common of the common of the common of the common of the common of the common of the common of the common of the common of the common of the common of the common of the common of the common of the common of the common of the common of the common of the common of the common of the common of the common of the common of the common of the common of the common of the common of the common of the common of the common of the common of the common of the common of the common of the common of the common of the common of the common of the common of the common of the common of the common of the common of the common of the common of the common of the common of the common of the common of the common of the common of the common of the common of the common of the common of the common of the common of the common of the common of the common of the common of the common of the common of the common of the common of the common of the common of the common of the common of the common of
Parall Paralles of Bagate Colly monomentations in the second and the second and the second and the second of
ිලයක් වැට් ලේ වන එම මෙන වන වන වනු වනුවෙන ගණය සංසංසන සා සංසා ගණකයා සංසනයා සංසනයා සා

Real proceeds to the first south and an ourse,

All the Contract of the Contract of the Contract of the Contract of the Contract of the Contract of the Contract of the Contract of the Contract of the Contract of the Contract of the Contract of the Contract of the Contract of the Contract of the Contract of the Contract of the Contract of the Contract of the Contract of the Contract of the Contract of the Contract of the Contract of the Contract of the Contract of the Contract of the Contract of the Contract of the Contract of the Contract of the Contract of the Contract of the Contract of the Contract of the Contract of the Contract of the Contract of the Contract of the Contract of the Contract of the Contract of the Contract of the Contract of the Contract of the Contract of the Contract of the Contract of the Contract of the Contract of the Contract of the Contract of the Contract of the Contract of the Contract of the Contract of the Contract of the Contract of the Contract of the Contract of the Contract of the Contract of the Contract of the Contract of the Contract of the Contract of the Contract of the Contract of the Contract of the Contract of the Contract of the Contract of the Contract of the Contract of the Contract of the Contract of the Contract of the Contract of the Contract of the Contract of the Contract of the Contract of the Contract of the Contract of the Contract of the Contract of the Contract of the Contract of the Contract of the Contract of the Contract of the Contract of the Contract of the Contract of the Contract of the Contract of the Contract of the Contract of the Contract of the Contract of the Contract of the Contract of the Contract of the Contract of the Contract of the Contract of the Contract of the Contract of the Contract of the Contract of the Contract of the Contract of the Contract of the Contract of the Contract of the Contract of the Contract of the Contract of the Contract of the Contract of the Contract of the Contract of the Contract of the Contract of the Contract of the Contract of the Contract of the Contra

# LUMANE EDUCATIONAL SOCIETY, INC. COUNTY DIVISION ANIMAL DEPARTMENT - SERVICE REPORT JULY, 1971

Number of New Cases Investigated	,12
Number of Animals Involved	12
Number of Animals in Normal Condition, Released to Owners	2
Number of Inimals in Normal Condition, Released to Shelter : Dest	3
Number of Animals Died, heads sent to health Dept. & Usport todayive -	2
Number of Animals in Shelter and Pound July 3, 1972	17
Number of Animals Received During the Month	
Total	378
Number of Inimals Destroyed	
humber of Animals Placed in homes	103
Number of Animals Released to Owner	30
Number of Inimals in Shelter and Pound July 31, 1971	22 378
Total Number of Cats handled During the Month	
Total Number of Dogs Landled During the Month	E 29
Total Durier of Other Animals Fandled During the Moath ( 1 Goat, 1 Costi mundi, 1 Lorse ) Total	3
Potal Number of Palulance Calls	200
Total hader of bolice Calls	į:
Total Resser of Injured Calls	T 25
Potal Nutice of Paget Calle ***********************************	f
Total Bumber of Files Driven by Trucks were to the second of the second of the second of the second of the second of the second of the second of the second of the second of the second of the second of the second of the second of the second of the second of the second of the second of the second of the second of the second of the second of the second of the second of the second of the second of the second of the second of the second of the second of the second of the second of the second of the second of the second of the second of the second of the second of the second of the second of the second of the second of the second of the second of the second of the second of the second of the second of the second of the second of the second of the second of the second of the second of the second of the second of the second of the second of the second of the second of the second of the second of the second of the second of the second of the second of the second of the second of the second of the second of the second of the second of the second of the second of the second of the second of the second of the second of the second of the second of the second of the second of the second of the second of the second of the second of the second of the second of the second of the second of the second of the second of the second of the second of the second of the second of the second of the second of the second of the second of the second of the second of the second of the second of the second of the second of the second of the second of the second of the second of the second of the second of the second of the second of the second of the second of the second of the second of the second of the second of the second of the second of the second of the second of the second of the second of the second of the second of the second of the second of the second of the second of the second of the second of the second of the second of the second of the second of the second of the second of the second of the second of the second of the second	700

Respectfully substites,

Malbh Z. Eidsea, Sr. Surexidenters